Neighborhood Homes Initiative

Overview of Vacant, City-Owned Land Parcels



November 5, 2016

Agenda:

- Welcome/Introductions
- Summary of Neighborhood Homes Initiative
- Overview of Vacant Parcels
- Next Steps



Summary of Neighborhood Homes Initiative

- New Homeownership Housing on City Vacant Land
 - Increasing the supply and opportunities for Homeownership Housing
- Homes Affordable to a Range of Incomes Moderate,
 Middle and Market
- Subsidy Funding to Support Moderate and Middle Income Homes
- Reduced Acquisition Price for City Land to Promote Affordability and Good Design



Summary of Neighborhood Homes Initiative, cont.

- Boston Home Center Will Market the Moderate and Middle Income Homes - Lottery
- Prototype Design for All NHI Sites
- Parcels packaged for small to mid-sized builders and developers.
 - Local Employment Opportunities
- Promote Quality Design



Vacant, City-Owned Parcels

- 27 Parcels along Callender Street, Floyd Street, Stratton Street, Ashton Street, Lucerne Street, Lyford Street, Woodrow Avenue and Jones Avenue
- All parcels total approximately 128,402 square feet
- Zoning is a mixture of 3F-5000 and 3F-6000







Parcel View

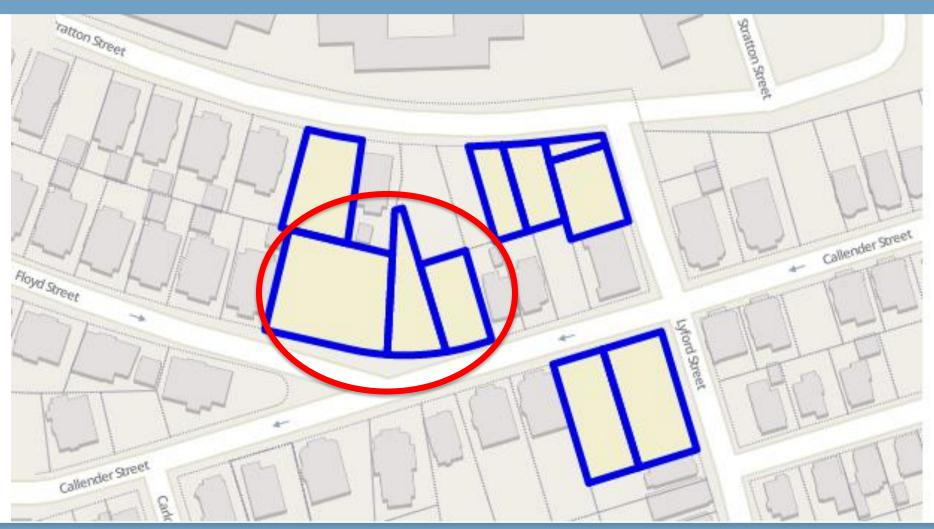
- 10 Parcels
- 50,908 Square Feet
- Zoning: 3F-5000





Parcel View


CITY OF BOSTON, MAYOR MARTIN J. WALSH Callender, F





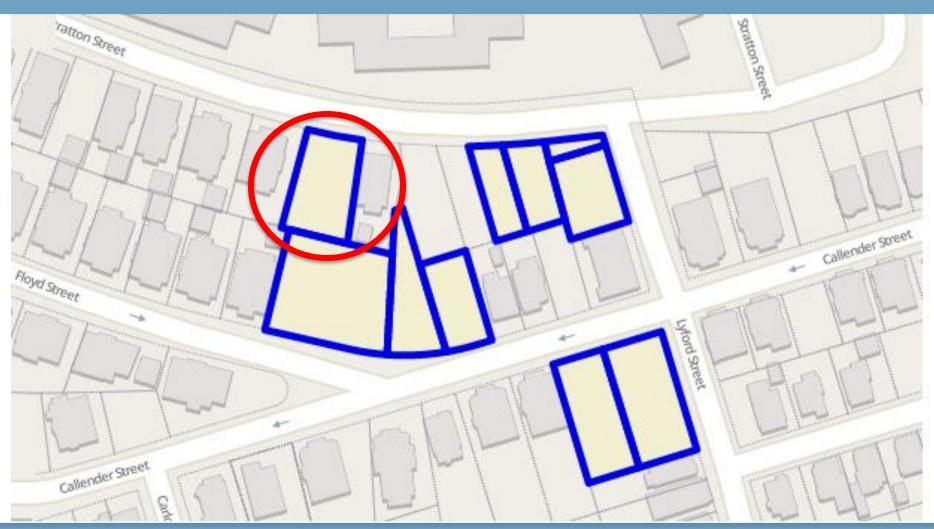
Parcel View

Callender, Floyd Streets






Callender Street



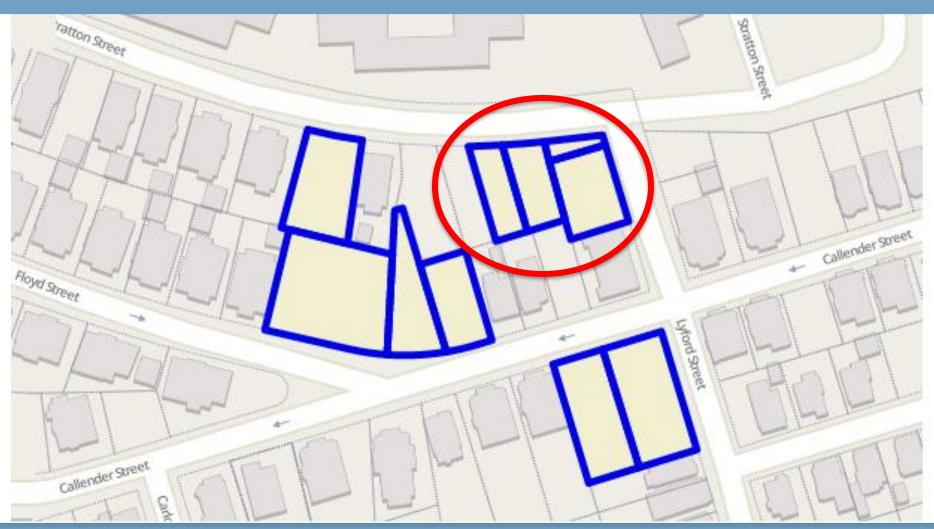


Parcel View
Stratton Street






Stratton Street





Parcel View
Stratton, Lyford Streets





Stratton/Lyford Streets

CITY OF BOSTON, MAYOR MARTIN J. WALSH





CITY OF BOSTON, MAYOR MARTIN J. WALSH

Parcel View

Callender, Lyford Streets





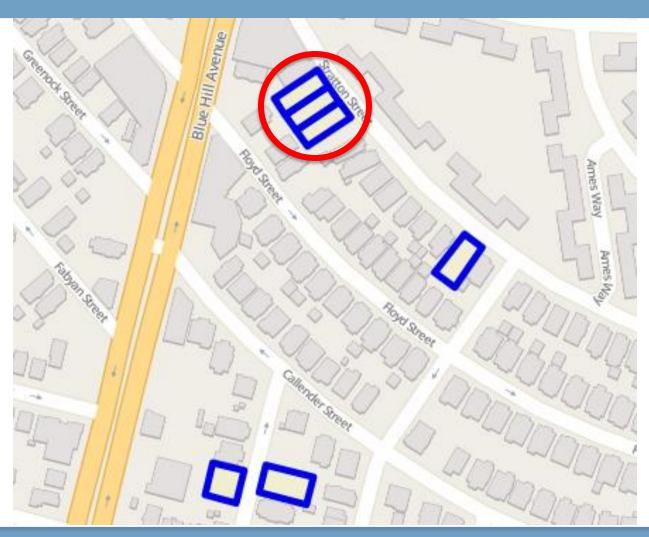
Callender/Lyford Streets

CITY OF BOSTON, MAYOR MARTIN J. WALSH

- 6 Parcels
- 28,113 Square Feet
- Zoning: 3F-5000 (Stratton)
- 3F-6000 (Ashton)









CITY OF BOSTON, MAYOR MARTIN J. WALSH

Parcel View




Stratton Street



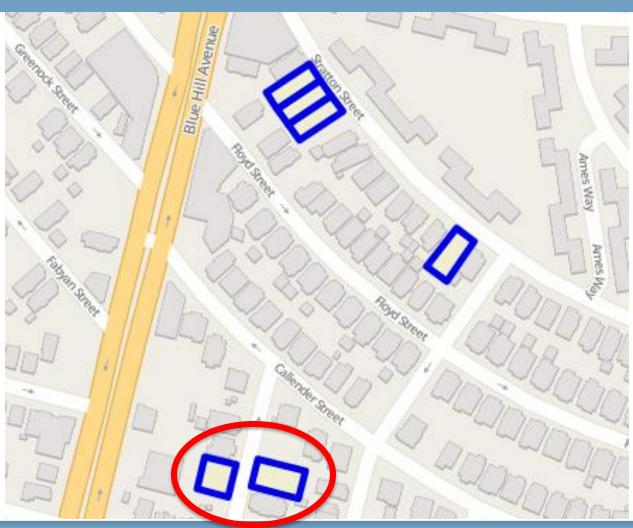


Parcel View






Stratton Street





Ashton Street





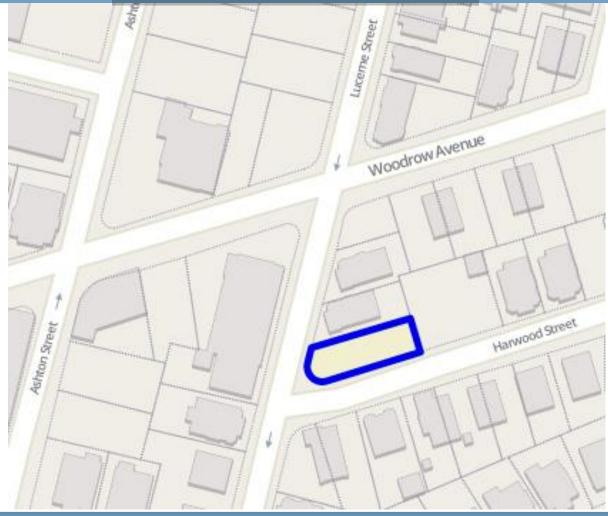
Ashton Street





Ashton Street

- 1 Parcel
- 4,435 Square Feet
- Zoning: 3F-6000

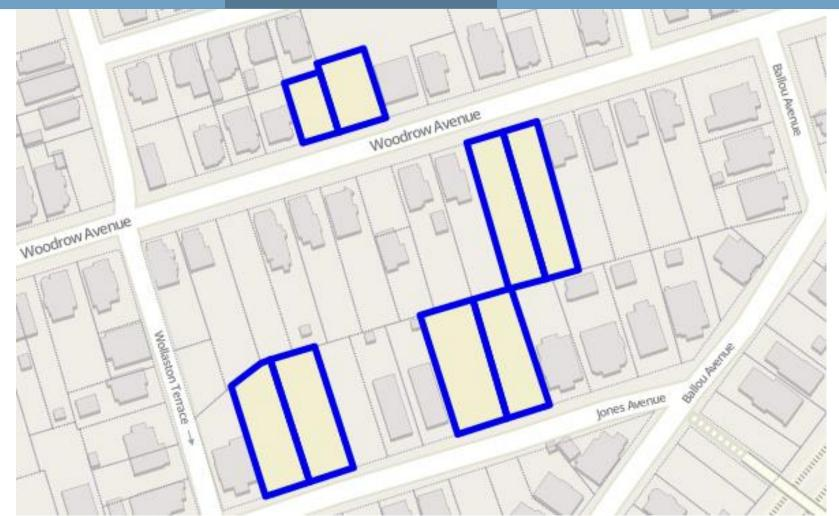






Lucerne Street

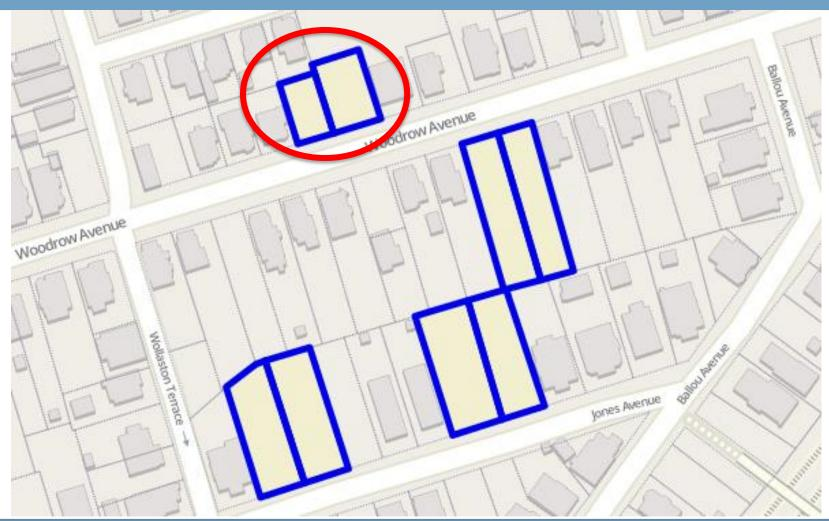
- 8 Parcels
- 44,946 Square Feet
- Zoning: 3F-5000





Parcel View


Woodrow and Jones Avenues





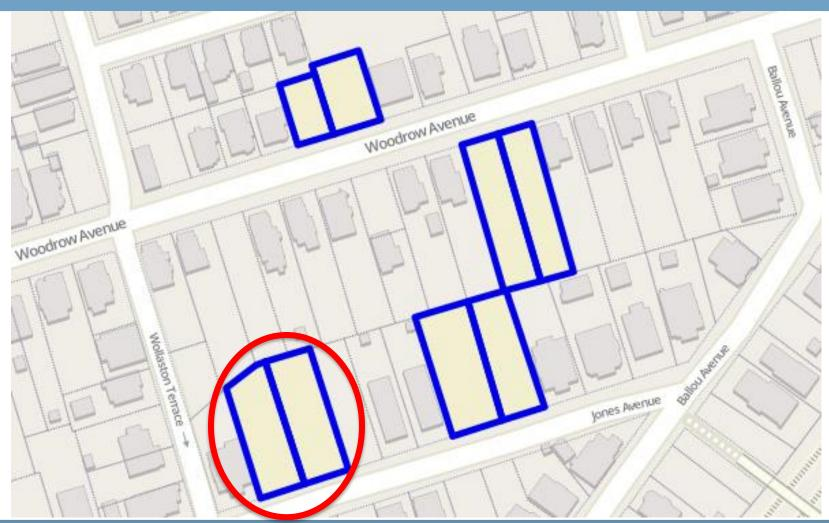
Parcel View

Woodrow Avenue






Woodrow Avenue

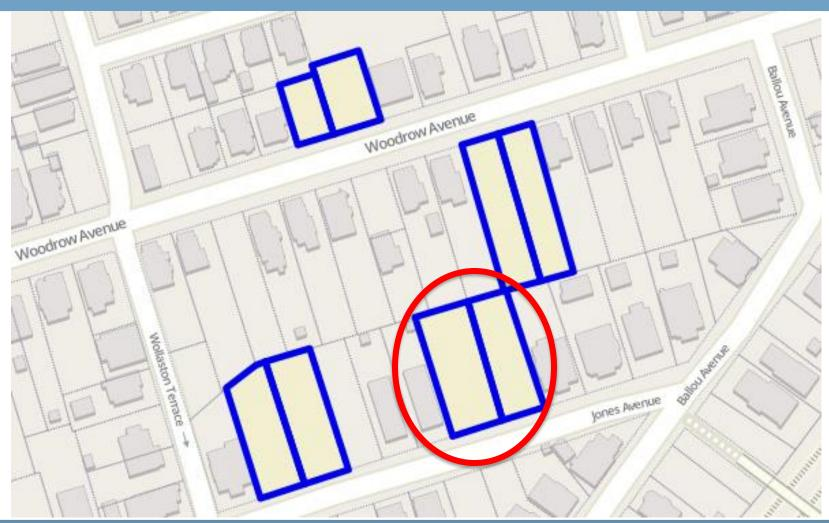




Parcel View










Parcel View





CITY OF BOSTON, MAYOR MARTIN J. WALSH





Two Family Home Example

DEPARTMENT OF NEIGHBORHOOD





Two Family Home Example

DEPARTMENT OF





Side by Side Duplex Example





Single Family Home Example

CITY OF BOSTON, MAYOR MARTIN J. WALSH





Single Family Home Example

Summary

- 27 Parcels total parcels of vacant land
- All parcels total approximately 128,402 square feet
- Zoning is a mixture of 3F-5000 and 3F-6000



Next Steps

- Community meeting with Woodrow/Jones neighborhood group
- Community meetings with neighborhood groups and abutters around preferred use of individual sites
- Draft RFP based on community meetings
- Follow up community meeting with neighborhood groups/abutters to discuss RFP and home designs before RFP is released
- Community meetings after RFP responses are due



DND Contact

Tom McKay, Development Officer (617) 635-0182 thomas.mckay@boston.gov

