



Alley (North) Elevation



Building Elevations

Advisory Hearing 1

January 26, 2017

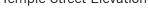








Alley (North) Elevation







January 26, 2017





Alley (North) Elevation



December Building Elevations Formal Hearing 2 January 26, 2017





Locus Map


January 26, 2017

DEVELOPER : JDMD Owner, LLC







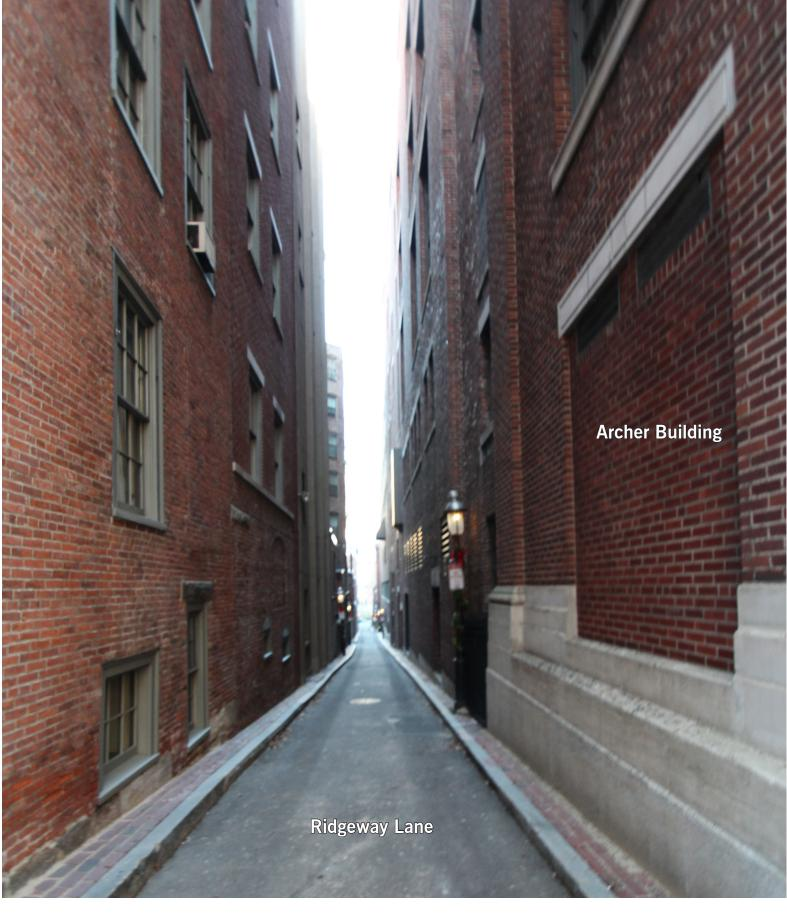


Existing Conditions Archer Building January 26, 2017

DEVELOPER : JDMD Owner, LLC







Existing Conditions
Archer & Donahue Buildings

January 26, 2017

DEVELOPER : JDMD Owner, LLC












Existing Conditions
Donahue Building &
Temple Street Park

January 26, 2017









Existing Conditions Donahue Building January 26, 2017





Aerial Perspective Existing Conditions

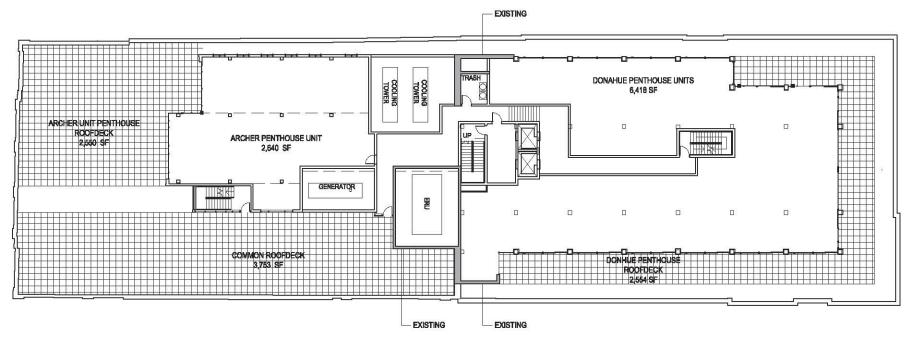
January 26, 2017





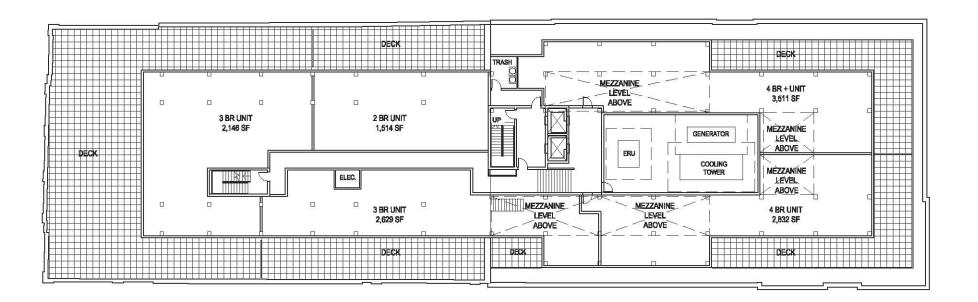
Aerial Perspective Existing Conditions January 26, 2017





REVISED PENTHOUSE FLOOR PLAN

SCALE: 1/32" = 1'-0"



PREVIOUS PENTHOUSE FLOOR PLAN

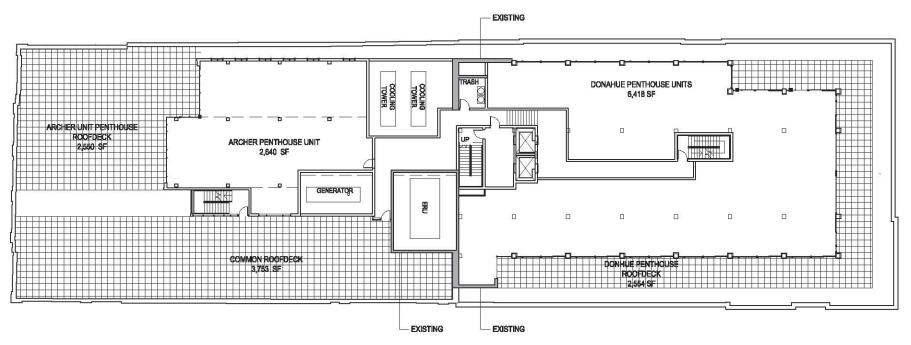
SCALE: 1/32" = 1'-0"





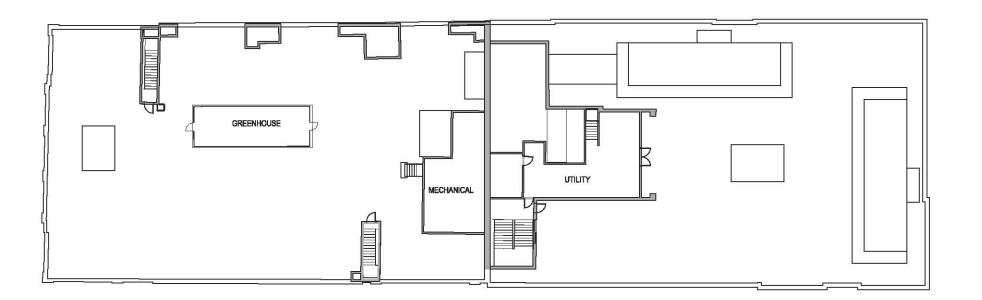
January 26, 2017





REVISED PENTHOUSE FLOOR PLAN

SCALE: 1/32" = 1'-0"



EXISTING PENTHOUSE FLOOR PLAN

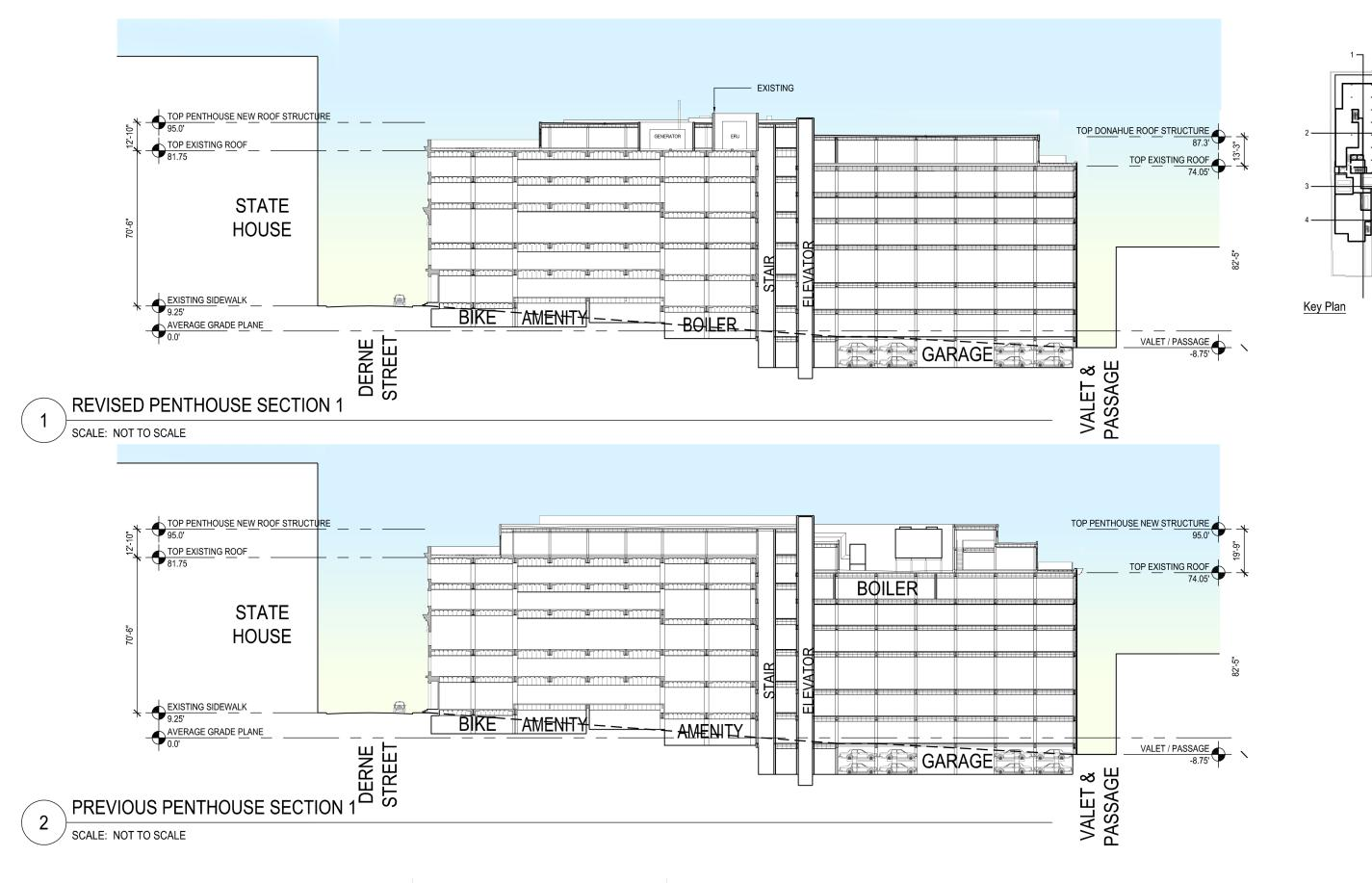
SCALE: 1/32" = 1'-0"





January 26, 2017





Penthouse Section s

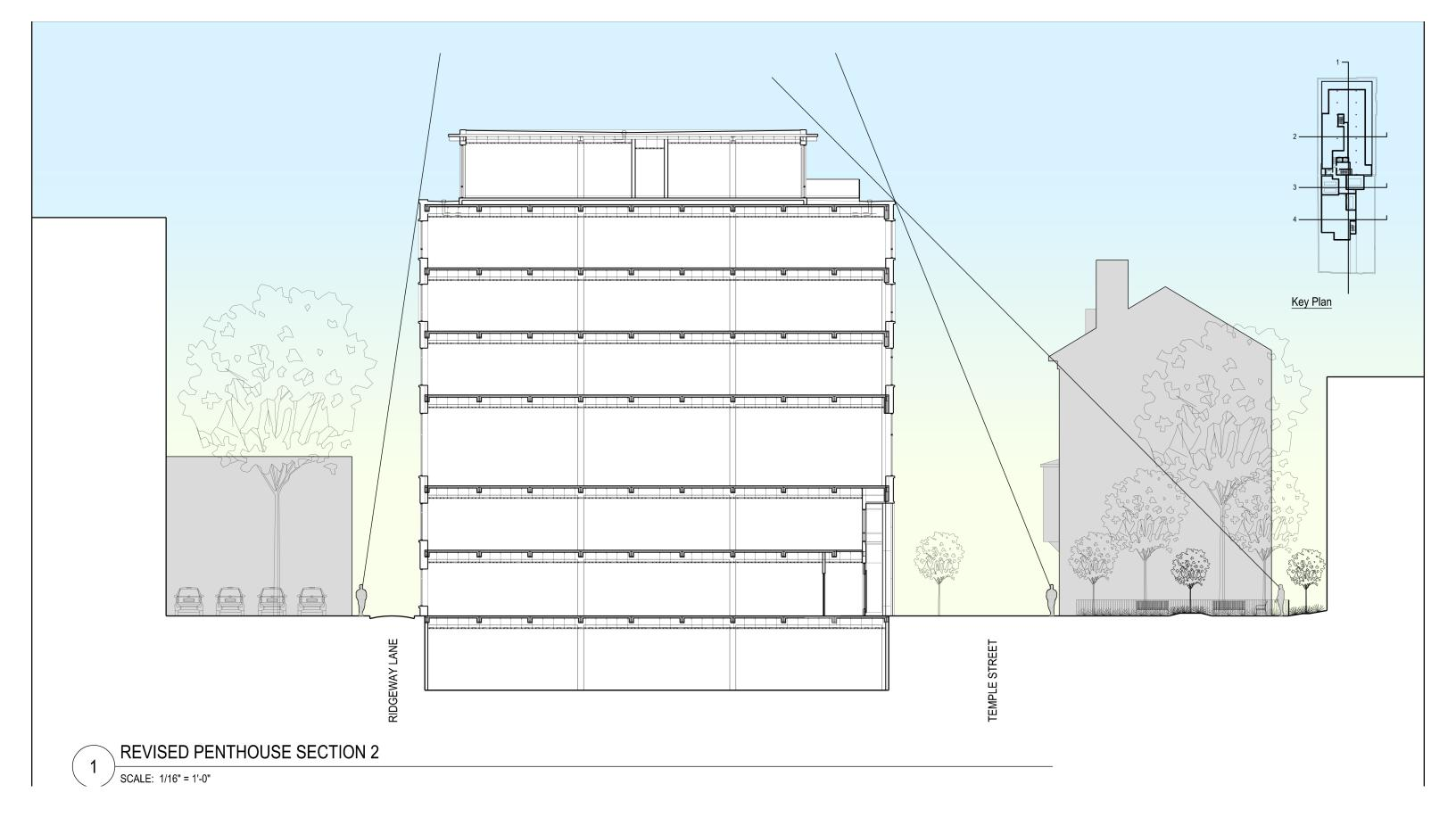
January 26, 2017

DEVELOPER : JDMD Owner, LLC

ARCHITECT : The Architectural Team



14188

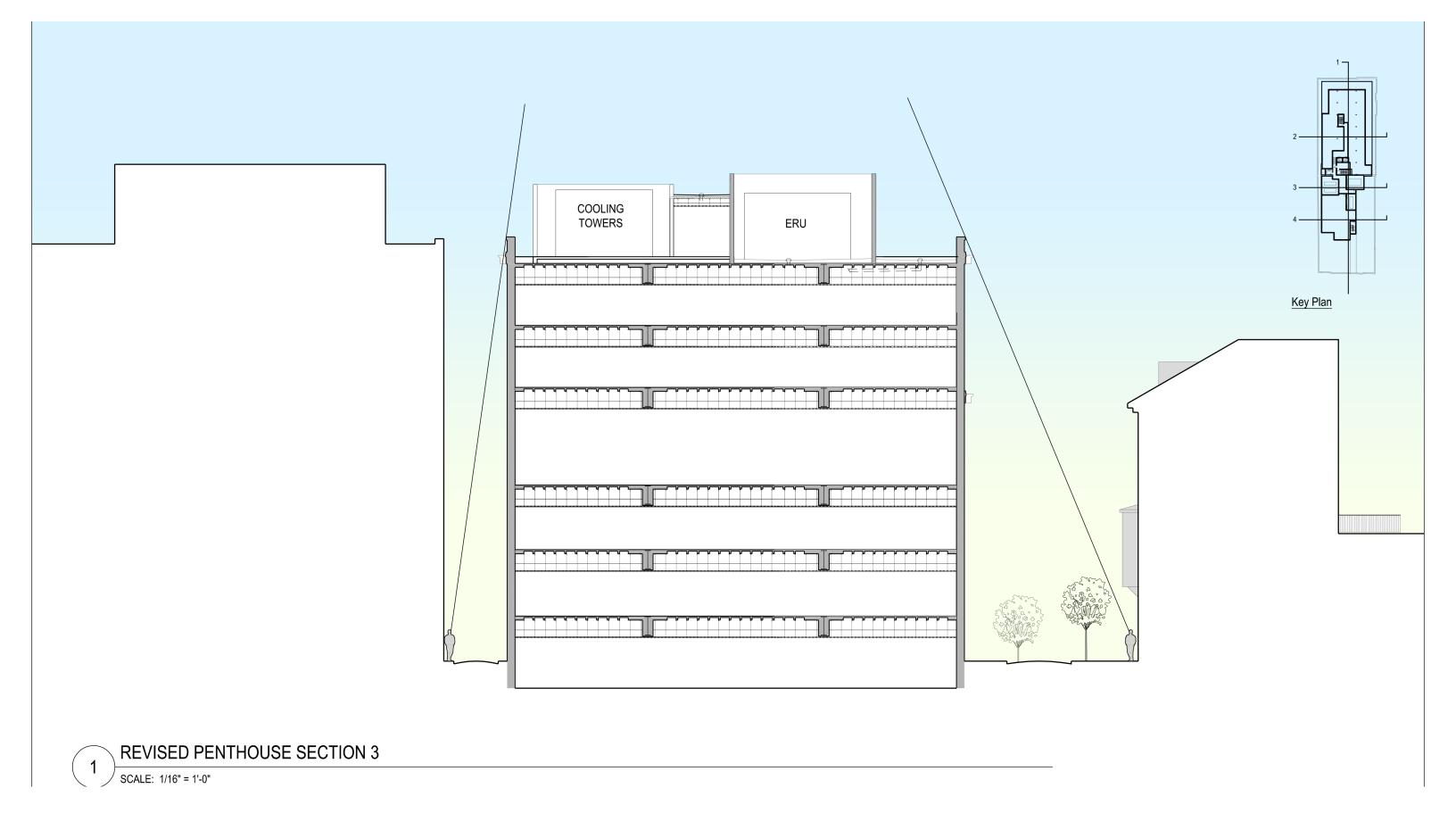


Penthouse Section 2

January 26, 2017

DEVELOPER : JDMD Owner, LLC





Penthouse Section 3

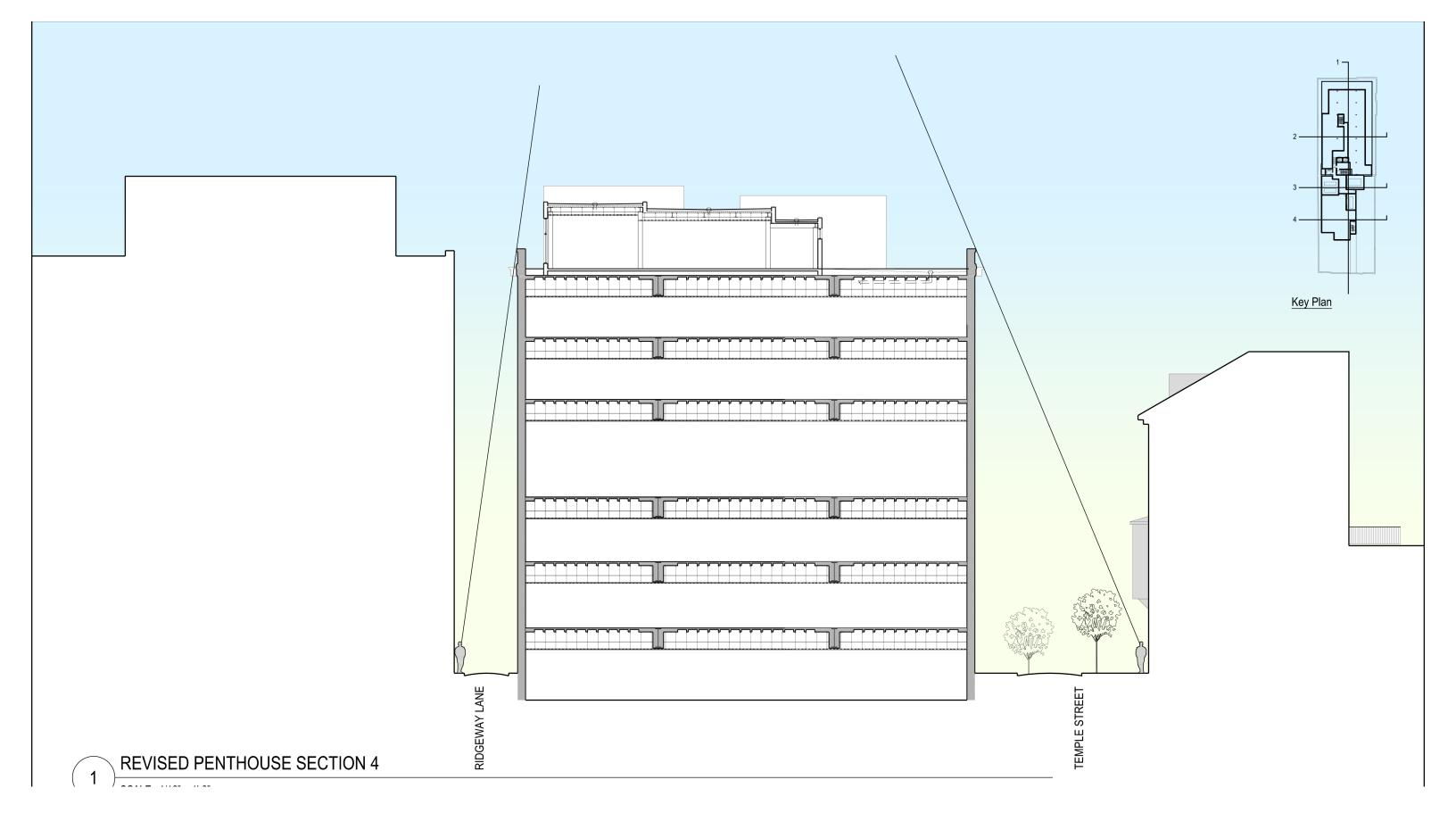
January 26, 2017

DEVELOPER : JDMD Owner, LLC

ARCHITECT : The Architectural Team



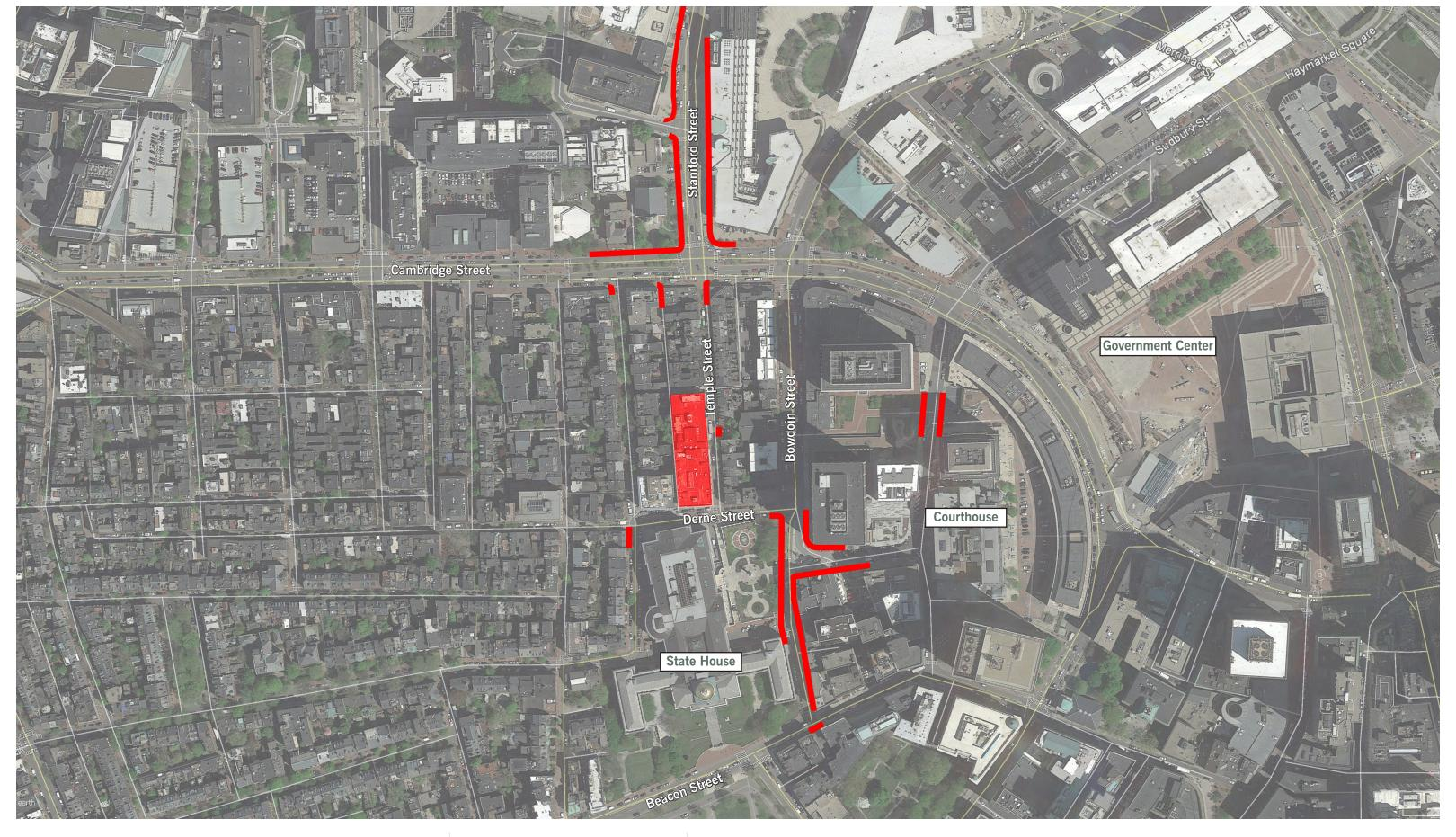
14188



Penthouse Section 4

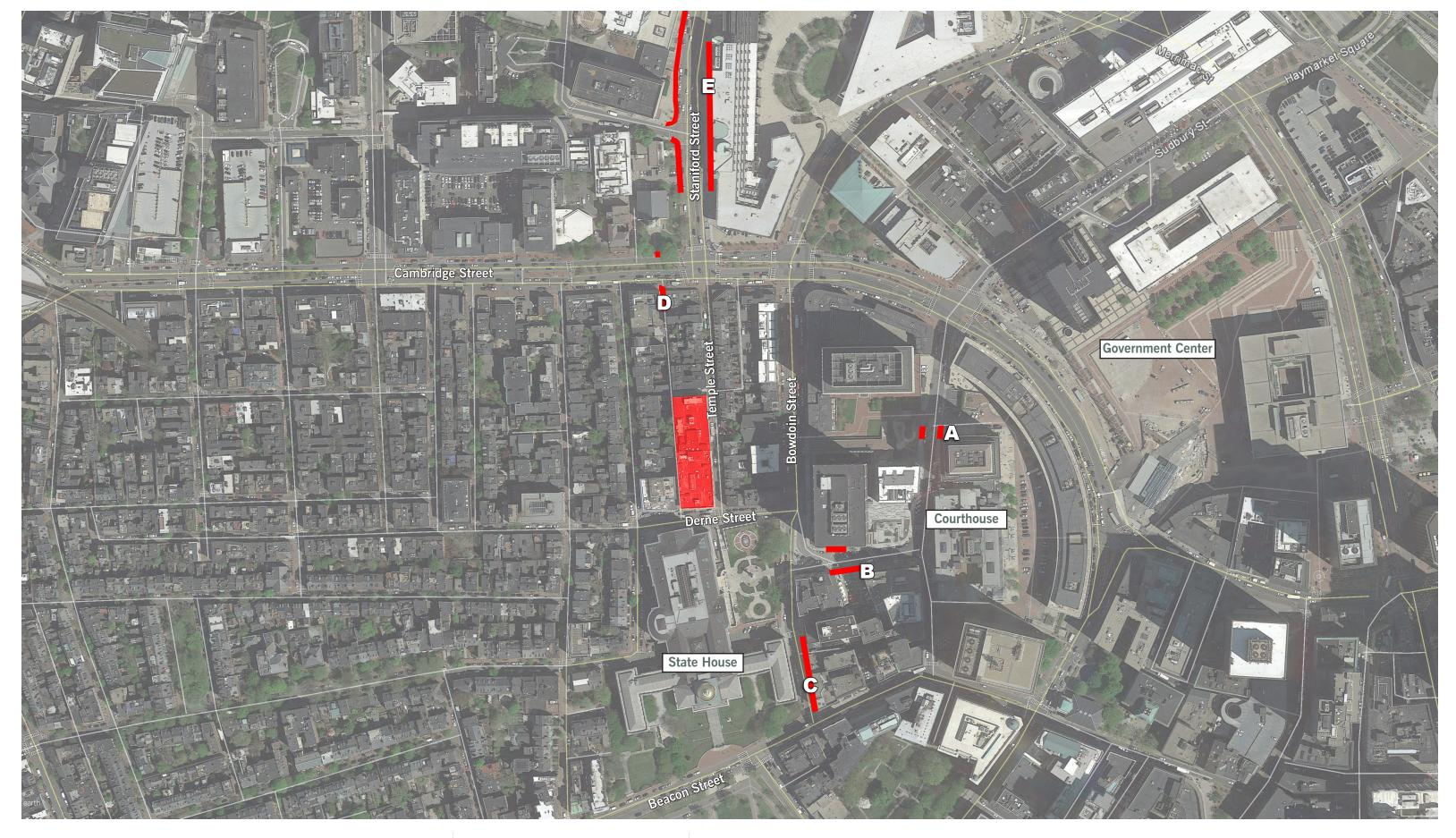
January 26, 2017






Previous Design Seventh Floor Visibility Neighborhood Plan January 26, 2017





Revised Design Seventh Floor Visibility Neighborhood Plan January 26, 2017





View A from Somerset Street

January 26, 2017





View B from Ashburton Place

January 26, 2017






View C from Bowdoin Street

January 26, 2017

DEVELOPER : JDMD Owner, LLC





View D from Ridgeway Lane

January 26, 2017

DEVELOPER : JDMD Owner, LLC





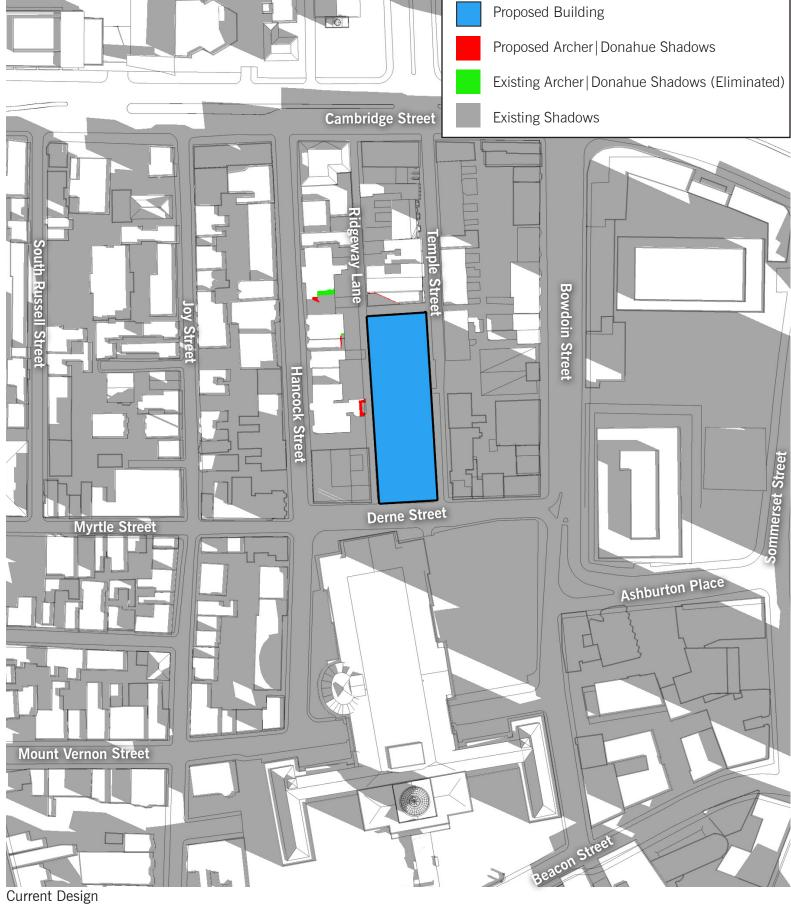
View E from Staniford Street

January 26, 2017

DEVELOPER : JDMD Owner, LLC

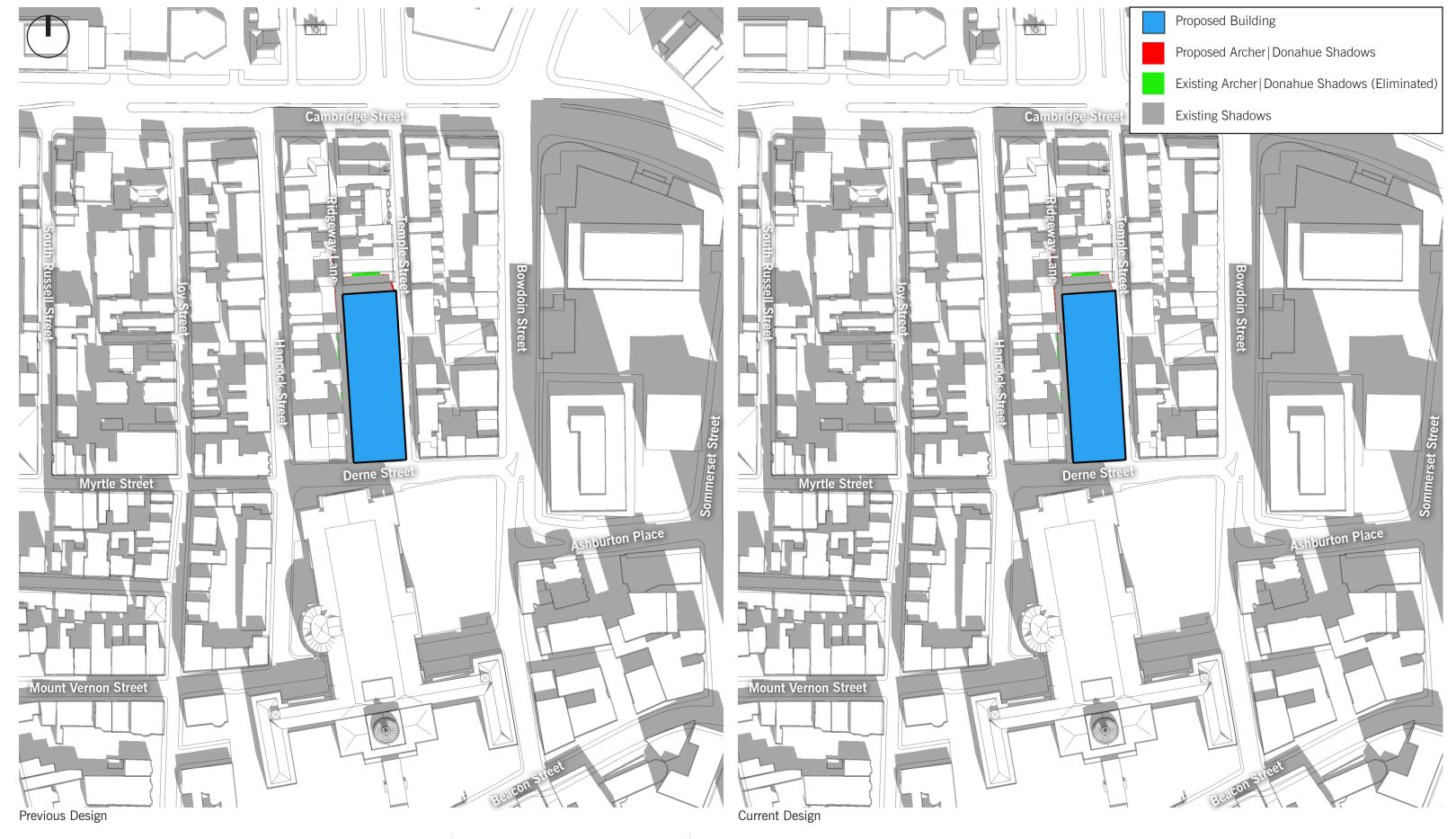






Shadow Study March 21 @ 9:00AM January 26, 2017





Shadow Study March 21 @ 12:00PM January 26, 2017





Shadow Study March 21 @ 3:00PM January 26, 2017

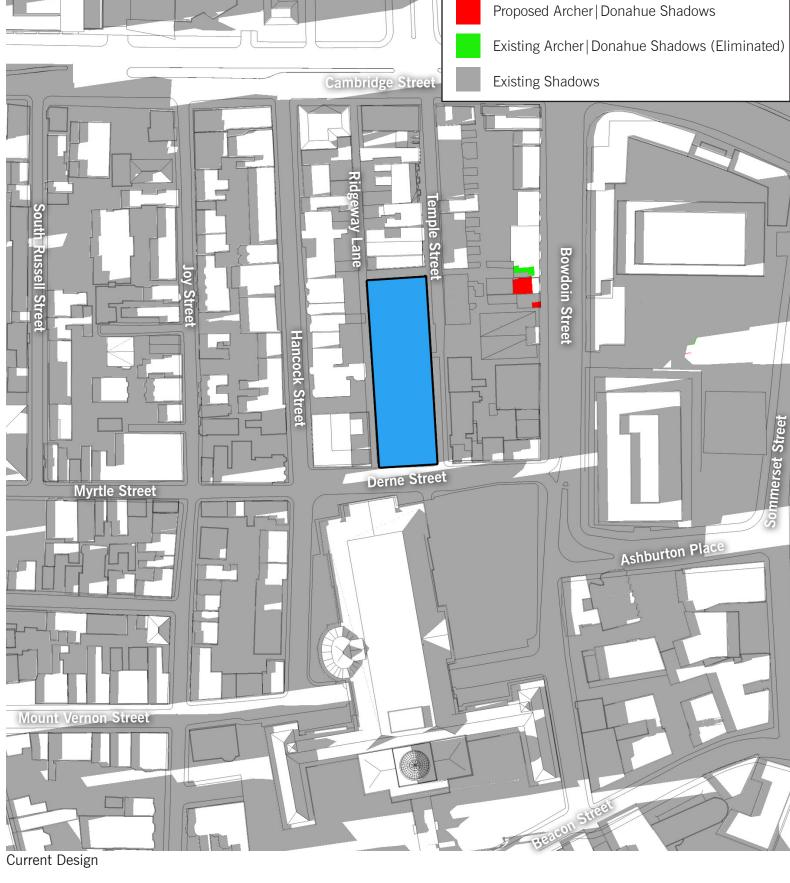
DEVELOPER : JDMD Owner, LLC

ARCHITECT : The Architectural Team

14188







Proposed Building

Donahue Archer Boston, MA

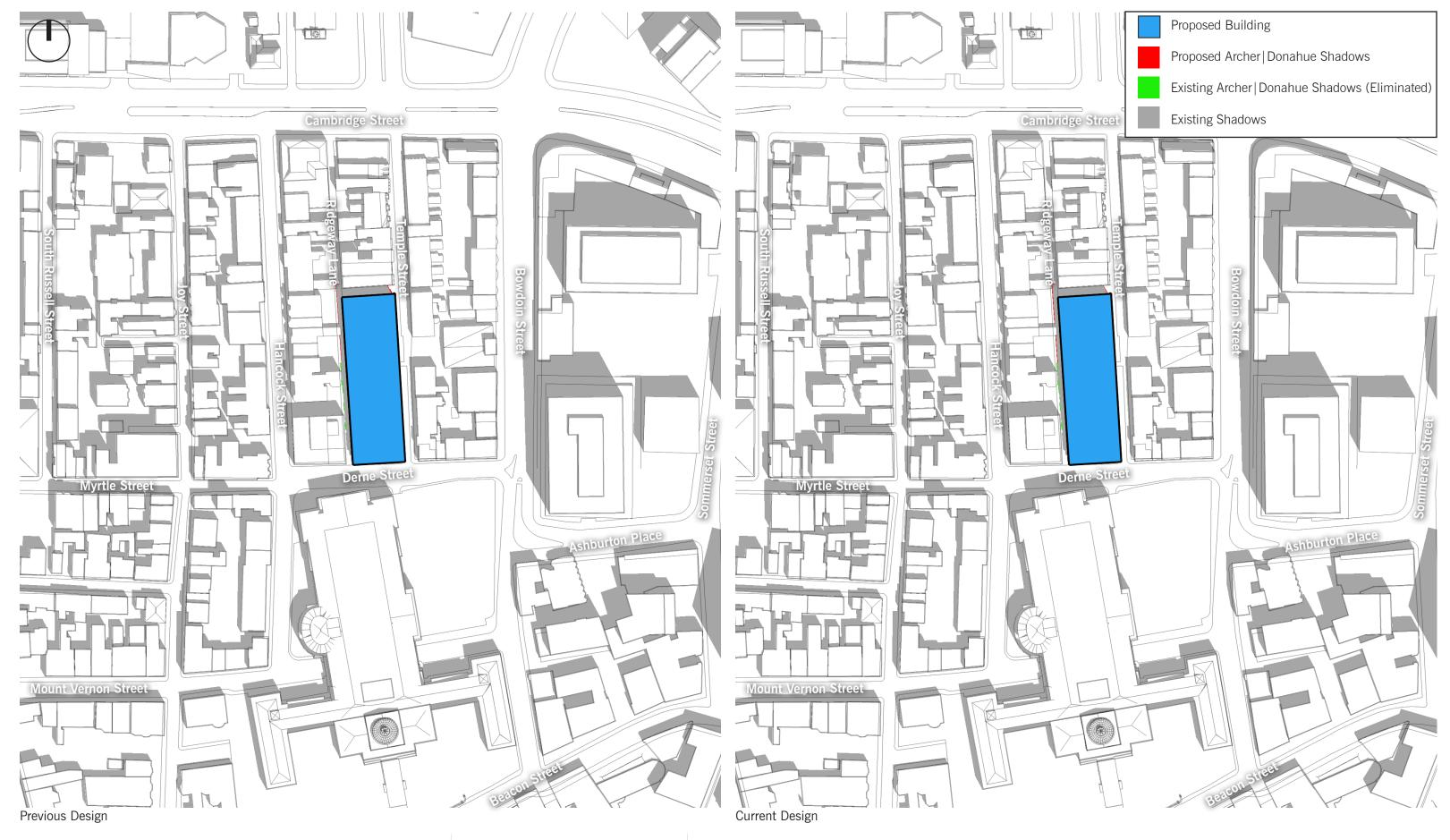
Shadow Study March 21 @ 6:00PM January 26, 2017





Shadow Study June 21 @ 9:00AM January 26, 2017





Shadow Study June 21 @ 12:00PM January 26, 2017

DEVELOPER : JDMD Owner, LLC

ARCHITECT : The Architectural Team

14188





Shadow Study June 21 @ 3:00PM January 26, 2017

DEVELOPER : JDMD Owner, LLC

ARCHITECT : The Architectural Team

14188







Shadow Study June 21 @ 6:00PM January 26, 2017

DEVELOPER : JDMD Owner, LLC

ARCHITECT : The Architectural Team



Sommerset Street

Ashburton Place

Proposed Building

Existing Shadows

Bowdoin Street

Proposed Archer | Donahue Shadows

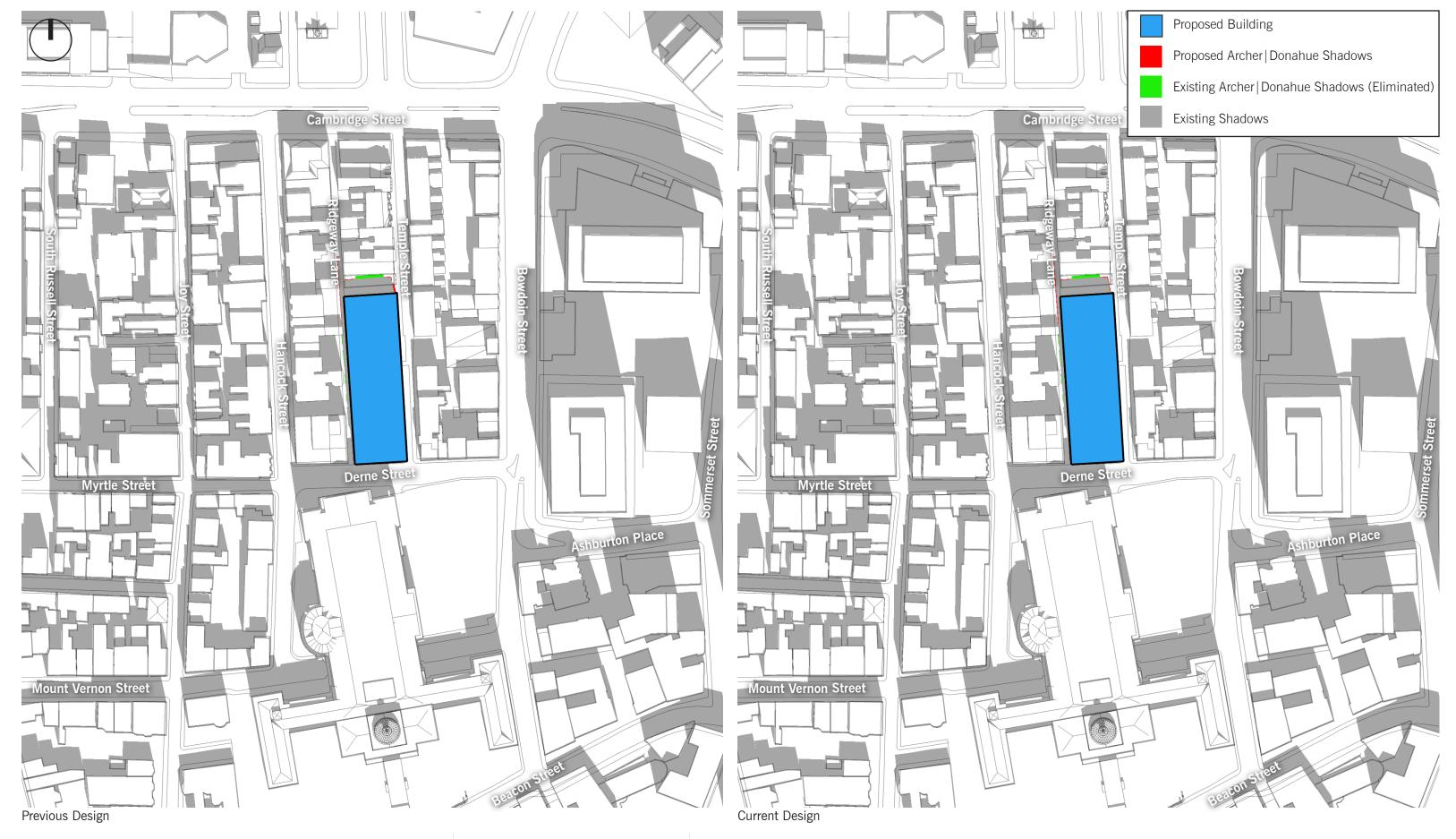
Existing Archer | Donahue Shadows (Eliminated)





Shadow Study September 21 @ 9:00AM January 26, 2017





Shadow Study September 21 @ 12:00PM January 26, 2017





Shadow Study September 21 @ 3:00PM January 26, 2017

DEVELOPER : JDMD Owner, LLC

ARCHITECT : The Architectural Team

14188







Proposed Building

Donahue Archer Boston, MA

Shadow Study September 21 @ 6:00PM January 26, 2017

DEVELOPER : JDMD Owner, LLC ARCHITECT : The Architectural Team tat





Donahue Archer Boston, MA

Shadow Study December 21 @ 9:00AM January 26, 2017





Donahue Archer Boston, MA

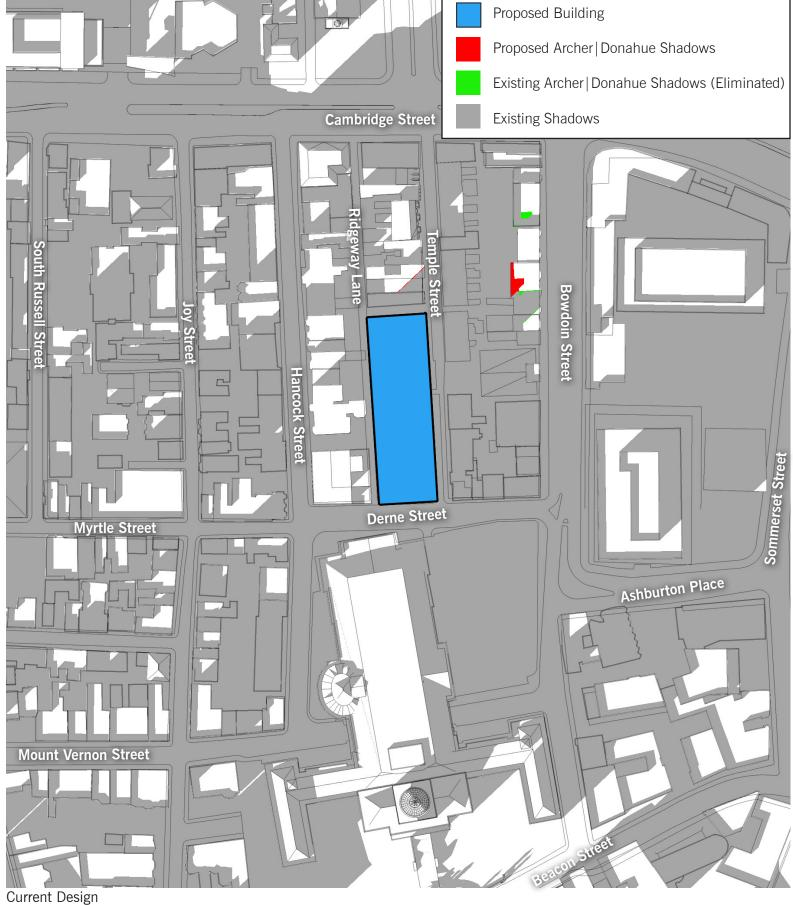
Shadow Study December 21 @ 12:00PM January 26, 2017

DEVELOPER : JDMD Owner, LLC ARCHITECT : The Architectural Team



Ashburton Place





Previous Design

Archer | Donahue

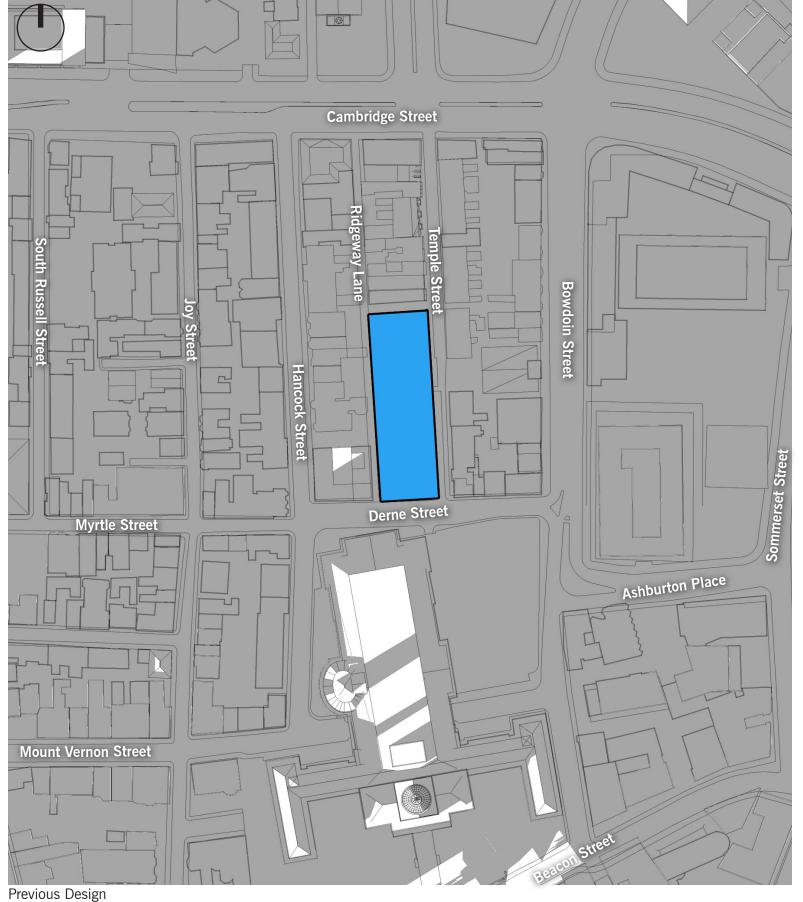
Shadow Study
December 21 @ 3:00PM

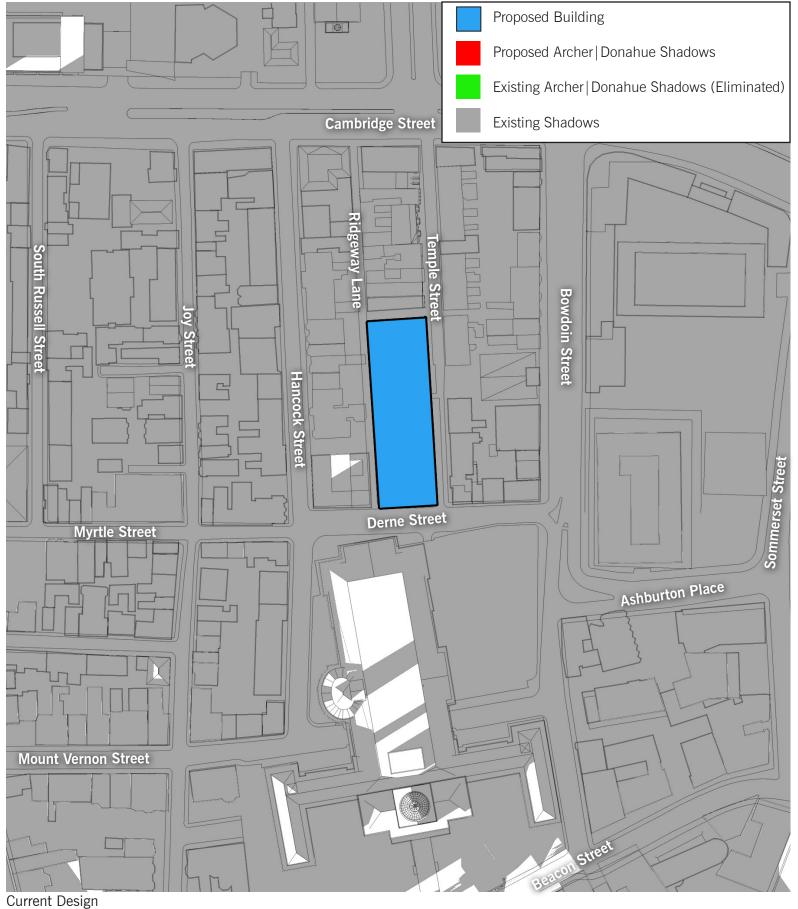
January 26, 2017

DEVELOPER : JDMD Owner, LLC

ARCHITECT : The Architectural Team







Donahue Archer Boston, MA

Shadow Study December 21 @ 6:00PM January 26, 2017

DEVELOPER : JDMD Owner, LLC

ARCHITECT : The Architectural Team





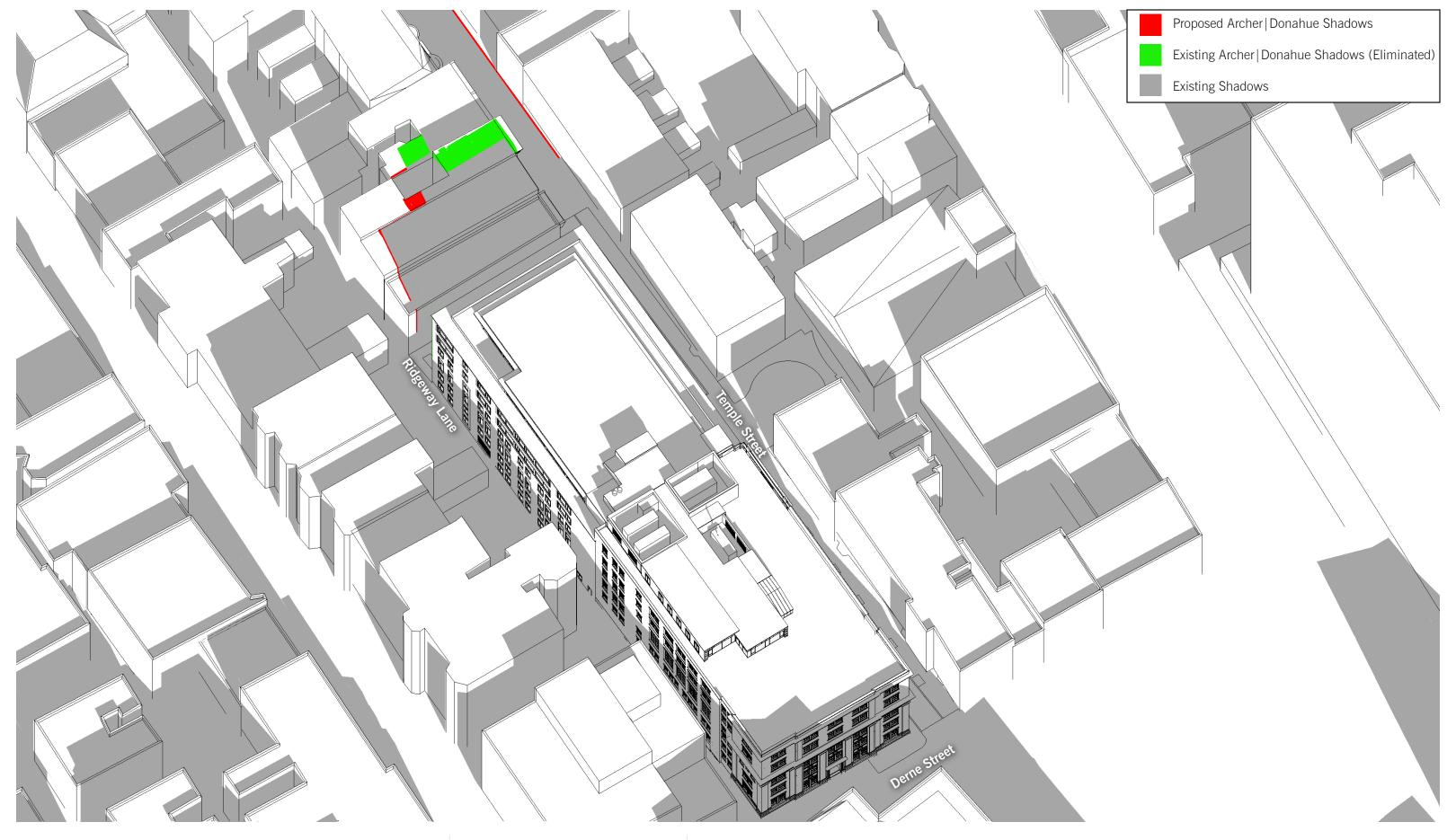
Aerial Shadow Study March 21 @ 3:00PM January 26, 2017





Aerial Shadow Study September 21 @ 3:00PM January 26, 2017





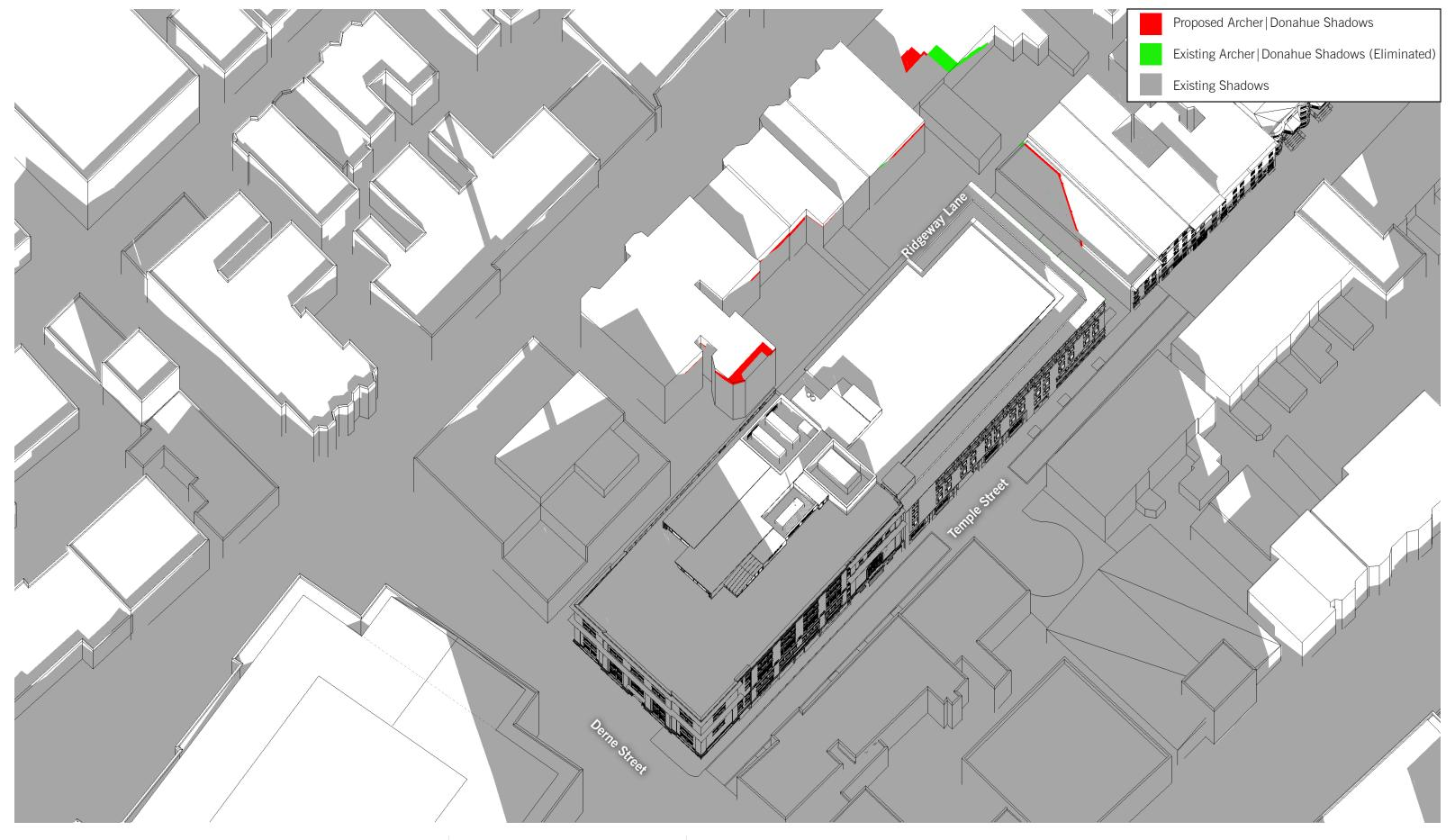
Aerial Shadow Study December 21 @ 12:00PM January 26, 2017





Aerial Shadow Study March 21 @ 9:00AM January 26, 2017





Aerial Shadow Study September 21 @ 9:00AM January 26, 2017





Aerial Shadow Study December 21 @ 9:00AM January 26, 2017





Derne Street Previous Design Elevation

Temple Street Previous Design Elevation

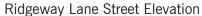




Derne Street Elevation



Temple Street Elevation





Archer Building Elevations

January 26, 2017





Derne Street Existing Elevation

Temple Street Existing Elevation



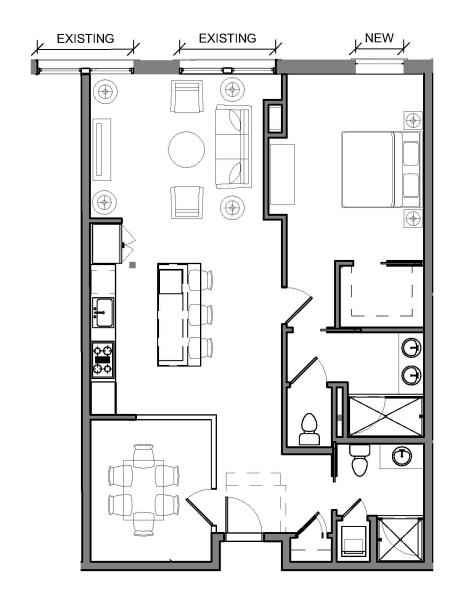


Derne Street Elevation

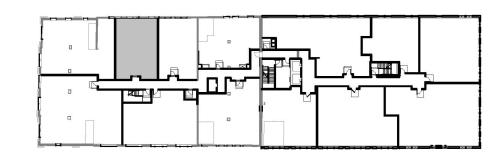


Temple Street Elevation

Ridgeway Lane Street Elevation

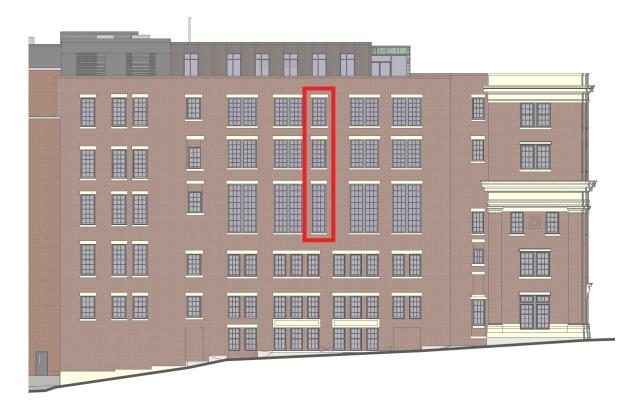


1 Unit Type - A2 - 1 BR Revised
Scale : 1/8" = 1'-0"



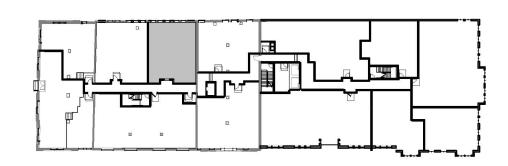
2 Level 4, 5 & 6 Key Plan - A2 Scale: 1/64" = 1'-0"

14188

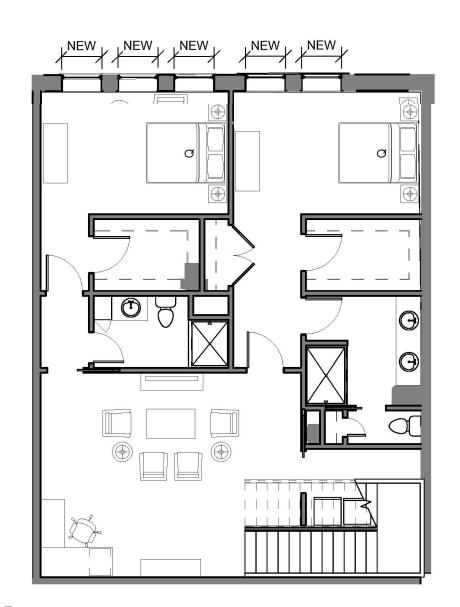


Unit Type A2 1 Bedroom January 26, 2017

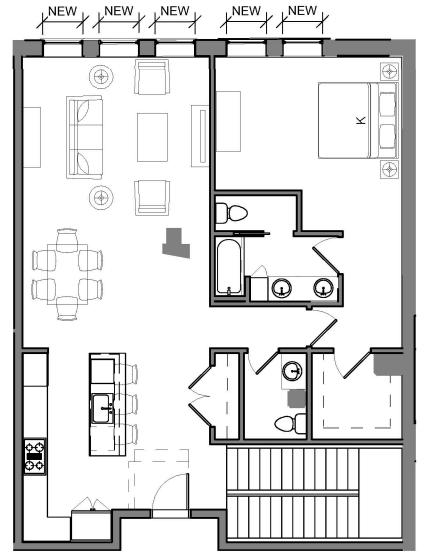




Ground Level Key Plan - C10 Scale: 1/64" = 1'-0"



Unit Type C10 - 3 BR Lower Level - Revised Scale: 1/8" = 1'-0"



Unit Type C10 - 3 BR Upper Level - Revised Scale: 1/8" = 1'-0"



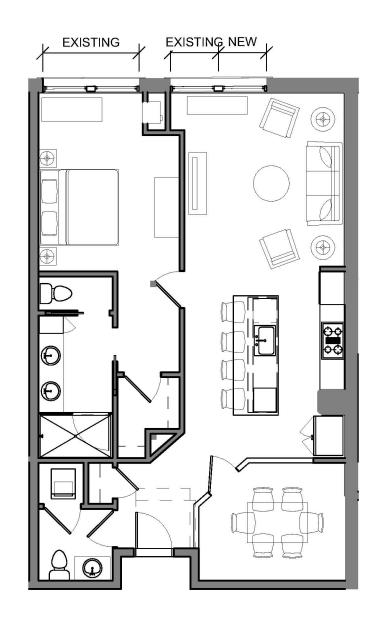
14188

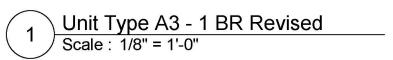
Donahue Archer Boston, MA

Unit Type C10 3 Bedroom

January 26, 2017









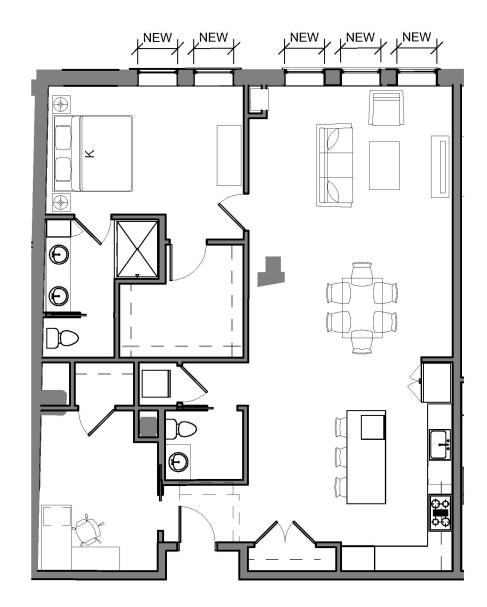
2 Level 4, 5 & 6 Key Plan - A3 Scale: 1/64" = 1'-0"

14188

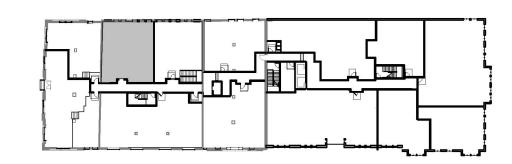


Unit Type A3 1 Bedroom January 26, 2017



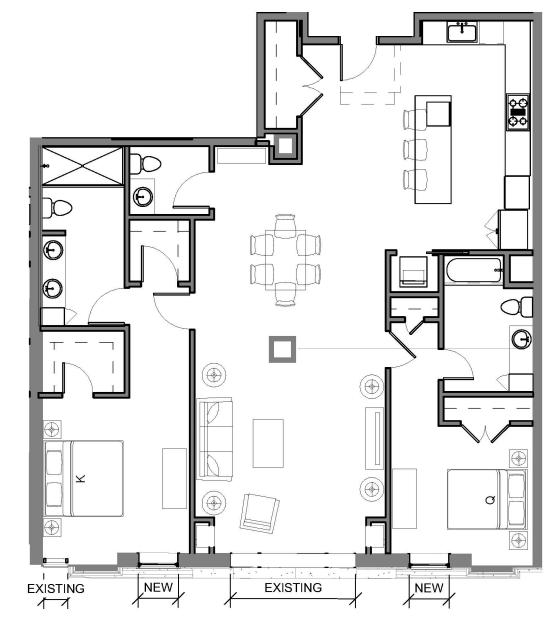


1 Unit Type A6 - 1 BR + Den Revised
Scale: 1/8" = 1'-0"

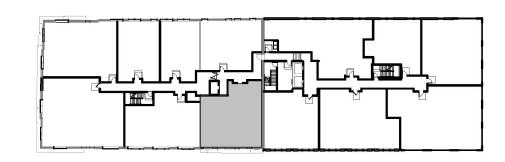


2 Level 2 Key Plan - A6 Scale : 1/64" = 1'-0"

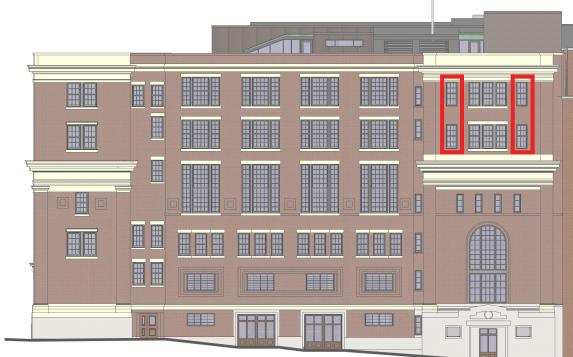




Unit Type - B2 - 2 BR - Revised Scale : 1/8" = 1'-0"



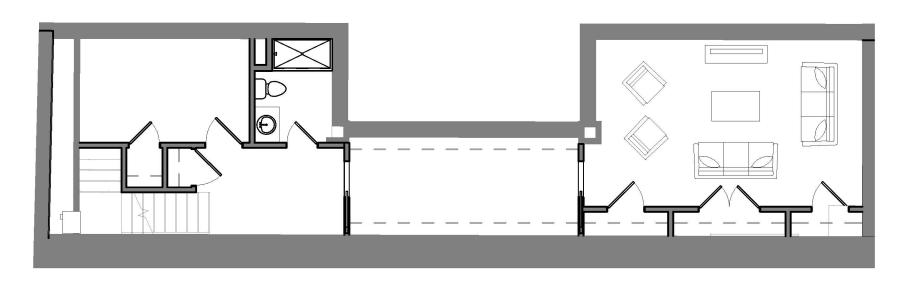
Level 5 & 6 Key Plan - B2 Scale : 1/64" = 1'-0"



14188



Unit Type B8 - 2 BR + Den Upper Level- Revised Scale : 1/8" = 1'-0"

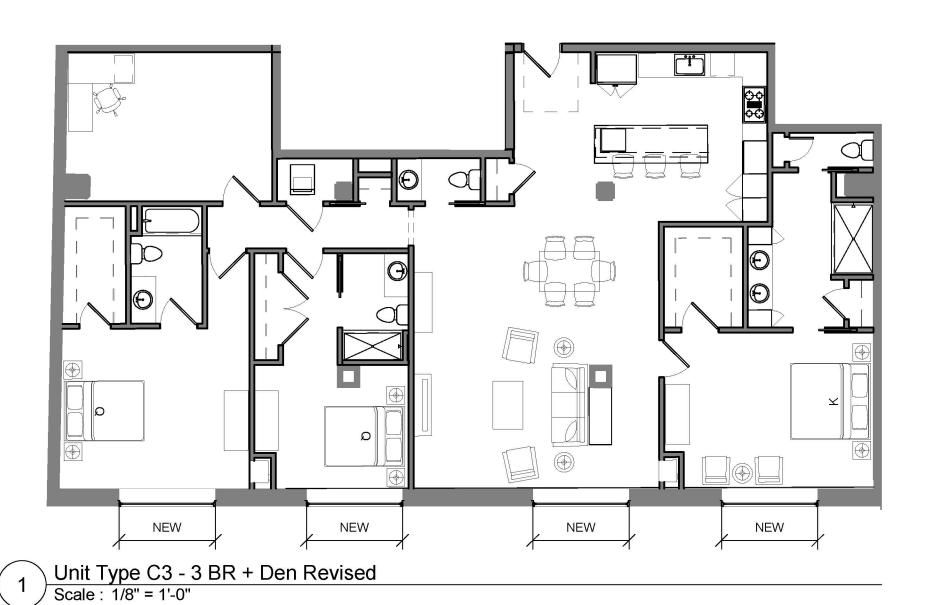


Unit Type B8 - 2 BR+ Den Lower Level- Revised
Scale: 1/8" = 1'-0"

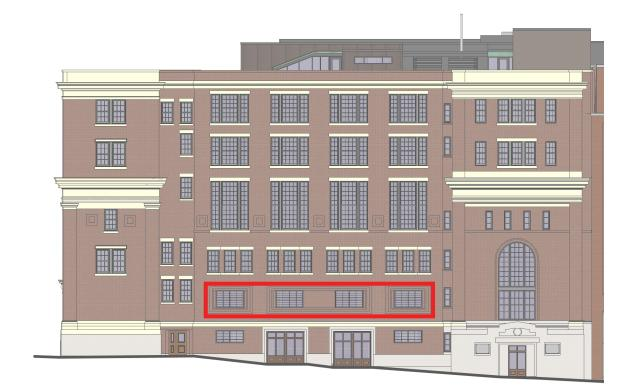


Ground Level Key Plan - B8
Scale: 1/64" = 1'-0"





Level 2 Key Plan - C3 Scale : 1/64" = 1'-0"



14188

Donahue Archer Boston, MA

Unit Type C3 3 Bedroom + Den January 26, 2017





Archer Circa 1920 Original Windows January 26, 2017





Archer Circa 1937 2 Stories Added with Sign January 26, 2017





Archer Circa 2016 Sign & Pediment Removed & Windows Replaced January 26, 2017







Archer Original Windows

January 26, 2017



Original Metal Windows-

Replacement Windows -



Archer | Donahue

Archer Original Metal Windows On Ridgeway Lane January 26, 2017





Donahue Construction Circa 1965 January 26, 2017







January 26, 2017





Archer Circa 1920 Metal Windows January 26, 2017





Archer Circa 1920 Metal Windows January 26, 2017





Archer Circa 1920 Metal Windows January 26, 2017





Archer Circa 1920 Metal Windows January 26, 2017





Archer Circa 1937 Metal Windows January 26, 2017






Archer Circa 1937 Metal Windows January 26, 2017





Archer Circa 1937 Metal Windows January 26, 2017





Archer Circa 1937 Metal Windows January 26, 2017



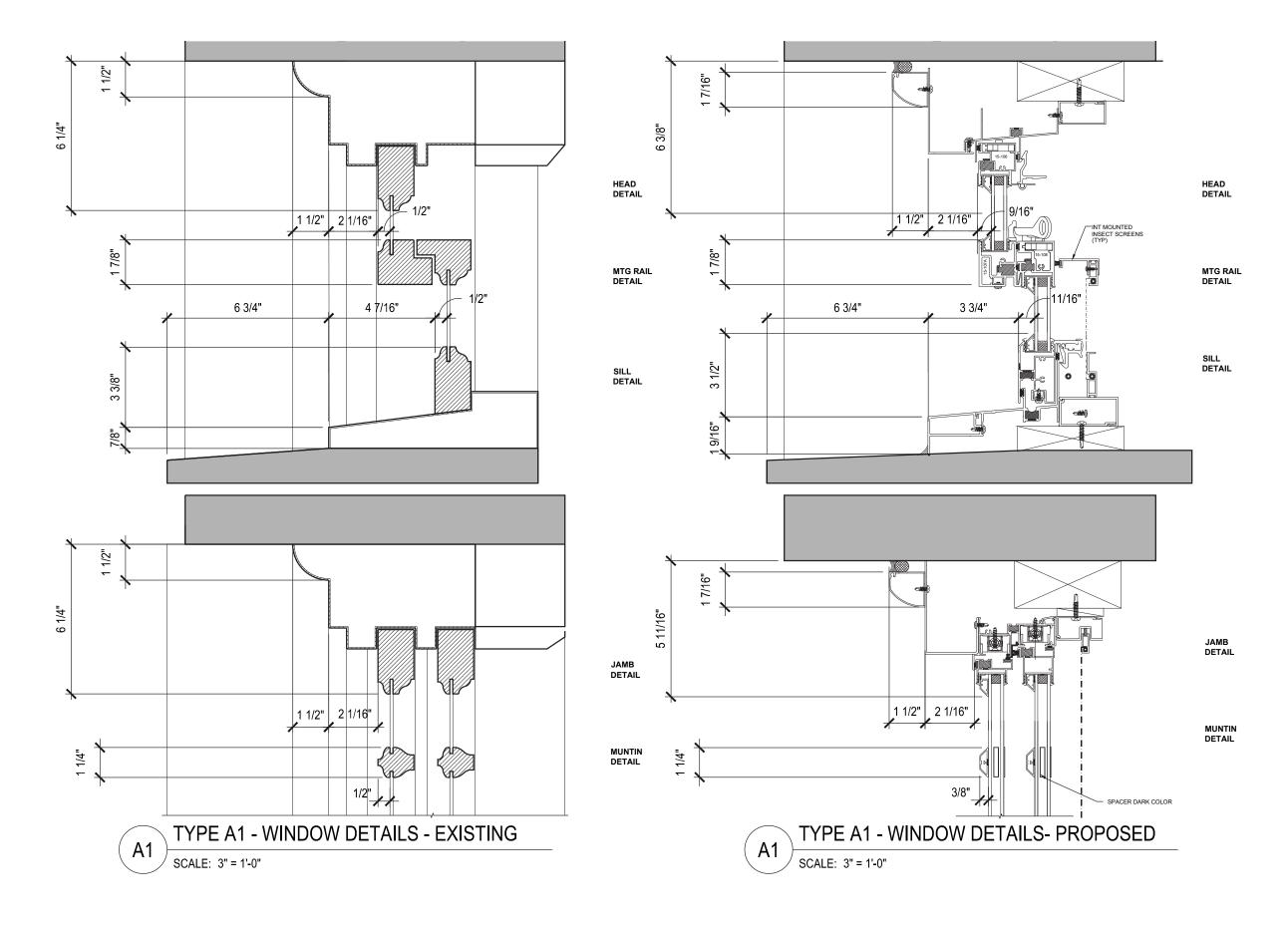


Archer Circa 1937 Metal Windows January 26, 2017

DEVELOPER : JDMD Owner, LLC

ARCHITECT : The Architectural Team







Window Details

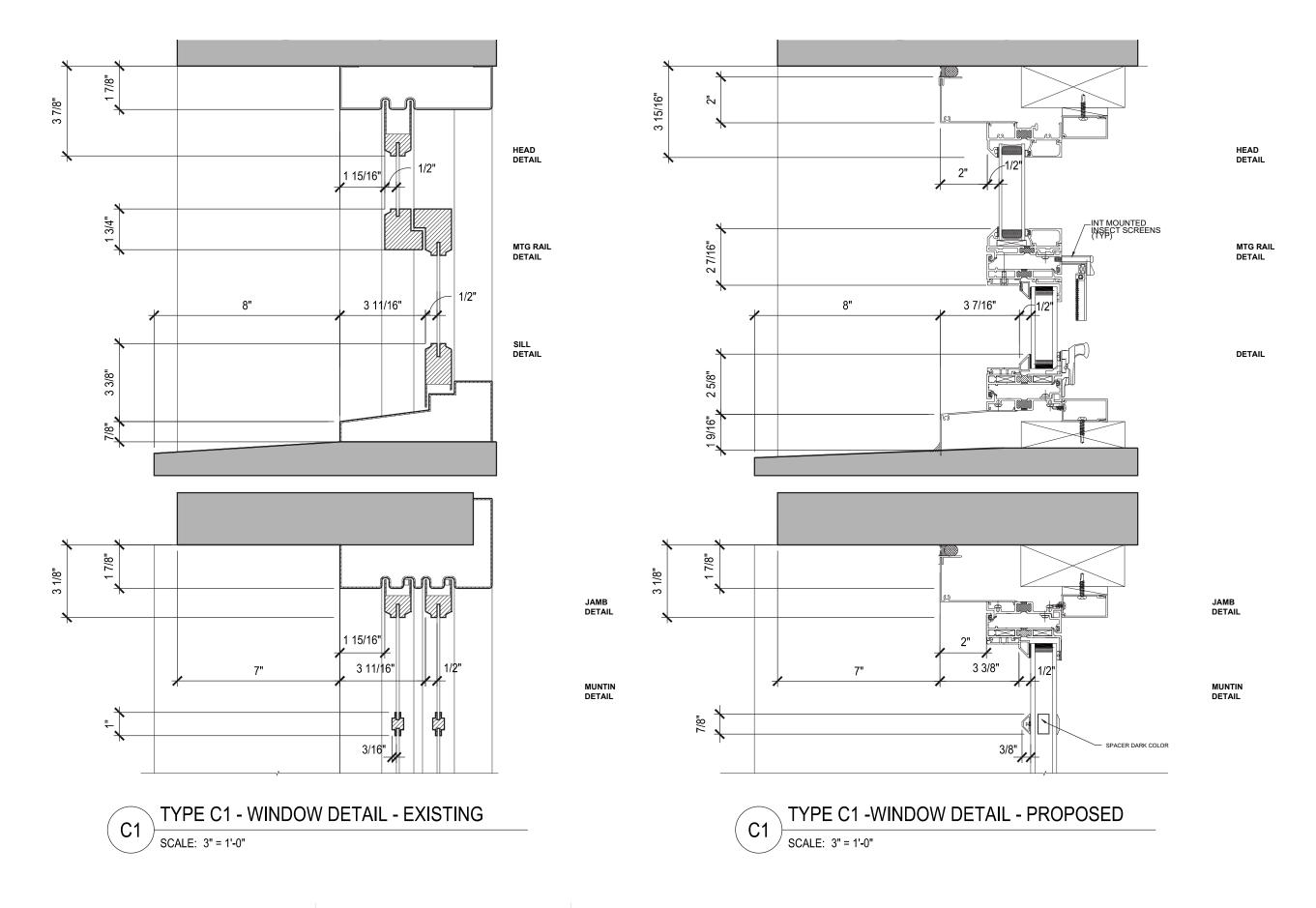
January 26, 2017

DEVELOPER : JDMD Owner, LLC

ARCHITECT : The Architectural Team



14188





Window Details

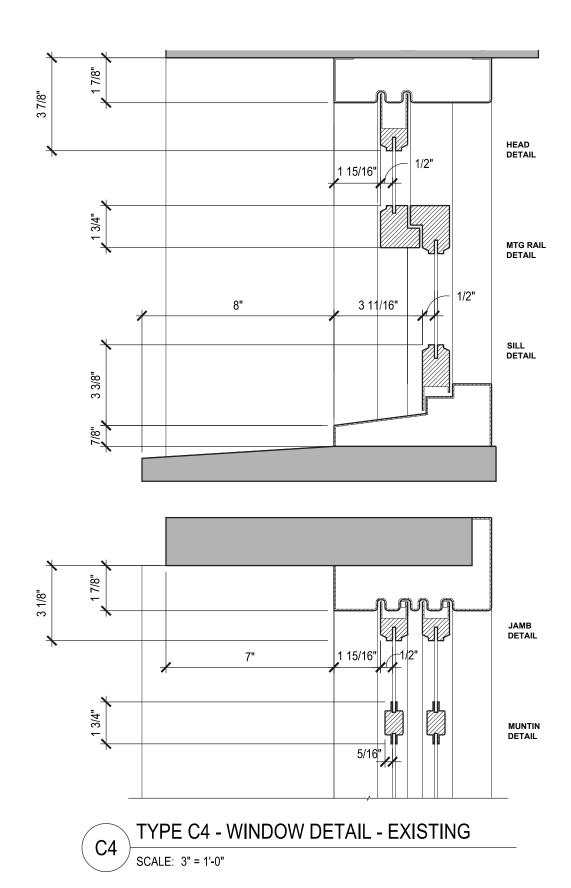
January 26, 2017

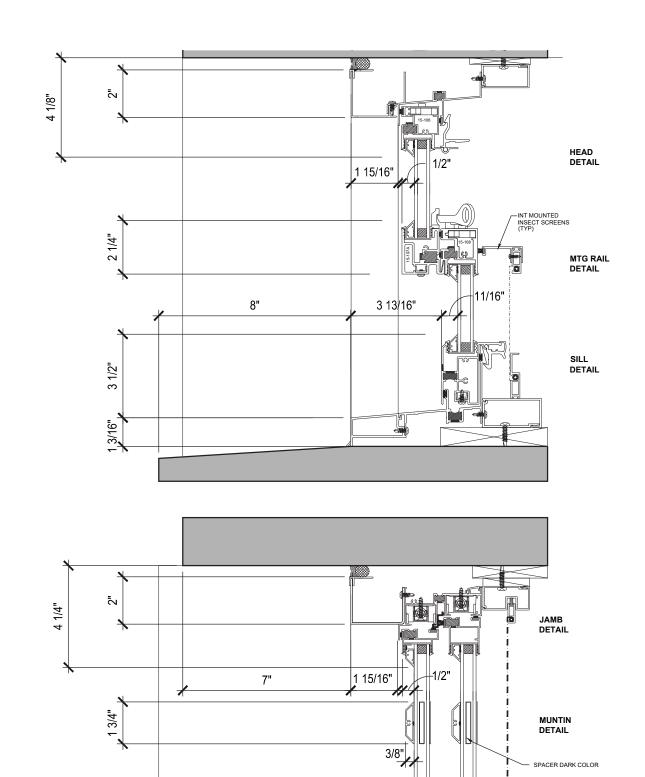
DEVELOPER : JDMD Owner, LLC

ARCHITECT : The Architectural Team



14188





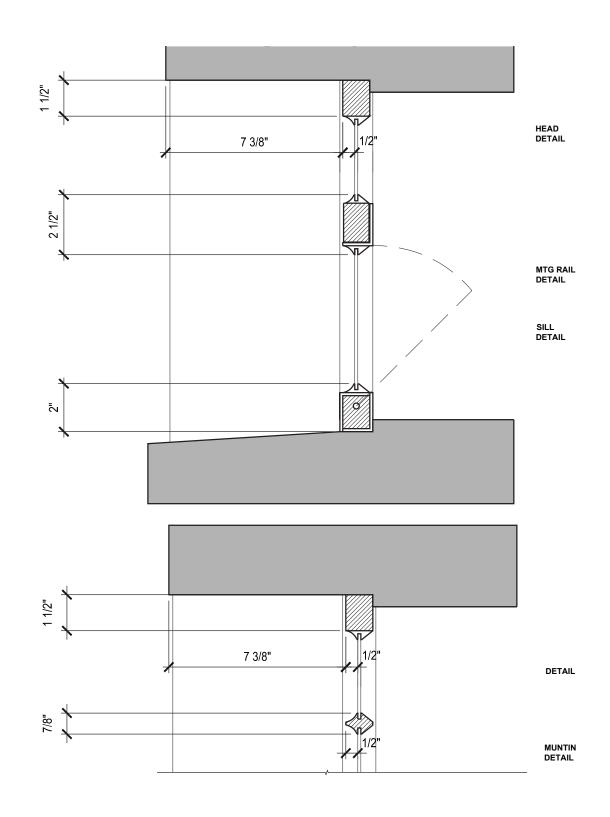


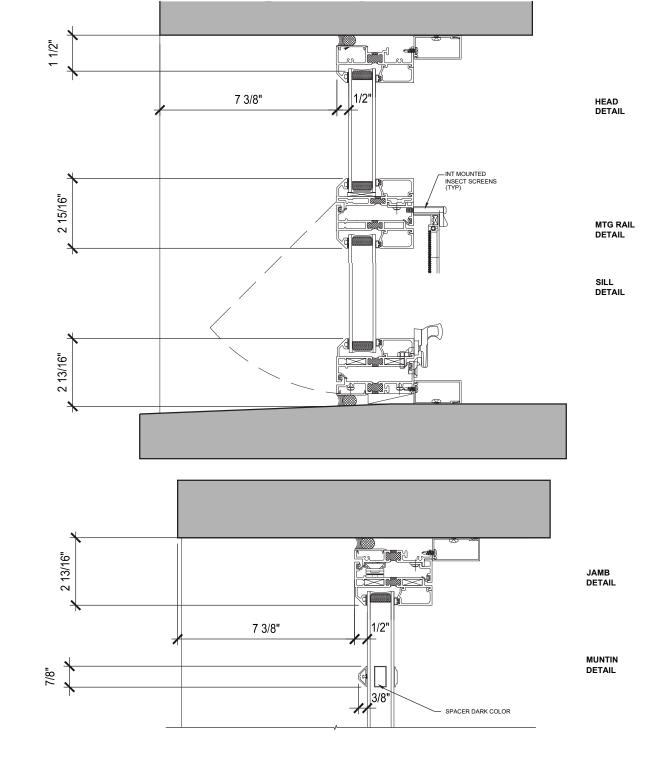


Window Details

January 26, 2017









TYPE D1- WINDOW DETAIL - PROPOSED

SCALE: 3" = 1'-0"

14188



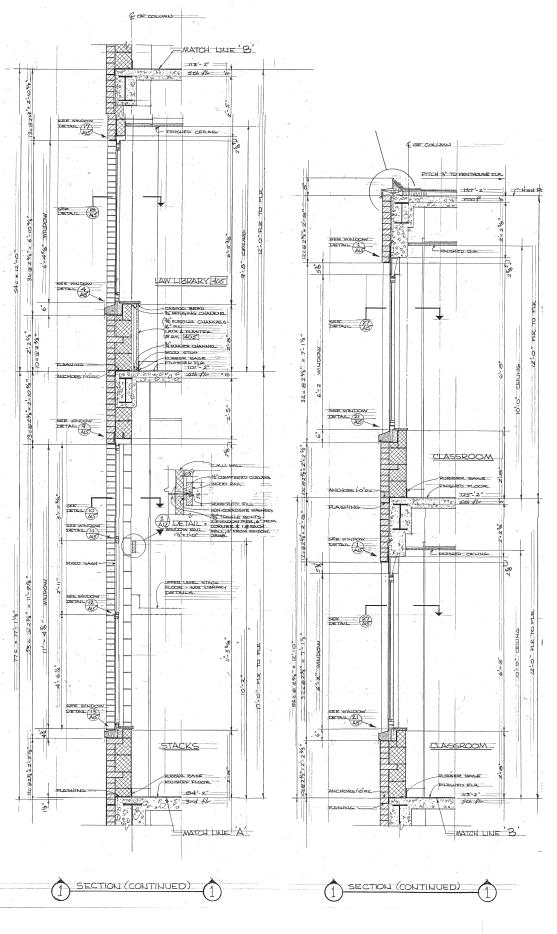
Window Details

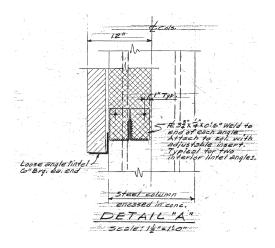
January 26, 2017

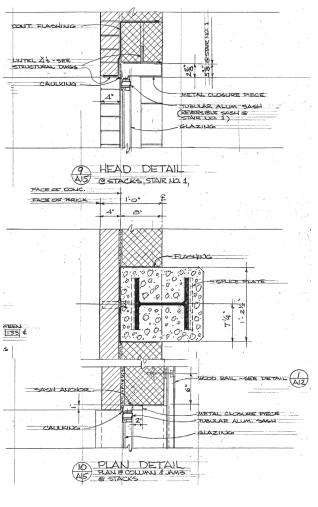
DEVELOPER : JDMD Owner, LLC

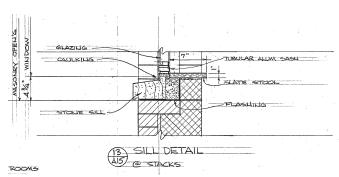
ARCHITECT : The Architectural Team











Donahue Existing Wall Details

January 26, 2017

DEVELOPER : JDMD Owner, LLC

ARCHITECT: The Architectural Team

Excerpt from Hazardous Materials Abatement Specification

At the Donahue Building, exterior door and window caulking and brick substrate were identified with elevated PCB concentrations above applicable TSCA threshold values. As a result, 3-inches of the brick substrate must be removed in all directions surrounding the caulking, along with the entire door and window units themselves including sills. This material must be disposed of as PCB Bulk Product Waste per the TSCA regulations. This abatement must be conducted in accordance with a Performance-Based Disposal in accordance with 40 CFR 761.61(b). USEPA review/notification is not required.

After removal of the PCB Bulk Product caulk in the granite foundation and at doors, the granite should be cleaned by double-wiping with diesel-wetted rags by removal contractor. After caulk is removed and the foundation is cleaned, confirmatory surface wipe samples should be collected for laboratory analysis to confirm the effectiveness of removal.

All other brick façade that will be removed as part of the proposed renovation of the Donahue Building (greater than 3-inch from any caulking) had PCB concentrations less than 1 ppm and can be disposed of as general demolition debris.

Archer Building:

East Façade:

All windows. Approximately 43 windows of different sizes. No surrounding substrate.

South Façade:

• All windows. Approximately 22 windows of different sizes. No surrounding substrate.

West Façade:

No windows.

At the Archer Building, only window glazing sample EBI-A-WG-2 contained PCB above 50 ppm. This window glazing was observed on the east and south façades of the Archer Building. Each window unit must be disposed of as PCB Bulk Product Waste per the TSCA regulations.

r and Donahue Buildings Abatement Specification rne Street and 41 Temple Street, Boston, MA

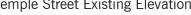
PCB Removal

02 8433 - 139











ARCHITECT : The Architectural Team







Alley (North) December Submission Elevation





Alley (North) Elevation

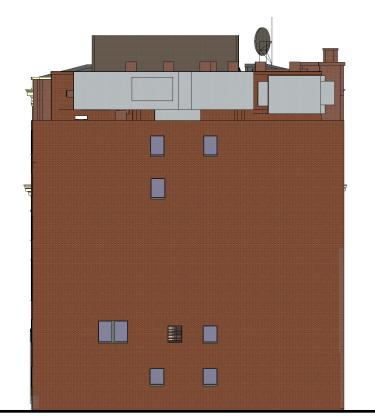


Building Elevations

January 26, 2017







Alley (North) Existing Elevation





Alley (North) Elevation



Building Elevations

5 = 1/1

January 26, 2017







Derne Street December Submission Elevation

Ridgeway Lane December Submission Elevation





Derne Street Elevation

Ridgeway Lane Elevation





January 26, 2017







Derne Street Existing Elevation

Ridgeway Lane Existing Elevation



Derne Street Elevation

Ridgeway Lane Elevation







Temple Street Existing Elevation

Temple Street Elevation

14188



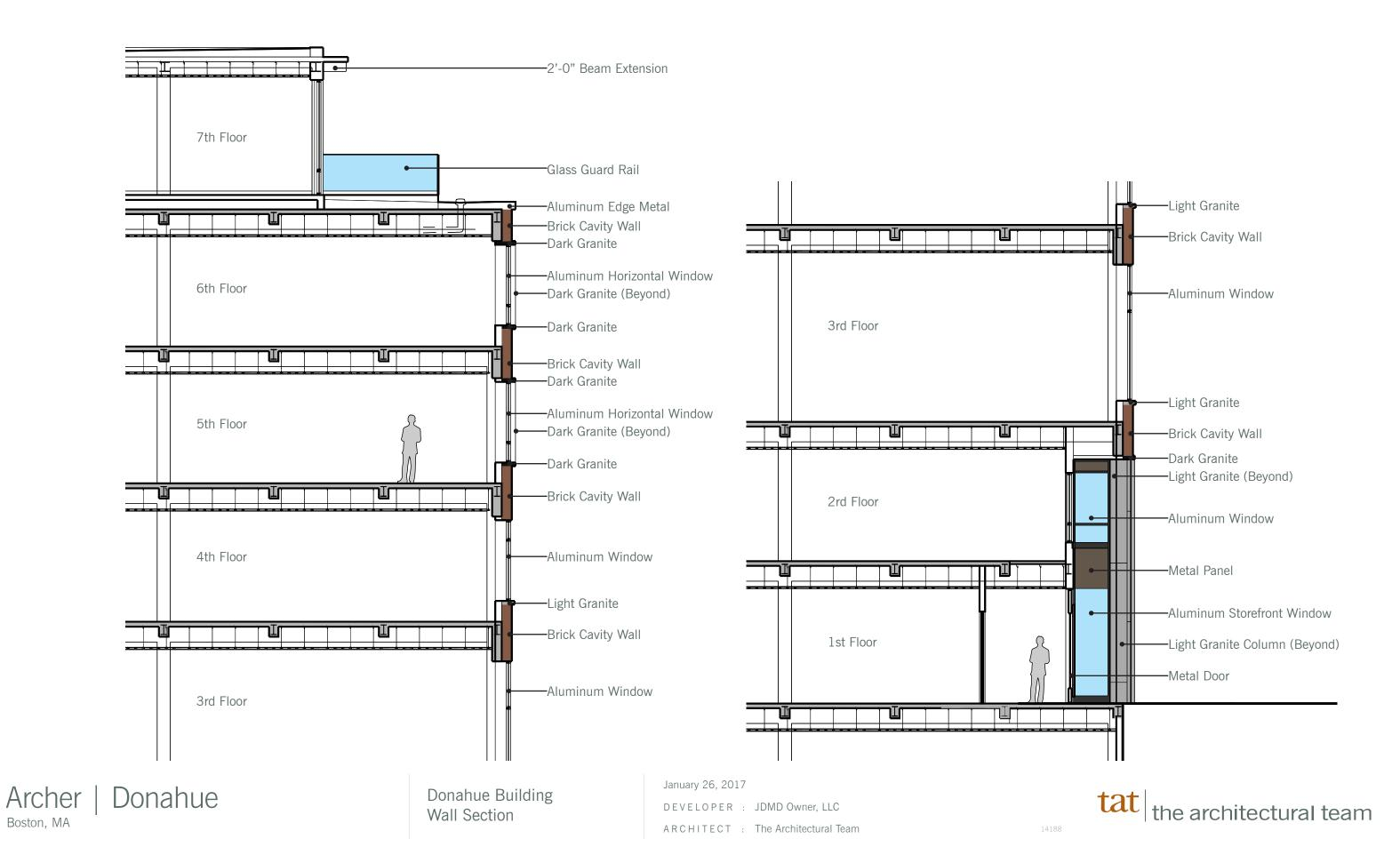
Temple Street Elevations

January 26, 2017

DEVELOPER : JDMD Owner, LLC

ARCHITECT: The Architectural Team







View from Derne Street Looking North on Temple St January 26, 2017





Looking North on Temple Street

January 26, 2017





Looking North on Temple Street

January 26, 2017

DEVELOPER : JDMD Owner, LLC

ARCHITECT : The Architectural Team





View from Temple Street Park

January 26, 2017





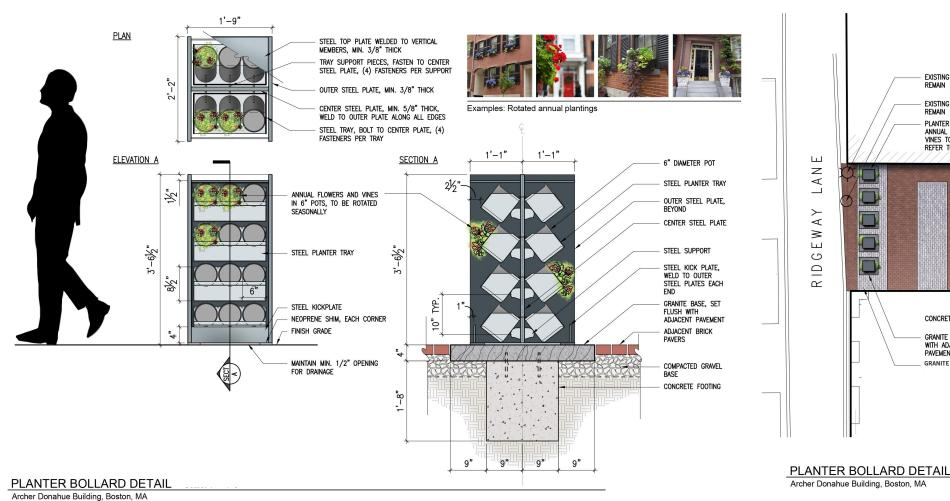
Looking South on Temple Street

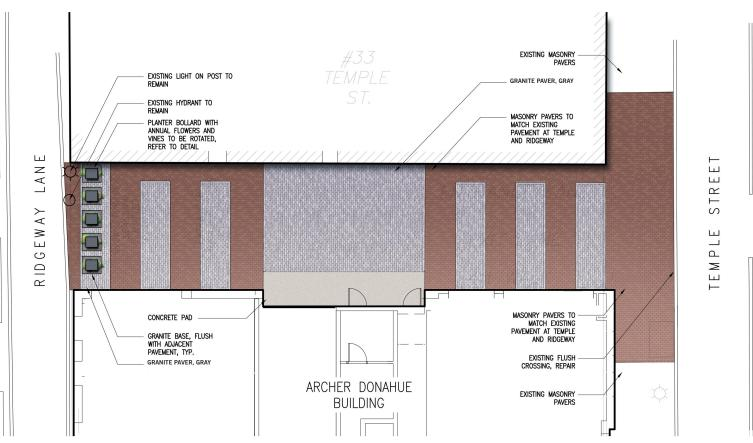
January 26, 2017

DEVELOPER : JDMD Owner, LLC

ARCHITECT : The Architectural Team

tat the architectural team





B 日月月月日

VIEW WEST FROM TEMPLE STREET

North Alley Landscape Plan

January 26, 2017

DEVELOPER: JDMD Owner, LLC

ARCHITECT : The Architectural Team



Copley Wolff Design Group Landscape Architects & Planners

