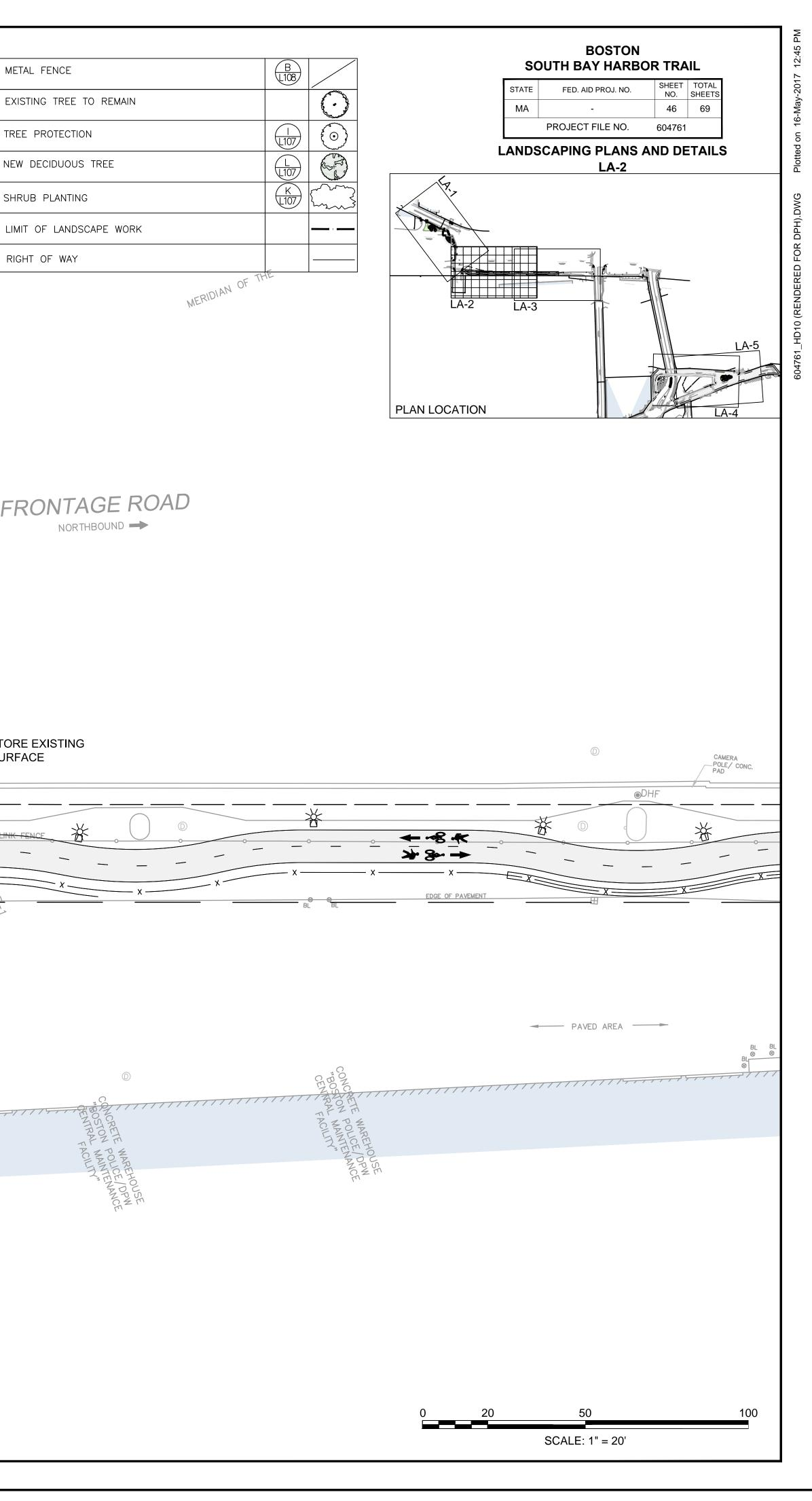
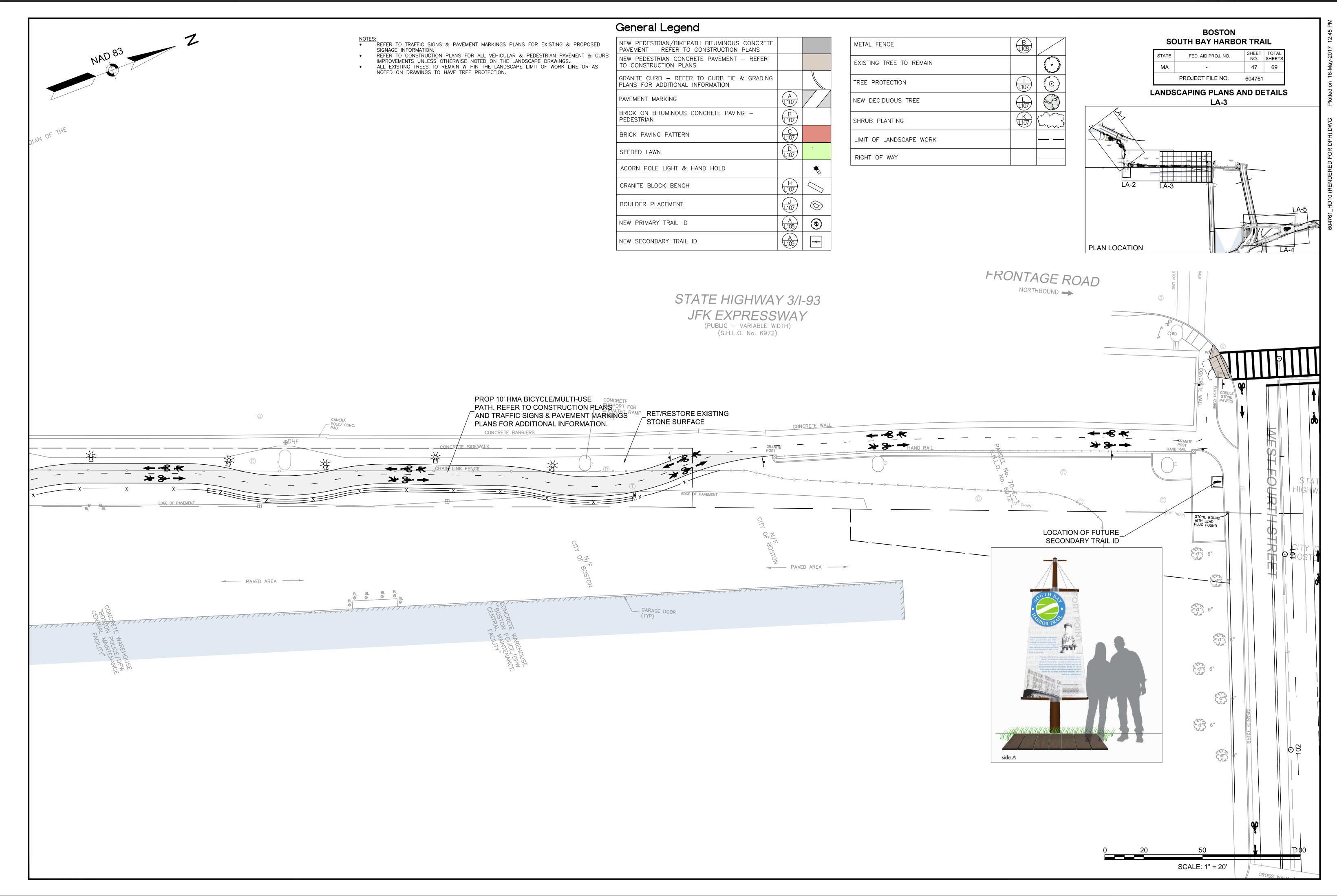


	General Legend				
IGNS & PAVEMENT MARKINGS PLANS FOR EXISTING & PROPOSED	NEW PEDESTRIAN/BIKEPATH BITUMINOUS CONCRETE PAVEMENT – REFER TO CONSTRUCTION PLANS				METAL FENCE
TION PLANS FOR ALL VEHICULAR & PEDESTRIAN PAVEMENT & CURB SS OTHERWISE NOTED ON THE LANDSCAPE DRAWINGS. TO REMAIN WITHIN THE LANDSCAPE LIMIT OF WORK LINE OR AS	NEW PEDESTRIAN CONCRETE PAVEMENT – REFER TO CONSTRUCTION PLANS				EXISTING TREE TO RE
TO HAVE TREE PROTECTION.	GRANITE CURB – REFER TO CURB TIE & GRADING PLANS FOR ADDITIONAL INFORMATION			-	TREE PROTECTION
	PAVEMENT MARKING	A L107	$\Box \Lambda$		NEW DECIDUOUS TREE
	BRICK ON BITUMINOUS CONCRETE PAVING – PEDESTRIAN	B 107		-	SHRUB PLANTING
	BRICK PAVING PATTERN	C 107		-	LIMIT OF LANDSCAPE
	SEEDED LAWN	D 107		-	RIGHT OF WAY
	ACORN POLE LIGHT & HAND HOLD		*	L	
		(H)			

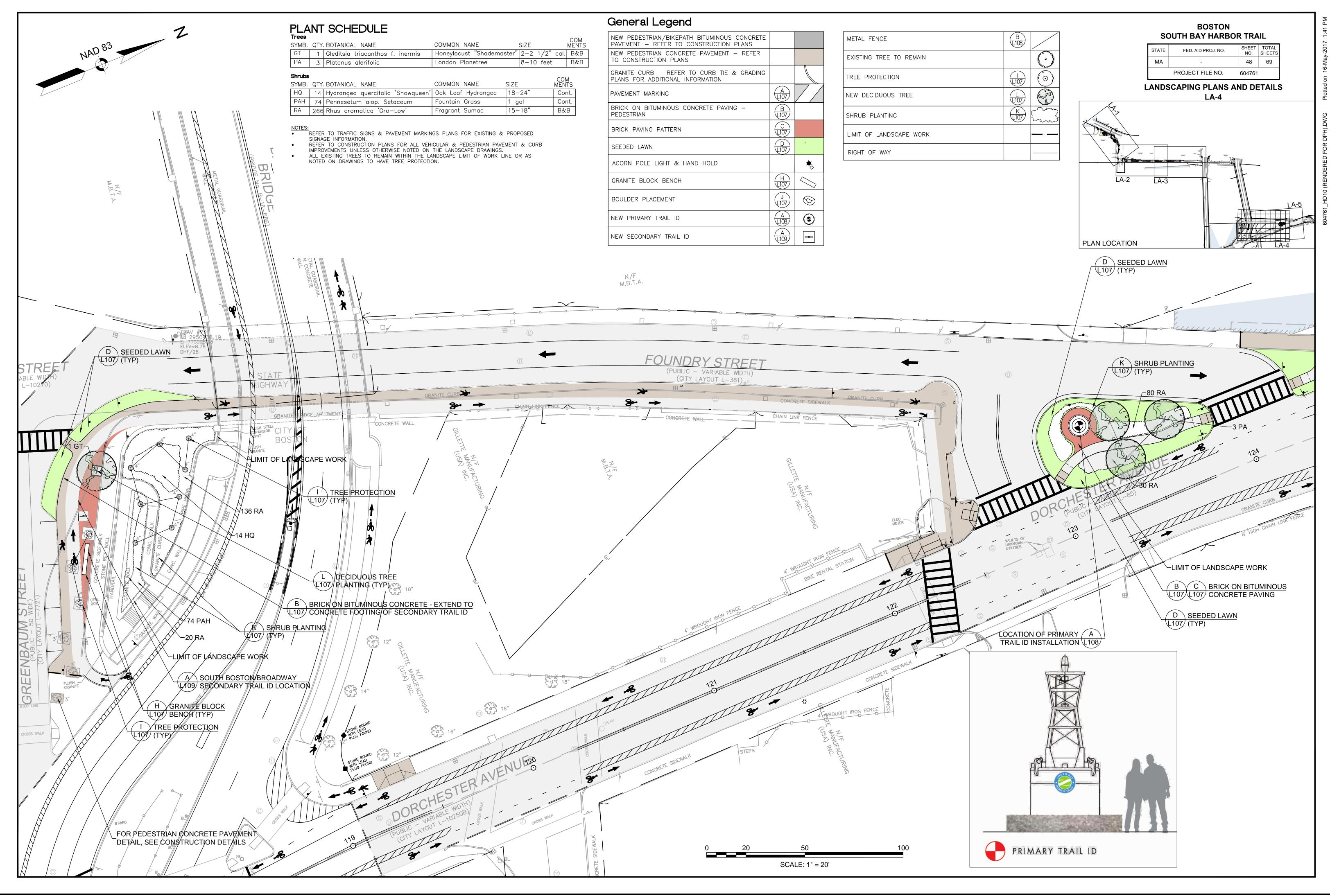
STATE HIGHWAY 3/I-93
JFK EXPRESSWAY
(PUBLIC - VARIABLE WIDTH)
(S.H.L.O. No. 6972)





	General Legend			
IGNS & PAVEMENT MARKINGS PLANS FOR EXISTING & PROPOSED N.	NEW PEDESTRIAN/BIKEPATH BITUMINOUS CONCRETE PAVEMENT – REFER TO CONSTRUCTION PLANS			METAL FENCE
TION PLANS FOR ALL VEHICULAR & PEDESTRIAN PAVEMENT & CURB SS OTHERWISE NOTED ON THE LANDSCAPE DRAWINGS. TO REMAIN WITHIN THE LANDSCAPE LIMIT OF WORK LINE OR AS	NEW PEDESTRIAN CONCRETE PAVEMENT – REFER TO CONSTRUCTION PLANS			EXISTING TREE TO REM
TO HAVE TREE PROTECTION.	GRANITE CURB – REFER TO CURB TIE & GRADING PLANS FOR ADDITIONAL INFORMATION			TREE PROTECTION
	PAVEMENT MARKING	A L107	$\Box$	NEW DECIDUOUS TREE
	BRICK ON BITUMINOUS CONCRETE PAVING – PEDESTRIAN	B 107		SHRUB PLANTING
	BRICK PAVING PATTERN	C 107		LIMIT OF LANDSCAPE
	SEEDED LAWN	D 1107		RIGHT OF WAY
	ACORN POLE LIGHT & HAND HOLD		*	

EXISTING TREE TO REMAI
TREE PROTECTION
NEW DECIDUOUS TREE
SHRUB PLANTING
LIMIT OF LANDSCAPE WO

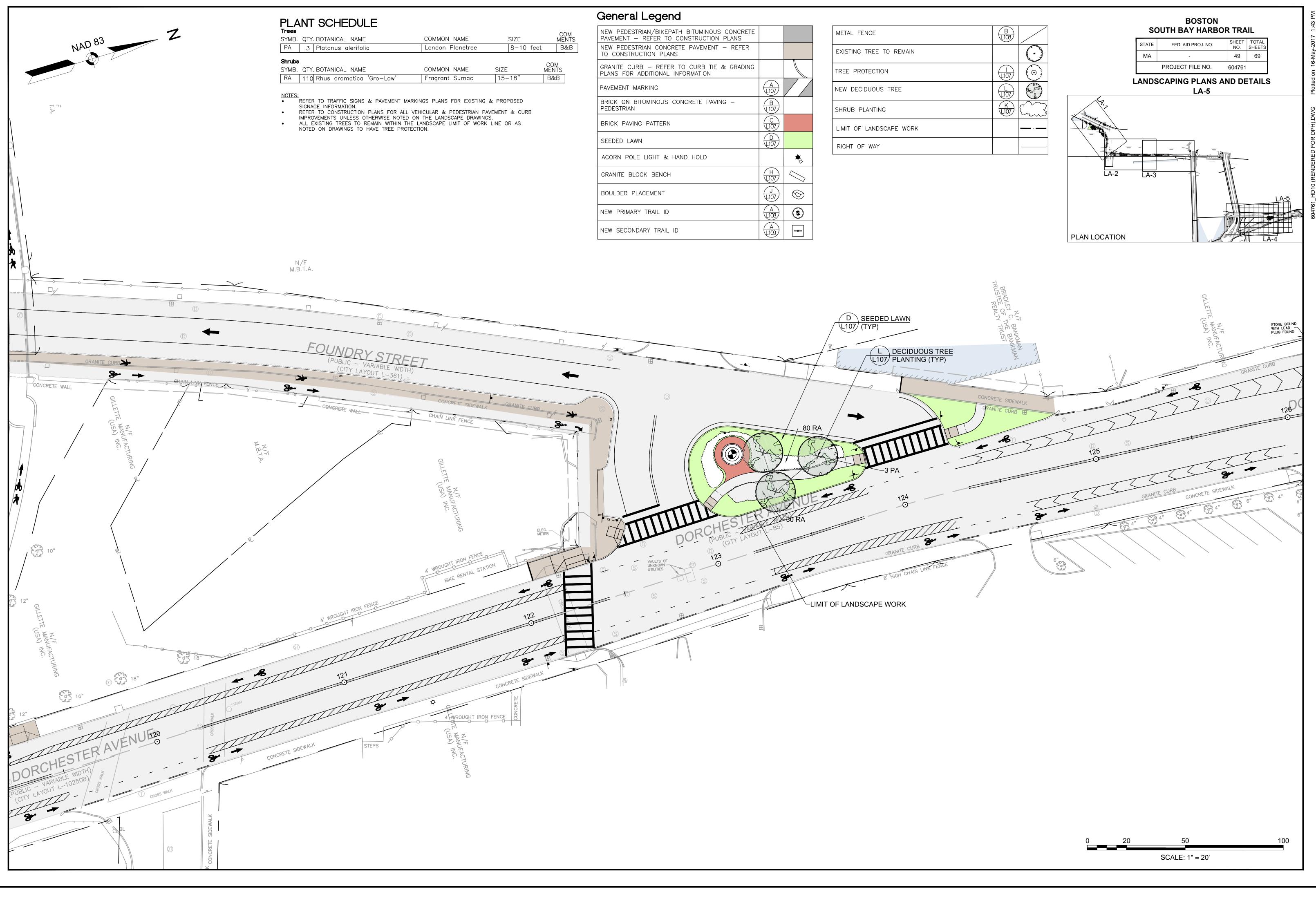


	COMMON NAME		SIZE			CC ME	DM NTS
	Honeylocust "Shademas	ster"	2-2	1/2"	cal.	B	&В
	London Planetree		8-10	feet		B	&В
	COMMON NAME	SIZE			CON MEN	Л TS	
,	Oak Leaf Hydrangea	18–24" (		Cont.			
	Fountain Grass	1 gal		Cont.			
	Fragrant Sumac	15–18"		B&B			

General Legend
----------------

donion di Eogonid		
NEW PEDESTRIAN/BIKEPATH BITUMINOUS CONCRETE PAVEMENT – REFER TO CONSTRUCTION PLANS		
NEW PEDESTRIAN CONCRETE PAVEMENT – REFER TO CONSTRUCTION PLANS		
GRANITE CURB – REFER TO CURB TIE & GRADING PLANS FOR ADDITIONAL INFORMATION		
PAVEMENT MARKING	A L107	$\bigcirc$
BRICK ON BITUMINOUS CONCRETE PAVING – PEDESTRIAN	B L107	
BRICK PAVING PATTERN	C 107	
SEEDED LAWN	D 107	
ACORN POLE LIGHT & HAND HOLD		*
GRANITE BLOCK BENCH	H 107	$\langle$
BOULDER PLACEMENT	J 107	$\odot$
NEW PRIMARY TRAIL ID	A L108	
NEW SECONDARY TRAIL ID	A (109)	-

METAL FENCE
EXISTING TREE TO REMAI
TREE PROTECTION
NEW DECIDUOUS TREE
SHRUB PLANTING
LIMIT OF LANDSCAPE WO
RIGHT OF WAY



				General Legend			
	COMMON NAME	SIZE	COM MENTS	NEW PEDESTRIAN/BIKEPATH BITUMINOUS CONCRETE PAVEMENT – REFER TO CONSTRUCTION PLANS			METAL FENCE
	London Planetree	8-10 fee	t B&B	NEW PEDESTRIAN CONCRETE PAVEMENT – REFER TO CONSTRUCTION PLANS			EXISTING TREE
2	COMMON NAME	SIZE	COM MENTS	GRANITE CURB – REFER TO CURB TIE & GRADING PLANS FOR ADDITIONAL INFORMATION			TREE PROTECT
	Fragrant Sumac	15–18"	B&B	PAVEMENT MARKING	A L107		NEW DECIDUOL
	KINGS PLANS FOR EXISTING EHICULAR & PEDESTRIAN P			BRICK ON BITUMINOUS CONCRETE PAVING – PEDESTRIAN	B (107)		SHRUB PLANTI
OTED C	N THE LANDSCAPE DRAWIN LANDSCAPE LIMIT OF WORI	IGS.		BRICK PAVING PATTERN	C (107)		LIMIT OF LANE
TROTES				SEEDED LAWN	D (107)		RIGHT OF WAY
				ACORN POLE LIGHT & HAND HOLD		*,	
				GRANITE BLOCK BENCH	(H)		