


GO BOSTON 2030

- Go Boston 2030
 envisions a city in a
 region where all
 residents have better
 and more equitable
 travel choices
- 58 projects & policies
- Tremont St identified as "Neighborhood Complete Streets Corridor"



VISION ZERO

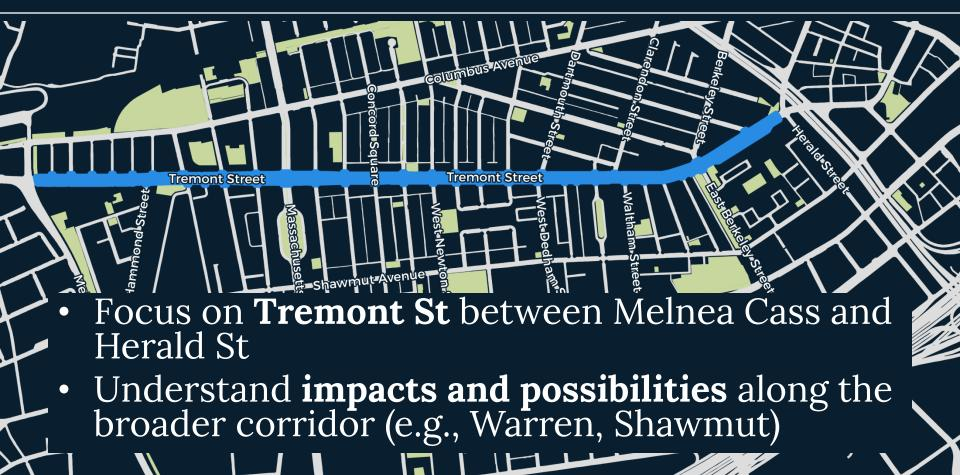
- Commitment to eliminate all fatal and serious injuries by 2030
- Designing for the most vulnerable benefits everyone



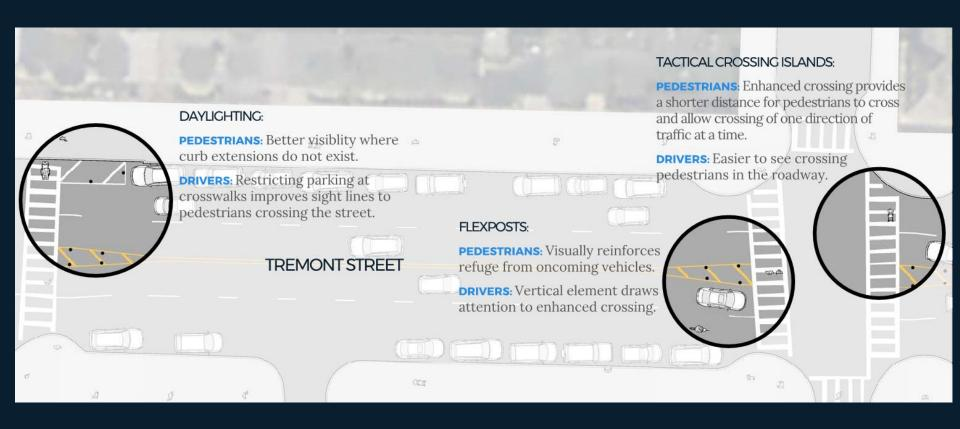
TREMONT ST GOALS




PROJECT LIMITS



IMPROVEMENTS COMING THIS SPRING



EXAMPLE: DAYLIGHTING



EXAMPLE: CROSSING ISLAND



LOOKING AHEAD: SCOPE

- Potential changes could include things like:
 - Signal timing and phasing
 - Lane allocation
 - Curbside uses
 - Relocating bus stops
 - Curb ramps
 - Potentially more, as determined through the process!
- Scope doesn't include major changes to curb lines

DATA-INFORMED PROCESS

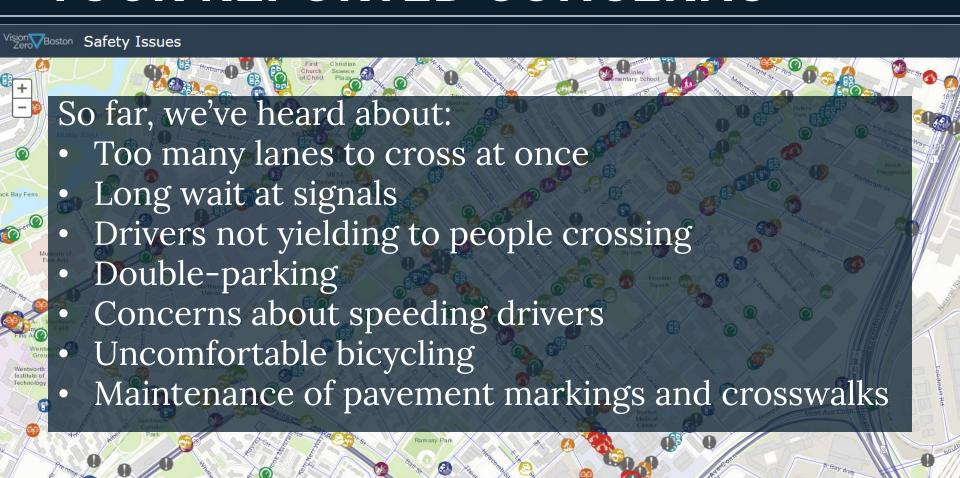
- Collect and analyze data related to:
 - Driver speeds
 - How people use the street (driving, walking, bicycling, transit)
 - Crash history, with a focus on injurycausing crashes

PUBLIC INPUT ENHANCES DATA

Experiences of residents, workers, visitors matter!



YOUR REPORTED CONCERNS



PROPOSED TIMELINE

Tonight	Stakeholder kick-off
April 2018	Community meeting # 1
Spring & Summer	Install quick-build safety improvements (spring) Develop concepts
September 2018	Community meeting # 2
Fall	Develop preferred design approach
Winter	Community meeting # 3
Spring 2019	Prepare for implementation
Summer 2019	Begin construction
	• Pre-construction consultation with neighborhood