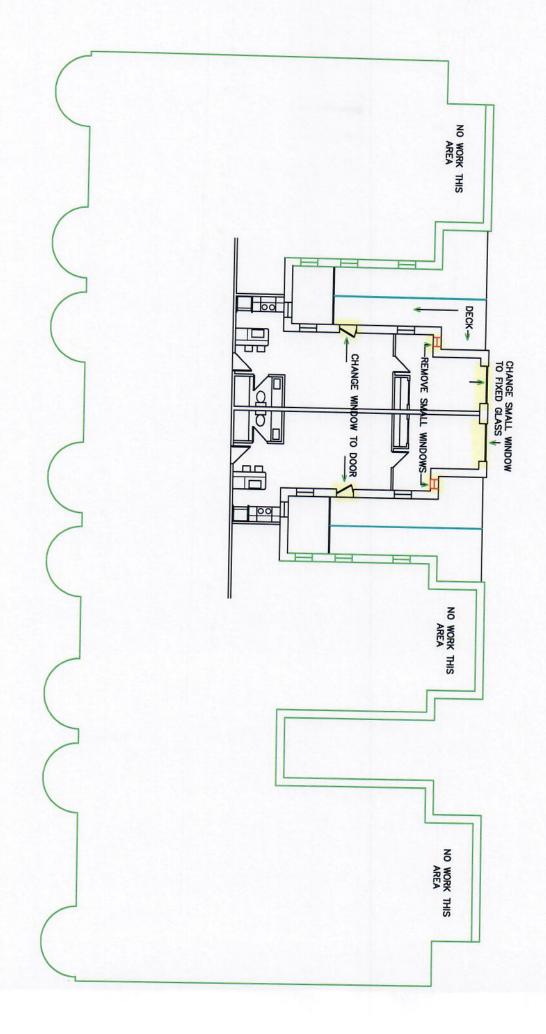
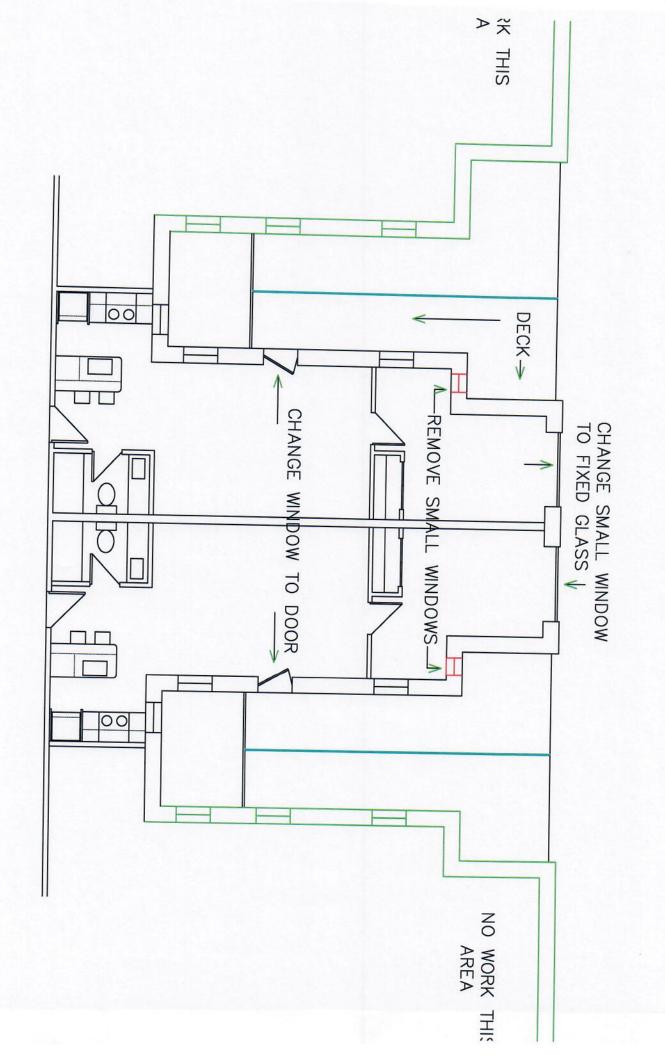


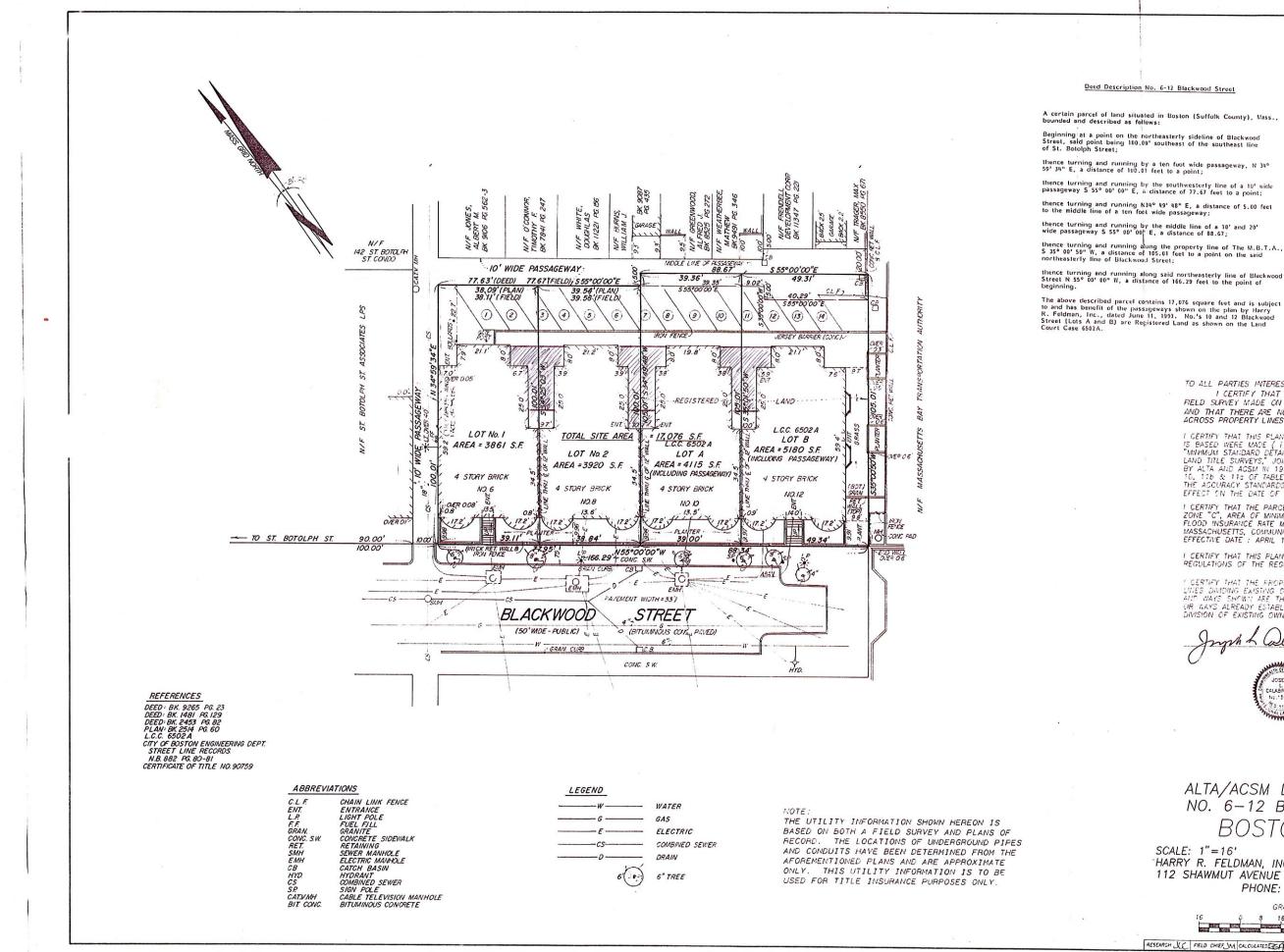


FROM CUMBERLAND TO BACK OF BULLDING

(BLACKWOOD THIS SECTION







A certain parcel of land situated in Boston (Suffolk County), Mass., bounded and described as follows:

TO ALL PARTIES INTERESTED IN TITLE TO FREMISES SURVEYED, I CERTIFY THAT THIS FLAN IS BASED ON AN ACTUAL FIELD SURVEY MADE ON THE GROUND AS PER RECORD DESCRIPTOY AND THAT THERE ARE NO VISIBLE ENCROACHMENTS EITHER WAY ACROSS PROPERTY LINES EXCEPT AS SHOWN.

I CERTIFY THAT THIS PLAN AND THE SURVEY ON WHICH IT IS BASED WERE MADE (I) IN ACCORDANCE WITH THE "MINIMUM STAINDARD DETAIL REQUIREMENTS FOR ALTA/ACSM LAND TITLE SURVEYS," JOINTLY ESTABLISHED AND ADOPTED BY ALTA AND ACSM IN 1992 AND INCLUDES ITEMS 3, 4, 70, 8, 9, 10, 116 & 116 OF TABLE "A" THEREOF, AND (II) PURSUANT TO THE ACCURACY STANDARDS (AS ADOPTED BY ALTA AND ACSM IN EFFECT ON THE DATE OF THE CEPTECTION OF MULTIPATION EFFECT ON THE DATE OF THIS CERTIFICATION) OF AN "URBAN" SURVEY.

I CERTIFY THAT THE PARCEL SHOWN HEREON LIES WITHIN A ZONE "C", AREA OF MINIMAL FLOODING, AS SHOWN ON THE FLOOD INSURANCE RATE MAP FOR THE CITY OF BOSTON MASSACHUSETTS, COMMUNITY PANEL NO. 250286 0010 C EFFECTIVE DATE : APRIL 1, 1982

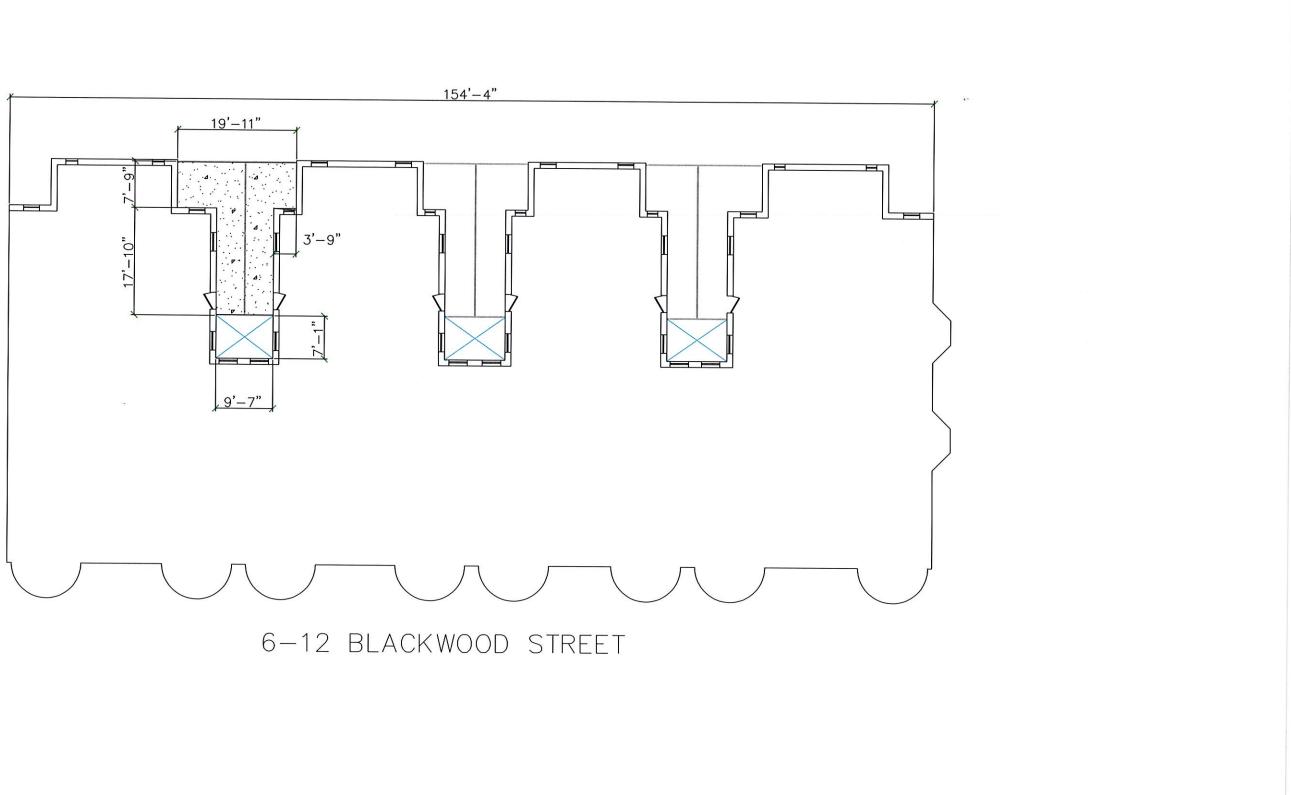
I CERTIFY THAT THIS PLAN CONFORMS WITH THE RULES AND REGULATIONS OF THE REGISTERS OF DEEDS.

I CERTIFY THAT THE FROPERTY LINES SHOWN HEREON ARE THE LINES DAVIDING EXISTING OWNERSHIPS, AND THE LINES OF STREETS AND WAYS SHOWN ARE THOSE OF FURDLO OR PRIVATE STREETS OR WAYS ALREADY ESTABLISHED, AND THAT NO NEW LINES FOR DAVISION OF EXISTING OWNERSHIP OR FOR NEW WAYS ARE SHOWN.

6-24-93

ALTA/ACSM LAND TITLE SURVEY NO. 6-12 BLACKWOOD STREET BOSTON, MASS SCALE: 1"=16' JUNE 24, 1993 HARRY R. FELDMAN, INC. LAND SURVEYORS 112 SHAWMUT AVENUE BOSTON, MASS 02118

PHONE: (617)357-9740 GRAPHIC SCALE 16 8 72 2000 5455 5455 5555 5555 5555 5555 5555 5555 5555 5555 555 RESEARCH XC FIELD CHIEF M CALCULATED ESA DRAFTED ESAS CHECKED XC APPROVED XC JOB NO. 7515



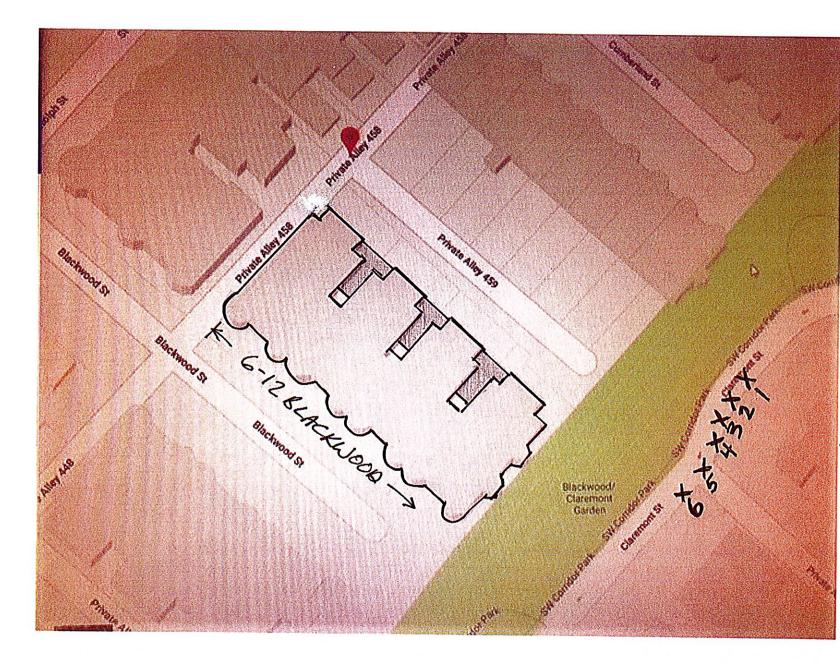


EXISTING REAR OF BUILDING



PROPOSED REAR OF BUILDING WITH DECKS





PHOTOS TAKEN FROM HERE




PITUTO 6

e Pitorio 5

PHOTO 4

 \leftarrow












BEHIND BLACKWOND 6-12 PUBLIC ALLEY 458 AND 459







ALL VIEWS BETWEEN WEST NEWTON AND WELLINGTON STREET







ALL VIEWS FROM CLAREMONT STREET BETWEEN WEST NEWTON AND WELLINGTON ST



ALLVIEWS BETWEEN WEST NEWTON AND WELLINGTON STREET