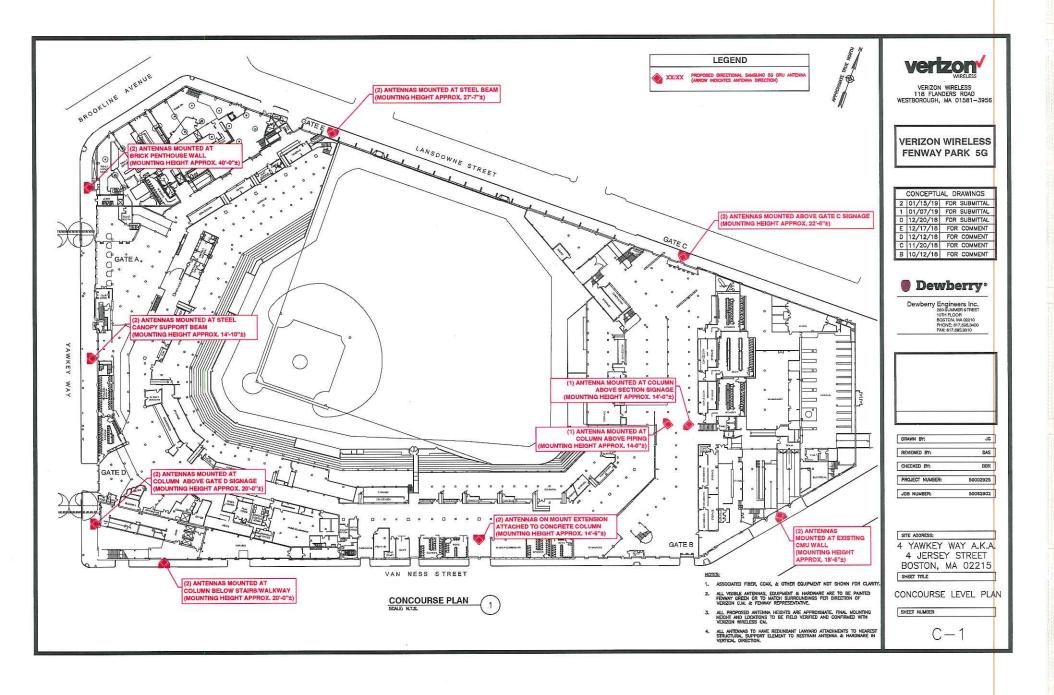
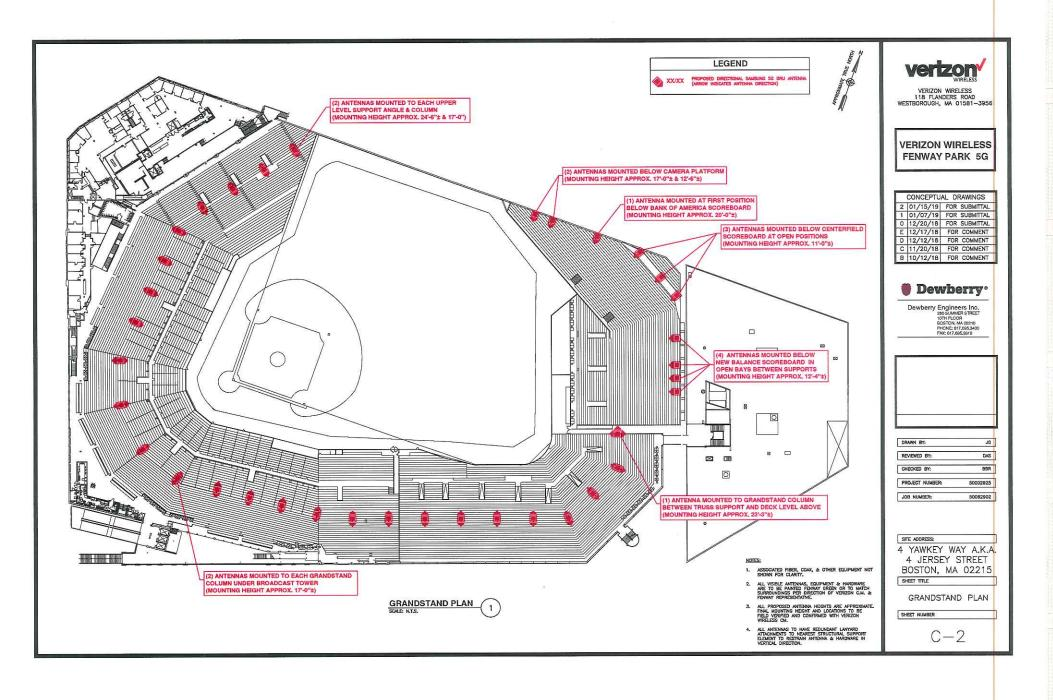
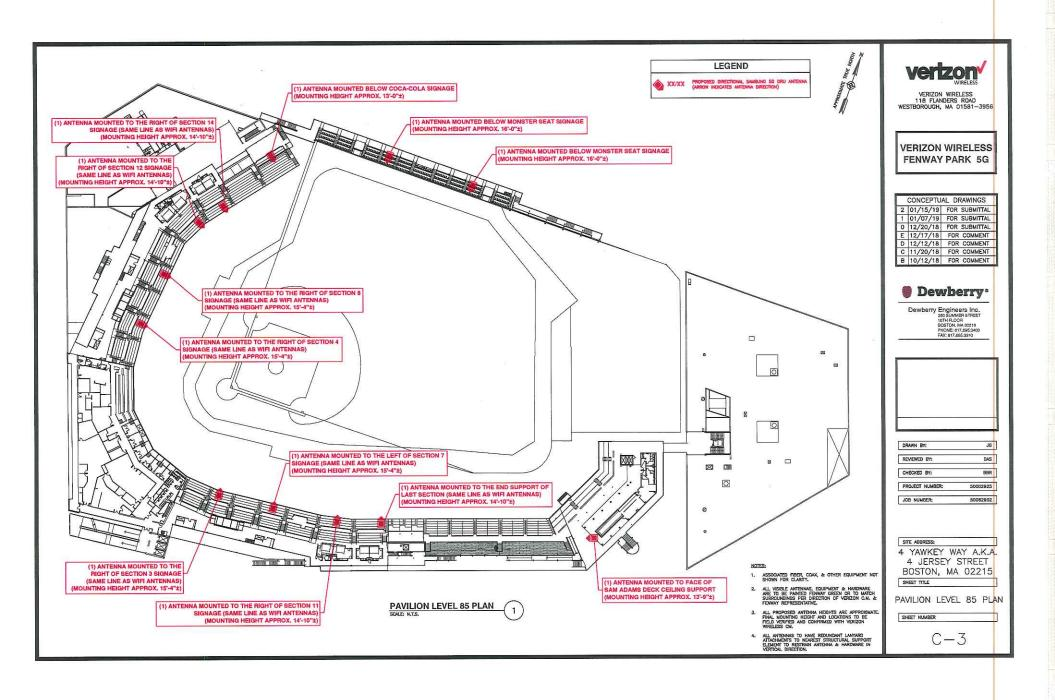
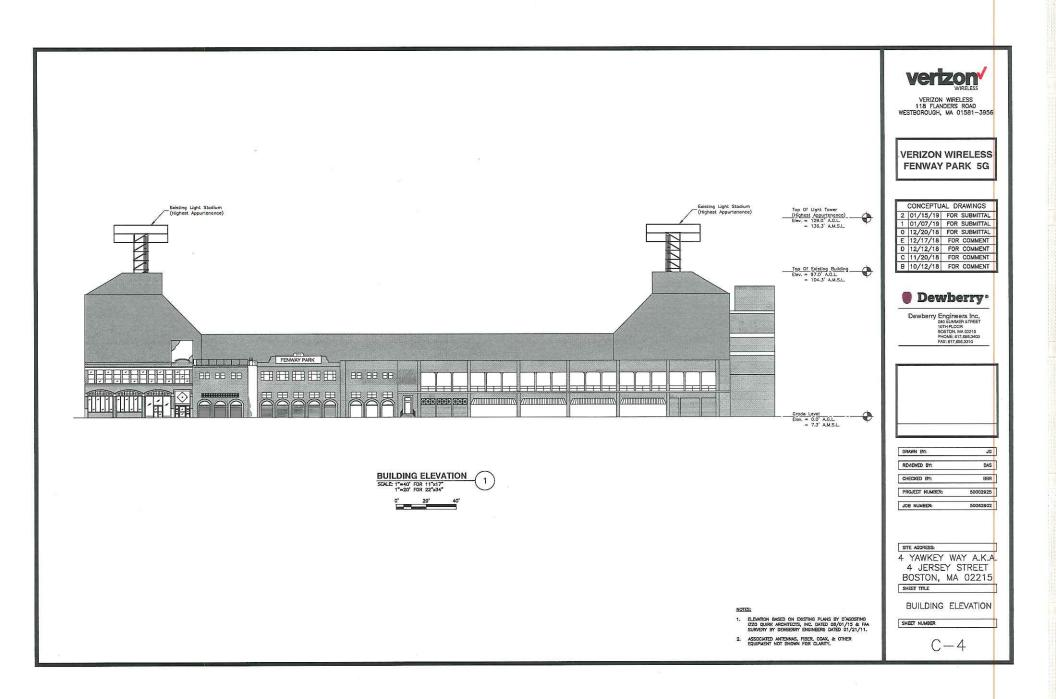
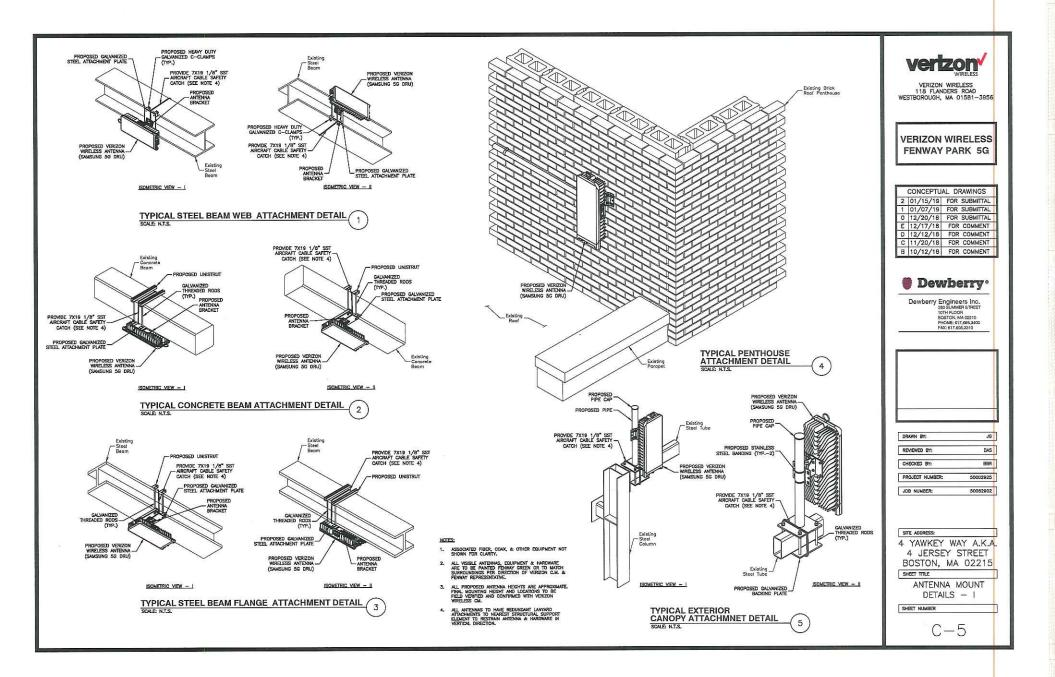
Verizon					VERIZON WIRELESS VERIZON WIRELESS 118 FUNDERS ROAD WESTBOROUGH, MA 01591–3956
VIRELESS VERIZON WIRELESS FENWAY PARK 5G 4 YAWKEY WAY A.K.A 4 JERSEY STREET BOSTON, MA 02215					VERIZON WIRELESS FENWAY PARK 5G
	ENGINEER DEVISERY 20 SUMMER ST. 10TH FLOOR BOSTIN, M 02210 PHONE # (617) 685-3400 FAX # (617) 685-3310 CONTACT: DAMAN SCHWLZ, P.E	SITE NAME: VERZON WIRLESS FEWWAY PARK 5G PETITIONER: VERZON WIRLESS 118 FLADERS RAD WESTBORDIGH, MA 01691-3956 ELECTRIC UTILITY:	STTE ADDRESS: 4 YAWGY WAY AKA 4 JERSEY STREET BOSTON, MA 02115 STTE LOCATION. (BEHIND SECOND BASE)*: LATTURE 42: 20' 47.98" LONGITURE 47: 20' 47.98" GROUND ELEVATION: 7.3' AMS.L *BASED ON FAA2C PROJECT DIRECTORY	SHT. DESCRIPTION NO. TILE SHEET 1 TILE SHEET C-1 CONCOURSE LEVEL PLAN C-2 RANGSTAND PLAN C-3 FAMILON LEVEL PLAN C-4 BUILDING ELEVITON C-5 ANTENNA MOUNT DETAILS - I C-6 ANTENNA MOUNT DETAILS - I C-7 ANTENNA MOUNT DETAILS - II	
	CONSTRUCTION VERIZON WRELESS 119 FLANDER RADO WESTBOTIOUSIN, SA 01351 PHONE # (017) 830-3723 FAX # (608) 330-3405 CONTACT: CHARLES DEAN	DEFISIONALE (600) 592-2000 <u>TELEPHONE UTUTY</u> VERIZON (800) 870-9999 PROJECT SUMMARY	A NEW DISTRIBUTED ANTENNA SYSTEM (D.A.S) SHALL BE INSTALLED FOR VERZON USE. PROJECT DESCRIPTION THE DOLMARY WAS DOWLOADED TO REPLET A SERVICE STE AND THIS STE CONDITIONE AND IS NOT TO BE USED FOR AND THIS STE CONTINUES AND AND TO FOR HUMAN HABITATION.		DRAINI BY: JC REVENUE BY: DAS CHECKED BY: DAS PROJECT NUMBER: 50002025 JOB NUMBER: 50002002 STE ADDRESS: 1
VICINITY MAP N.T.S. DIRECTIONS FROM WESTBOROUGH TAKE I-BO E TOWARD BOSTON. TAKE BKT 22 FOR PRUDENTIAL CENTER TOWARD COFLEY SOLARE, KEEP LET A COFLEX TO A STATE A REAL TO ALTON FOR THE BUNGENS EX SUBAR REGIN TO ALTON FOR THE BUNGENS EX SUBAR REGIN TO TO ALTON FOR ST. TURN REFT ONTO UNSDOWNE ST. BT IS D IN THE CORNER OF LANDOWNE & IPSWICH STREETS.	CONSULTANT TEAM	PROJECT SUMMART	A STATE OF CONTRACT OF THE PURCH POSIAIDR		4 YAWKEY WAY A.K.A. 4 JERSEY STREET BOSTON, MA 02215 SHEET TILE TITLE SHEET SHEET NUMBER T-1

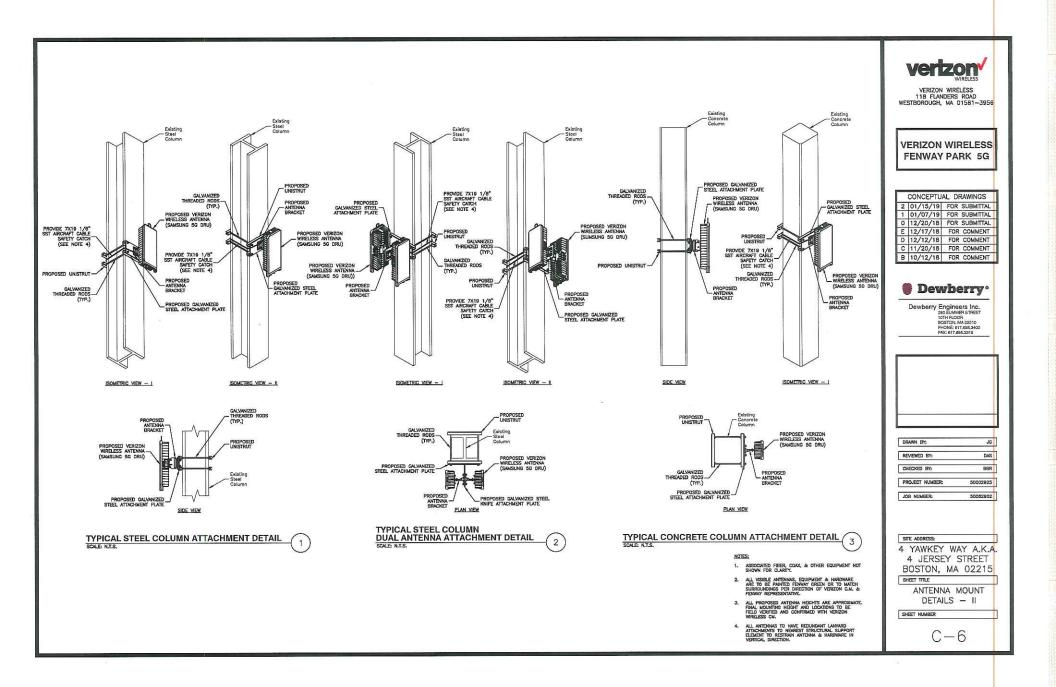




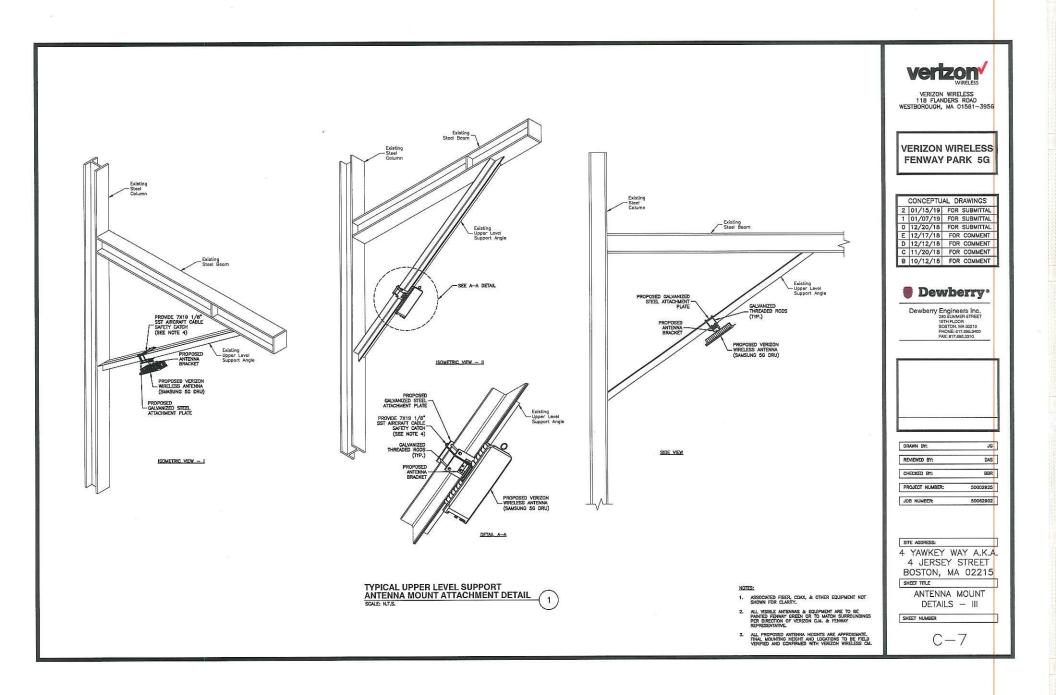








방향하는 것은 것은 바람이 가지 않는



Site Photographs Fenway_4_MA (Site #891157) -4 Yawkey Way



Photo 1: Proposed antenna location off of Landsdowne Street.




Photo 2: Proposed antenna location near gate K.

Site Photographs Fenway_4_MA (Site #891157) -4 Yawkey Way



Photo 3: Proposed antenna locations at Gate D.




Photo 4: Proposed antenna location in upper deck area.

Site Photographs Fenway_4_MA (Site #891157) -4 Yawkey Way



Photo 5: Proposed antenna location on Penthouse.




Photo 6: Proposed antenna locations in right field stands.




Photo 7: Proposed antenna locations along the west side of the field.



Photo 8: Proposed antenna locations along the east side of the field.

Site Photographs Fenway_4_MA (Site #891157) -4 Yawkey Way



Photo 9: Proposed antenna locations on scoreboards, in the outfield




Photo 10: Proposed antennas in the leftfield stands.



Photo 1: Proposed antenna location off of Landsdowne Street.




Photo 2: Proposed antenna location near gate K.



Photo 3: Proposed antenna locations at Gate D.




Photo 4: Proposed antenna location in upper deck area.



Photo 5: Proposed antenna location on Penthouse.



Photo 6: Proposed antenna locations in right field stands.




Photo 7: Proposed antenna locations along the west side of the field.




Photo 8: Proposed antenna locations along the east side of the field.




Photo 9: Proposed antenna locations on scoreboards, in the outfield




Photo 10: Proposed antennas in the leftfield stands.