Department of Conservation and Recreation

Notice of Intent for the Operations and Maintenance Plan for Tenean Beach

Bureau of Resource Protection 251 Causeway Street, Suite700 Boston, MA 02114

April 17, 2019





Massachusetts Department of Environmental ProtectionBureau of Resource Protection - Wetlands

WPA Form 3 - Notice of Intent

Massachusetts Wetlands Protection Act M.G.L. c. 131, §40

Provided by MassDEP:

MassDEP File Number

Document Transaction Number Boston (Dorcehester) City/Town

Important:

When filling out forms on the computer, use only the tab key to move your cursor - do not use the return key.





Note: Before completing this form consult your local Conservation Commission regarding any municipal bylaw or ordinance.

A. General Information

Tenean Beach		Boston	02122
a. Street Address		b. City/Town	c. Zip Code
Latitude and Lon	aitudo:	42 17' 29"	71 02' 34"
Latitude and Long	gitude.	d. Latitude	e. Longitude
		1602566000	
f. Assessors Map/Pla	t Number	g. Parcel /Lot Numbe	er
Applicant:			
Andy		Backman	
a. First Name		b. Last Name	
Massachusetts D	epartment of Conserva	ation and Recreation (DCR)	
c. Organization			
251 Causeway S	treet, Suite 600		
d. Street Address			
Boston		MA	02114
e. City/Town		f. State	g. Zip Code
617-626-1342		andy.backman@ma	ss.gov
h. Phone Number	i. Fax Number	j. Email Address	
Property owner (required if different fror	n applicant):	more than one owner
Nicholas		Gove	
a. First Name		b. Last Name	
Massachusetts D	OCR, Deputy Commissi	oner for Recreation and Opera	ations
Massachusetts D	OCR, Deputy Commissi	oner for Recreation and Oper	ations
		oner for Recreation and Oper	ations
c. Organization		oner for Recreation and Oper	ations
c. Organization 251 Causeway S		oner for Recreation and Oper	ations 02114
c. Organization 251 Causeway S d. Street Address			
c. Organization 251 Causeway S d. Street Address Boston		MA	02114
c. Organization 251 Causeway S d. Street Address Boston e. City/Town		MA	02114
c. Organization 251 Causeway S d. Street Address Boston e. City/Town 617-626-1250	i. Fax Number	MA f. State	02114
c. Organization 251 Causeway S d. Street Address Boston e. City/Town 617-626-1250 h. Phone Number	i. Fax Number	MA f. State	02114
c. Organization 251 Causeway S d. Street Address Boston e. City/Town 617-626-1250 h. Phone Number Representative (i	i. Fax Number	MA f. State j. Email address	02114
c. Organization 251 Causeway S d. Street Address Boston e. City/Town 617-626-1250 h. Phone Number Representative (i	i. Fax Number	MA f. State j. Email address	02114
c. Organization 251 Causeway S d. Street Address Boston e. City/Town 617-626-1250 h. Phone Number Representative (i a. First Name c. Company	i. Fax Number	MA f. State j. Email address	02114
c. Organization 251 Causeway S d. Street Address Boston e. City/Town 617-626-1250 h. Phone Number Representative (i a. First Name c. Company d. Street Address	i. Fax Number	MA f. State j. Email address b. Last Name	02114 g. Zip Code
c. Organization 251 Causeway S d. Street Address Boston e. City/Town 617-626-1250 h. Phone Number Representative (i a. First Name c. Company d. Street Address e. City/Town h. Phone Number	i. Fax Number i. Fax Number i. Fax Number	MA f. State j. Email address b. Last Name f. State	02114 g. Zip Code
c. Organization 251 Causeway S d. Street Address Boston e. City/Town 617-626-1250 h. Phone Number Representative (i a. First Name c. Company d. Street Address e. City/Town	i. Fax Number i. Fax Number if any): i. Fax Number	MA f. State j. Email address b. Last Name f. State j. Email address	02114 g. Zip Code

wpaform3.doc • rev. 1/3/2013 Page 1 of 8



Massachusetts Department of Environmental ProtectionBureau of Resource Protection - Wetlands

WPA Form 3 - Notice of Intent

Massachusetts Wetlands Protection Act M.G.L. c. 131, §40

Provided by MassDEP: MassDEP File Number Document Transaction Number Boston (Dorcehester)

City/Town

A. General Information (continued)

6.	General Project Description: Operations & Maintenance Plan for normal daily activities on Tenean Beach in Boston.			
7a.	Project Type Checklist:			
	1. Single Family Home	2.	. Residential Subdivision	
	3. Limited Project Driveway	Crossing 4.	. Commercial/Industrial	
	5. Dock/Pier	6.	. Utilities	
	7. Coastal Engineering Stru	icture 8.	. Agriculture (e.g., cranberries, forestry)	
	9. Transportation	10	0. 🛛 Other	
7b.	Is any portion of the proposed ac 10.24 (coastal) or 310 CMR 10.5		ated as a limited project subject to 310 CMR	
	_ `′	,	project applies to this project:	
	2. Limited Project			
8.	Property recorded at the Registry	of Deeds for:		
	Suffolk			
	a. County 7624	b. 0 57	Certificate # (if registered land) 79	
	c. Book		Page Number	
B.	Buffer Zone & Resour	ce Area Impact	ts (temporary & permanent)	
1. 2.	Vegetated Wetland, Inland Bank, or Coastal Resource Area.			
	Check all that apply below. Attach narrative and any supporting documentation describing how the project will meet all performance standards for each of the resource areas altered, including standards requiring consideration of alternative project design or location.			rds
	Resource Area	Size of Proposed Alter	<u>Proposed Replacement (if any)</u>	
	a. Bank	1. linear feet	2. linear feet	
	b. Bordering Vegetated Wetland	1. square feet	2. square feet	
	c. Land Under Waterbodies and	1. square feet	2. square feet	
	Waterways	3. cubic yards dredged		

delineated.

For all projects affecting other Resource Areas, please attach a narrative explaining how the resource area was



Massachusetts Department of Environmental Protection

Bureau of Resource Protection - Wetlands

WPA Form 3 - Notice of Intent

Massachusetts Wetlands Protection Act M.G.L. c. 131, §40

Provided by MassDEP: MassDEP File Number Document Transaction Number Boston (Dorcehester) City/Town

B. Buffer Zone & Resource Area Impacts (temporary & permanent) (cont'd)

	Resour		Size of Proposed Alteration	Proposed Replacement (if any)
	d. 📙	Bordering Land Subject to Flooding	1. square feet	2. square feet
		la eleta dil an d	3. cubic feet of flood storage lost	4. cubic feet replaced
	e. 📙	Isolated Land Subject to Flooding	1. square feet	
			2. cubic feet of flood storage lost	3. cubic feet replaced
	f. 🗌	Riverfront Area	1. Name of Waterway (if available)	
	2. \	Width of Riverfront Area (ch	eck one):	
		∑ 25 ft Designated De	nsely Developed Areas only	
		☐ 100 ft New agricultu	ral projects only	
		200 ft All other proje	ects	
	3.	Fotal area of Riverfront Area	a on the site of the proposed project	t:
		Proposed alteration of the R	, , , ,	square feet
	4. 1	Proposed alteration of the K	ivemont Area.	
	a. t	otal square feet	b. square feet within 100 ft.	c. square feet between 100 ft. and 200 ft.
	5. l	Has an alternatives analysis	been done and is it attached to this	s NOI? Yes No
	6. Was the lot where the activity is proposed created prior to August 1, 1996?			ust 1, 1996?
3.	⊠ Coa	astal Resource Areas: (See	310 CMR 10.25-10.35)	
	will me	et all performance standard	n narrative and supporting documents for each of the resource areas alto ve project design or location.	
	Resou	rce Area	Size of Proposed Alteration	Proposed Replacement (if any)
	а. 🗌	Designated Port Areas	Indicate size under Land Under t	he Ocean, below
	b. 🗌	Land Under the Ocean	1. square feet	
			2. cubic yards dredged	
	с. 🗌	Barrier Beach	Indicate size under Coastal Beach	nes and/or Coastal Dunes below
	d. 🛛	Coastal Beaches	53,166	O subjectional baseline contains
			1. square feet	2. cubic yards beach nourishment
	e. 🔛	Coastal Dunes	1. square feet	2. cubic yards dune nourishment

Include your document transaction number (provided on your receipt page) with all supplementary information you submit to the Department.

Online Users:



Massachusetts Department of Environmental Protection Bureau of Resource Protection - Wetlands

WPA Form 3 – Notice of Intent

Massachusetts Wetlands Protection Act M.G.L. c. 131, §40

Provided	d by MassDEP:
Ма	ssDEP File Number
Do	cument Transaction Number
Bo	ston (Dorcehester)
City	y/Town

B. Buffer Zone & Resource Area Impacts (temporary & permanent) (cont'd)

			Size of Proposed	d Alteration	Proposed Replacement (if any)
	f.	Coastal Banks	1. linear feet		
	g. 🗌	Rocky Intertidal Shores	1. square feet		
	h. 🗌	Salt Marshes	1. square feet		2. sq ft restoration, rehab., creation
	i. 🗌	Land Under Salt Ponds	1. square feet		2. 94 (1986) 4. 1914 (1997)
			2. cubic yards dredg	ed	
	j. 📙	Land Containing Shellfish	1. square feet		
	k. 🗌	Fish Runs			ks, inland Bank, Land Under the er Waterbodies and Waterways,
	. 🖂	Land Subject to	1. cubic yards dredg		
	I. 🔀	Land Subject to Coastal Storm Flowage	1. square feet	esource area	
4.	If the p	footage that has been enter			resource area in addition to the ve, please enter the additional
	a. square	e feet of BVW		b. square feet of	Salt Marsh
5.	☐ Pro	oject Involves Stream Cross	sings		
	a. numbe	er of new stream crossings		b. number of repla	acement stream crossings
C.	Othe	r Applicable Stand	dards and Re	equiremen	ts
Stı	reamlin	ed Massachusetts End	angered Specie	es Act/Wetlan	ds Protection Act Review
1.	the mo Heritag <i>Natura</i>	st recent Estimated Habitat	: Map of State-List s Program (NHESI	ed Rare Wetlar P)? To view hat	of Rare Wildlife as indicated on and Wildlife published by the Natural pitat maps, see the <i>Massachusetts</i> abitat/online_viewer.htm.
	a. 🗌 Y	$^{\prime}$ es $oxed{oxed}$ No If yes, inc	clude proof of ma	ailing or hand o	delivery of NOI to:
	b. Date o	Divisi 100 H	al Heritage and End on of Fisheries and artwell Street, Suit Boylston, MA 0158	d Wildlife e 230	es Program

wpaform3.doc • rev. 1/3/2013 Page 4 of 8



1. c.

d.

Massachusetts Department of Environmental Protection Bureau of Resource Protection - Wetlands

WPA Form 3 – Notice of Intent

Massachusetts Wetlands Protection Act M.G.L. c. 131, §40

Provided by MassDEP:

MassDEP File Number

Document Transaction Number

Boston (Dorcehester)

City/Town

C. Other Applicable Standards and Requirements (cont'd)

If yes, the project is also subject to Massachusetts Endangered Species Act (MESA) review (321 CMR 10.18). To qualify for a streamlined, 30-day, MESA/Wetlands Protection Act review, please complete Section C.1.C, and include requested materials with this Notice of Intent (NOI); OR complete Section C.1.d, if applicable. If MESA supplemental information is not included with the NOI, by completing Section 1 of this form, the NHESP will require a separate MESA filing which may take up to 90 days to review (unless noted exceptions in Section 2 apply, see below).

Subr	nit Supplemental Information for Endange	red Species Review*	
1.	□ Percentage/acreage of property to be altered.	ered:	
	(a) within wetland Resource Area	0% percentage/acreage	
	(b) outside Resource Area	percentage/acreage	
2.	Assessor's Map or right-of-way plan	of site	
3.	Project plans for entire project site, in wetlands jurisdiction, showing existing ar tree/vegetation clearing line, and clearly	nd proposed conditions, ex	xisting and proposed
	(a) Project description (including description buffer zone)	cription of impacts outside	of wetland resource area &
	(b) Photographs representative of the	site	
	(c) MESA filing fee (fee information av http://www.mass.gov/dfwele/dfw/nhesp Make check payable to "Commonwe NHESP at above address	/regulatory_review/mesa/	
	Projects altering 10 or more acres of land, a	lso submit:	
	(d) Vegetation cover type map of site		
	(e) Project plans showing Priority & E	stimated Habitat boundari	es
OR (Check One of the Following		
1. [Project is exempt from MESA review Attach applicant letter indicating which http://www.mass.gov/dfwele/dfw/nhe the NOI must still be sent to NHESP 310 CMR 10.37 and 10.59.)	ch MESA exemption application spylication in the spyling spyling in the spyling i	a/mesa exemptions.htm;
2. [Separate MESA review ongoing.	a. NHESP Tracking #	b. Date submitted to NHESP

^{*} Some projects **not** in Estimated Habitat may be located in Priority Habitat, and require NHESP review (see http://www.mass.gov/dfwele/dfw/nhesp/nhesp.htm, regulatory review tab). Priority Habitat includes habitat for state-listed plants and strictly upland species not protected by the Wetlands Protection Act.

^{**} MESA projects may not be segmented (321 CMR 10.16). The applicant must disclose full development plans even if such plans are not required as part of the Notice of Intent process.

wpaform3.doc • rev. 1/3/2013

Page 5 of 8



Online Users: Include your document transaction number (provided on your receipt page) with all supplementary information you submit to the Department.

Massachusetts Department of Environmental ProtectionBureau of Resource Protection - Wetlands

WPA Form 3 - Notice of Intent

Massachusetts Wetlands Protection Act M.G.L. c. 131, §40

Provided by MassDEP: MassDEP File Number Document Transaction Number Boston (Dorcehester) City/Town

C. Other Applicable Standards and Requirements (cont'd)

٠.	O (11101)	фрисав	io Giarraarao arra 1104an	omonto (oon a)
	3. 🗌	Include co	MESA review completed. by of NHESP "no Take" determinatio a approved plan.	n or valid Conservation & Management
2.	For coastal projects only, is any portion of the proposed project located below the mean high water line or in a fish run?			ject located below the mean high water
	a. Not applicable – project is in inland resource area only			у
	b. Yes	⊠ No	If yes, include proof of mailing or ha	and delivery of NOI to either:
			South Shore - Cohasset to Rhode Island, and the Cape & Islands:	North Shore - Hull to New Hampshire:
			Division of Marine Fisheries - Southeast Marine Fisheries Station Attn: Environmental Reviewer 1213 Purchase Street – 3rd Floor New Bedford, MA 02740-6694	Division of Marine Fisheries - North Shore Office Attn: Environmental Reviewer 30 Emerson Avenue Gloucester, MA 01930
	please con	tact MassDE		or coastal towns in the Northeast Region, s in the Southeast Region, please contact
3.	Is any porti	ion of the pro	oposed project within an Area of Criti	ical Environmental Concern (ACEC)?
	a. 🛛 Yes	☐ No	Website for ACEC locations). Note	instructions to WPA Form 3 or MassDEP : electronic filers click on Website.
	Neponset F	River Estuar	У	
4.				
	a. 🗌 Yes 🗵 No			
5.			e subject to a Wetlands Restriction C c. 131, § 40A) or the Coastal Wetlar	Order under the Inland Wetlands nds Restriction Act (M.G.L. c. 130, § 105)?
	a. 🗌 Yes	⊠ No		
6.	Is this proje	ect subject to	provisions of the MassDEP Stormw	vater Management Standards?
	 a. Yes. Attach a copy of the Stormwater Report as required by the Stormwater Management Standards per 310 CMR 10.05(6)(k)-(q) and check if: 1. Applying for Low Impact Development (LID) site design credits (as described in Stormwater Management Handbook Vol. 2, Chapter 3) 			
	2.	A portion o	f the site constitutes redevelopment	
	3.	Proprietary	BMPs are included in the Stormwat	er Management System.
	b. No	. Check why	the project is exempt:	
	1. 🗌	Single-fam	ily house	

wpaform3.doc • rev. 1/3/2013 Page 6 of 8



D.

Massachusetts Department of Environmental ProtectionBureau of Resource Protection - Wetlands

WPA Form 3 – Notice of Intent

Massachusetts Wetlands Protection Act M.G.L. c. 131, §40

Provided by MassDEP:

MassDEP File Number

Document Transaction Number

Boston (Dorcehester)

City/Town

C. Other Applicable Standards and Requirements (cont'd)

2.	Emergency road repair	
3. [n or equal to 4 single-family houses or less than or project) with no discharge to Critical Areas.
Add	itional Information	
Applica	ants must include the following with this Notice	e of Intent (NOI). See instructions for details.
	Users: Attach the document transaction nur ng information you submit to the Department.	nber (provided on your receipt page) for any of the
1. 🛚		a narrative description, if necessary) containing commission and the Department to locate the site.
2. 🛚		ctivities (including activities proposed to serve as a ation area or other mitigating measure) relative to ea.
3. 4. 4.	Identify the method for BVW and other reso Field Data Form(s), Determination of Applic and attach documentation of the methodolog List the titles and dates for all plans and oth	
	N. Tu	
a. P	Plan Title	
b. P	Prepared By	c. Signed and Stamped by
d. F	inal Revision Date	e. Scale
_	dditional Plan or Document Title	g. Date
5. 🔲	If there is more than one property owner, pleased on this form.	ease attach a list of these property owners not
6. 🛛	Attach proof of mailing for Natural Heritage	and Endangered Species Program, if needed.
7.	Attach proof of mailing for Massachusetts D	ivision of Marine Fisheries, if needed.
8. 🛛	Attach NOI Wetland Fee Transmittal Form	
9. 🛛	Attach Stormwater Report, if needed.	

wpaform3.doc • rev. 1/3/2013 Page 7 of 8



Massachusetts Department of Environmental Protection Bureau of Resource Protection - Wetlands

WPA Form 3 – Notice of Intent

Massachusetts Wetlands Protection Act M.G.L. c. 131, §40

Prov	ided by MassDEP:
	MassDEP File Number
	Document Transaction Number
	Boston (Dorcehester) City/Town

1/1C/0010

	sed for projects of any city, town, county, or district of d Indian tribe housing authority, municipal housing asportation Authority.	
Applicants must submit the following information Transmittal Form) to confirm fee payment:	(in addition to pages 1 and 2 of the NOI Wetland Fee	
0002239759 3/18/19		
2. Municipal Check Number 3. Check date		
e-Payment		
4. State Check Number 5. Check date		
Commonwealth of Massachusetts	Department of Conservation & Recreation	
6 Payor name on check: First Name	7 Payer name on check: Last Name	

F. Signatures and Submittal Requirements

I hereby certify under the penalties of perjury that the foregoing Notice of Intent and accompanying plans, documents, and supporting data are true and complete to the best of my knowledge. I understand that the Conservation Commission will place notification of this Notice in a local newspaper at the expense of the applicant in accordance with the wetlands regulations, 310 CMR 10.05(5)(a).

I further certify under penalties of perjury that all abutters were notified of this application, pursuant to the requirements of M.G.L. c. 131, § 40. Notice must be made by Certificate of Mailing or in writing by hand delivery or certified mail (return receipt requested) to all abutters within 100 feet of the property line of the project location.

	4/16/2019
Signature of Applicant	2. Date
	4/16/2019
3. Signature of Property Owner (if different)	4. Date
5. Signature of Representative (if any)	6. Date

For Conservation Commission:

Two copies of the completed Notice of Intent (Form 3), including supporting plans and documents, two copies of the NOI Wetland Fee Transmittal Form, and the city/town fee payment, to the Conservation Commission by certified mail or hand delivery.

For MassDEP:

One copy of the completed Notice of Intent (Form 3), including supporting plans and documents, one copy of the NOI Wetland Fee Transmittal Form, and a **copy** of the state fee payment to the MassDEP Regional Office (see Instructions) by certified mail or hand delivery.

Other:

If the applicant has checked the "yes" box in any part of Section C, Item 3, above, refer to that section and the Instructions for additional submittal requirements.

The original and copies must be sent simultaneously. Failure by the applicant to send copies in a timely manner may result in dismissal of the Notice of Intent.

wpaform3.doc • rev. 1/3/2013 Page 8 of 8



Massachusetts Department of Environmental Protection

Bureau of Resource Protection - Wetlands

NOI Wetland Fee Transmittal Form

Massachusetts Wetlands Protection Act M.G.L. c. 131, §40

Important: When filling out forms on the computer, use only the tab key to move your cursor - do not use the return key.





A. Applicant In	formation					
Location of Project	Location of Project:					
Tenean Beach		Boston				
a. Street Address		b. City/Town				
0002239759		\$75.00 - please see attach	ned fee calculation			
c. Check number		d. Fee amount				
2. Applicant Mailing	Applicant Mailing Address:					
Andy		Backman				
a. First Name		b. Last Name				
Massachusetts D	Massachusetts Department of Conservation & Recreation					
c. Organization						
251 Causeway St	251 Causeway Street, Suite 600					
d. Mailing Address						
Boston		MA	02114			
e. City/Town		f. State	g. Zip Code			
617-626.1342		andy.backman@mass.go	V			
h. Phone Number	i. Fax Number	j. Email Address				
3. Property Owner (i	f different):					
Nicholas		Gove				
a. First Name		b. Last Name	b. Last Name			
Massachusetts D	Massachusetts DCR, Deputy Commissioner for Recreation and Operations					
c. Organization		•				
251 Causeway St	reet, Suite 600					
d. Mailing Address						
Boston		MA	02114			
e. City/Town		f. State	g. Zip Code			
617-626-1250						
h. Phone Number	i. Fax Number	j. Email Address				

To calculate filing fees, refer to the category fee list and examples in the instructions for filling out WPA Form 3 (Notice of Intent).

B. Fees

Fee should be calculated using the following process & worksheet. *Please see Instructions before filling out worksheet.*

Step 1/Type of Activity: Describe each type of activity that will occur in wetland resource area and buffer zone.

Step 2/Number of Activities: Identify the number of each type of activity.

Step 3/Individual Activity Fee: Identify each activity fee from the six project categories listed in the instructions.

Step 4/Subtotal Activity Fee: Multiply the number of activities (identified in Step 2) times the fee per category (identified in Step 3) to reach a subtotal fee amount. Note: If any of these activities are in a Riverfront Area in addition to another Resource Area or the Buffer Zone, the fee per activity should be multiplied by 1.5 and then added to the subtotal amount.

Step 5/Total Project Fee: Determine the total project fee by adding the subtotal amounts from Step 4.

Step 6/Fee Payments: To calculate the state share of the fee, divide the total fee in half and subtract \$12.50. To calculate the city/town share of the fee, divide the total fee in half and add \$12.50.



Massachusetts Department of Environmental Protection

Bureau of Resource Protection - Wetlands

NOI Wetland Fee Transmittal Form

Massachusetts Wetlands Protection Act M.G.L. c. 131, §40

B. Fees (continued)			
Step 1/Type of Activity	Step 2/Number of Activities	Step 3/Individual Activity Fee	Step 4/Subtotal Activity Fee
2 (j). Other Activity	1	\$125.00	\$125.00
	Step 5/To	otal Project Fee:	\$125.00
	Step 6/	Fee Payments:	
	Total	Project Fee:	\$125.00 a. Total Fee from Step 5
	State share	of filing Fee:	\$50.00 b. 1/2 Total Fee less \$12.50
	City/Town share	e of filling Fee:	\$75.00 c. 1/2 Total Fee plus \$12.50

C. Submittal Requirements

a.) Complete pages 1 and 2 and send with a check or money order for the state share of the fee, payable to the Commonwealth of Massachusetts.

Department of Environmental Protection Box 4062 Boston, MA 02211

b.) **To the Conservation Commission:** Send the Notice of Intent or Abbreviated Notice of Intent; a **copy** of this form; and the city/town fee payment.

To MassDEP Regional Office (see Instructions): Send a copy of the Notice of Intent or Abbreviated Notice of Intent; a **copy** of this form; and a **copy** of the state fee payment. (E-filers of Notices of Intent may submit these electronically.)

DCR Operations & Maintenance Plans – NOI fee calculation

The activities are not related to construction. These are day-to-day maintenance activities conducted by DCR park staff. The most reasonable way to estimate project costs is to estimate salaries of the staff for the portions of their time that are spent with maintenance activities on the DCR beaches.

For each of the 4 NOIs, cost estimate is highlighted in the choices below from the listed City of Boston NOI filing fees.

City of Boston - NOI filing fees

- \$25 for projects that cost \$1,000 or less
- \$50 for projects that cost between \$1,000 \$50,000
- \$75 for projects that cost between \$50,000 \$100,000,
- .075% of the cost for projects that are more than \$100,000. The most we will charge you is \$1,500.

Given the required split between municipal and state filing fees, the city filing fee is calculated at \$75 for each NOI, and \$50 for the state, for a total filing fee of \$125.

List of Attachments to Notice of Intent

- 1. Operations & Maintenance Plan Narrative
- 2. Maps
- USGS Locus
- FEMA Flood Zone Map
- Coastal Wetland Resource Area Map
- Project Area Maps
- 3. List of Mailed NOI files
- 4. Abutter Notification Documents

Attachment 1: Project Narrative

Department of Conservation and Recreation Operations and Maintenance Plan Tenean Beach



PROJECT NARRATIVE

Introduction

The Department of Conservation and Recreation ("Department" of "DCR") seeks an Order of Conditions issued pursuant to the Massachusetts Wetlands Protection Act (WPA) and its implementing regulations, 310 CMR 10.00 et seq. (Regulations), for an Operations and Maintenance Plan (OMP), for Tenean Beach in Dorchester neighborhood of the City of Boston as defined in the resource area maps enclosed in this NOI package.

The intent of the OMP is to allow periodic, routine maintenance activities, in compliance with the WPA and Regulations, while providing for protection of coastal resource areas, improve DCR's ability to provide proper maintenance at these locations and enhance the public enjoyment of Tenean Beach Park. Operations and maintenance practices on coastal beaches must meet the WPA Performance Standards for Coastal Resource Areas by avoiding the adverse effects listed in 310 CMR 10.27. The planned activities within coastal wetland resource areas and their buffer zones are subject to jurisdiction under the WPA and its Regulations. Coastal wetland resources that fall within the area of work activities (shown on Work Area Map) are described below. Coastal wetland resource areas that occur outside the area of work activities are not described nor included in the NOI.

Coastal Wetland Resource Areas

This section provides a brief description of each coastal resource area covered by the WPA and its Regulations that is within the OMP project site. Each section begins with the regulatory definition of the resource area, followed by WPA performance standards, and applicability to the site. Coastal wetland resource areas at this site include Coastal Beach, Salt Marsh, and Land Subject to Storm Flowage. These resource areas are delineated on the attached coastal wetland resources map.

A. Coastal Beach:

Coastal Beach is defined as any unconsolidated sediment subject to wave, tidal and coastal storm action which forms the gently sloping shore of a body of salt water and includes tidal flats. Coastal beaches extend from the mean low water line landward to the dune line, coastal bank line or the seaward edge of existing human-made structures, whichever is closest to the ocean (310 CMR 10.27).

WPA Performance Standards:

Any project on a coastal beach shall not have an adverse effect by increasing erosion, decreasing the volume or changing the form of any such coastal beach or an adjacent or down-drift coastal beach.

Applicability for Operations & Maintenance Activities:

On this site, the coastal beach is the area characterized by the sandy substrate, occupying the intertidal area that extends along the waterfront, and extending landward toward the property boundary and adjacent local road system. Operations and maintenance activities that are conducted on a regular basis by DCR staff on DCR coastal properties are described on pages 3-5 of this narrative. All numbered activities are potentially applicable to the coastal beach resource area at Constitution



Beach. The day-to-day maintenance activities will not alter nor adversely affect this coastal resource.

B. Land Subject to Coastal Storm Flowage:

Land Subject to Coastal Storm Flowage includes low-lying areas along the coast that are within the 100-year flood hazard zone as determined by the Federal Emergency Management Agency (FEMA).

Applicability for Operations & Maintenance Activities:

At this site, the resource area includes the beach and the northeastern part of the property landward from the beach to the roadway / property boundary. (refer to FIRM map Attachment 3). **The Operations and Maintenance activities listed on pages 3** – **5 will not result in adverse impacts to storm damage prevention and flood control interests**.

Operations and routine maintenance activities for DCR coastal properties are listed and described in the following pages.



DEPARTMENT OF CONSERVATION AND RECREATION TENEAN BEACH IN DORCHESTER OPERATIONS AND MAINTENANCE PLAN

- 1. **Equipment**: The Department utilizes a variety of equipment to maintain Tenean Beach which includes 4-wheeled front-end loaders for loading and removing debris, tractor drawn mechanical beach rakes consisting of a hydraulic operated conveyer tine and hopper collection system, 6-10 wheel heavy dump trucks disposal of debris, and 4-wheel drive utility vehicles for emergency response. The Department's equipment shall be operated on the beach and buffer zone for the purpose of collecting and removing debris or providing emergency response services. The equipment shall not be stored or left unattended on the beach. Equipment is stored at an off-site Department facility.
- 2. **Contractors and vendors**: The Department shall monitor contractor and vendor activities for compliance with approved operations or maintenance activities.
- 3. **Debris removal**: Debris, including organic material and man-made debris and trash, may be removed from the beach and other resource areas identified in this Project Narrative and buffer zones as needed. The Department will remove debris by hand whenever possible. Debris may be removed using a front-end loader and heavy dump trucks when other means are not feasible. Equipment shall be staged from the coastal beach or other solid surfaces to remove debris. Debris removal will not "alter" (as defined in 310 CMR 10.04) the coastal beach. Debris removal will not occur in the intertidal zone. Should debris removal operations require an alteration to the coastal beach, the Department shall file for an emergency certification. Collected debris shall not be stored at the project site and will be removed and disposed off-site.
- 4. **Marine life mortality and disposal**: The Department follows proper and routine disposal procedures of individual vertebrate and invertebrate marine mortalities. In the case of large-volume of individuals, or large-scale marine life such as whale carcasses, the Department will consult with the proper state and federal agencies to create an acceptable plan based on guidelines and recommendations for proper disposal. If removal and disposal operations require, the Department shall file for an emergency certification.
- 5. **Mechanical beach cleaning:** This activity is essential for public health and safety and will be accomplished in such a manner to preserve the existing form, volume and grain-size distribution of the beach to avoid an alteration to the resource area. Beaching raking is only performed in the resource work areas identified in the enclosed maps. Beach raking will not occur in the intertidal zone. The Department's tractor drawn mechanical beach rake collects trash and debris buried in the top layer of loose sand to a depth of 3". The trash and debris collected in the beach rakes hopper is then dumped into a 6-10 wheel dump truck and disposed of off-site. Front end loaders are utilized to remove debris that is too large for hand collection. Tenean Beach is periodically cleaned in this manner once per week, during the months of May through September.
- 6. **Special events**: The Department shall require event proponents to submit a *State Parks Special Use Permit* for applicable events. If the activity warrants, the Department will require the Permittee to file a Request for Determination of Applicability (RDA) or a Notice of Intent (NOI) with the Conservation Commission.



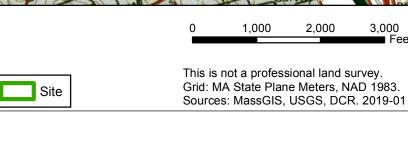
- 7. Coastal storm surges, flooding, reclamation of sand, associated clean-up: During coastal storms and astronomical high tides, surge impacts and over wash is often observed depositing sand and other debris onto the abutting sidewalks, public way and pavilion areas. This material represents a public safety hazard and may require closure of the public way during extreme events. After coastal storms cease, the Department may remove sand and other debris via heavy equipment. Debris collected from the public way will be disposed of offsite.
- 8. **Infrastructure Repairs and Maintenance:** Existing recreational facilities and structures such as the Harbor Walk, pavilions and playground require routine maintenance. DCR must service these assets as well as other infrastructure such as the lighting along the boardwalk and parking area when repairs are needed due to vandalism, or when wear and tear requires replacement of some its components. This operation shall exclude the full removal or reconstruction of any entire serviced infrastructure.
- 9. **Minor activities**: the following activities may be performed year-round as needed:
 - Manual removal of trash from the beach and buffer zone, including sidewalks, pavilions, bathhouse, etc.;
 - Mowing, pruning or string trimming of vegetation on the parking lot side of the seawall and beach boardwalk, not within in the resource work area;
 - Power washing and graffiti removal from sidewalks, buildings, pavilions, playground, athletic courts, and other related hardscapes and infrastructure;
 - Parking area, sidewalk and public way maintenance activities such as pot-hole repairs, application of pavement markings, street light maintenance, sign installation and maintenance, and maintenance of storm water and flood control infrastructure¹.
 - Activities necessary for operations and planning that are temporary and have negligible impact e.g. sampling, survey, and monitoring.
- 10. **Amendments**: Any change of the work and activities described in this OMP shall require the Department to file a written request for amendment with the Conservation Commission/or the Department of Environmental Protection.
- 11. **Emergency Certification Process**: The Department will seek an emergency certification in accordance with 310 CMR 10.06 for any warranted, non-approved activities needed for the protection of public health or safety.

¹ The Department's storm water maintenance activities are outlined in the Department's National Pollutant Discharge Elimination System (NPDES) permit. A copy of our NPDES permit and Checklist for Storm Water Report are enclosed with the NOI.

Attachment 2: Maps

Department of Conservation and Recreation Operations and Maintenance Plan Tenean Beach

Massachusetts Department of Conservation and Recreation Operations and **Dorchester Shores Reservation USGS Locus** Maintenance Plan AT BOSTON
COLUMBIA POINT CAMP
Pumping
Sta Fox Point Malibu Beach **BM** 6.4 Commercial Point Mud Squantum oint Field Gorner Gibson Playgroupd McMorrow Tenean Beach groun 3,000 Feet 1,000 2,000





NORTH



NOTES TO USERS

This map is for use in administering the National Flood Insurance Program. It does not necessarily identify all areas subject to flooding, particularly from local drainage sources of small size. The community map repository should be consulted for possible updated or additional flood hazard information.

To obtain more detailed information in areas where Base Flood Elevations (BFEs) and/or floodways have been determined, users are encouraged to consult the Flood Profiles and Floodway Data and/or Summary of Stillwater Elevations tables contained within the Flood Insurance Study (FIS) Report that accompanies this FIRM. Users should be aware that BFEs shown on the FIRM represent rounded whole-foot elevations. These BFEs are intended for flood insurance rating purposes only and should not be used as the sole source of flood elevation information. Accordingly, flood elevation data presented in the FIS Report should be utilized in conjunction with the FIRM for purposes of construction and/or floodplain management.

Coastal Base Flood Elevations shown on this map apply only landward of 0.0' North American Vertical Datum of 1988 (NAVD 88). Users of this FIRM should be aware that coastal flood elevations are also provided in the Summary of Stillwater Elevations table in the Flood Insurance Study Report for this jurisdiction. Elevations shown in the Summary of Stillwater Elevations table should be used for construction and/or floodplain management purposes when they are higher than the elevations shown on this FIRM.

Boundaries of the floodways were computed at cross sections and interpolated between cross sections. The floodways were based on hydraulic considerations with regard to requirements of the National Flood Insurance Program. Floodway widths and other pertinent floodway data are provided in the Flood Insurance Study Report for this jurisdiction.

The AE Zone category has been divided by a Limit of Moderate Wave Action (LiMWA). The LiMWA represents the approximate landward limit of the 1.5-foot breaking wave. The effects of wave hazards between the VE Zone and the LiMWA (or between the shoreline and the LiMWA for areas where VE Zones are not identified) will be similar to, but less severe than those in the VE Zone.

Certain areas not in Special Flood Hazard Areas may be protected by flood control structures. Refer to Section 2.4 "Flood Protection Measures" of the Flood Insurance Study Report for information on flood control structures for this jurisdiction.

The **projection** used in the preparation of this map was Massachusetts State Plane Mainland Zone (FIPS zone 2001). The horizontal datum was NAD 83, GRS 1980 spheroid. Differences in datum, spheroid, projection or UTM zones used in the production of FIRMs for adjacent jurisdictions may result in slight positional differences in map features across jurisdiction boundaries. These differences do not affect the accuracy of this FIRM.

Flood elevations on this map are referenced to the North American Vertical Datum of 1988. These flood elevations must be compared to structure and ground elevations referenced to the same vertical datum. For information regarding conversion between the National Geodetic Vertical Datum of 1929 and the North American Vertical Datum of 1988, visit the National Geodetic Survey website at http://www.ngs.noaa.gov or contact the National Geodetic Survey at the following

NGS Information Services NOAA, N/NGS12 National Geodetic Survey SSMC-3, #9202 1315 East-West Highway Silver Spring, Maryland 20910-3282 (301) 713-3242

To obtain current elevation, description, and/or location information for bench marks shown on this map, please contact the Information Services Branch of the National Geodetic Survey at (301) 713-3242, or visit its website at http://www.ngs.noaa.gov.

Base map information shown on this FIRM is derived from Massachusetts Geographic Information System (MassGIS) digital ortho-photography produced at 45 centimeter (2005) and 30 centimeter (2008) resolution. Aerial photography is dated Spring 2005 and Spring 2008.

he profile baselines depicted on this map represent the hydraulic modeling baselin that match the flood profiles in the FIS report. As a result of improved topographic data, the profile baseline, in some cases, may deviate significantly from the channel centerline or appear outside the SFHA.

Based on updated topographic information, this map reflects more detailed and up-to-date stream channel configurations and floodplain delineations than those shown on the previous FIRM for this jurisdiction. As a result, the Flood Profiles and Floodway Data Tables for multiple streams in the Flood Insurance Study Report (which contains authoritative hydraulic data) may reflect stream channel distances that differ from what is shown on the map. Also, the road to floodplain relationships for unrevised streams may differ from what is shown on previous maps.

Corporate limits shown on this map are based on the best data available at the time of publication. Because changes due to annexations or de-annexations may have occurred after this map was published, map users should contact appropriate community officials to verify current corporate limit locations.

Please refer to the separately printed Map Index for an overview map of the county showing the layout of map panels; community map repository addresses; and a Listing of Communities table containing National Flood Insurance Program dates for each community as well as a listing of the panels on which each community

For information on available products associated with this FIRM visit the Map Service Center (MSC) website at http://msc.fema.gov. Available products may include previously issued Letters of Map Change, a Flood Insurance Study Report, and/or digital versions of this map. Many of these products can be ordered or obtained directly from the MSC website.

If you have questions about this map, how to order products, or the National Flood Insurance Program in general, please call the FEMA Map Information eXchange (FMIX) at 1-877-FEMA-MAP (1-877-336-2627) or visit the FEMA website at http://www.fema.gov/business/nfip.

ZONEVE 895000 M ZONEWE (EL 14) FLOOD HAZARD INFORMATION IS NOT SHOWN ON THIS MAP ZONEAE (EL 12) 893000 M 71° 01' 52.5" ZONE AE 71° 03' 45"

FLOODING EFFECTS FROM (EL 10)

237000 M

JOINS PANEL 0083

71° 03' 45"

238000 M

71° 01' 52.5"

annual chance flood are shown on this panel. However, all structures taken into consideration for the purpose of coastal flood hazard analysis and mapping are present in the DFIRM database in S_Gen_Struct.

Only coastal structures that are certified to provide protection from the 1-percent-

LEGEND

SPECIAL FLOOD HAZARD AREAS (SFHAs) SUBJECT TO INUNDATION BY THE 1% ANNUAL CHANCE FLOOD The 1% annual chance flood (100-year flood), also known as the base flood, is the flood that has a 1% chance of being equaled or exceeded in any given year. The Special Flood Hazard Area is the area subject to flooding by the 1% annual chance flood. Areas of Special Flood Hazard include Zones A, AE, AH, AO, AR, A99, V, and VE. The Base Flood Elevation is the water-surface elevation of the 1% annual chance flood.

No Base Flood Elevations determined.

ZONE AF Base Flood Elevations determined.

ZONE AO

Flood depths of 1 to 3 feet (usually areas of ponding); Base Flood Elevations

depths determined. For areas of alluvial fan flooding, velocities also determined. Special Flood Hazard Areas formerly protected from the 1% annual chance flood by a flood control system that was subsequently decertified. Zone

AR indicates that the former flood control system is being restored to provide protection from the 1% annual chance or greater flood. Area to be protected from 1% annual chance flood by a Federal flood

protection system under construction; no Base Flood Elevations determined.

Flood depths of 1 to 3 feet (usually sheet flow on sloping terrain); average

Coastal flood zone with velocity hazard (wave action); no Base Flood Elevations Coastal flood zone with velocity hazard (wave action); Base Flood Elevations

FLOODWAY AREAS IN ZONE AE

The floodway is the channel of a stream plus any adjacent floodplain areas that must be kept free of encroachment so that the 1% annual chance flood can be carried without substantial increases in flood heights.

OTHER FLOOD AREAS

Areas of 0.2% annual chance flood; areas of 1% annual chance flood with average depths of less than 1 foot or with drainage areas less than 1 square mile; and areas protected by levees from 1% annual chance flood.

OTHER AREAS

Areas determined to be outside the 0.2% annual chance floodplain. Areas in which flood hazards are undetermined, but possible.

COASTAL BARRIER RESOURCES SYSTEM (CBRS) AREAS

OTHERWISE PROTECTED AREAS (OPAs)

CBRS areas and OPAs are normally located within or adjacent to Special Flood Hazard Areas. 1% Annual Chance Floodplain Boundary

0.2% Annual Chance Floodplain Boundary Floodway boundary

_____ Zone D boundary ••••• CBRS and OPA boundary Boundary dividing Special Flood Hazard Area Zones and boundary dividing Special Flood Hazard Areas of different Base Flood Elevations,

flood depths, or flood velocities. Limit of Moderate Wave Action

Limit of Moderate Wave Action coincident with Zone Break Base Flood Elevation line and value; elevation in feet* ~~~ 513 ~~~

Base Flood Elevation value where uniform within zone; elevation in

*Referenced to the North American Vertical Datum of 1988

(23) - - - - - (23) -----

NA AN

Geographic coordinates referenced to the North American Datum of 45° 02' 08", 93° 02' 12" 1000-meter grid: Massachusetts State Plane Mainland Zone

4989000 M (FIPS Zone 2001), Lambert Conformal Conic projection 1000-meter Universal Transverse Mercator tick values, zone 19N DX5510 🗙 Bench mark (see explanation in Notes to Users section of this FIRM

> MAP REPOSITORIES Refer to Map Repositories list on Map Index EFFECTIVE DATE OF COUNTYWIDE FLOOD INSURANCE RATE MAP

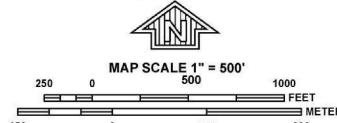
September 25, 2009

EFFECTIVE DATE(S) OF REVISION(S) TO THIS PANEL March 16, 2016 - to change Base Flood Elevations and Special Flood Hazard Areas, to change zone designations, to update the effects of wave action, to update corporate limits, to add roads and road names, to incorporate previously issued Letters of Map

Revision and to modify Coastal Barrier Resource System units. For community map revision history prior to countywide mapping, refer to the Community

Map History table located in the Flood Insurance Study report for this jurisdiction.

To determine if flood insurance is available in this community, contact your insurance agent or call the National Flood Insurance Program at 1-800-638-6620.



PANEL 0091J **FIRM**

FLOOD INSURANCE RATE MAP SUFFOLK COUNTY, MASSACHUSETTS (ALL JURISDICTIONS)

PANEL 91 OF 176

(SEE MAP INDEX FOR FIRM PANEL LAYOUT) CONTAINS:

BOSTON, CITY OF

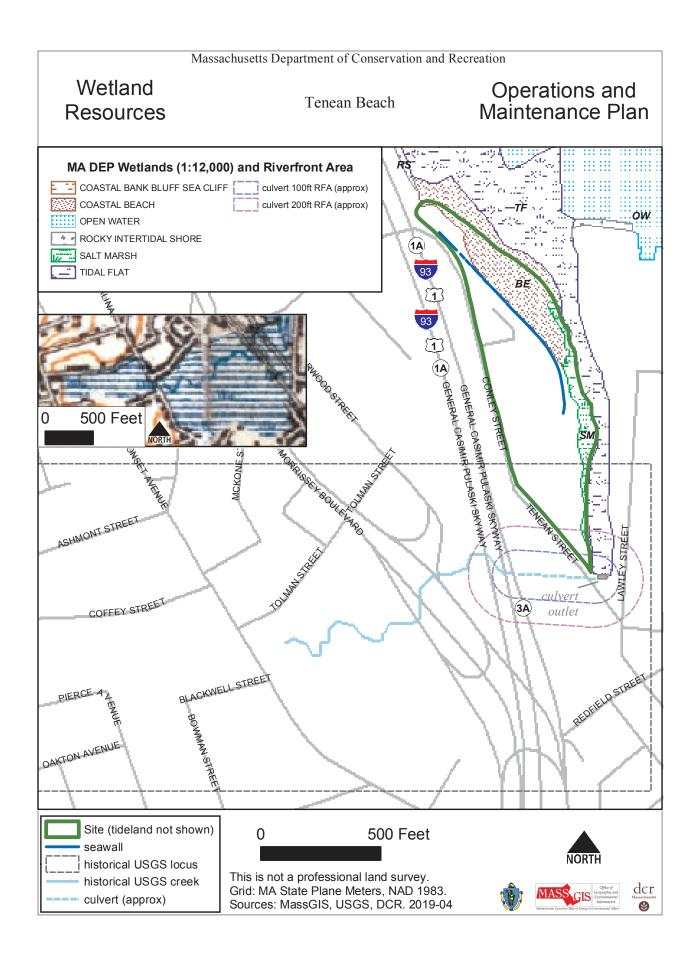
PANEL SUFFIX 250286 0091

Notice to User: The Map Number shown below should be used when placing map orders; the Community Number shown above should be used on insurance applications for the subject community.



MAP NUMBER 25025C0091J **MAP REVISED MARCH 16, 2016**

Federal Emergency Management Agency



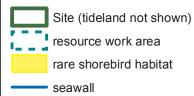
Massachusetts Department of Conservation and Recreation

Dorchester

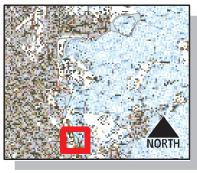
Dorchester Shores Reservation Tenean Beach

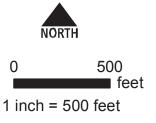
Operations and Maintenance Plan





This is not a professional land survey. Grid: StatePlane Meters, NAD1983. Sources: MassGIS, DCR, Google orthoimage service c.2019. 2019-04

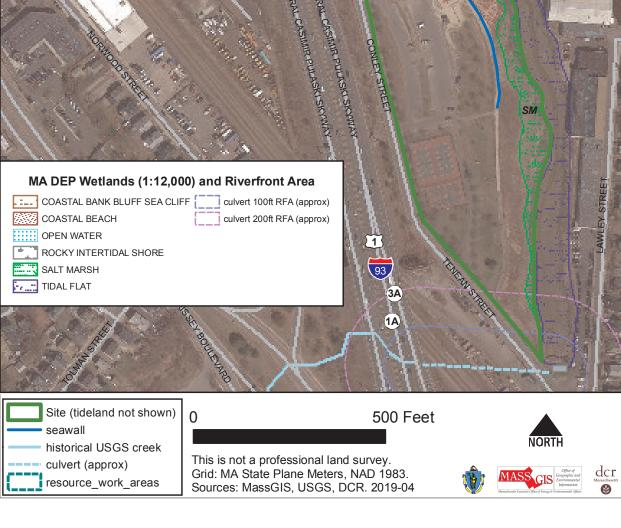








Massachusetts Department of Conservation and Recreation Operations and Maintenance Plan Tenean Beach Dorchester culvert 100ft RFA (approx) culvert 200ft RFA (approx)



Work Area

Attachment 3: List of Mailed NOI files

Department of Conservation and Recreation Operations and Maintenance Plan Tenean Beach 1. Original and copies delivered to: Boston Conservation Commission 1 City Hall Square, Room 709 Boston, MA 02201

2. Copy of NOI mailed to:

Natural Heritage and Endangered Species Program Division of Fisheries and Wildlife 1 Rabbit Hill Road, Westborough, MA 01581 Main Phone: 508.389.6360

3. Copy of NOI mailed to:

Department of Environmental Protection, Northeast Region 205B Lowell Street
Wilmington, Massachusetts 01887

Main Phone: 978-694-3200

0001 0919 1046 Since and April 10 EP Nor theast Region to Since and April 10, or POBOX NO ST. 205 B LOWED ST. DISS. 210-40 DISS. 210-40 DISS. ከ2 \[ለበፓ**ቦ** 1370 0007 0919 3088 3095 Street and Apr. No. or PO Box No. Sent TO MA Dept. of Total Postage and Fees Total Postage and Fees 95 Fe/rm 9800, April 2015 I-5N 7550-02-000-047 Extra Services & Fees (check box, add fee as appropriate)

Deturn Receipt (hardcopy)

\$ ☐ Certified Mail Restricted Delivery \$
☐ Adult Signature Required
☐ Adult Signature Restricted Delivery \$ Extra Services & Fees (check box, add fee as appropriate) For delivery information, visit our website at Certified Mail Fee Return Receipt (electronic) Certified Mail Fee See Reverse for Instructions Return Receipt (hardcopy) For delivery information, visit our website at www.usps.com? CERTHED MAVE RECEIPT po corah 59482° T ケと Fisha 01581 Game Sec. #0 Postmark Here

်

	SENDER: COMPLETE THIS SECTION	COMPLETE THIS SECTION ON DELIVERY
Y	■ Complete items 1, 2, and 3:	A. Signature
	Print your name and address on the reverse	X Agent
	so that we can return the card to you.	
www.usps.com®	Attach this card to the back of the mailpiece,	B. Received by (Printed Name) C. Date of Delivery
The state of the s	or on the front if space permits.	
And And Andrea	1. Article Addressed to:	D. Is delivery address different from item 1?
	Dept of Fish & Game	If YES, enter delivery address below:
Post	Natural Heritage + End. Spp. Program	
Here	1 Rabbit 4:11) Rd.	
	West borough, MA 01581	
		3. Service Type ☐ Priority Mail Express®
		Restricted Delivery
NHESP	9590 9402 4/92 8344 2559 02	estricted Delivery Grv
	2. Article Number (Transfer from service label)	Restricted Delivery
-	7016 1370 0001 0919 3095	Restricted Delivery
^{e)} Ve/se for Instructions	PS Form 3811, July 2015 PSN 7530-02-000-9053	Domestic Return Receipt

SENDER: COMPLETE THIS SECTION	COMPLETE THIS SECTION ON DELIVERY
Complete items 1, 2, and 3.	A. Signature
■ Print your name and address on the reverse so that we can return the card to you.	X ☐ Addressee
Attach this card to the back of the mailpiece, or on the front if space permits.	B. Received by (Printed Name) C. Date of Delivery
1. Article Addressed to:	1?
DEP Northeast Region HQ.	If YES, enter delivery address below:
205B Lowell St.	
Wilmington, MA 01887	
	Restricted Delivery
9590 9402 4792 8344 2558 96	Collect on Delivery Collect on Delivery Collect on Delivery Collect on Delivery
2. Article Number (Transfer from service label)	☐ Collect on Delivery Restricted Delivery ☐ Signature Confirmation ☐ Signature Confirmation
7016 1370 0001 0419 3088	☐ Insured Mail Restricted Delivery Restricted Delivery (over \$500)

PS Form 3811, July 2015 PSN 7530-02-000-9053

Domestic Return Receipt

Attachment 4: Abutter Notification Documents

Department of Conservation and Recreation Operations and Maintenance Plan Tenean Beach

NOTIFICATION TO ABUTTERS UNDER THE WETLANDS PROTECTION ACT

In accordance with the Wetlands Protection Act (MGL c. 131, § 40) and its regulations (310 CMR 10.00), a public hearing will be held by the Boston Conservation Commission to review a Notice of Intent filed by the Massachusetts Department of Conservation and Recreation (DCR) for DCR's Operations and Maintenance Plan for Tenean Beach in Dorchester. The Operations and Maintenance Plan concerns routine maintenance activities at Tenean Beach within the jurisdiction of the Wetlands Protection Act. You are being notified of this meeting as an abutter as defined in the regulations.

The public hearing will be held Wednesday, May 1, 2019 at 6:00 pm in the Piemonte Room, 5th floor of the Boston City Hall. You also may confirm and review hearing dates and agenda items at: https://www.boston.gov/public-notices

Applicant: Massachusetts Department of Conservation and Recreation

251 Causeway Street, Suite 600, Boston, MA 02114

A copy of the Notice of Intent or additional information may be obtained from DCR by contacting Andy Backman at DCR at the above address, at 617-626-1342 or Andy.Backman@mass.gov. A copy of the Notice of Intent may be examined at the Conservation Commission office in Room 709 at Boston City Hall during its set normal business hours. The Conservation Commission also can be contacted at (617) 635-3850.

Affidavit of Service

Levin HIBEAUCT, hereby certify under the pains & penalties of perjury that on 4/12/19 I gave notification to abutters in compliance with the second paragraph of dassachusetts General Laws Chapter 131, section 40, and the Boston Wetlands Bylaw, in connection with the following matter:
Operations and Maintenance Plans for DCR beach facilities in Boston
The form of notification, and a list of the butters to whom it was given and their addresses, are ttached to this Affidavit of Service.
4/12/19
Jame (signature) Date
KEVIN THIBEAUUT
lame (print)

PID	OWNER	ADDRESSEE	MLG_ADDRESS	MLG_CITYSTATE	MLG_ZIPCO	LOC_ADDRESS	LOC_CITY	LOC_ZIPCODE
1600225000	COMMONWLTH OF MASS		FREEPORT	DORCHESTER MA	02122	FREEPORT ST	DORCHESTER	02122
1600226000	COMM OF MASS MDC		201 VICTORY RD	DORCHESTER MA	02122	201 VICTORY RD	DORCHESTER	02122
1600227000	CITY OF BOSTON		229 VICTORY RD	DORCHESTER MA	02122	229 VICTORY RD	DORCHESTER	02122
1600228000	OLD COLONY YACHT CLUB THE		235 VICTORY RD	DORCHESTER MA	02122	235 VICTORY RD	DORCHESTER	02122
1600230000	NATIONAL GRID ENERGY SERVICE	NATIONAL GRID PROP TAX DEPT	40 SYLVAN RD	WALTHAM MA	02451	238 VICTORY RD	DORCHESTER	02122
1600231000	COMM OF MASS DPW		VICTORY RD	DORCHESTER MA	02122	VICTORY RD	DORCHESTER	02122
1602563000	MASS BAY TRANSPTN AUTHOR		TENEAN	DORCHESTER MA	02122	TENEAN ST	DORCHESTER	02122
1602563001	SULLIVAN & MCLAUGHLIN	C/O JOHN RUDICUS	74 LAWLEY ST	DORCHESTER MA	02122	TENEAN ST	DORCHESTER	02122
1602563002	CLEAR CHANNEL OUTDOOR INC		89 MAPLE ST	STONEHAM MA	02180	TENEAN ST	DORCHESTER	02122
1602566000	COMMWLTH OF MASS		TENEAN	DORCHESTER MA	02122	TENEAN ST	BOSTON	02122
1602566001	COMMONWEALTH OF MASS		TENEAN	DORCHESTER MA	02122	TENEAN ST	BOSTON	02122
1602567000	COMMONWEALTH OF MASS		170 TENEAN	DORCHESTER MA	02122	170 TENEAN ST	BOSTON	02122
1602568000	COMMWLTH OF MASS		TENEAN	DORCHESTER MA	02122	TENEAN ST	DORCHESTER	02122
1602568001	COMMONWEALTH OF MASS		CONLEY	DORCHESTER MA	02122	CONLEY ST	BOSTON	02122
1602569000	COMMONWEALTH OF MA		TENEAN	DORCHESTER MA	02122	TENEAN ST	DORCHESTER	02122
1602569001	COMMONWEALTH OF MASS		CONLEY	DORCHESTER MA	02122	CONLEY ST	DORCHESTER	02122
1602617010	BRUNO HOLDINGS LLC	C/O BRUNO HOLDINGS LLC	20 R ERICSSON ST	DORCHESTER MA	02122	8 ERICSSON ST	BOSTON	02122
1602617011	BRUNO HOLDINGS LLC	C/O BRUNO HOLDINGS LLC	20R ERICSSON ST	DORCHESTER MA	02122	6 ERICSSON ST	BOSTON	02122
1602617012	ACOUSTIC TECHNOLOGY INC	C/O ACOUSTIC TECHNOLOGY INC	30 JEFFIRIES ST	EAST BOSTON MA	02128	6 ERICSSON ST	BOSTON	02122
1602618000	JOKAM LLC		74 LAWLEY ST	DORCHESTER MA	02122	74 LAWLEY ST	BOSTON	02122
1602619000	COMM OF MASS MDC		LAWLEY	DORCHESTER MA	02122	LAWLEY ST	BOSTON	02122