# Harvard Longwood Campus Campus Wayfinding

25 Shattuck Street, Boston MA, 02115

Comprehensive Sign Plan

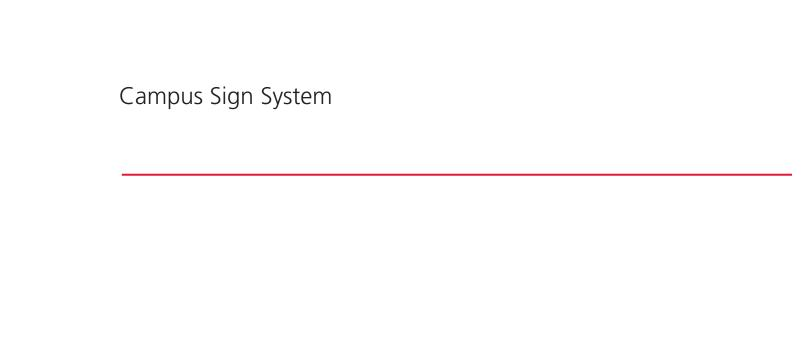
June 30, 2019


Roll Barresi & Associates

48 Dunster Street Cambridge, Massachusetts 02138 t. 617-868-5430 www.rollbarresi.com

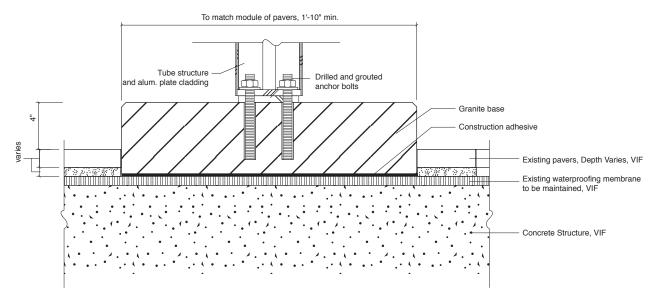
### Table of Contents

Campus Sign System	3 – 8
Comprehensive Sign Location Plans	9– 15
Harvard Medical School and Campus	16- 25
Harvard School of Dental Medicine	26– 30
Harvard T.H. Chan School of Public Health	31– 35

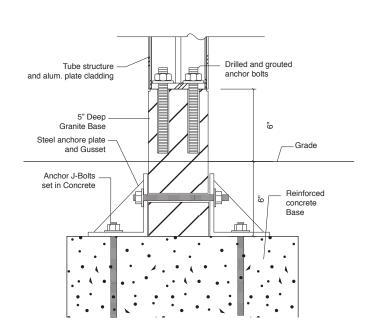




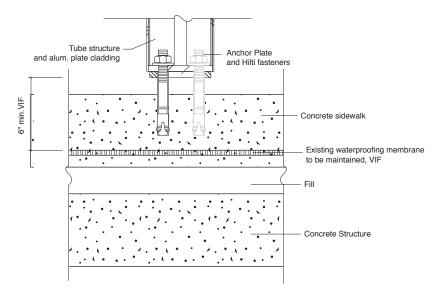




Base Detail - Shallow Depth Weighted Base Condition



Base Detail - Typical Condition



Base Detail - Shallow Depth Sidewalk Condition












Scale: 3/4" = 1'-0"

**Kit-of-Parts** 



Map GraphicsHarvard Longwood Campus<br/>Campus Wayfinding Design DevelopmentRoll Barresi & Associates

7



Comprehensive Sign Location Plans

#### TETLOW ST. CENTER FOR LIFE SCIENCE 77 Avenue Louis Pasteur S BOSTON < STREE PALACE ROAD **BOSTON LATIN SCHOOL** \_ \_ Elements Cafe BLACKEFAN Joseph B. Martin 4 Blackfan Street Conference Center $\supset$ Z ш > BRIGHAM & WOMEN'S HOSPITAL MCPHS UNIVERSITY Harvard BOSTON **Medical School** MASS. CHILDREN'S COLLEGE HOSPITAL OF ART PARKING Vanderbilt Hall AND DESIGN LONG WED OD AVENUE GOT arvard Sch of Dental Medicine 1 Totsen Medica 180 Longwoo LONGWOOD MEDICAL AREA Modell Center BOSTON Courtyard Cafe G03 CHILDREN'S HOSPITAL ledical Schoo Harvard T.H. Chan Sch

Countway Library

BRIGHAM CIRCLE

**T** 

>

Gordon Hall

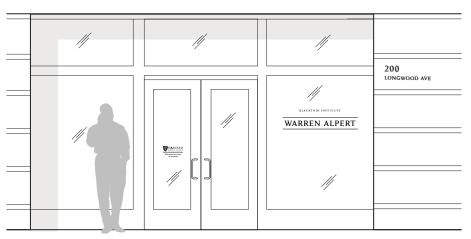
BRIGHAM AND WOMEN'S

HOSPITAL

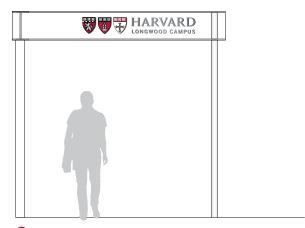
SHATTUCK STREET

Sebastian S. Kresge Building

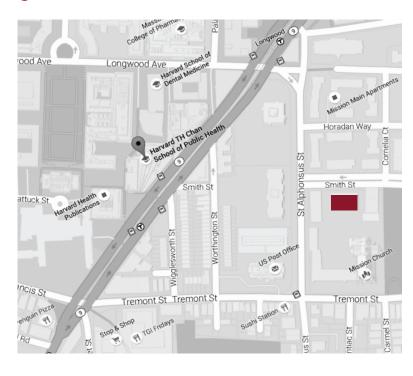
#### HARVARD MEDICAL SCHOOL







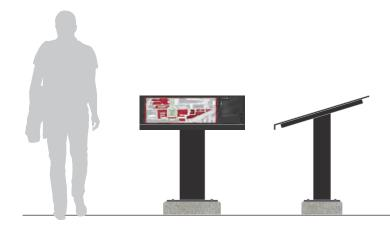




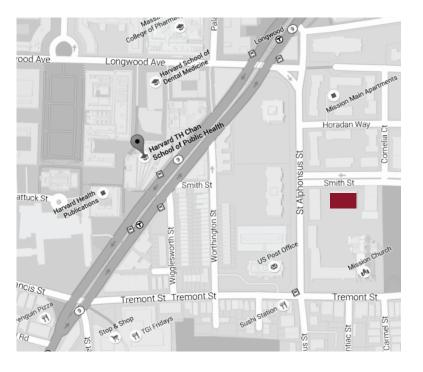




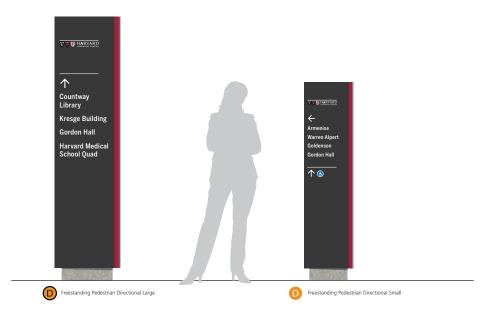
M Campus Map – Wall mounted

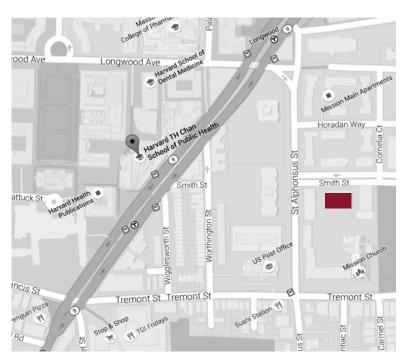


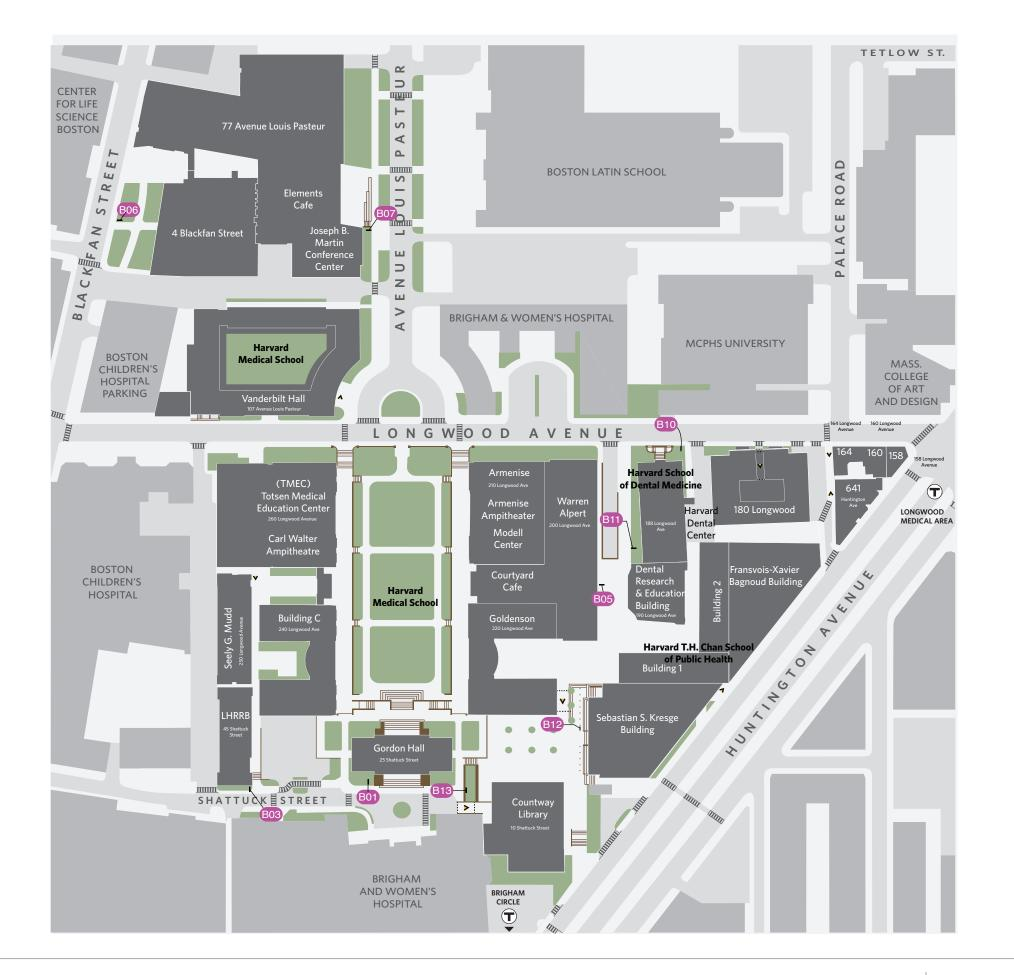
M Campus Map – Wayside graphic




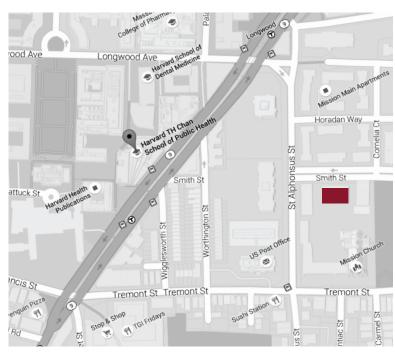


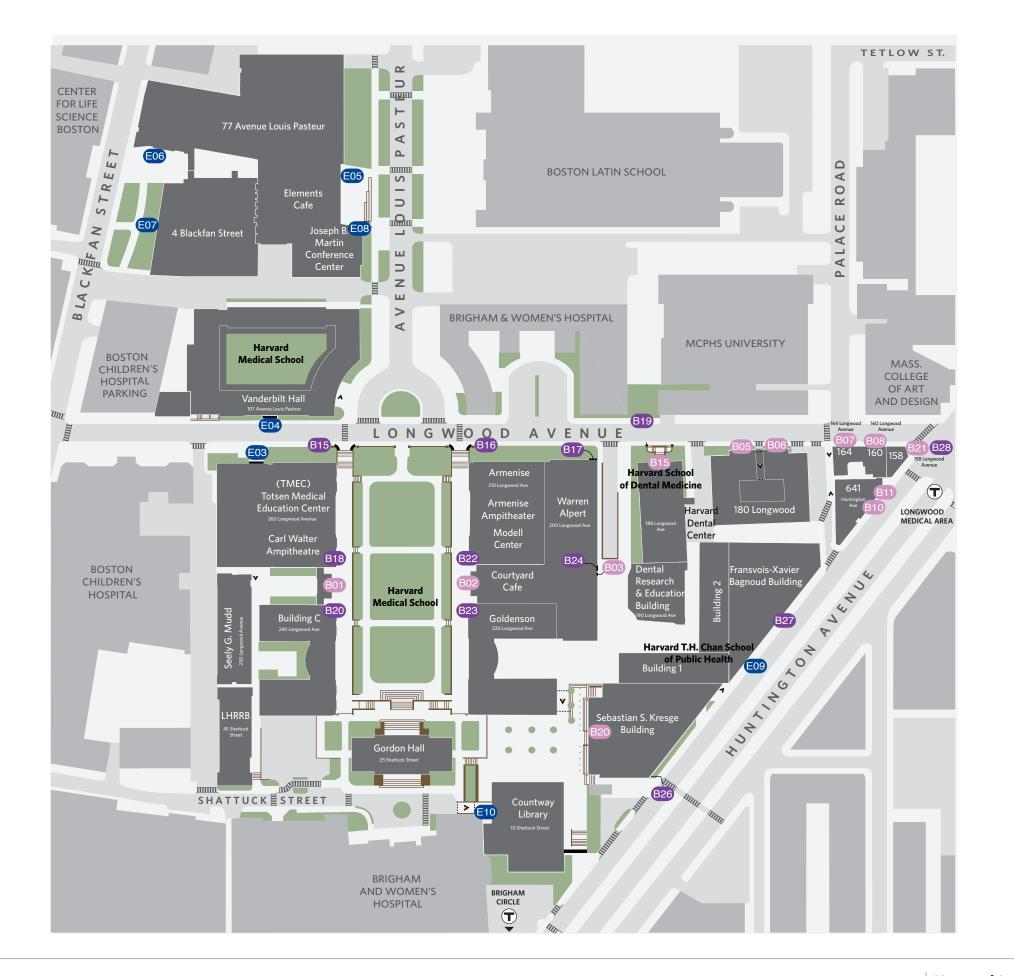


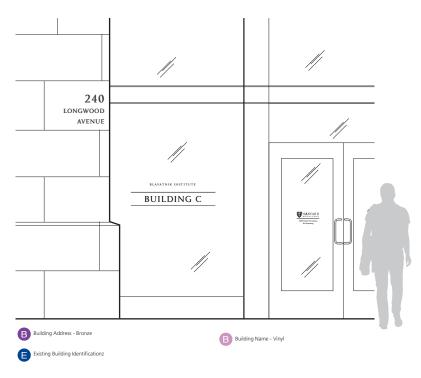


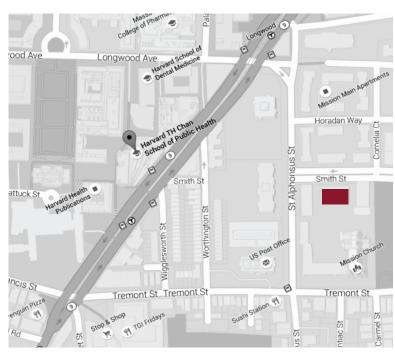







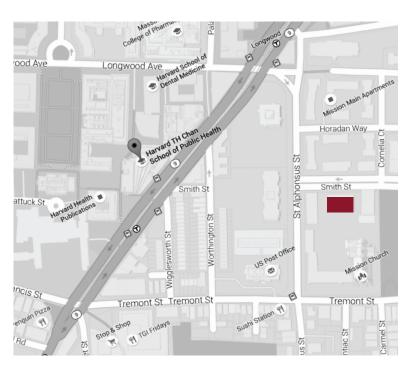

















Location NTS



Existing conditions



M05 Revised address numerals







Re-tint Existing Letters and Provide New Bronze Numerals

Provide New Bronze Address Numerals



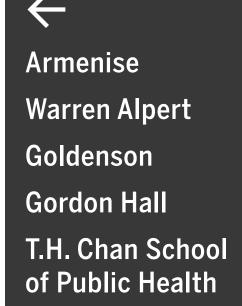
E01 Re-tint Existing Letters and Provide New Bronze Numerals

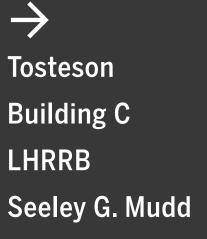


B15 Provide New Bronze Address Numerals












D01



Location NTS







Armenise Warren Alpert Goldenson **Gordon Hall** 






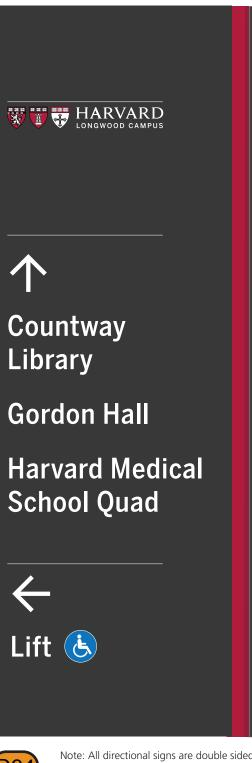








View to Gordon Hall - Countway Library to Left

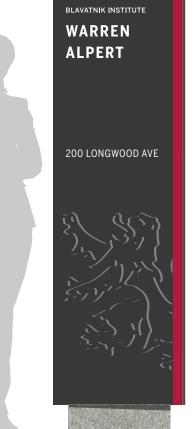


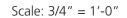



Note: All directional signs are double sided. Messages on second side will be provided.

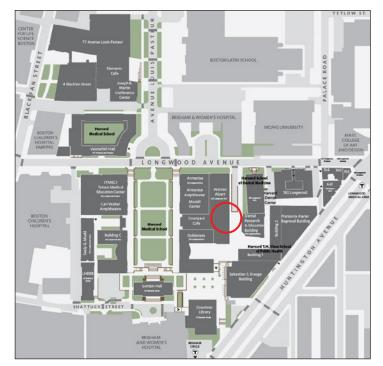













Location NTS









Provide New School ID Lettering




Provide New Address Numerals

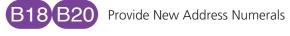


Provide Vinyl Building ID on Glass



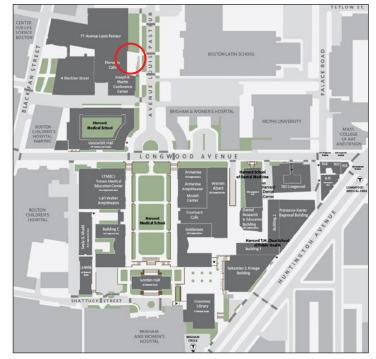
Location NTS







B01 Provide Vinyl Building ID on Glass




Location NTS


THE REST HARVAR D
MEDICAL SCHOOL

18'-10"





Existing Building ID on Canopy






Location NTS









G01

Scale: 1/4" = 1'-0"




















B11

Note: RBA to review and confirm pylon location in field.








Location NTS



Existing conditions



Scale: 3/16" = 1'-0"

B12




Location NTS



**Existing Conditions** 

## FXB BUILDING






Location NTS



Existing Conditions







Location NTS



**Existing Conditions** 







#### FEE FOR DESIGN REVIEW APPLICATION (DESIGN CHANGES):

HLC Comprehensive Sign Plan Review 25 Shattuck Street, Boston, MA 02115

