We want your feedback!



Please use the Post-it Notes to write down any concerns you have along the corridor. Place the note adjacent to the area of concern.





















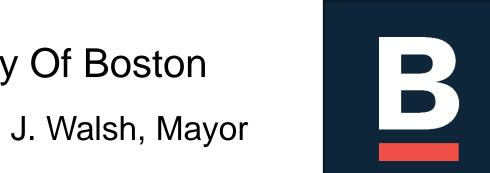




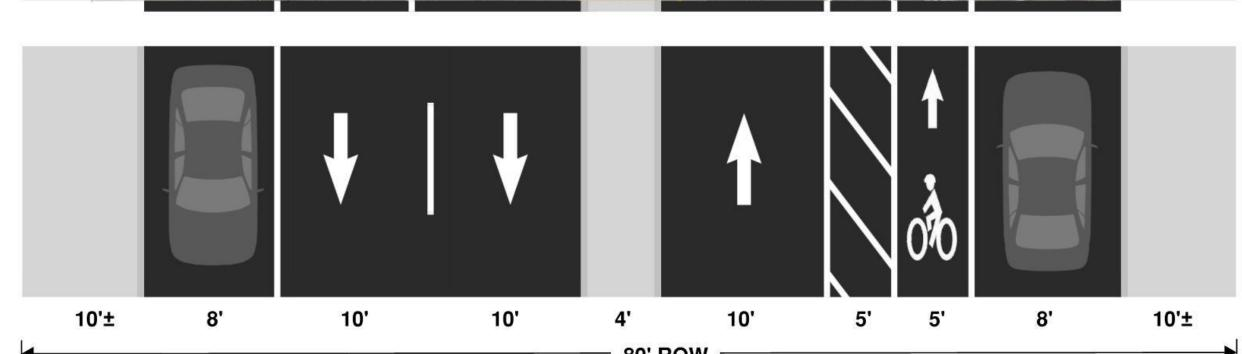






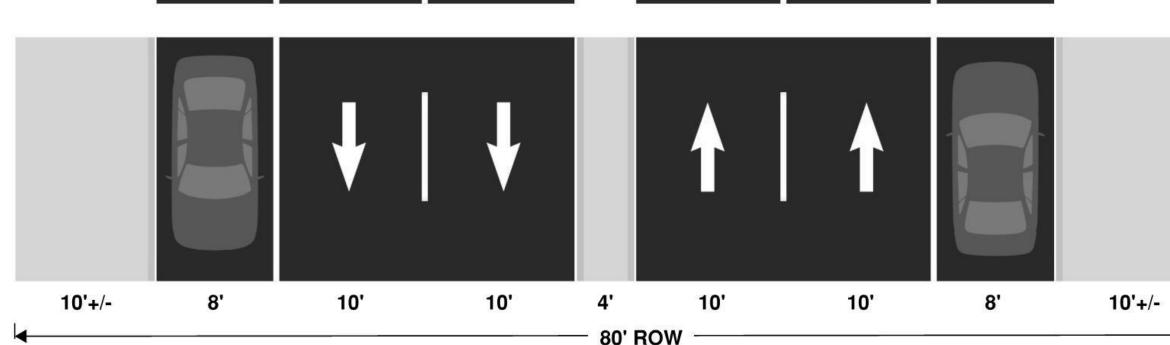


TRAFFIC CALMING



Existing Conditions – River to Fairway





Existing Conditions – Fairway to Harvard

Term Definitions

Curb Extensions – Shorter pedestrian crossing and increased pedestrian visibility.

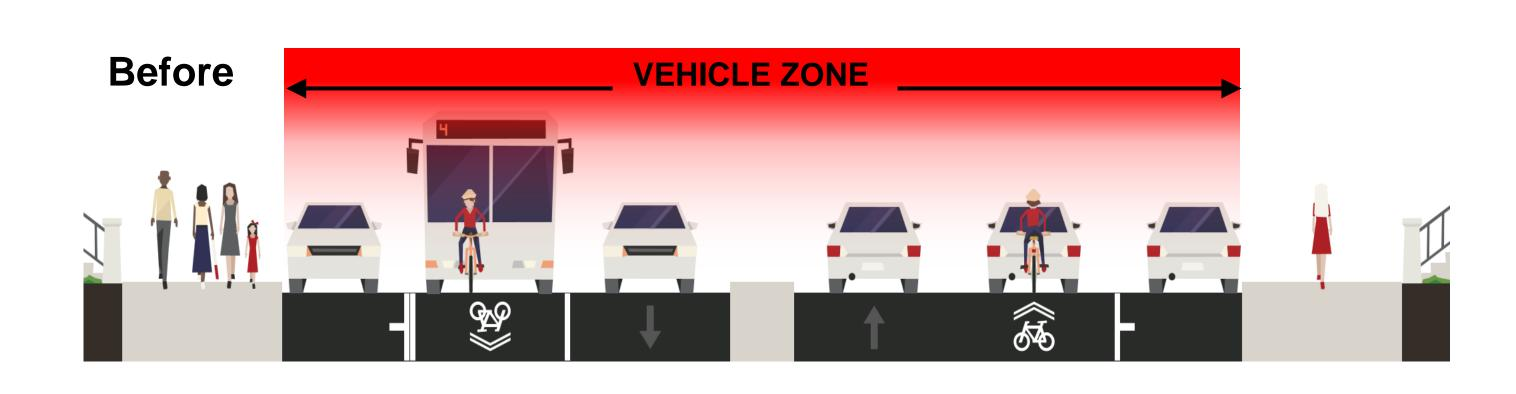
Raised Crosswalks – Visually emphasizes crosswalks, slows vehicles.

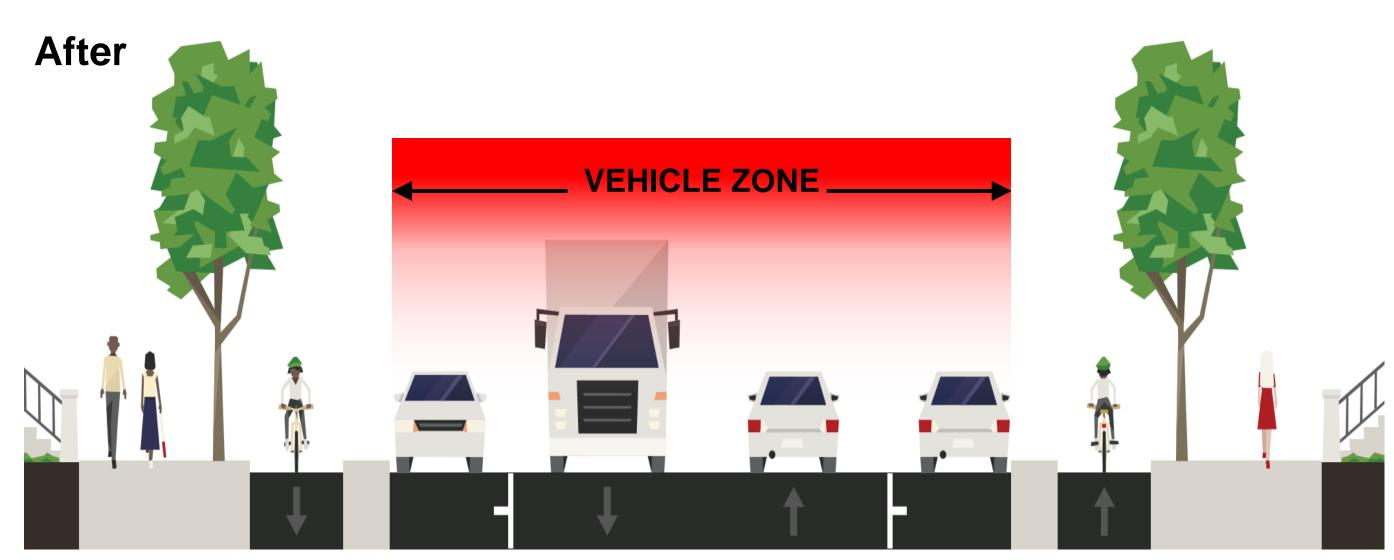
Land Delineation – Narrowed travel lanes to encourage slower speeds, clear space allocation for bikes and vehicles.

Signage – Alerts drivers to expect pedestrians, bicycles, school children.

What is a Road Diet?

A Road Diet consists of reducing the size of pavement area and utilizing it for multi-model accommodations and green space.



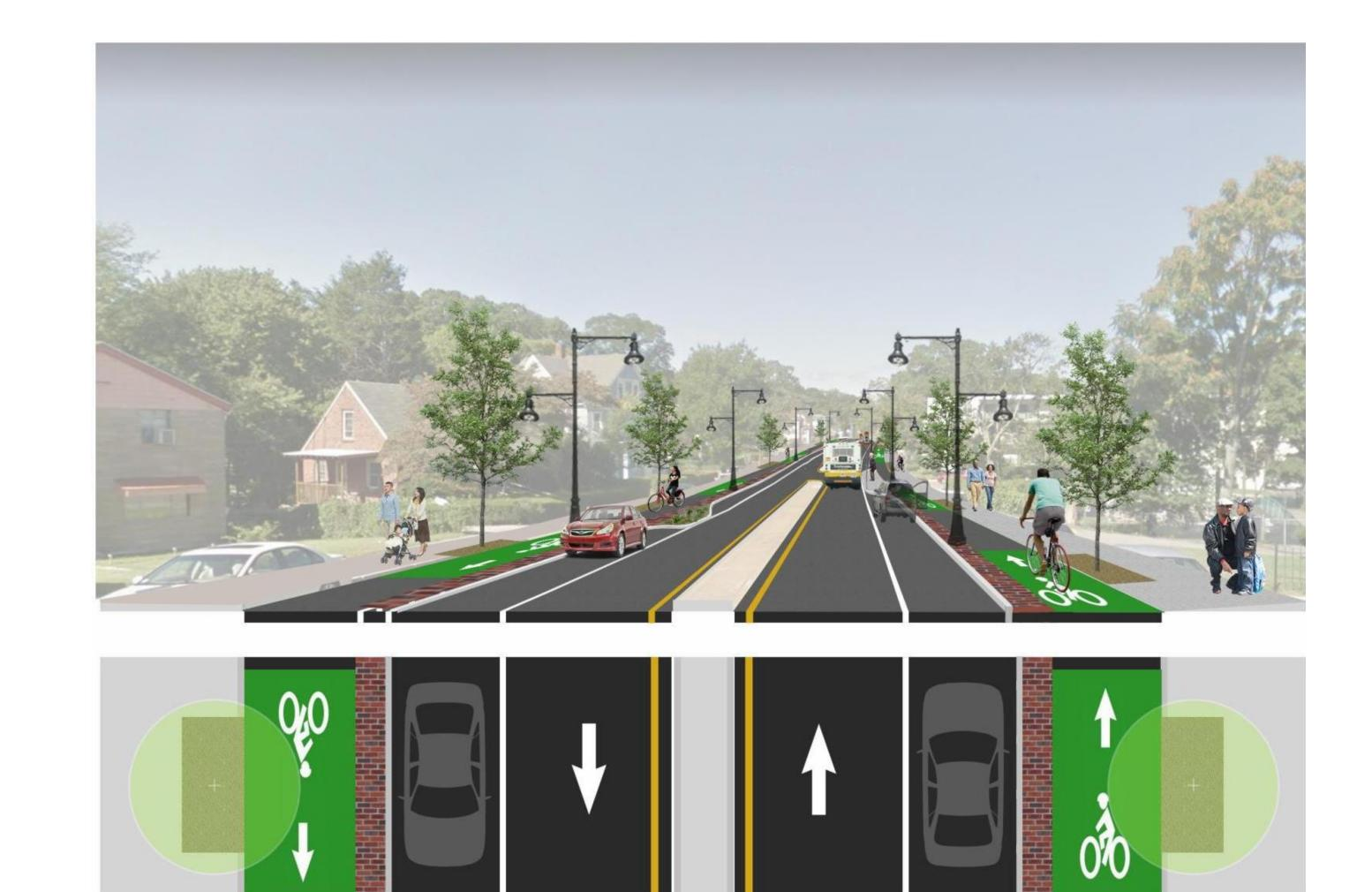




Hemenway St at Forsyth Way (Boston)

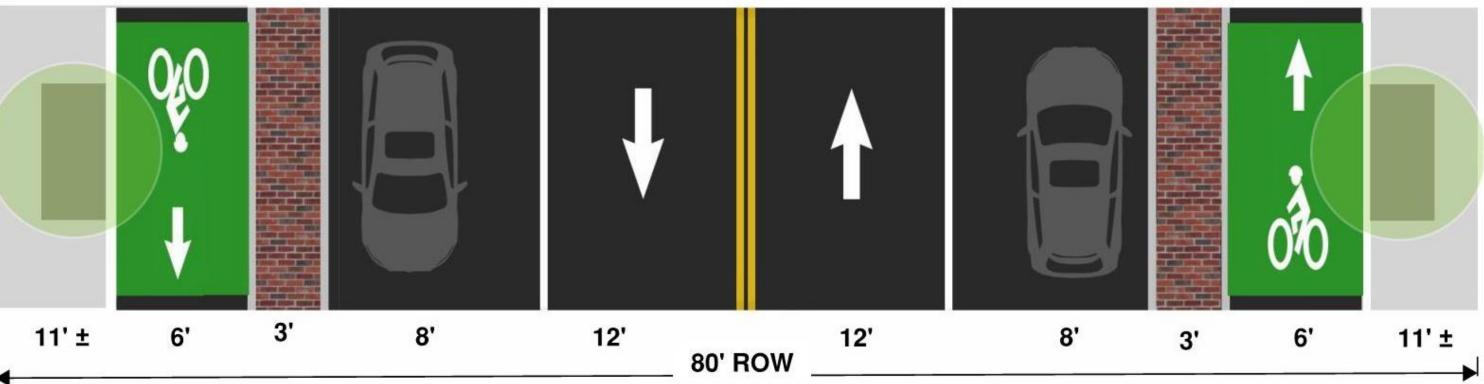


Curb Extension and Bike Lane (Massachusetts Ave.)



Road Diet Concept 1 (Maintain Median)





Road Diet Concept 2 (Remove Median)



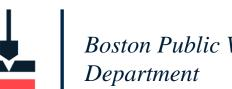


















PUBLIC MEETING

APRIL 11, 2019

Term Definitions

Tighter Curb Radii - Slower turns for vehicles around corner and better sight distance.

Accessibility - ADA compliance, wider sidewalks, safe sidewalk cross-slopes, smooth surface, wheelchair accessible curb ramps.

Marked Bike Crossings (Green) – Raises awareness of bicycles in conflict areas, guides bicyclists through intersections, makes bicycle movements more predictable.

Protected / Buffered Bike Lanes – Provides separation between bicyclists and vehicle traffic. Separation may be a striped buffer, parked cars, delineators, or raised to sidewalk level.

Signal Timing for Pedestrians – Provides safety, comfort, and convenience for all users at signalized intersections. Allows multiple modes of transportation to safety move through the intersection with limited conflicts, low delay, and more comfort.

Sharrows - In mixed flow lanes, sharrows visually alert drivers that bicyclists will ride in traffic.



Vassar Street (Cambridge, MA)




Pedestrian Crossing (Boston)



Curb Ramp (Boston)



Sharrow (Museum Road) calmstreetsboston.blogspot.com



Marked Bike Crossing (Massachusetts Ave.)



Pedestrian Push Button

















SAFETY AT CUMMINS AND GREENFIELD INTERSECTION

STATION NO. 3



