Improvements to MOTHER'S REST Meeting 3

Date December 9, 2021 Boston Parks and Recreation

B



MEETING RECORDING



The Boston Parks and Recreation Department will be recording the meeting and posting to our project webpage for those who are unable to attend the Zoom meeting live.

It is possible that participants may also be recording the meeting with their phones cameras or other devices. If you do not wish to be recorded during this meeting, please keep your microphone and camera off.

VIRTUAL MEETING ETIQUETTE

We want to ensure this conversation is a pleasant experience for all and that all community members/ stakeholders are comfortable sharing their comments, questions and feedback.

Please be respectful and mindful of each other's time when asking questions/ providing comments, so that all attendees are able to participate in the meeting.

Keep questions/ comments project-specific and not personal to yield solution-driven discussion.

Please wait until all attendees have had the opportunity to ask a question/ provide a comment before providing additional questions/ comments.

You can always set up a conversation with lauren.bryant@boston.gov or 617-961-3019 to further discuss the project or process.

ZOOM TIPS

Here is how you can participate during the question and answer part of the presentation.

DURING THE PRESENTATION:

DURING THE Q&A:



Raise Hand



JOINING VIA PHONE?

Use *9 to raise hand to ask for audio / video permission to ask questions or provide comments.



VIA WEB:

Chat to ask questions / comments or provide responses to poll questions

To use these non-verbal options click on participants (bottom of screen); these options will pop up in side bar.



Raise hand to ask for audio / video permission to ask questions or provide comments.





PROJECT TEAM

LAUREN BRYANT

PROJECT MANAGER lauren.bryant@boston.gov or 617-961-3019

CHRISTINE BRANDAO

OUTREACH COORDINATOR, EXTERNAL AFFAIRS christine.brandao@boston.gov or 617-961-3006

DEBORAH MYERS LANDSCAPE ARCHITECTURE

Principal, Deb Myers Principal, Jeff Thoma Landscape Architect, Chris McCormick Landscape Archtiect, Yuhan Ji

DENISE DOS SANTOS

OFFICE OF NEIGHBORHOOD SERVICES Denise.dossantos@boston.gov

PROJECT OVERVIEW

PROJECT SCHEDULE & FUNDING



WHAT WE HEARD?

i II

Previous Design Options – Option 1 – Revive

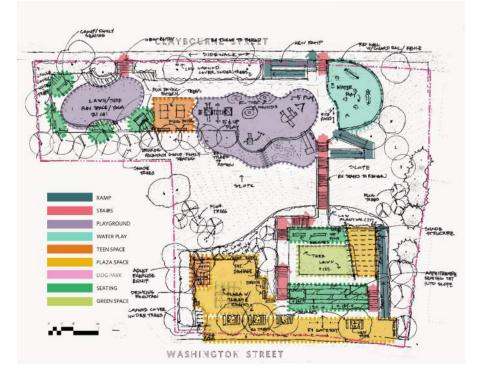
Option 1 - Positives

- Telescopes.
- Playground for different age groups
- Chess / checker game tables
- Color on stairs
- Hill play

Option 1 – Questions & Comments

- Is a vending kiosk an opportunity (a vending meeting is being arranged).
- Can flowering plants be added?
 Flowers are things we can't maintain
- Are there flowering trees? Yes!
- Is the current dead space in the park being used?
- Games tables to be considered
- Breaking stairs for resting spot and have landing with seating options halfway up the stairs

Rock climbing equipment



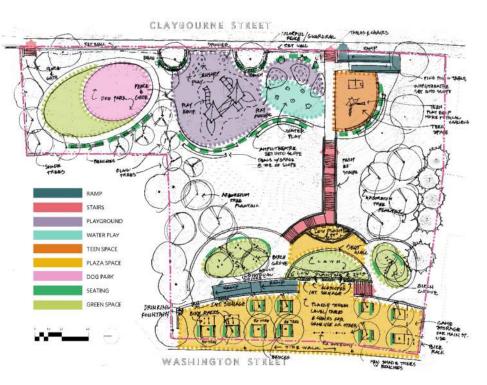
Option 2 – Positives

- Dog Park is important and there are dog owners in the neighborhood – Design team to look at comparisons of other dog parks
- Upper terrace design is open to maximized views

Option 2 – Questions + Comments

- Bring in loop path for tricycles
- Yoga lawn appears too small (15 people yoga class)
- Small dog park that takes space from other activities isn't worth it.
- Little slope activity
- No passive adult exercise equipment
- Existing upper plaza has been used for yoga

- Upper terrace could have children's play area for those parents not able to go to the bottom of the hill
- Have larger play area for children



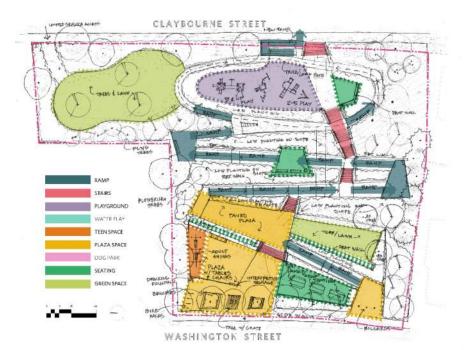
Option 3 – Positive

Accessibility important to community

Option 3 – Questions & Comments

- We like the swings at Lawn on D.
- It is important that the park have a Large playground and water play is important
- Incorporating existing community elements will make the park welcoming to the community. (ex: Snap Chef)
- Feels like an adult park and not a place for kids.
- There are young families and new babies in the community, play space is essential for this community park

- Is there another accessible route from Claybourne Street to Washington Street? (nothing direct)
- This plan breaks up the current uses of the park
- Ramp seems cumbersome: will it be used?



DESIGN OPTIONS

Help us build great parks. Let us know what matters to you.



00

MOTHER'S REST AT FOUR CORNERS -52,000 FT² (1.2 ACRES)

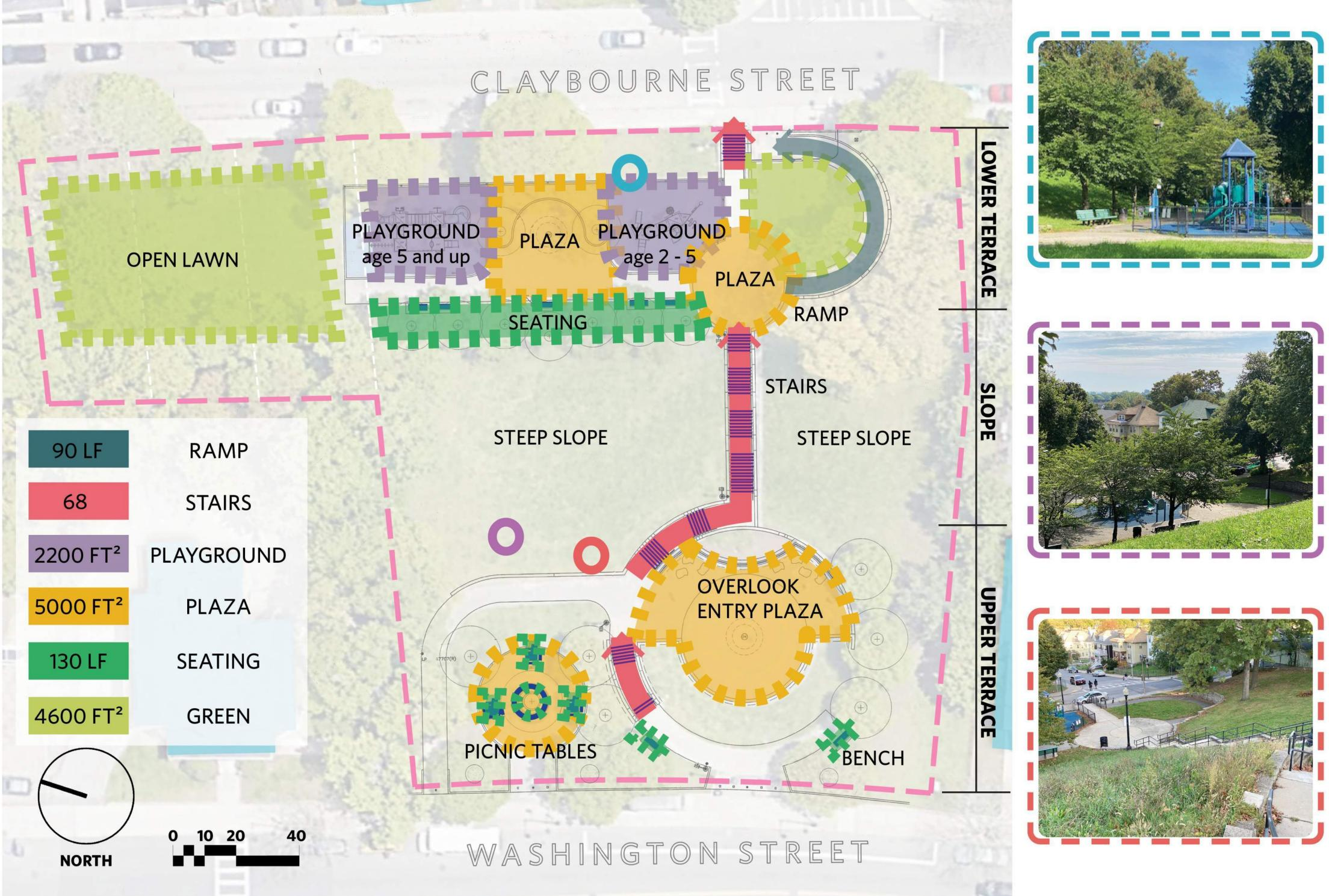
Mother's Rest Park at Four Corners

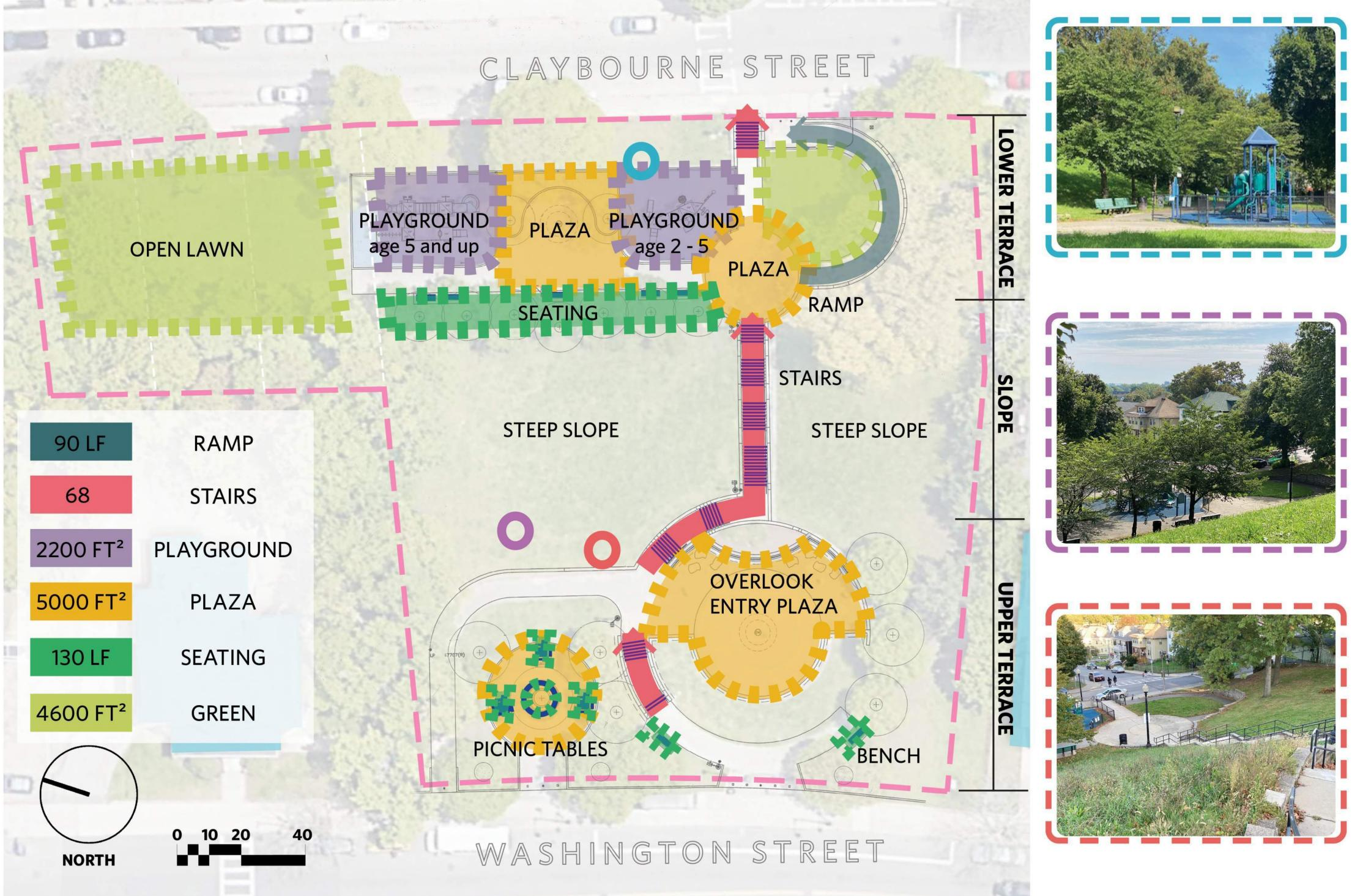
PARK COMPARISON



GARVEY PARK - 200,000 FT² (5 ACRES)



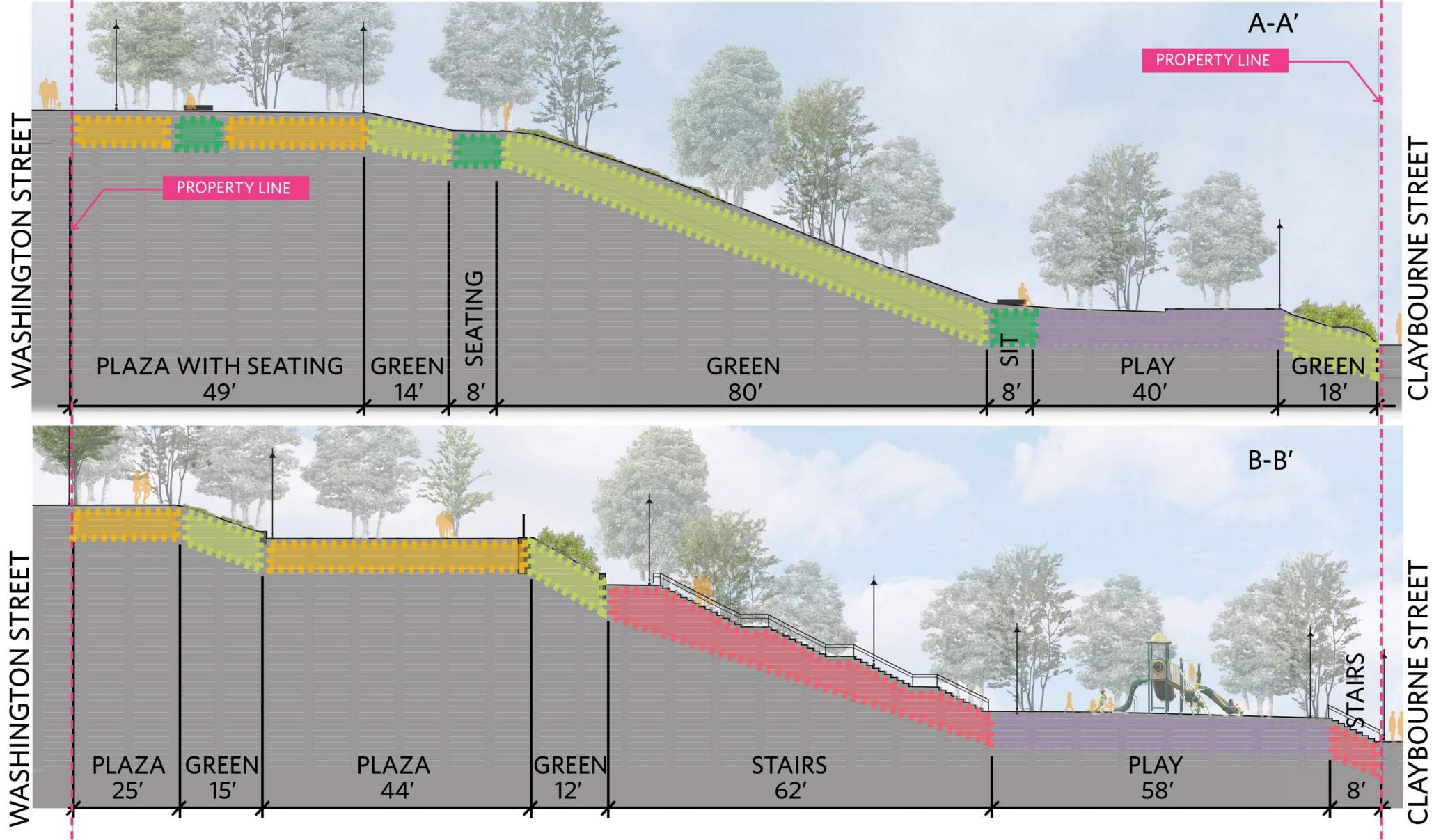




EXISTING CONDITIONS

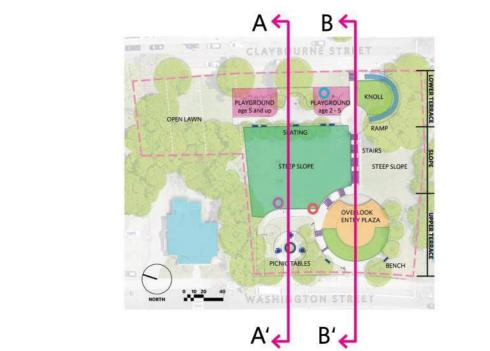
DMLA

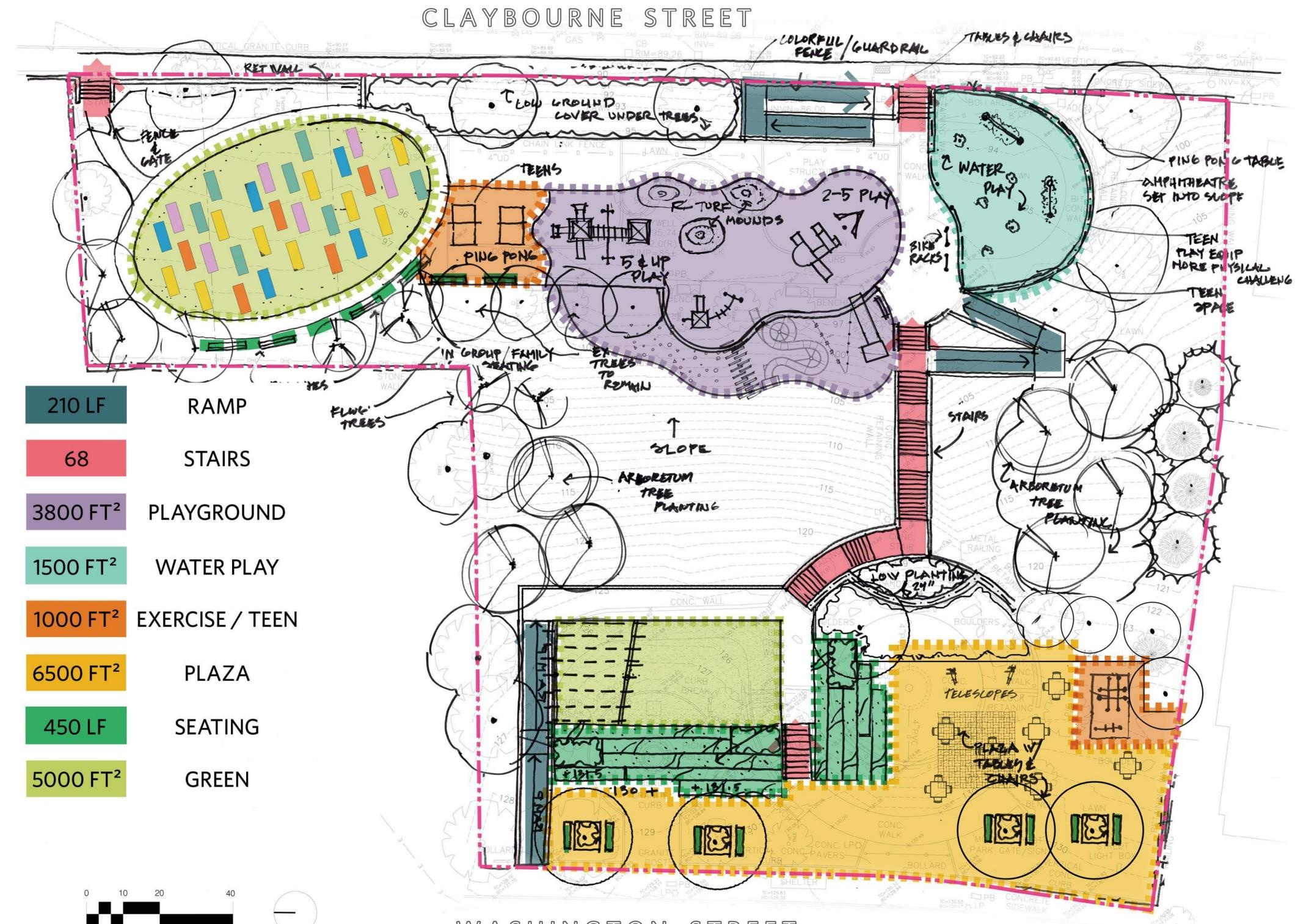




EXISTING CONDITIONS



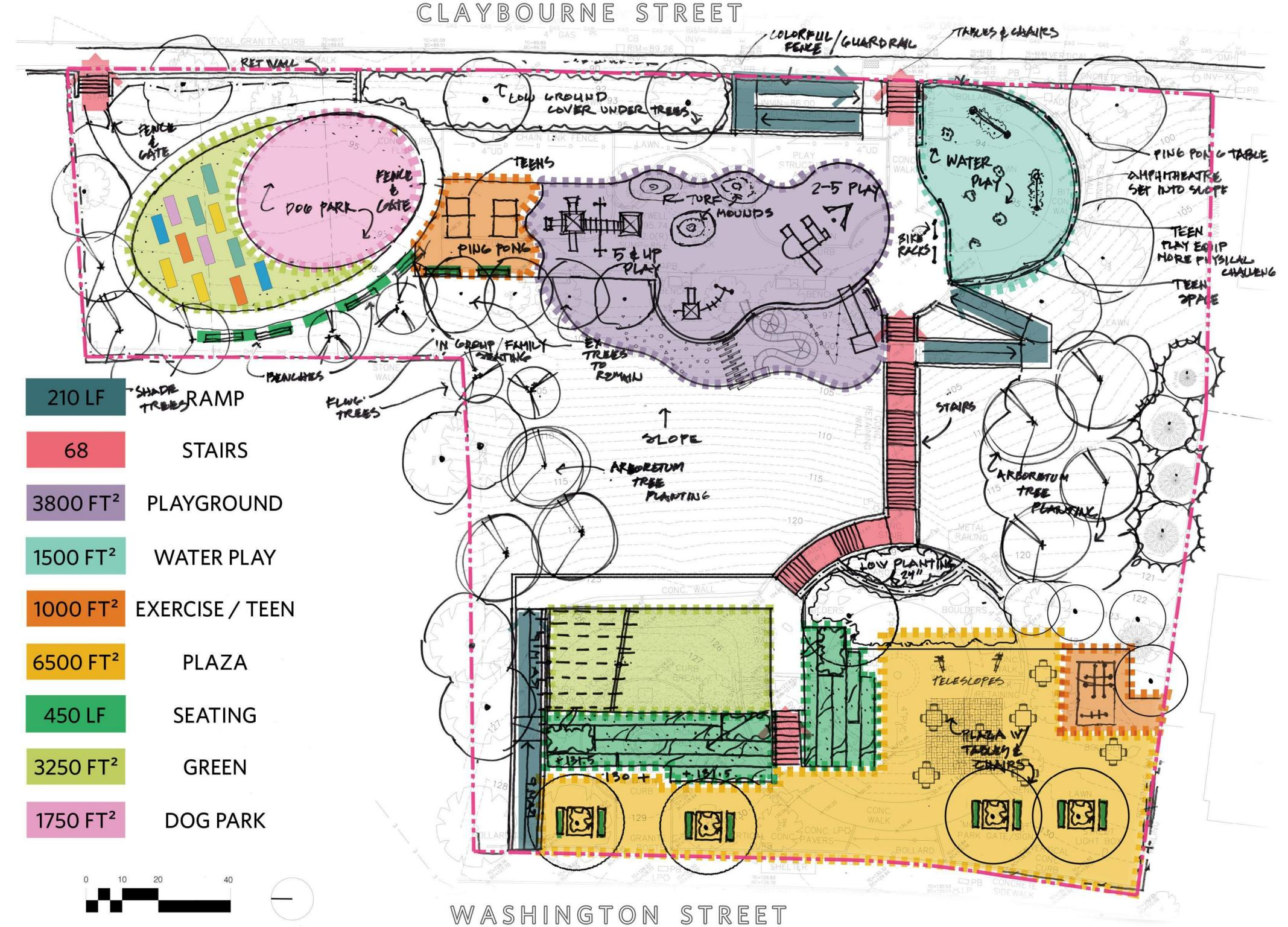




OPTION 1A - REVIVE

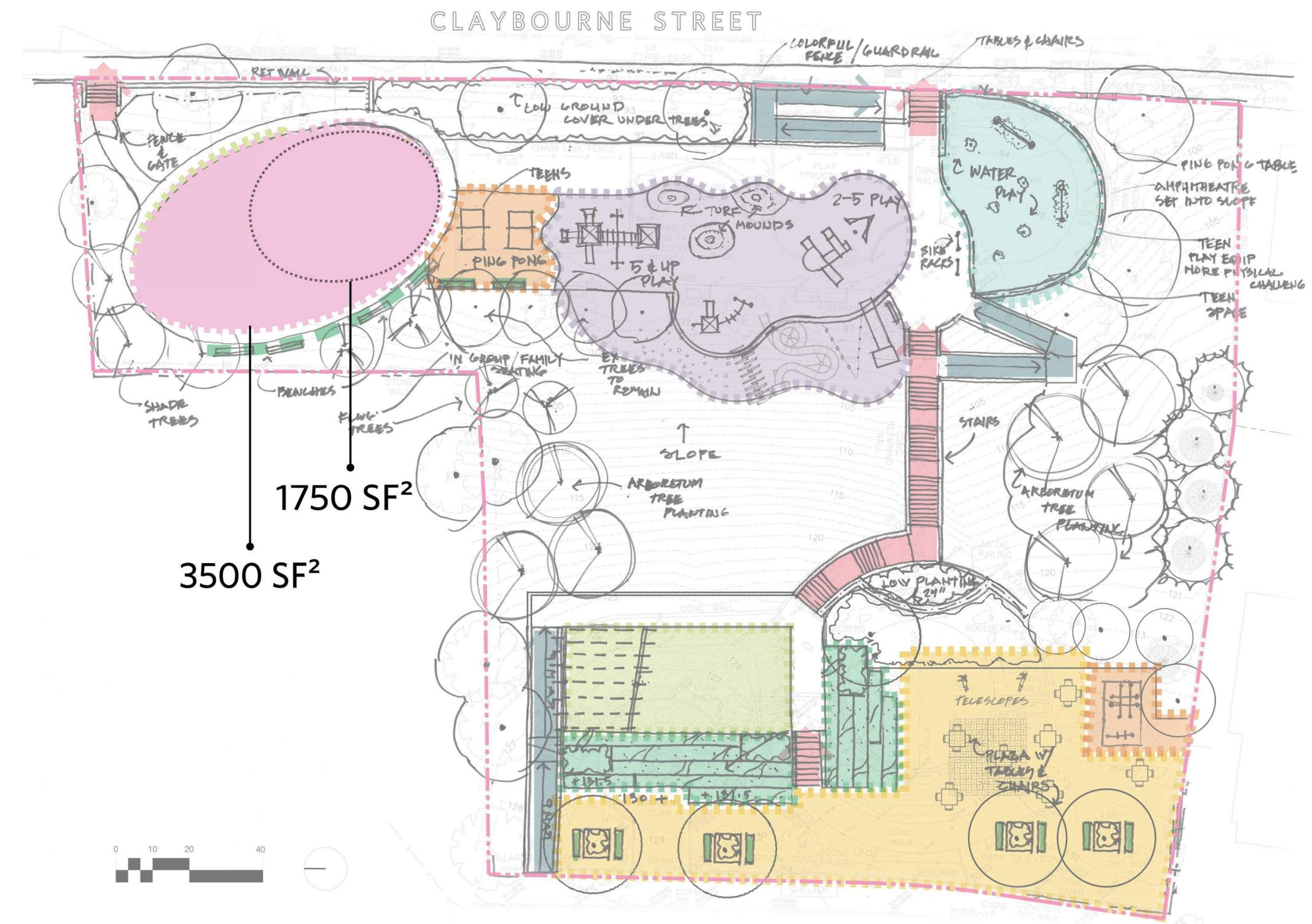
DMLA

WASHINGTON STREET



Mother's Rest Park at Four Corners OPTION 1B - REVIVE

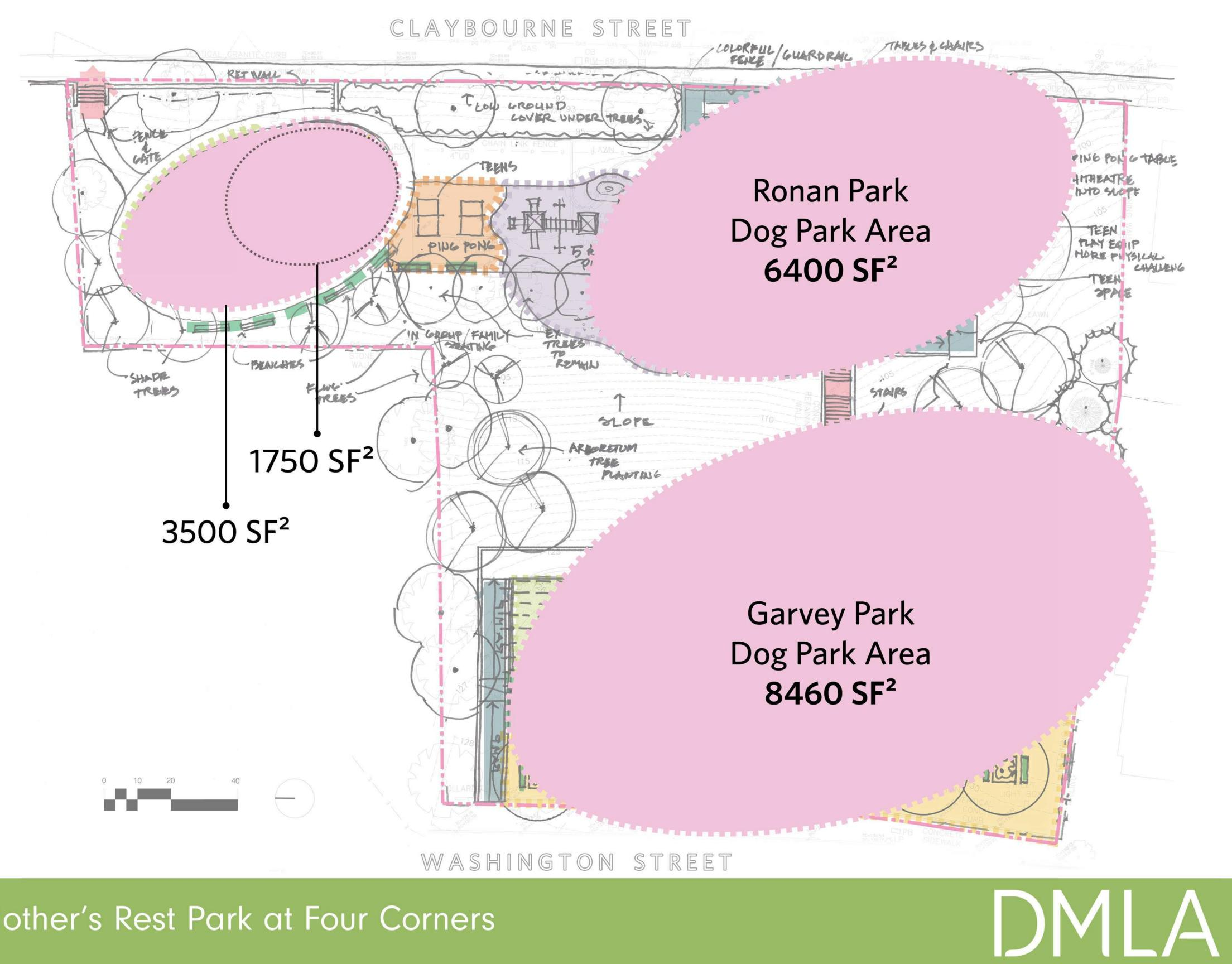
JNLA

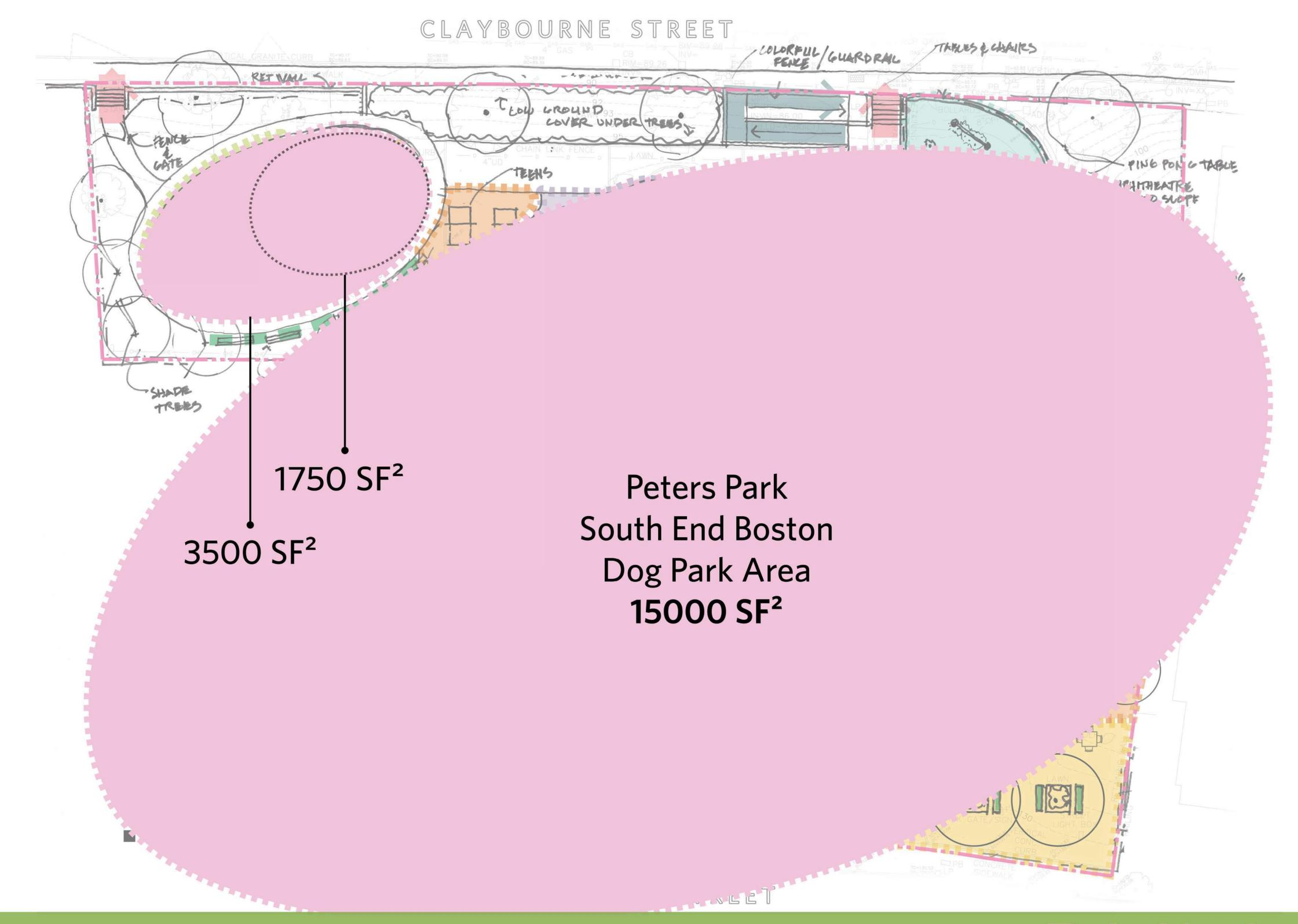


WASHINGTON STREET

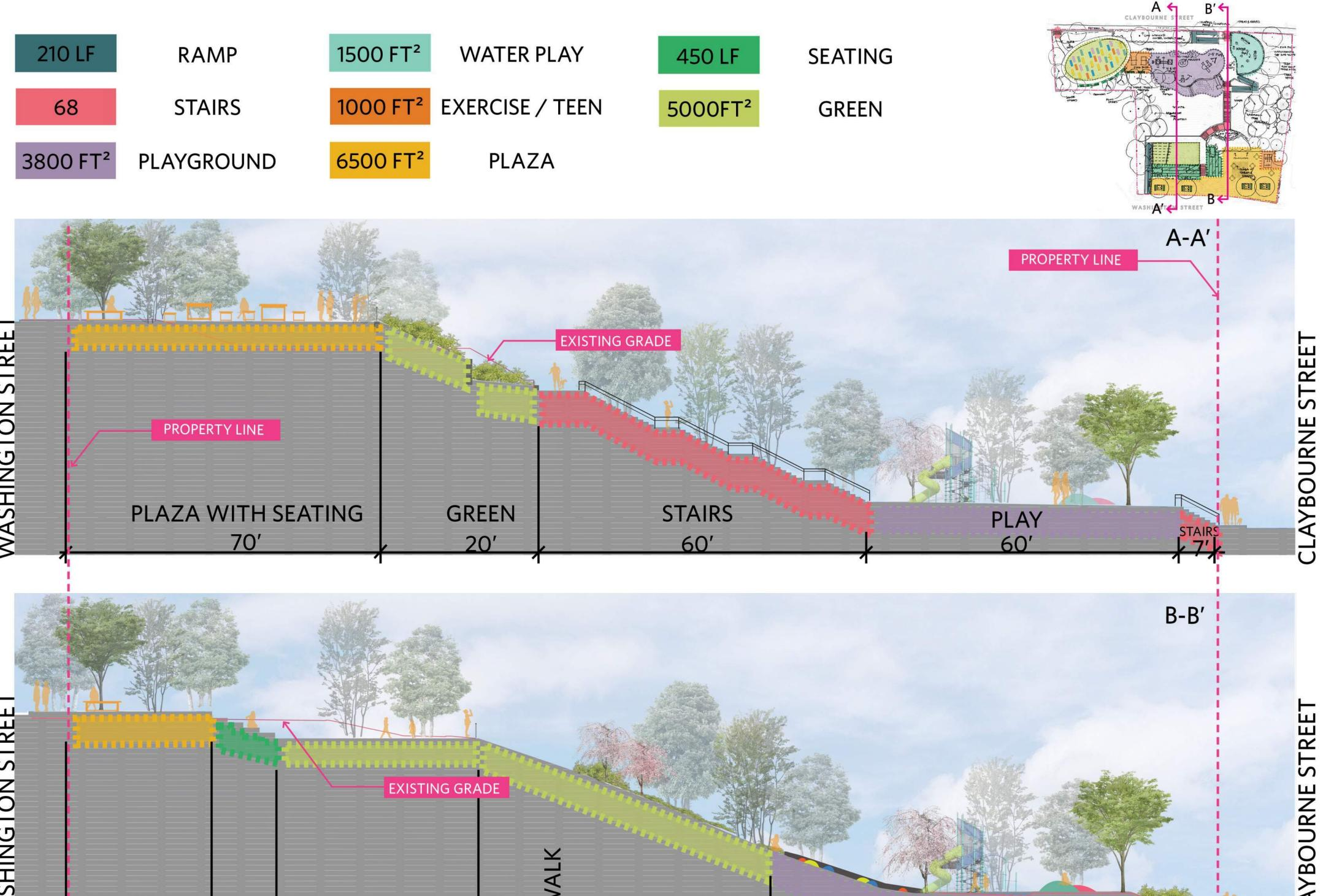
Mother's Rest Park at Four Corners

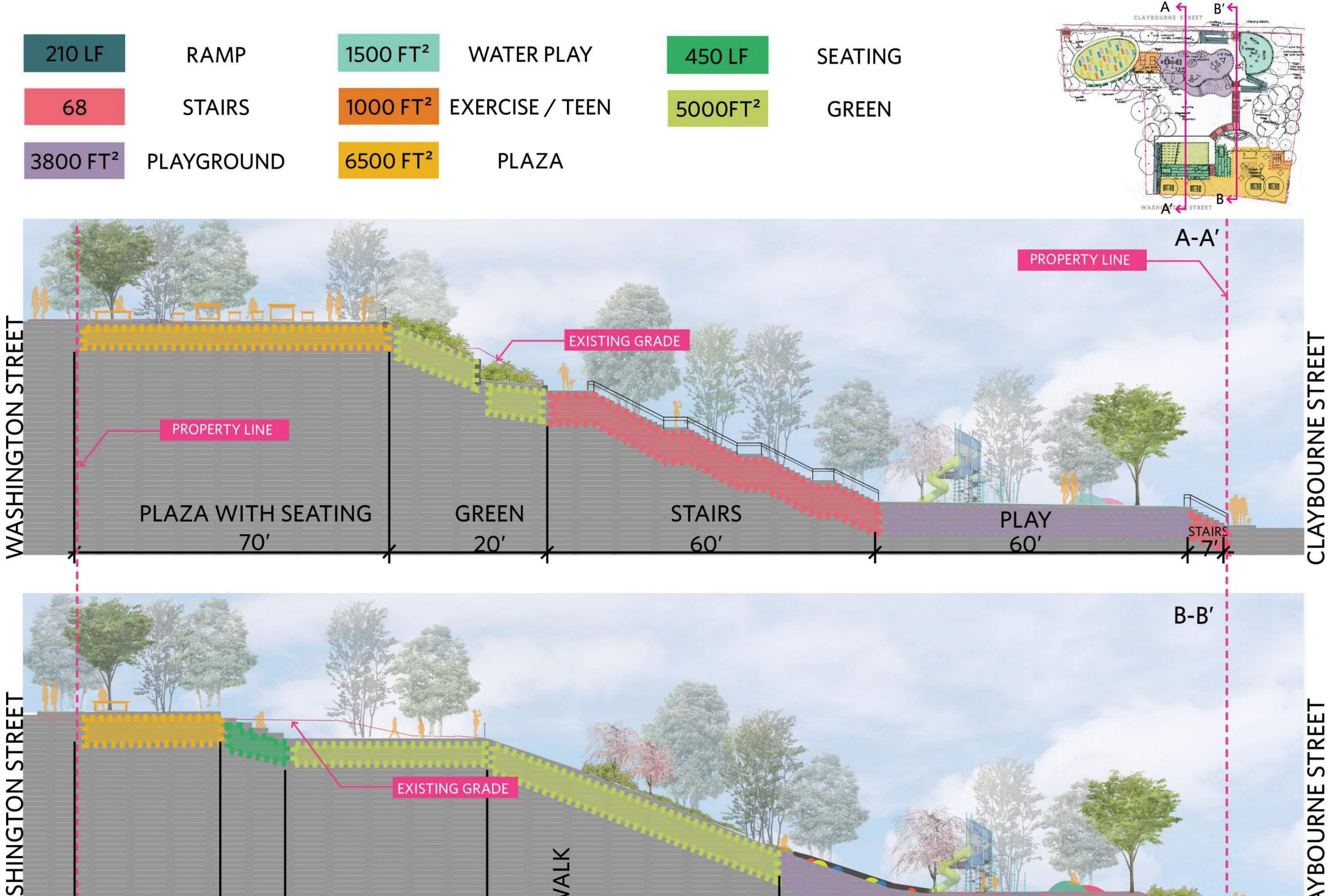
DMLA

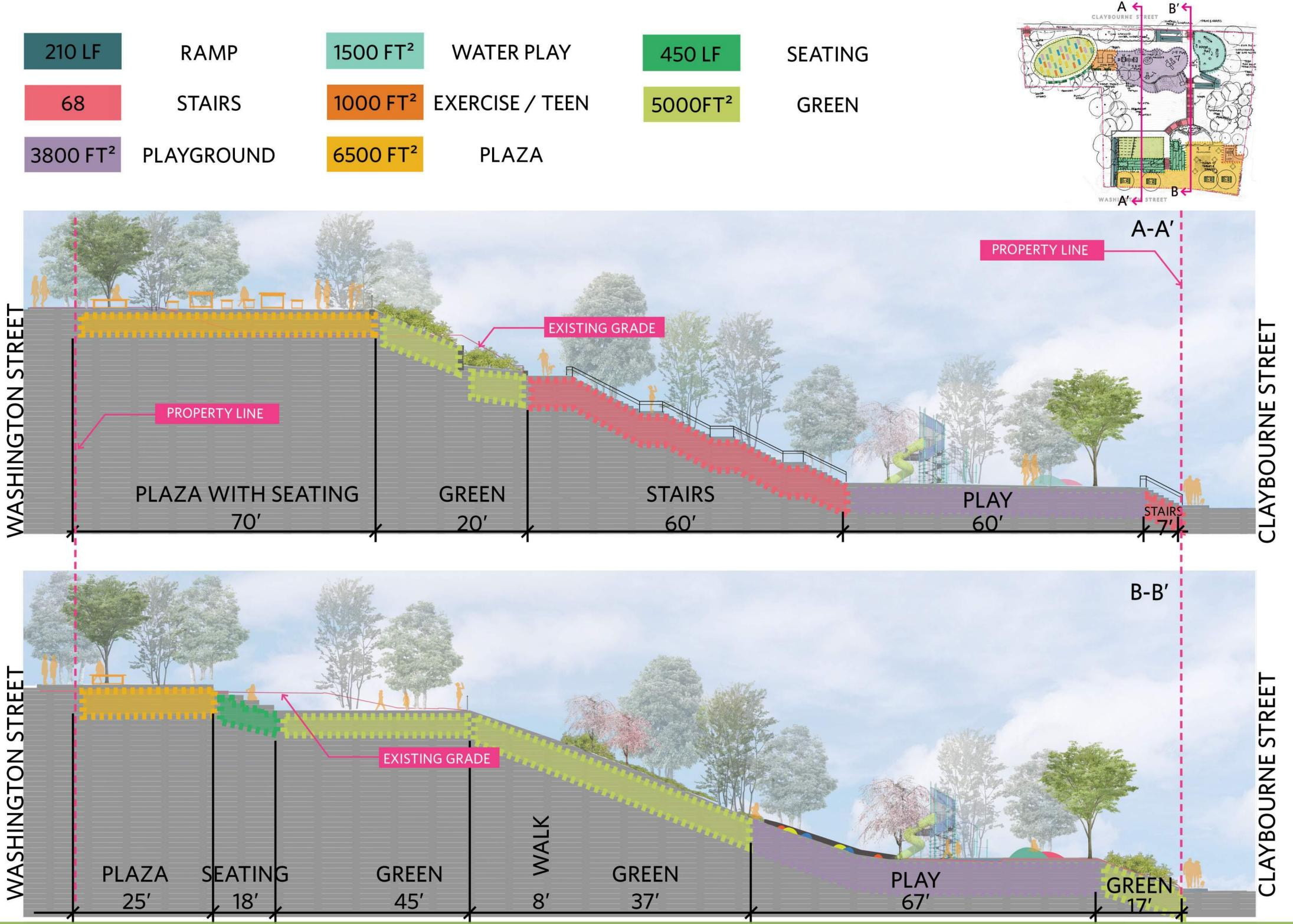




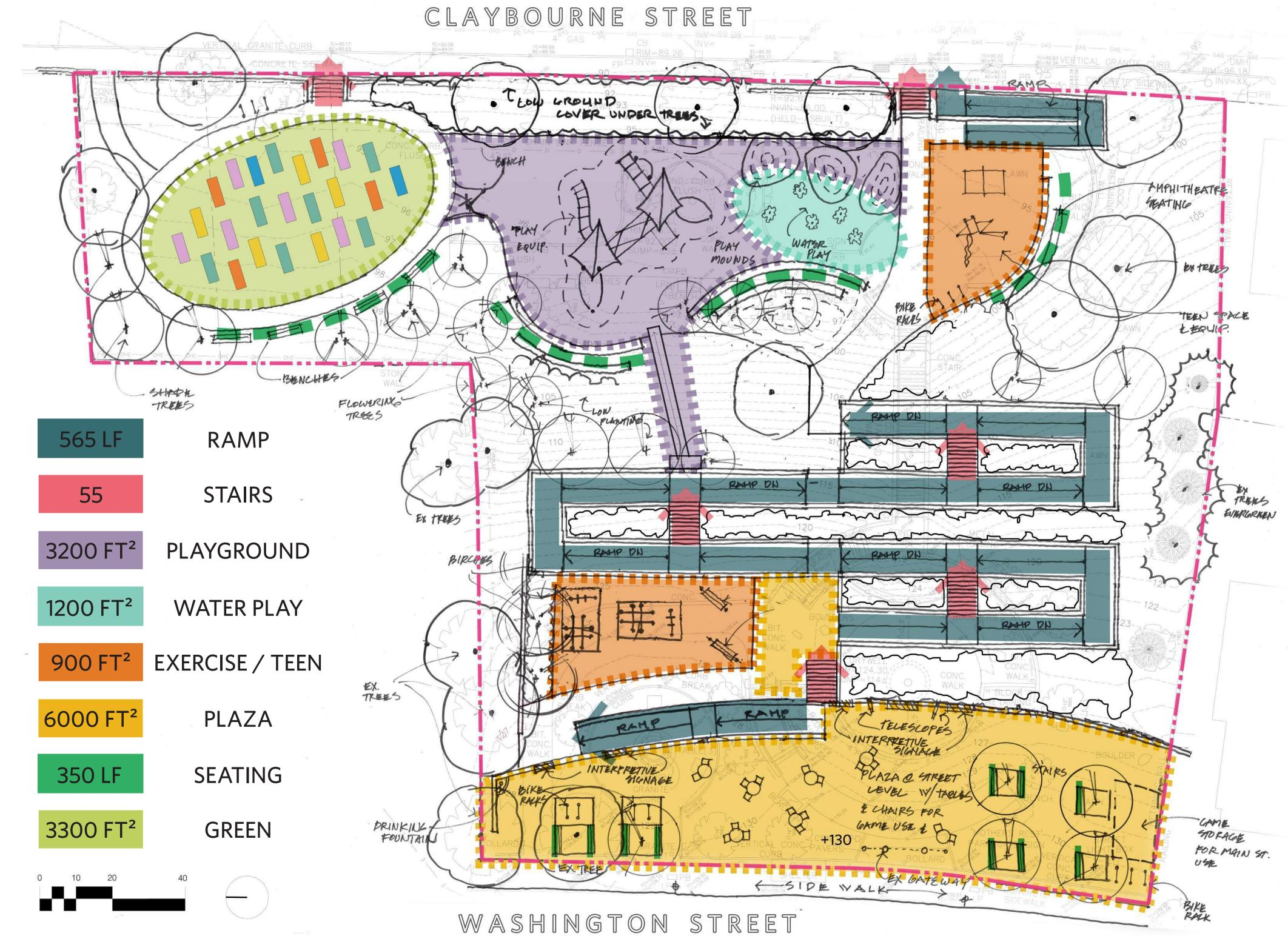
DMLA





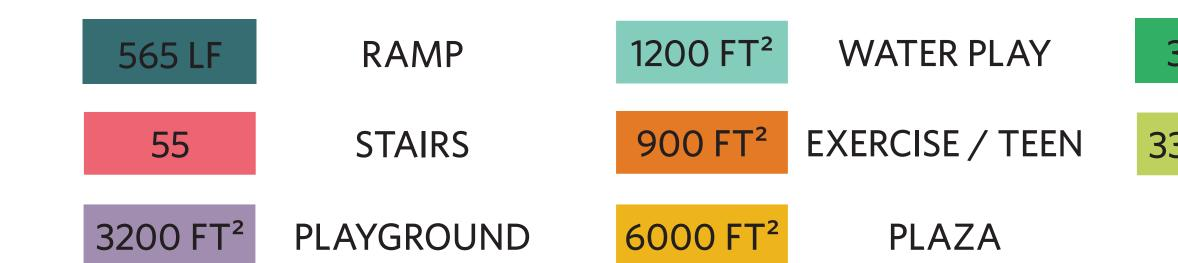


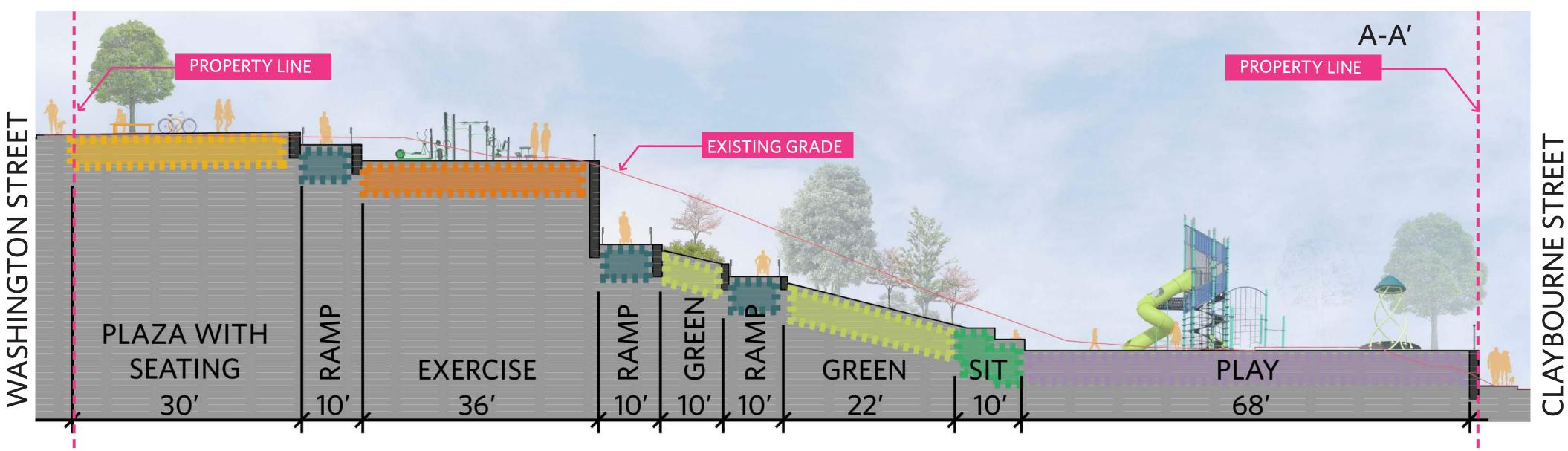
OPTION 1A - REVIVE

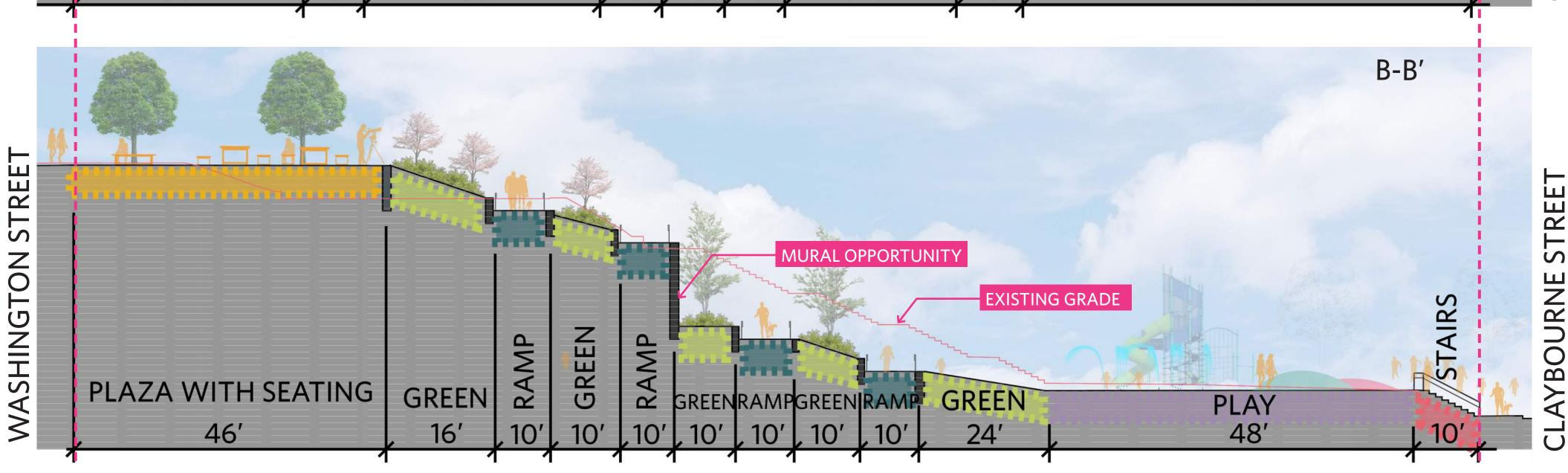


Mother's Rest Park at Four Corners OPTION 2A - CONNECT



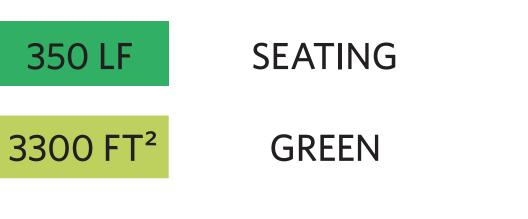


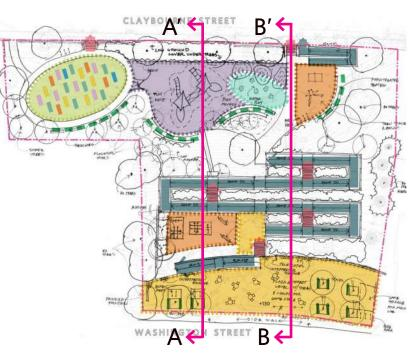




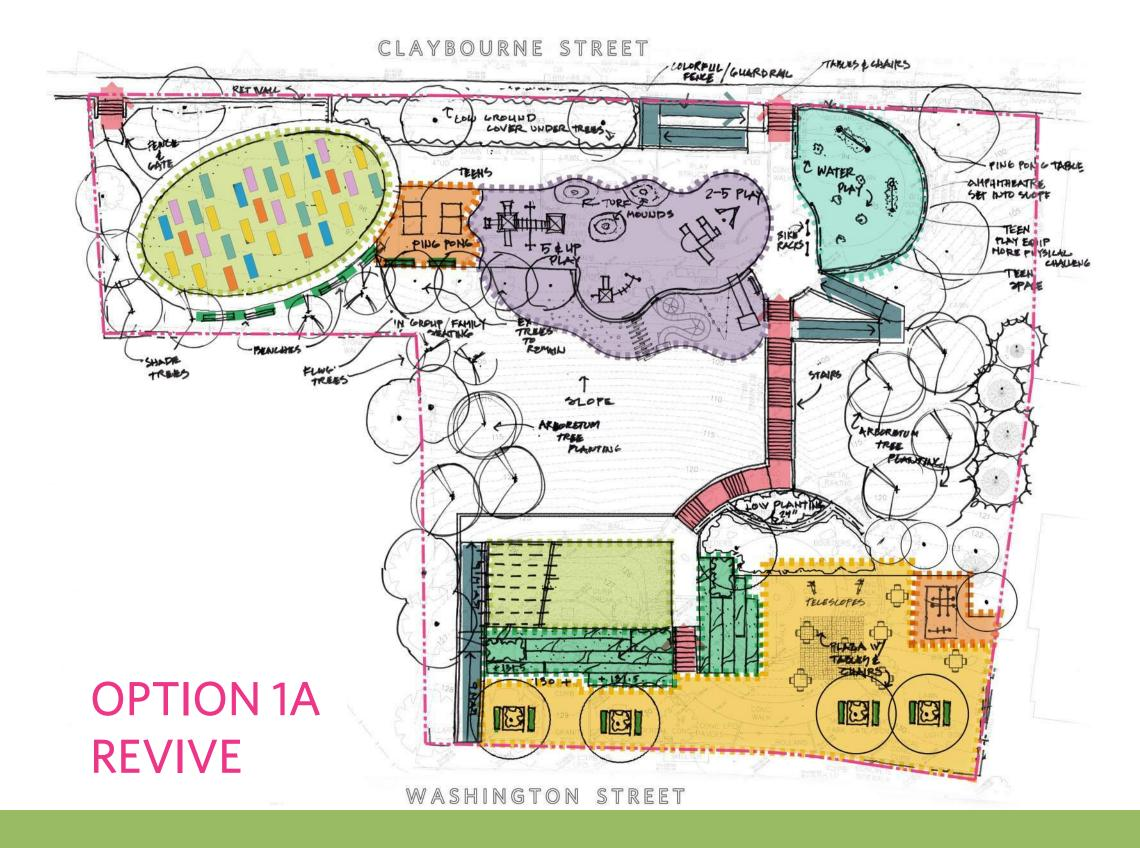
OPTION 2A - CONNECT





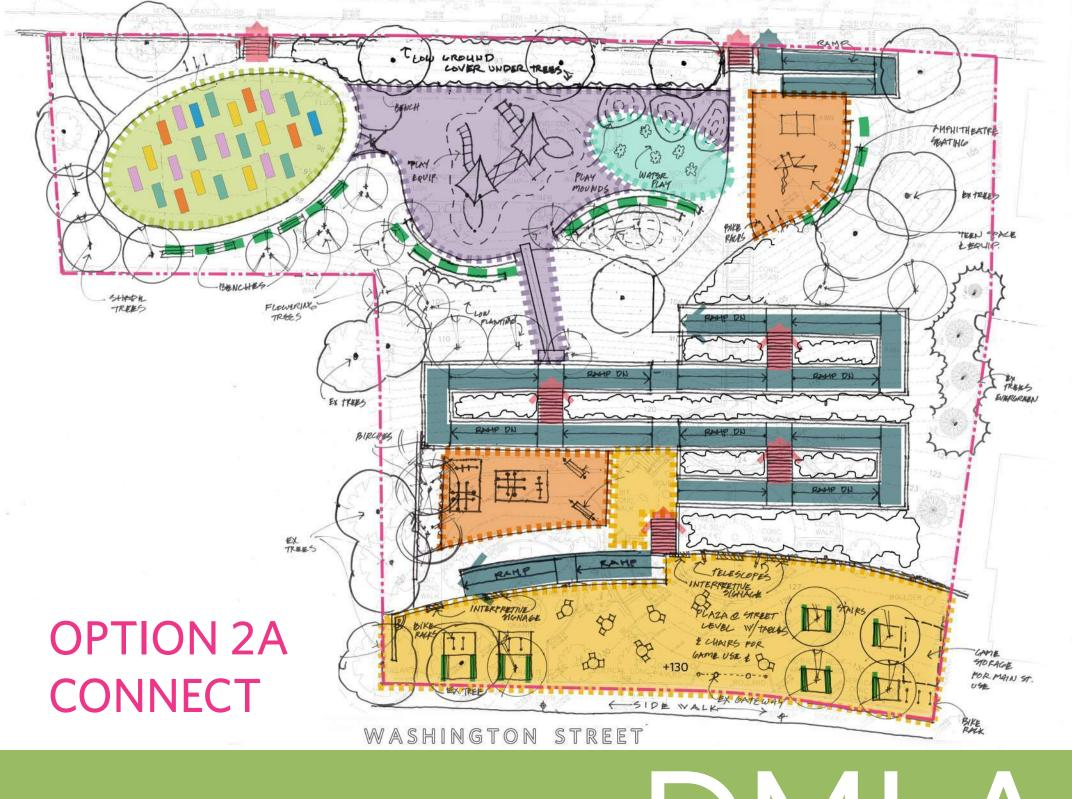


	EXISTING	OPTION 1A	OPTION 2A
RAMP (LF)	90	210	565
STAIRS	68	68	55
PLAYGROUND (FT ²)	2200	3800	3200
WATER PLAY (FT ²)	0	1500	1200
EXERCISE/TEEN (FT ²)	0	1000	900
PLAZA (FT ²)	5000	6500	6000
DOG PARK (FT ²)	0	1750	0
SEATING (LF)	130	450	350
GREEN (FT ²)	4600	5000	3300

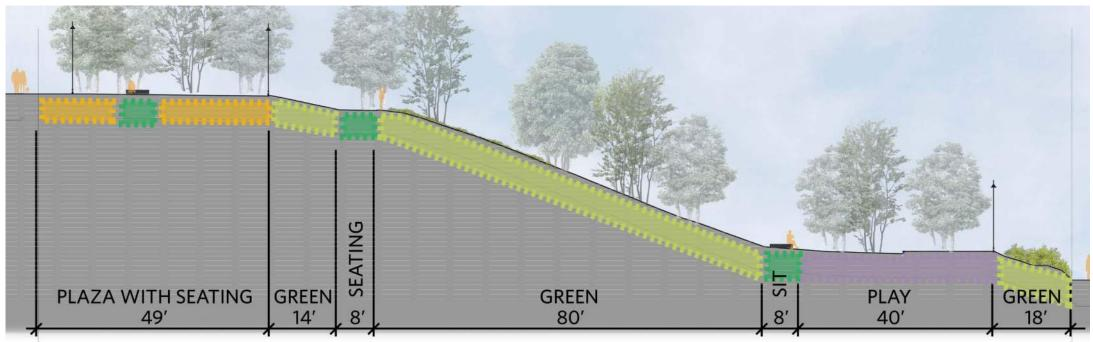




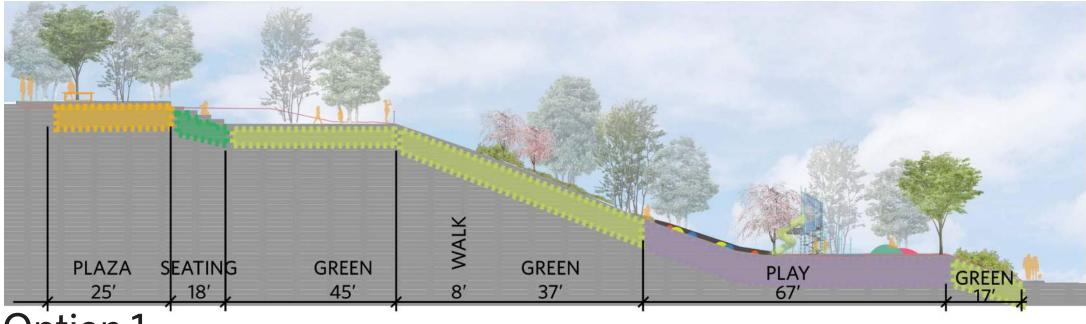
CLAYBOURNE STREET



SECTION A-A'



Existing Plan



Option 1



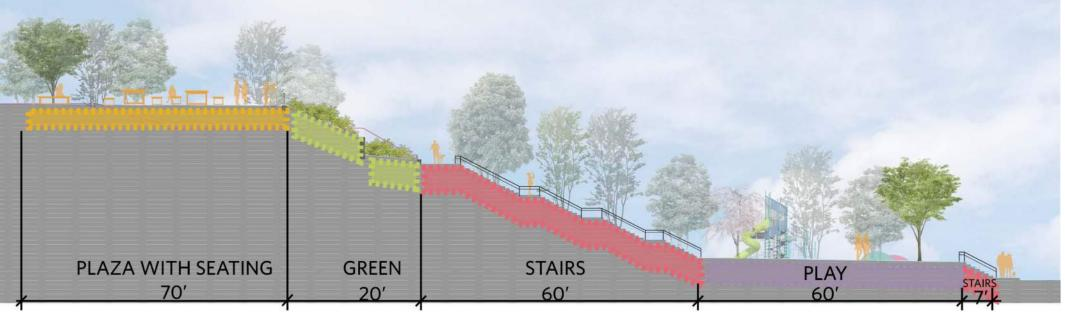
Mother's Rest Park at Four Corners



Option 2

						Ş
PLAZA WITH SEATING	GREEN 16', 10'	and the second s	GREENRAMPGREENRAMP , 10' , 10' , 10' , 10'	GREEN 24'	PLAY 48'	T STAIF

Option 1



Existing Plan



SECTION B-B'









LISTENING & DISCUSSION

Help us build great parks. Let us know what matters to you.



Next Meeting Winter 2021/2022

For questions, maintenance requests or concerns regarding any of our parks contact 311

B





