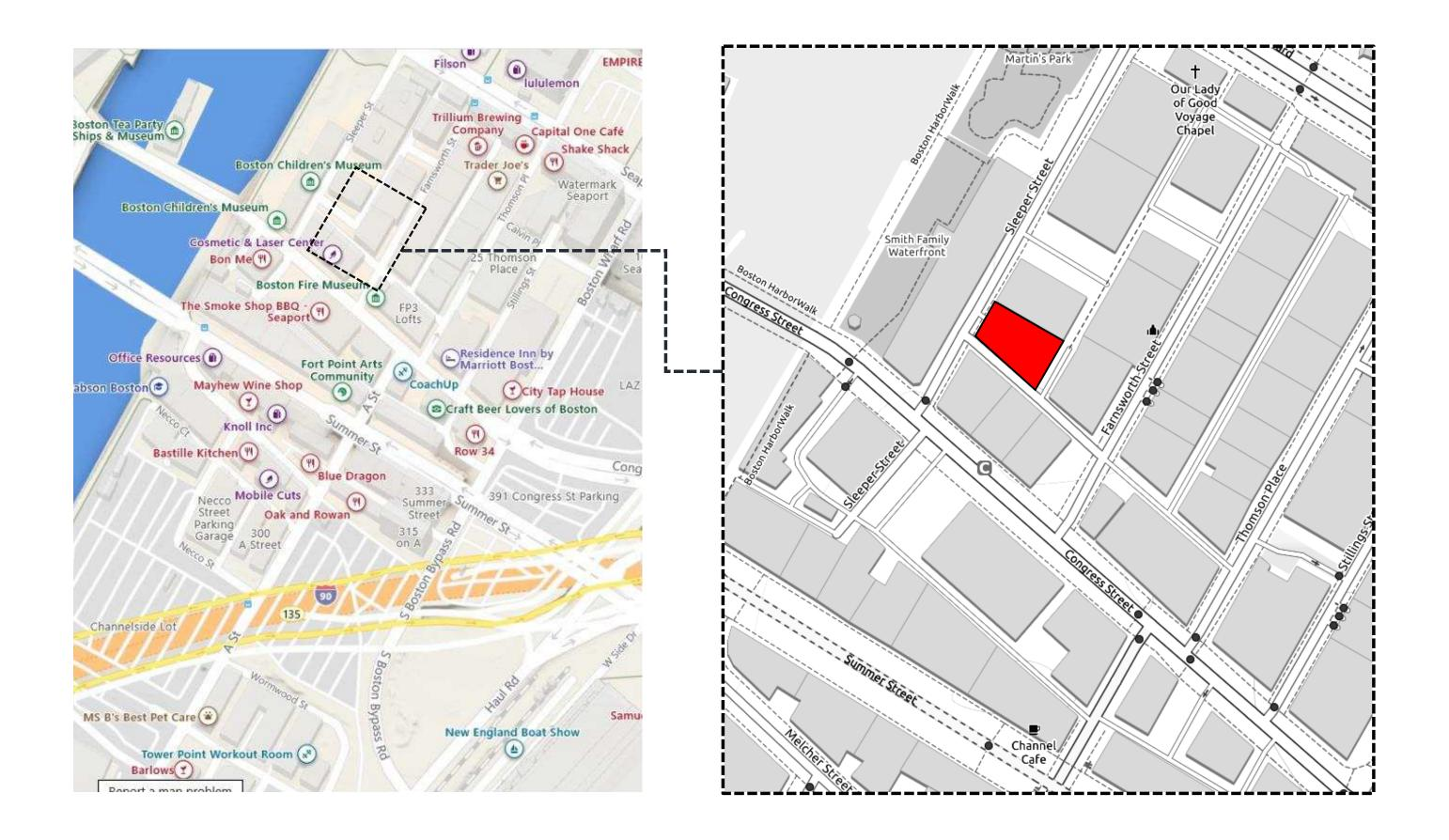


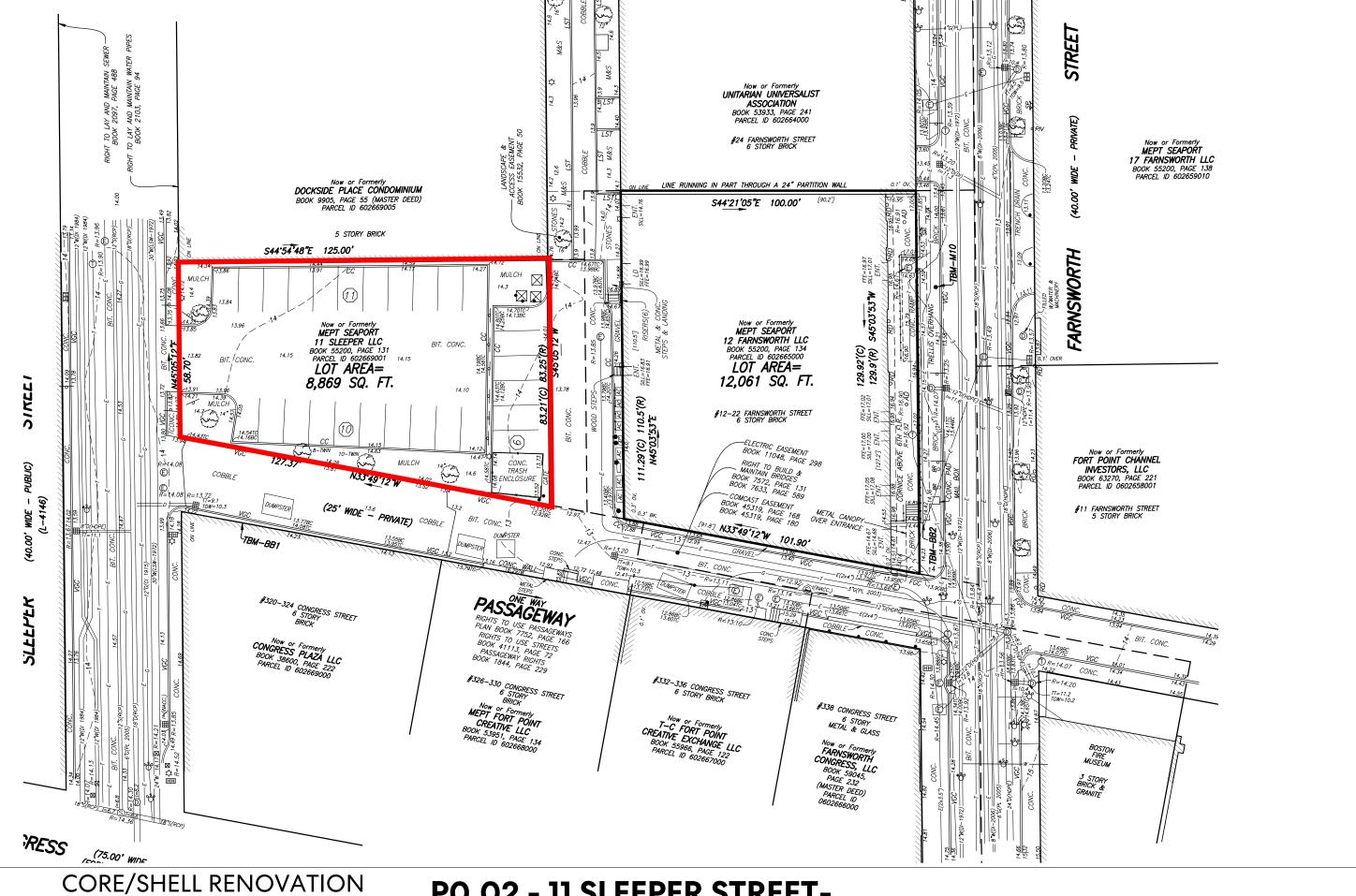
11 Sleeper Street

UPDATED MARCH 2022











PO.02 - 11 SLEEPER STREET-SURVEY



11 Sleeper Street, Boston, MA

Photograph Location Key





PHOTO 1 - 11 SLEEPER STREET PARCEL - VIEW SOUTHEAST



PHOTO 2 - 11 SLEEPER STREET PARCEL - VIEW EAST



PHOTO 3 - 11 SLEEPER STREET PARCEL - VIEW NORTHEAST



PHOTO 4 - 11 SLEEPER STREET PARCEL - TRANSFORMER AT FAR RIGHT - VIEW NORTHEAST




PHOTO 5 - 11 SLEEPER STREET TRANSFORMER - VIEW NORTHWEST

12/21/21



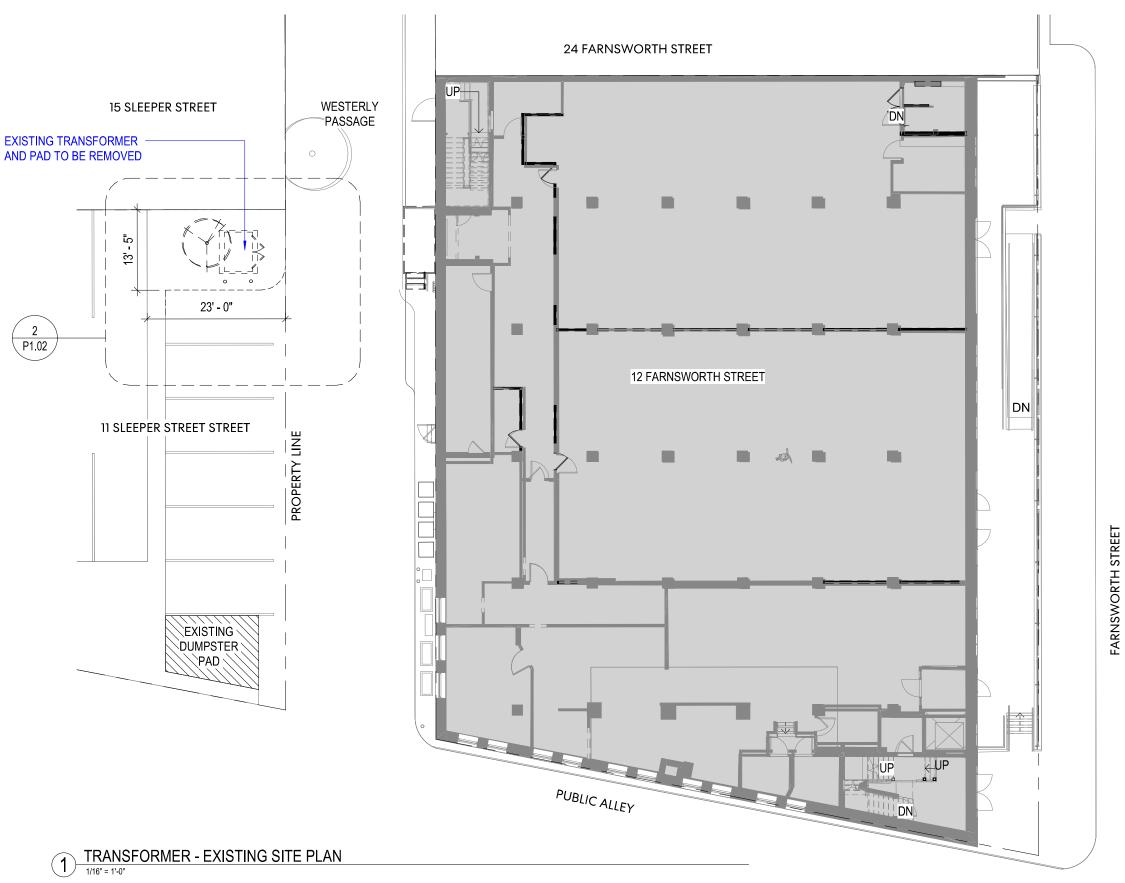
PHOTO 6 - 11 SLEEPER STREET TRANSFORMER - VIEW NORTHEAST

12/21/21





EXISTING PHOTOS

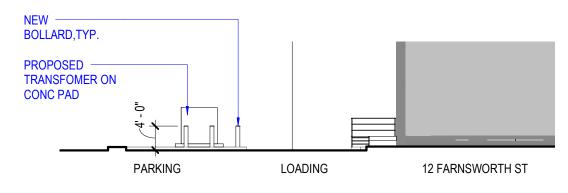


12/21/21

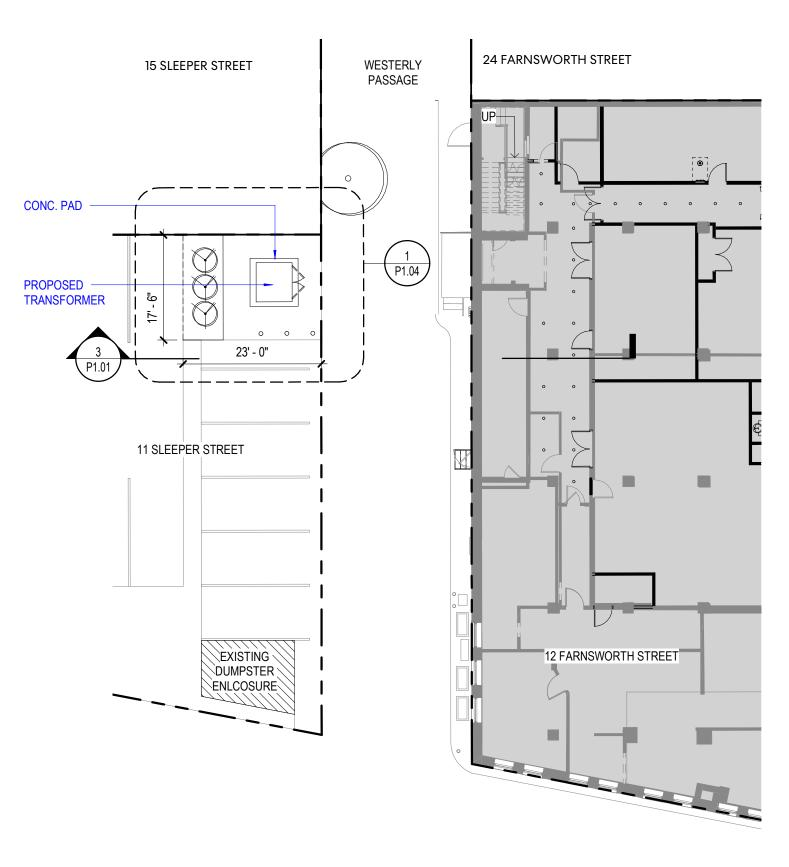


PROPOSED TRANSFORMER

12/21/21



3) SITE SECTION A

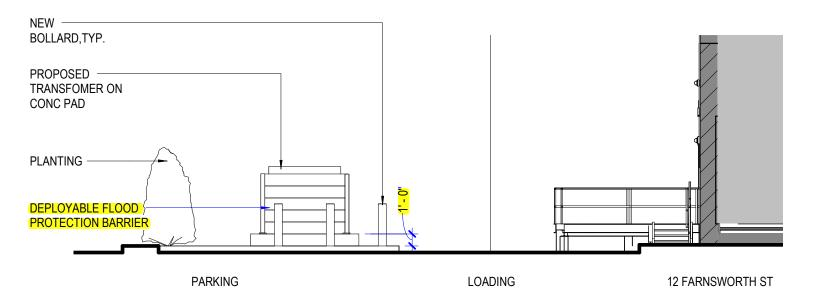


TRANSFORMER REPLACEMENT - SITE PLAN 1/16" = 1'-0"









CONC. PAD **DEPLOYABLE FLOOD PROTECTION BARRIER** PROPOSED TRANSFORMER (1 P1.03C) 11 SLEEPER STREET EXISTING DUMPSTER ENLCOSURE 12 FARNSWORTH STREET

WESTERLY PASSAGE

3 SITE SECTION A - WITH DEPLOYABLE FLOOD PROTECTION

1/8" = 1'-0"

TRANSFORMER REPLACEMENT - SITE PLAN 1/16" = 1'-0"

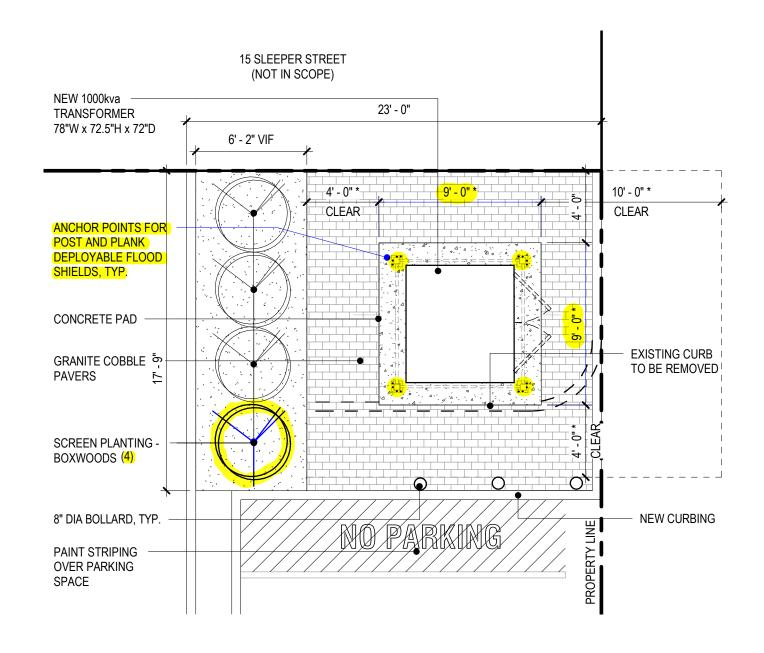
15 SLEEPER STREET

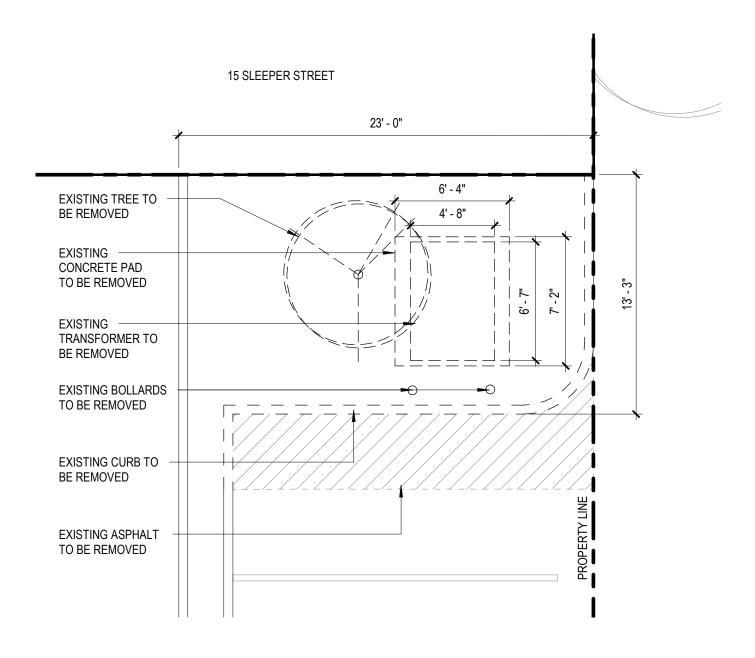


12 FARNSWORTH ST

Denotes changes made since

24 FARNSWORTH STREET

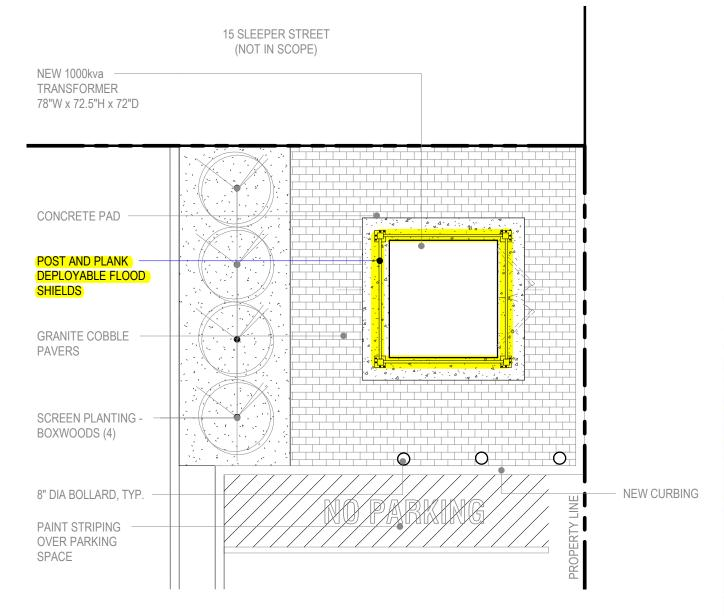




2 ENLARGED - SITE PLAN - DEMOLITION
3/16" = 1'-0"

ENLARGED SITE PLAN
3/16" = 1'-0"

^{*} NOTE: CLEARANCES SHOWN ARE BASED ON UTILITY PROVIDER STANDARDS



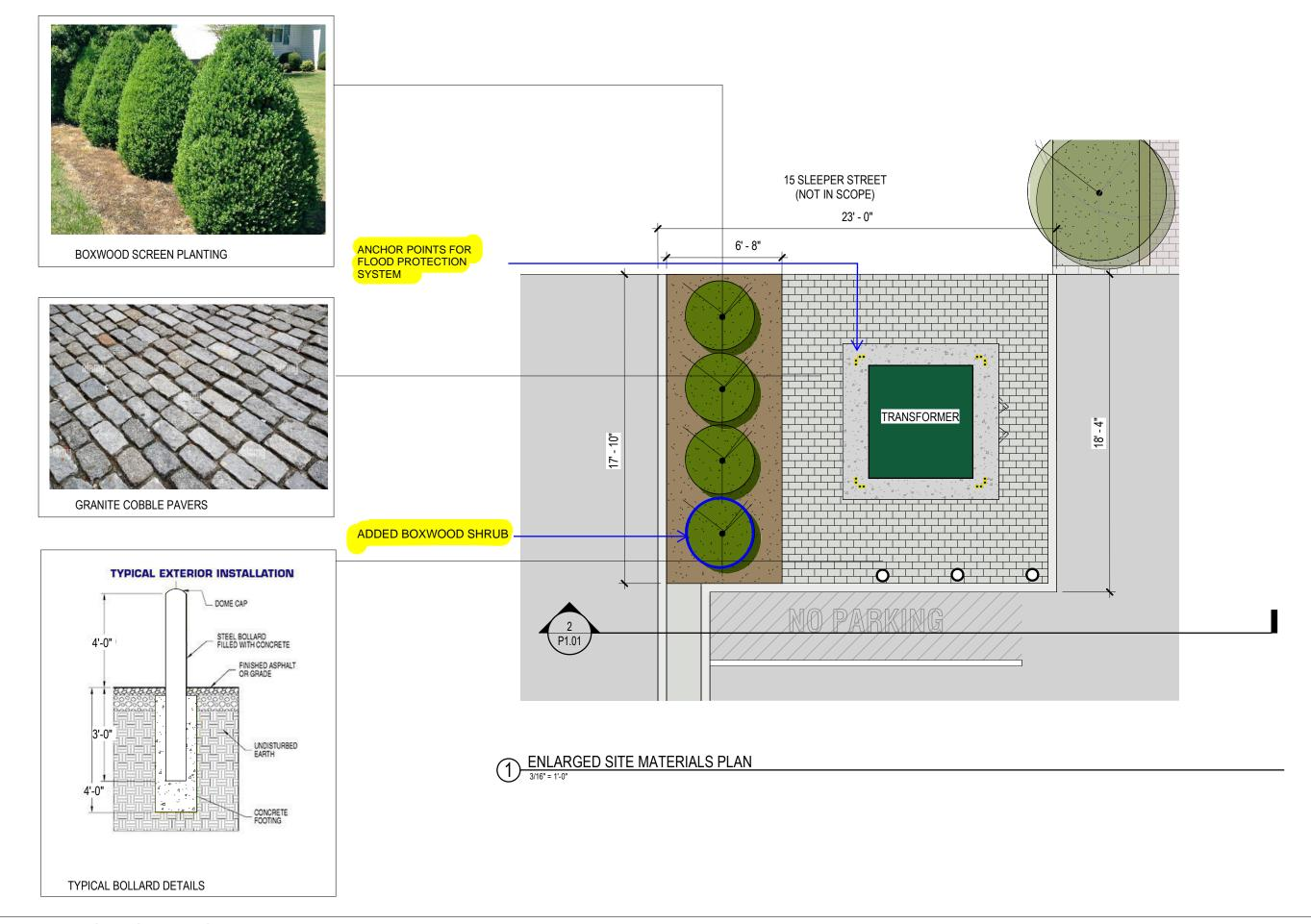


EXAMPLE PHOTO OF FLOOD SHIELD LAYOUT - DEPLOYED



EXAMPLE PHOTO OF ANCHOR POINTS FOR FLOOD SHIELD LAYOUT - UNDEPLOYED

12 FARNSWORTH ST



03/22/22

Thank You!