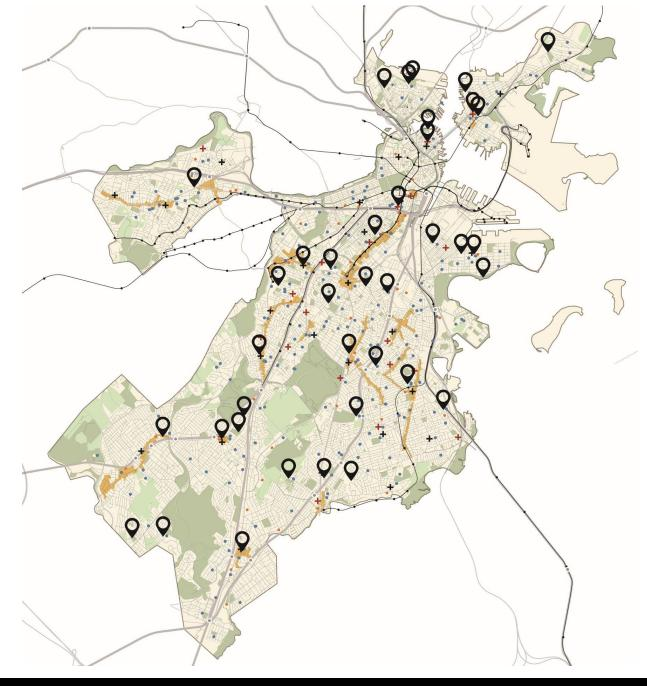


Agenda

- 1. Introductions
- 2. Project Team Roles
- 3. BCYF Goals & Objectives
- 4. Study Process & Schedule
- 5. Building Program & Survey Update
- 6. Site Identification Process
- 7. Site Options Update
- 8. Q&A Discussion

This meeting will be recorded and posted on the project website: https://www.boston.gov/BCYF-Charlestown



Zoom Meeting Etiquette

We welcome comments from all participants!

At the conclusion of the presentation, there will be time for questions and comments from participants. For those who prefer to ask written questions, please pose them in the chat feature and we will address them during the Q&A discussion.

In the interest of allowing everyone a chance to make a comment or ask a question, we will limit speaking time to 2 minutes. Please limit the number of questions in your speaking time so each question can be addressed.

Please be respectful of one another and any differences of opinion.

Disrespectful behavior such as threatening, bullying, mocking, grandstanding or exceeding time limits will result in participants being muted or removed from the meeting so others may participate.

We appreciate your participation in this study!

Project Team Roles

Community Advisory Committee

- Engage with your neighbors to gather feedback on the study process
- Provide a consistent group to provide input from the beginning to the end of the study
- Provide input to the project team on study priorities

City of Boston

Boston Centers for Youth & Families

- Engage with the community
- Gather feedback for the larger team
- Provide input on building uses and activities

City of Boston

Public Facilities Department

- Provide data to the project team
- Coordinate other City agencies
- Direct the consultant team

Consultant Team

Utile Architecture and Planning

- Analyze and present data
- Develop a building and site program
- Test the program on specific sites
- Prepare a final report summarizing the initial study process

Study Goals

Part of a masterplan to build a new BCYF facility in Charlestown

1. What?

Establish the types of uses and activities in a new BCYF center in Charlestown

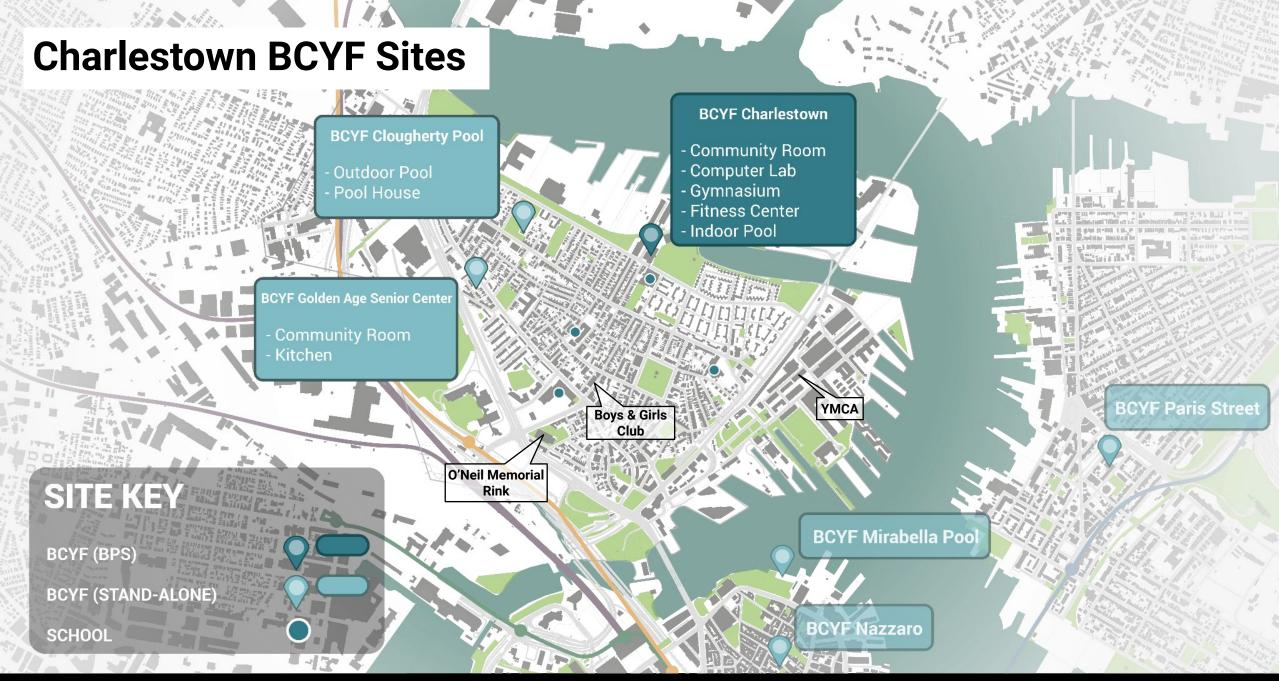
2. Where?

Identify sites for a new BCYF center

3. Verify!

Test in three dimensions a new BCYF center on a selected site

The study will result in a final report that will be the first step in budgeting, designing and building a new BCYF center.



BCYF Goals and Objectives

Stand-Alone Facility

Create a center that is not limited by hours or activities by shared facilities

More Programming

Create adequate space for uses and activities geared to the neighborhood

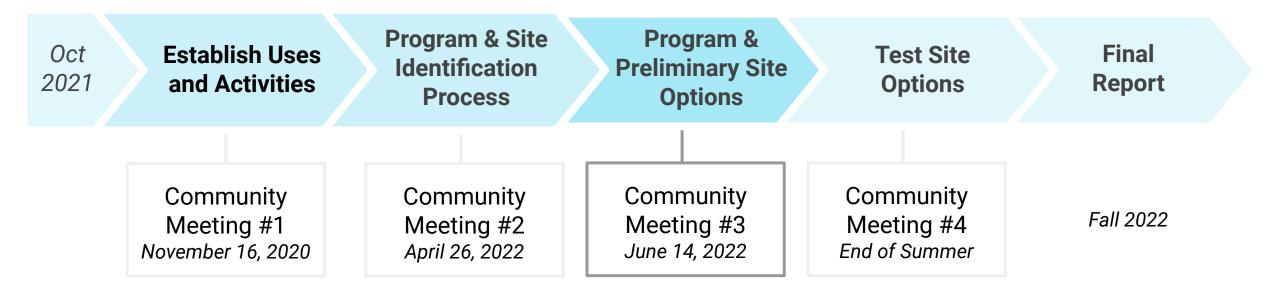
Flexibility

Provide flexible spaces for a range of activities and user groups

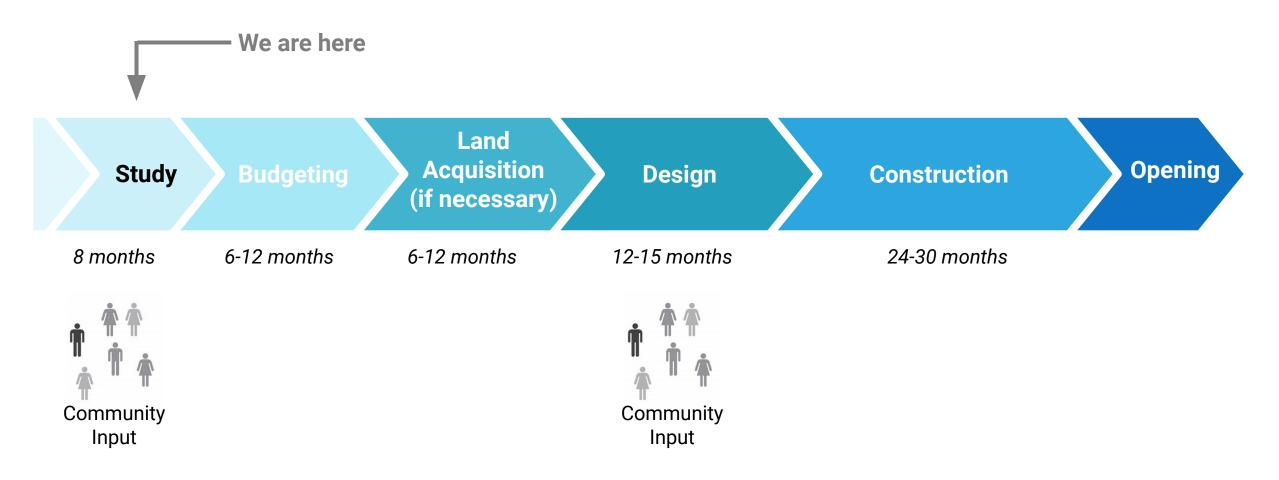
Diverse Users

Serve the different interests and needs of BCYF's users including youth, teens, adults, families, and seniors

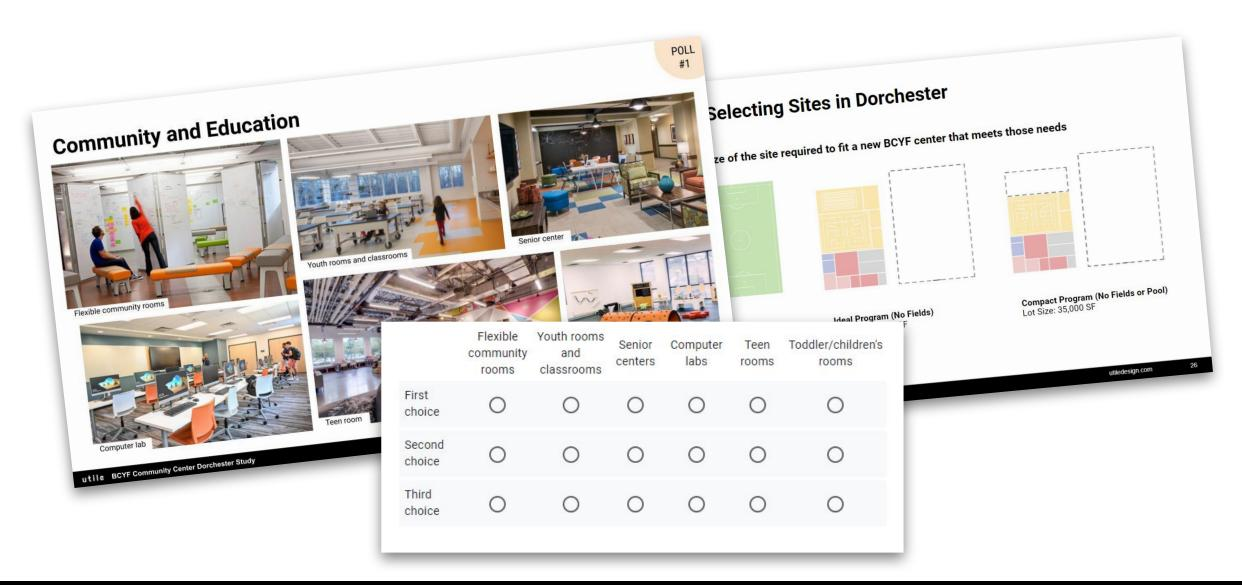
Study Process and Schedule



Typical Project Schedule



Community Meeting #2: Program & Site Identification Process



Existing BCYF Programs (City wide)

Most Common

Community Rooms (36)

Gymnasiums (28)

Computer Labs (25)

Teen Centers (23)

Adult Education (21)

Pools (18)

Fitness Centers (13)

Dance Studios (12)

After School Programs (10)

Kitchens (10)

Senior Spaces (9)


Auditorium/Theatres(5)

Batting Cages (5)

Rock Walls (5)

Music Studios (3)

Least common













BCYF Program Areas

Community & Education

Community rooms

Classrooms

Toddler/childrens' rooms

Senior centers

Teen centers

Computer labs

Arts

Performance spaces

Art rooms

Music/band rooms

Recording studios

Makerspaces

Fitness & Sports

Yoga/dance studios

Weight & cardio rooms

Pools

Gyms

Basketball courts

Batting cages

Rock walls

Outdoor Spaces

Gathering entrances

Playscapes

Outdoor courts

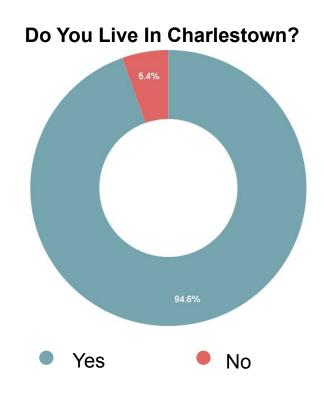
Outdoor assembly spaces

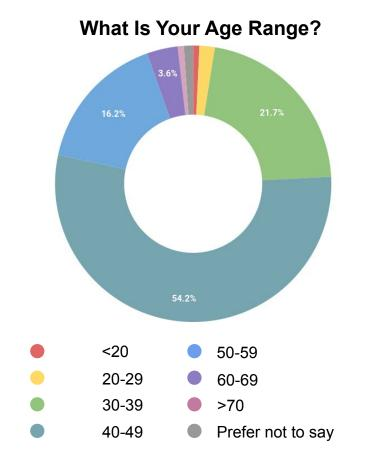
Sport fields

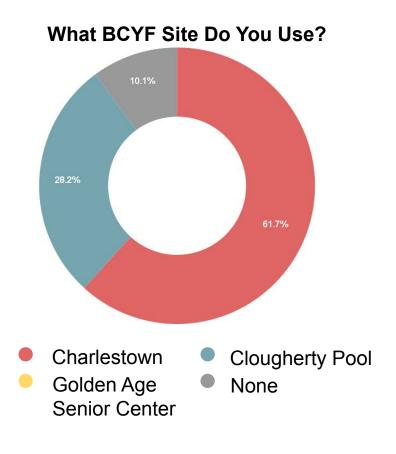
Program Survey: Resident Breakdown

as of June 13, 2022

Take the survey here:
https://forms.gle/sYBhkRXWcpRr4fcr7







Community and Education







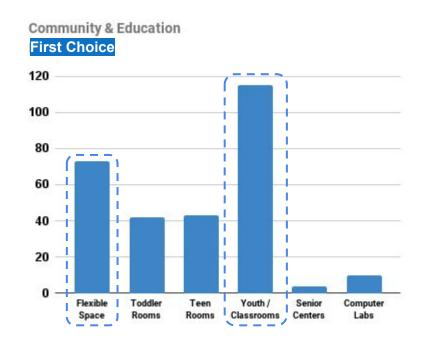


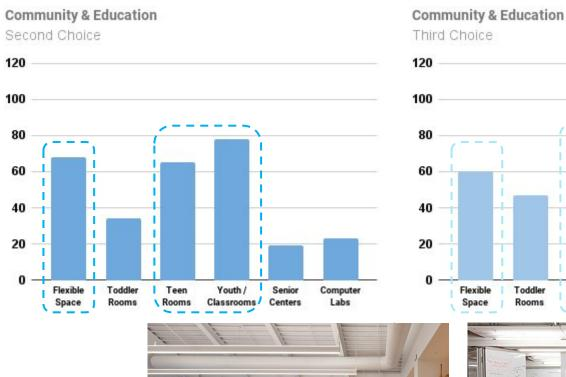




Program Survey: Community & Education

as of June 13, 2022









Youth /

Classrooms


Teen

Rooms

Computer

Labs


Arts





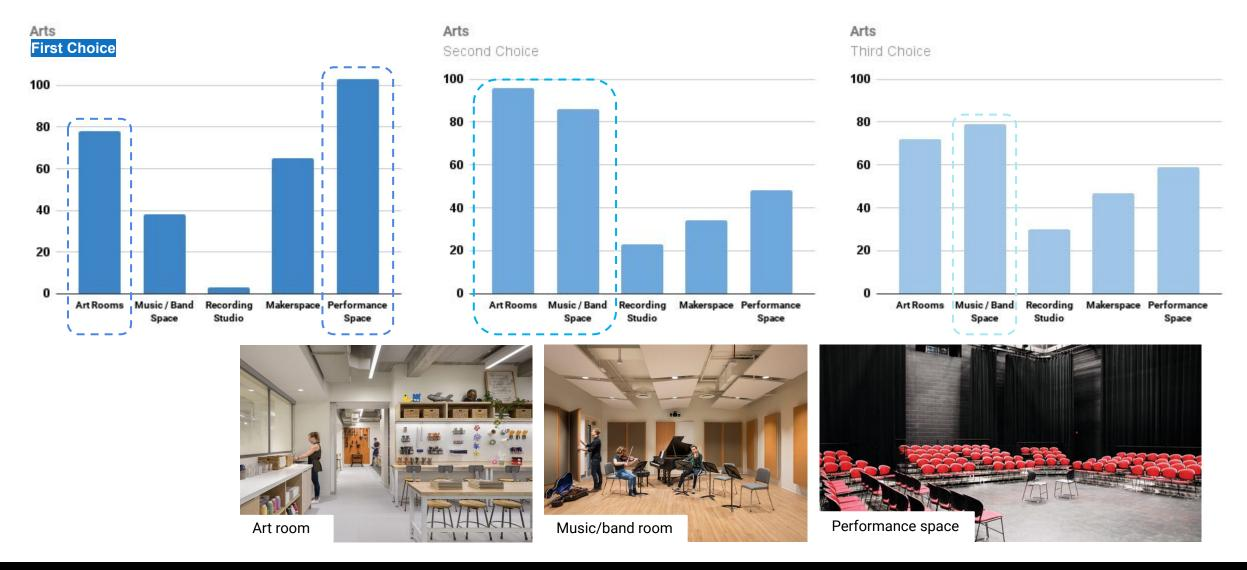







Program Survey: Arts

as of June 13, 2022



Follow-up: What Kind of Performing Arts Space Works Best?









More Flexible

More Specialized

Fitness & Sports







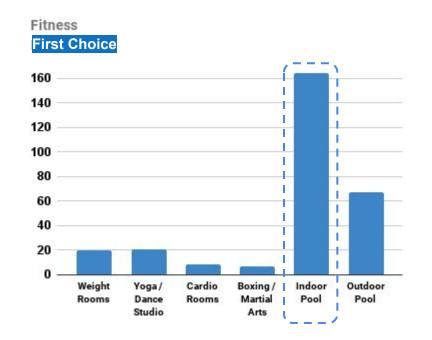


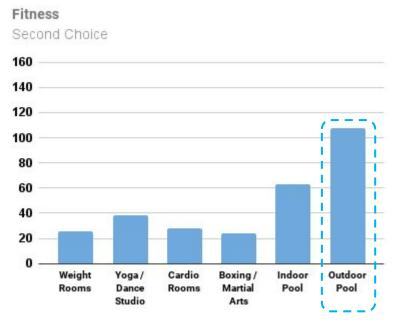


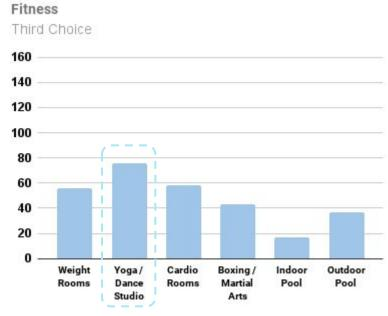


Program Survey: Fitness

as of June 13, 2022










Fitness & Sports: Gymnasium









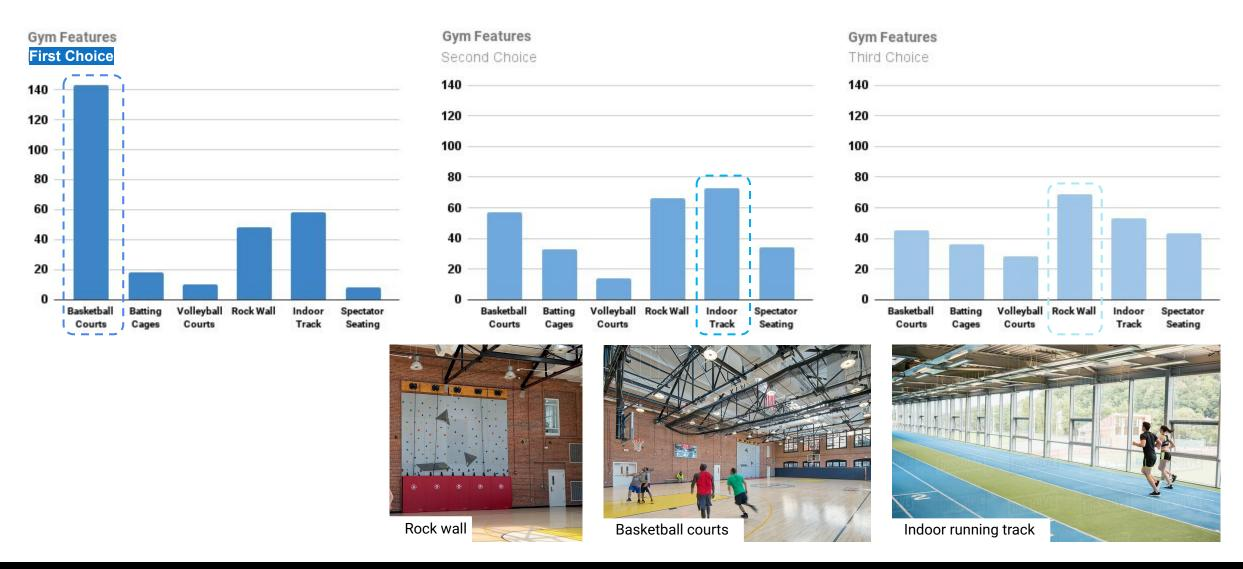






Program Survey: Gym Features

as of June 13, 2022



Outdoor spaces





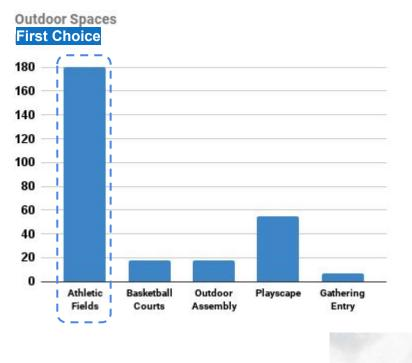


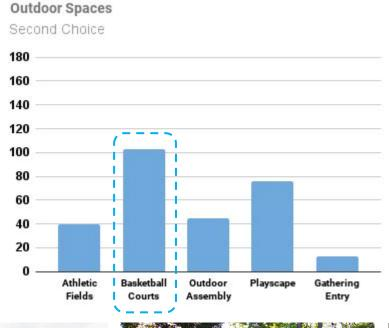


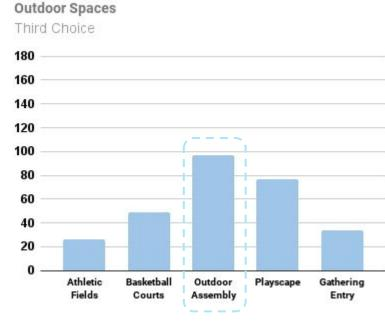


Program Survey: Outdoor Spaces

as of June 13, 2022



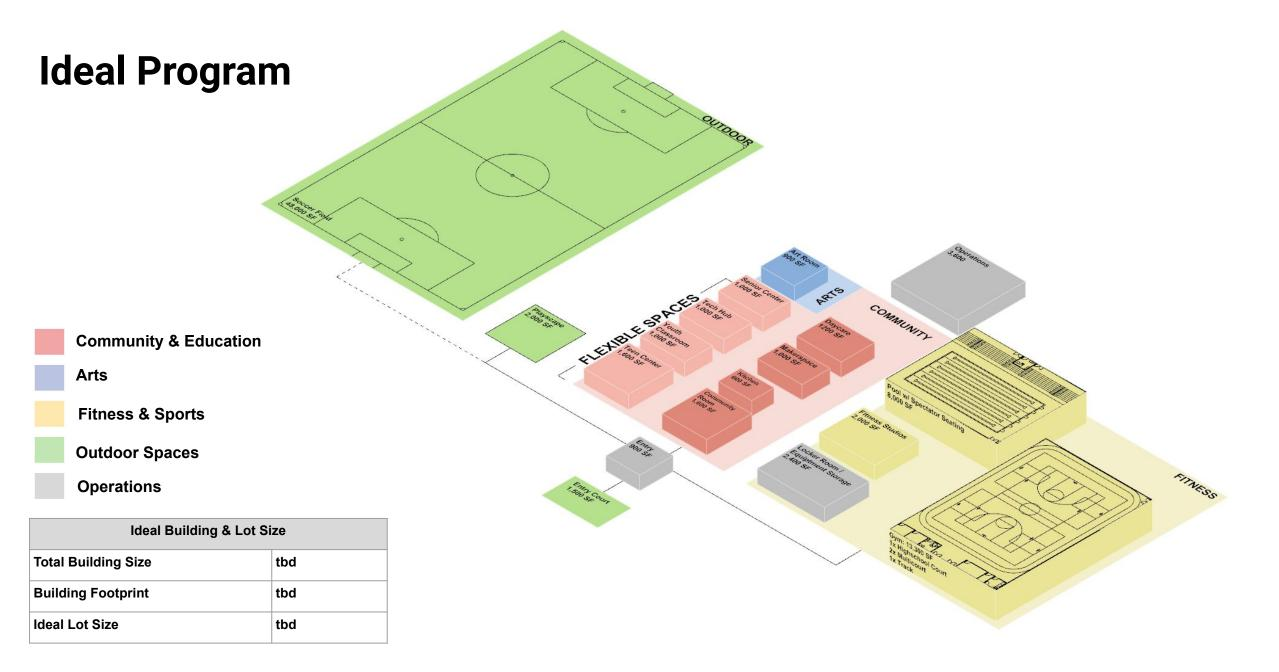






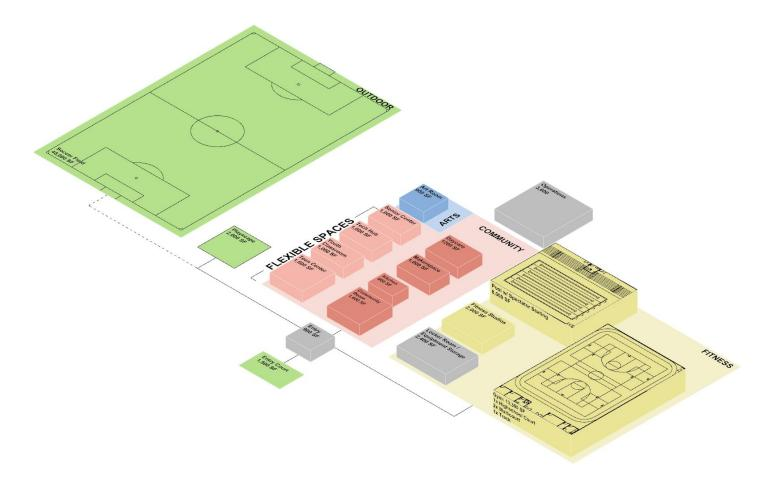




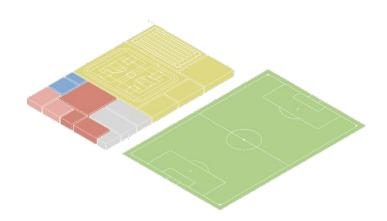


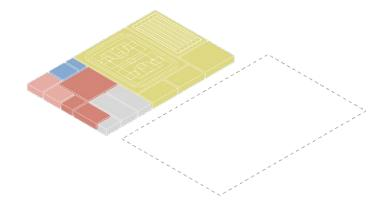
- Determine the types of uses and activities of a new BCYF center in Charlestown
- Determine the size of the site required to fit a new BCYF center that meets those needs
- Find available sites public or private
- Evaluate the relative cost and timeline of building on the site (land acquisition, site cleanup costs, etc)
- Test in three dimensions a new BCYF center on the site to verify the site is suitable

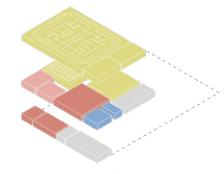
• Determine the types of uses and activities of a new BCYF center in Charlestown



Determine the size of the site required to fit a new BCYF center that meets those needs







Ideal Program
Lot Size: tbd
with access to athletic fields


Ideal Program (No Fields)Lot Size: tbd

Multi-Story Program
Lot Size: tbd

Find available sites - public or private







Evaluate the relative cost and timeline of building on the site (land acquisition, site cleanup costs, etc)







Longer Timeline
Publicly Owned, complex
acquisition





Longest TimelinePrivately Owned

Test in three dimensions a new BCYF center on the site to verify the site is suitable



Note: This is a generic test-fit image, not an actual representation of a site in Charlestown

Popular Community Site Recommendations

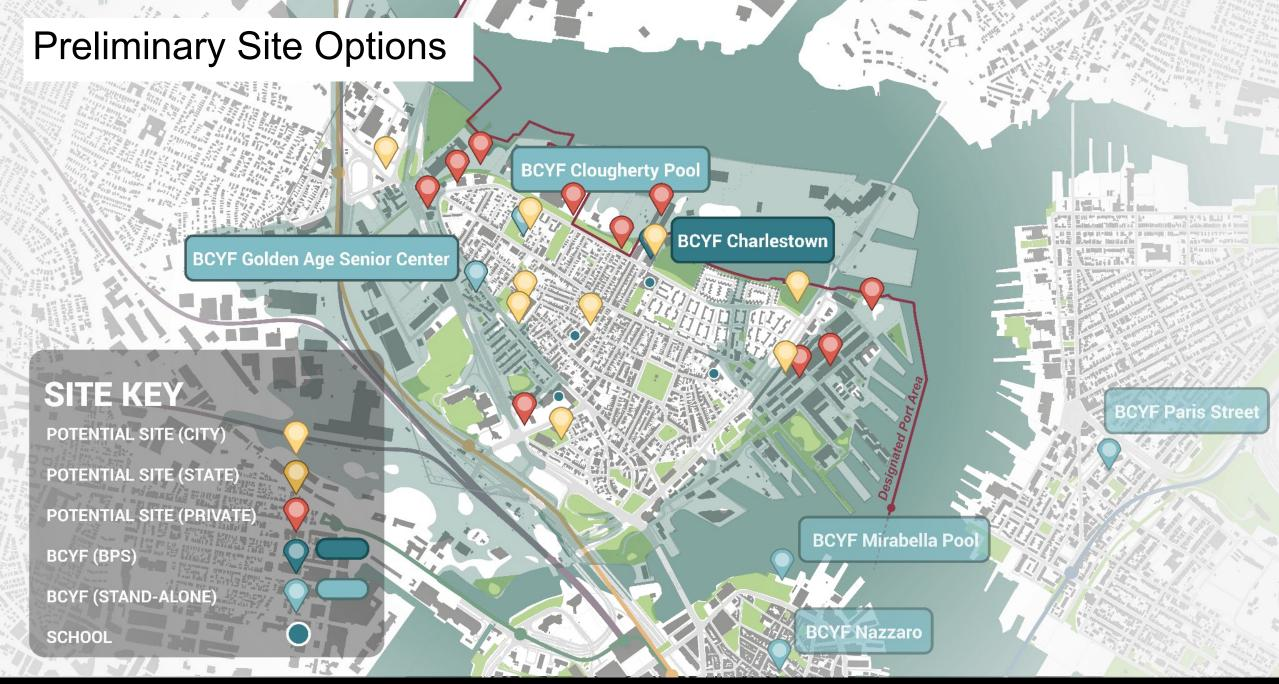
comments

- Medford Street24 comments
- 3. Navy Yard 21 comments
- 4. Schrafft's Center 8 comments
- 5. Edwards Middle School 7 comments
- 6. Near BHCC 7 comments
- 7. Main Street 6 comments
- 8. Terminal Building 6 comments

Frequency of popular site locations named by community members in Charlestown BCYF Survey - in some cases respondents named specific locations, but many named general areas within Charlestown.

The most commonly named areas were at or near the current BCYF location, along Medford St, and in the Navy Yard.

Some of these locations contradict the desire for a centrally located site, which was also a very popular comment among respondents.



Preliminary Site Options - Public Ownership

Note: Sites are high level location studies for review purposes only. They do not represent formal site proposals and require additional review and investigation.

ADDRESS

331 Bunker Hill Street

OWNERSHIP

Public: City of Boston

AREA

30,000 SF

CURRENT USE

Pool and pool house

NOTES

Existing BCYF outdoor pool / no site acquisition process.

Adjacency to existing playground and park.

Building on any park areas will require Article 97 review.

Must work with landmark status of the neighboring Olmsted designed Doherty Park.











ADDRESS

255 Medford Street

OWNERSHIP

Public: City of Boston

AREA

24,000 SF

CURRENT USE

Parking lot

NOTES

Adjacency to existing playing fields provides flexibility for community center programming.

Possible connection with existing high school / community center spaces.

New center can be built above a parking level to preserve existing parking spaces.

Smaller site requires a multi-floor layout.

Within future flood zone.











Peter Looney Park

Note: Sites are high level location studies for review purposes only. They do not represent formal site proposals and require additional review and investigation.

ADDRESS

34 Union Street

OWNERSHIP

Public: City of Boston

Public: Commonwealth of Mass

AREA

26,000 SF

CURRENT USE

Small park with tennis court and playground; parking lot

NOTES

Center could be located on current site of Peter Looney Park, while taking some land from the adjacent site of the O'Neil Memorial Ice Rink.

Portion of parking lot could be transformed into new playground / park space next to center and skating facilities.

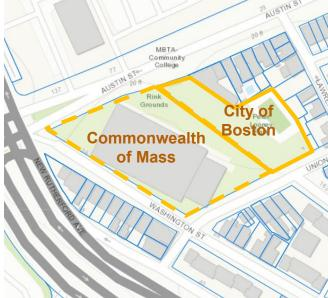
Smaller site requires a multi-floor layout.











Warren Prescott School

Note: Sites are high level location studies for review purposes only. They do not represent formal site proposals and require additional review and investigation.

ADDRESS

50 School Street

OWNERSHIP

Public: City of Boston

AREA

18,000 SF (of 79,000)

CURRENT USE

Elementary school parking lot

NOTES

Site is absolute minimum size to meet programming needs - gymnasium would take up an entire floorplate; will result in a taller / multi-story building.

Location in the center of Charlestown in a dense area with close adjacent residential uses.

New center can be built above a half-basement parking level to preserve existing parking spaces.

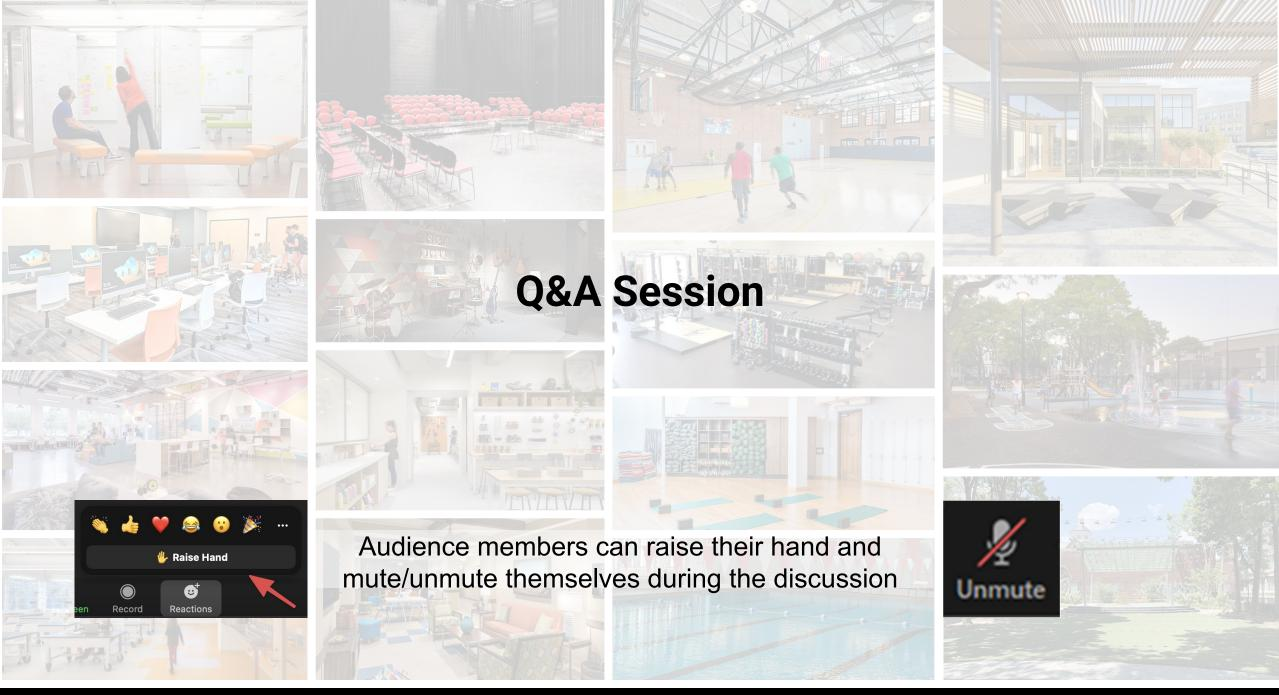












Thank you!

BCYF Community Center Study - Charlestown Presentations and Resources

www.boston.gov/BCYF-Charlestown

Please submit questions and comments at:

https://forms.gle/TYo1dh7piaoJp1kR6

or email:

Alistair Lucks - Boston Public Facilities Department alistair.lucks@boston.gov