

## 7 CHANNEL CENTER

**Summary of the Article 80 Public Meetings and Advisory Review Process:** 

- Community Outreach	

- BPDA Design Meetings

- FPCLD Advisory Hearing October 14, 2021

- FPCLD Certificate of Design Approval Hearing

- BPDA Pre-Filing Meetings

-NPC Filing

- BPDA Scoping Session

- Public Meeting #1

- IAG Meeting #1

- PDA Amendment Filing

-Public Meeting #2

- IAG Meeting #2 / Public Meeting #3

IAC Manting #2 / Dublic Manting #2

- FPCLD Certificate of Design Approval Hearing

- BPDA Board Hearing

**April 2021 - Present** 

June 2021 - Present

**January 13, 2022** 

April 29, 2022 / May 18, 2022

June 2, 2022

July 5, 2022

July 27, 2022

August 25, 2022

**September 23, 2022** 

October 27, 2022

**December 7, 2022** 

**January 12, 2023** 

January 19, 2023

## 7 CHANNEL CENTER

Fort Point Channel Landmark District Commission Review Status

## **APPROVAL CERTIFIED AT JANUARY 13, 2022 FPCLDC HEARING WITH THE FOLLOWING PROVISOS**

- Remand selection of window colors and other materials to a subcommittee composed of Commissioners.
- The lintels shall be preserved.

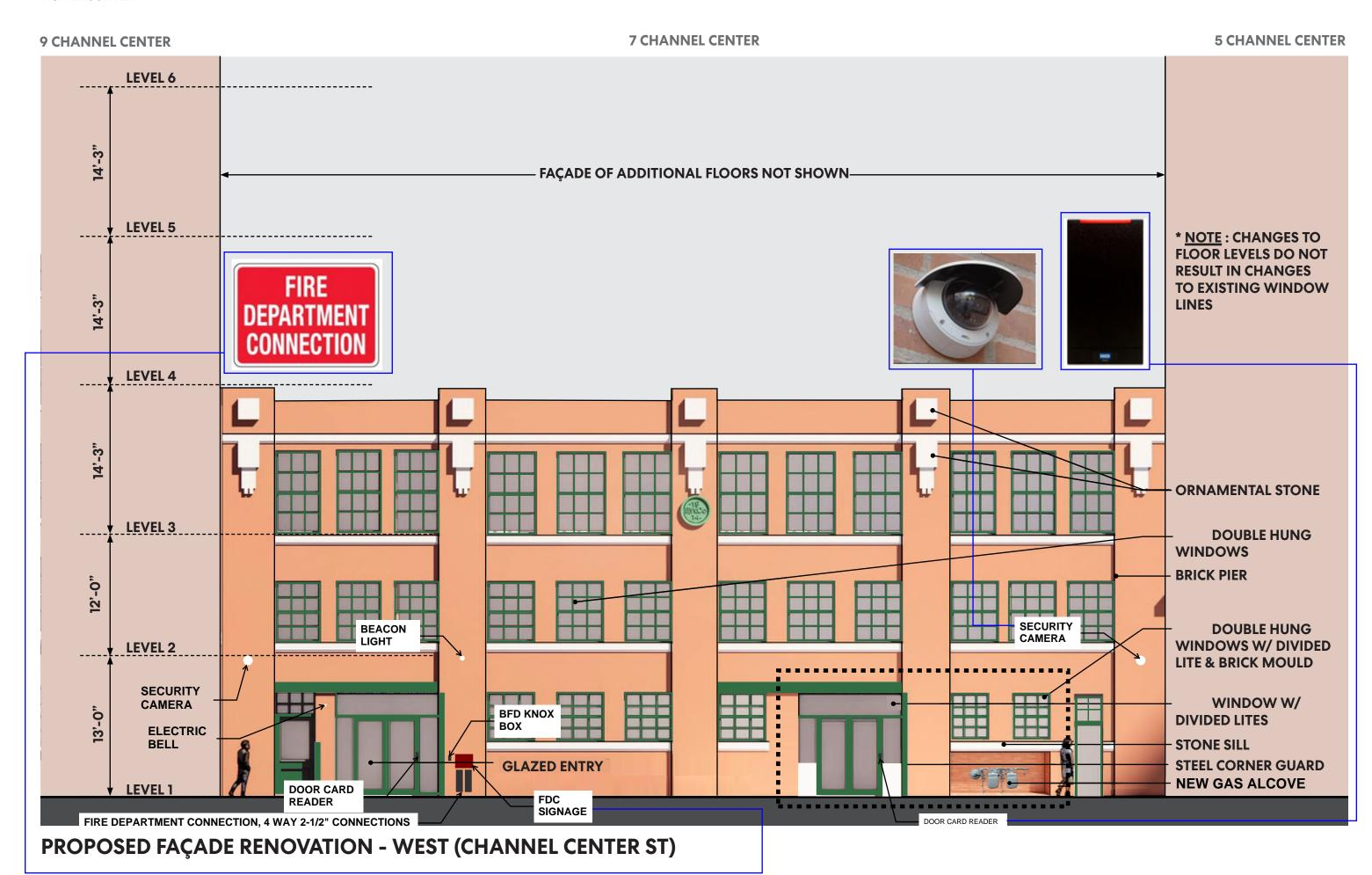
## ADDITIONAL UPDATES SUBMITTED FOR REVIEW:

- Updated elevations highlighting proposed operational elements placed on the facades.
- Design implications of new mechanical systems endorsed by BPDA/IGBC.
- Refined details of curtain wall.



**EXISTING FAÇADE - WEST (CHANNEL CENTER ST)** 

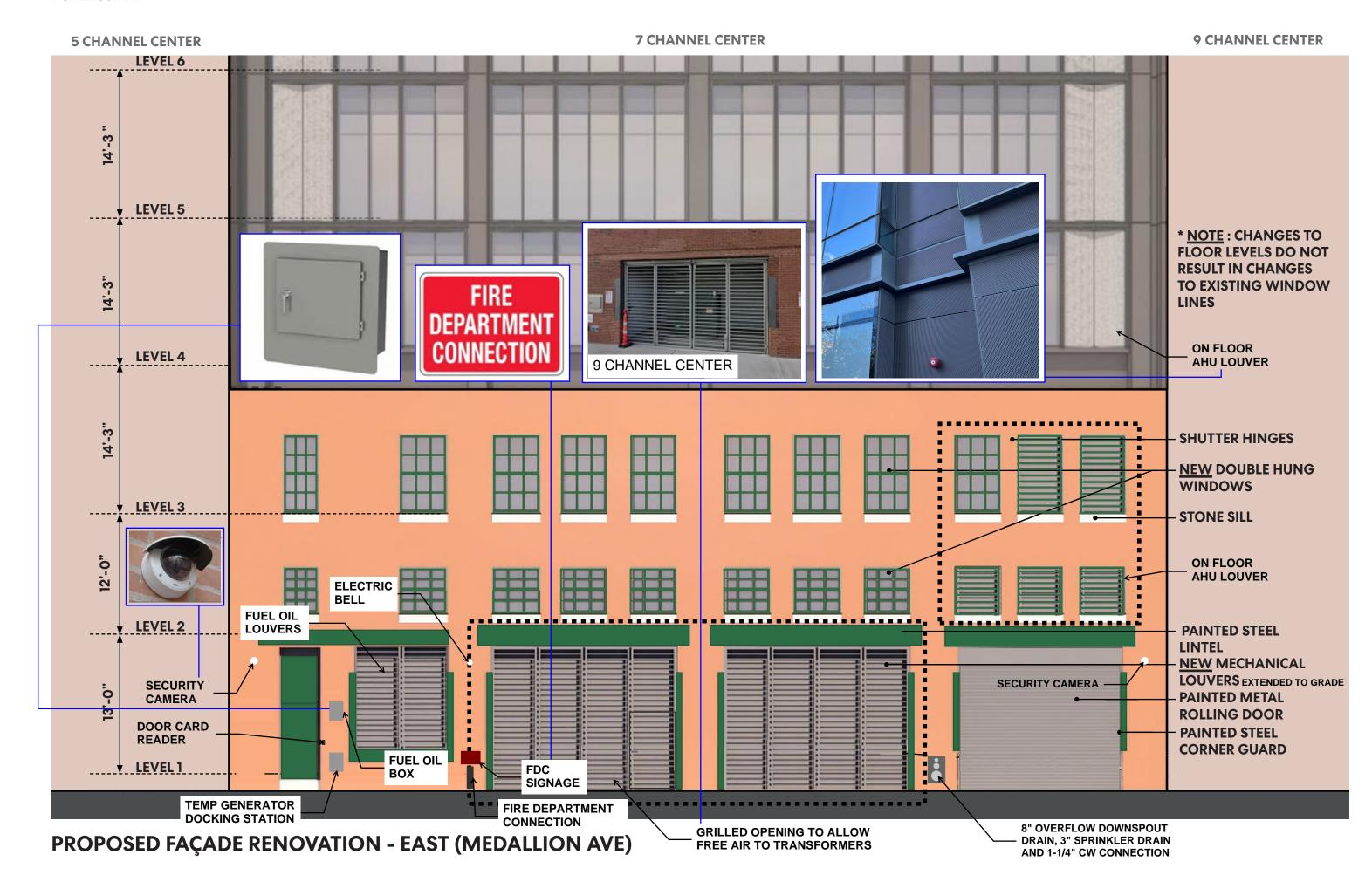
0 8' 16' 32'





5 CHANNEL CENTER 7 CHANNEL CENTER 9 CHANNEL CENTER



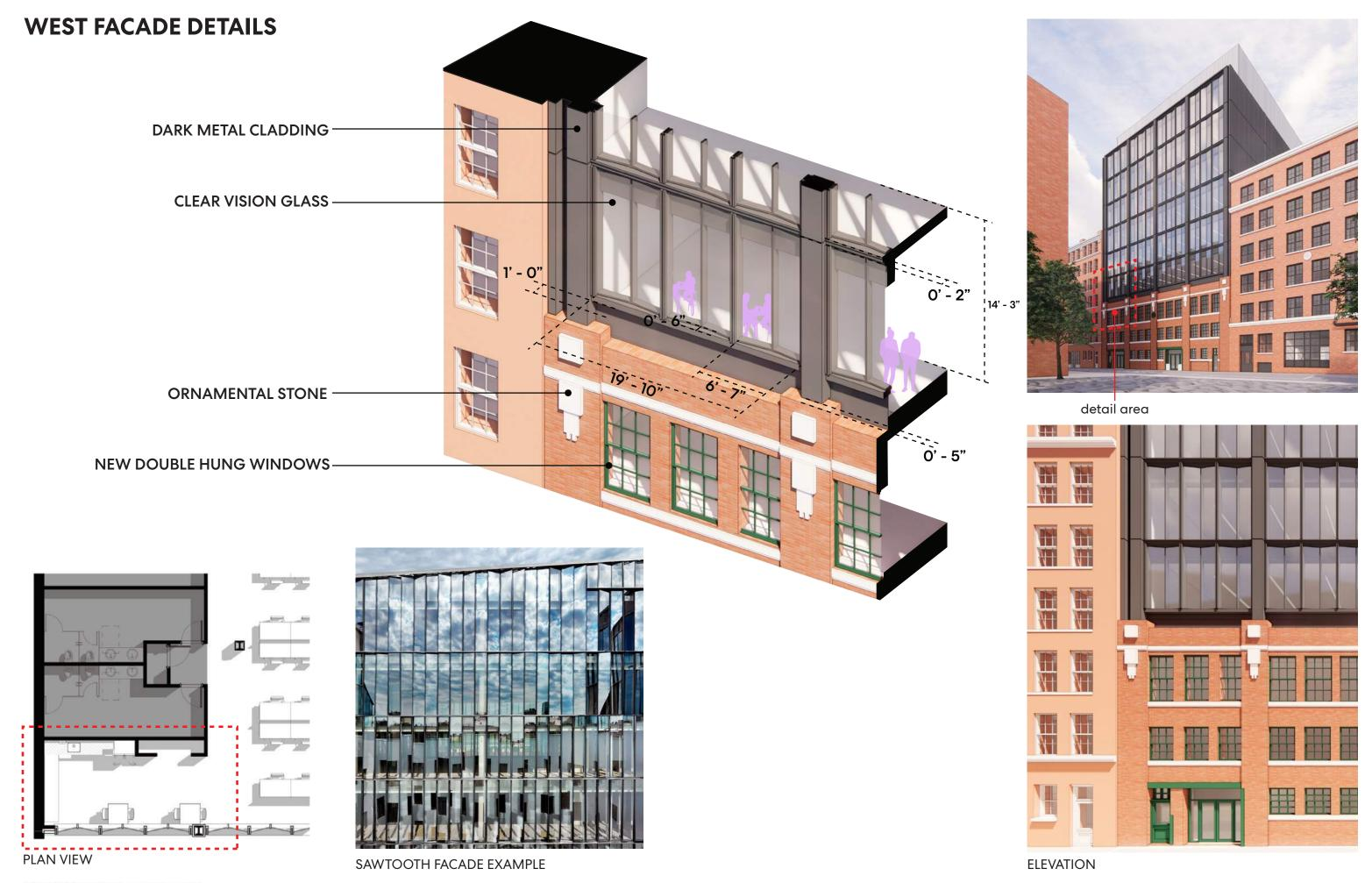
**EXISTING FAÇADE - EAST (MEDALLION AVE)** 







PROPOSED WEST (CHANNEL CENTER ST.) ELEVATION - UPDATE COMPARISON






**West Facade Lower Floors Elevation** 

WESTBROOK PARTNERS

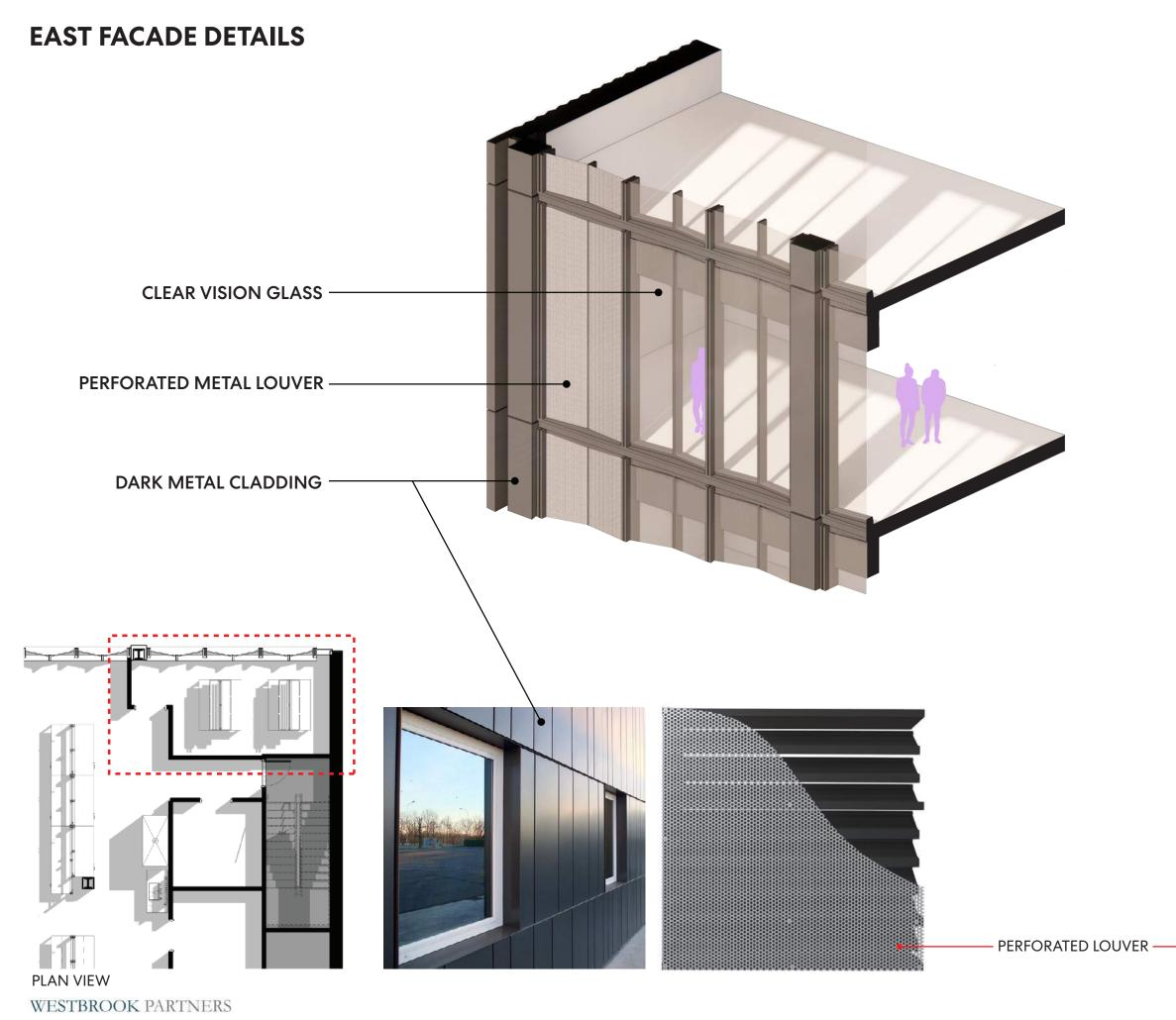






PREVIOUSLY APPROVED


**UPDATED** 

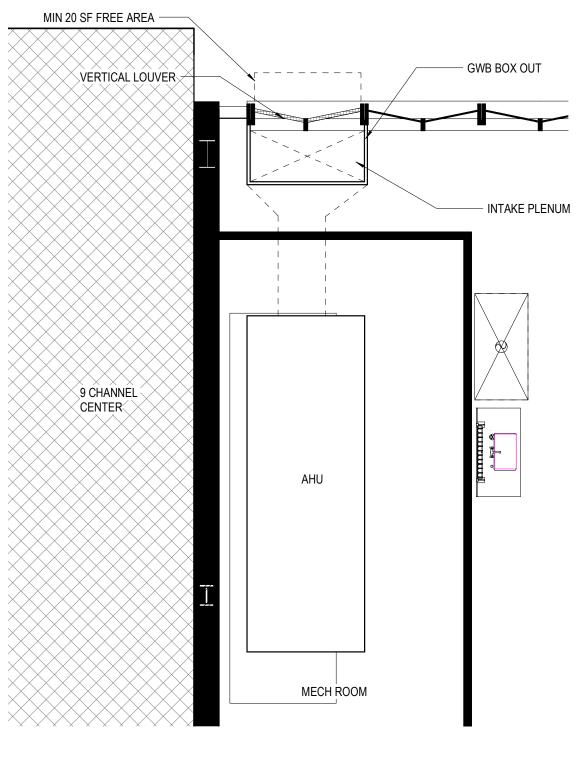




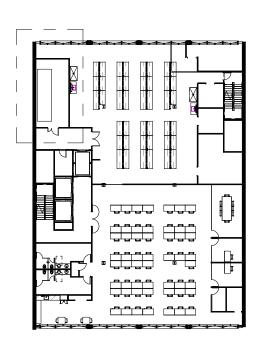


PERSPECTIVE VIEW



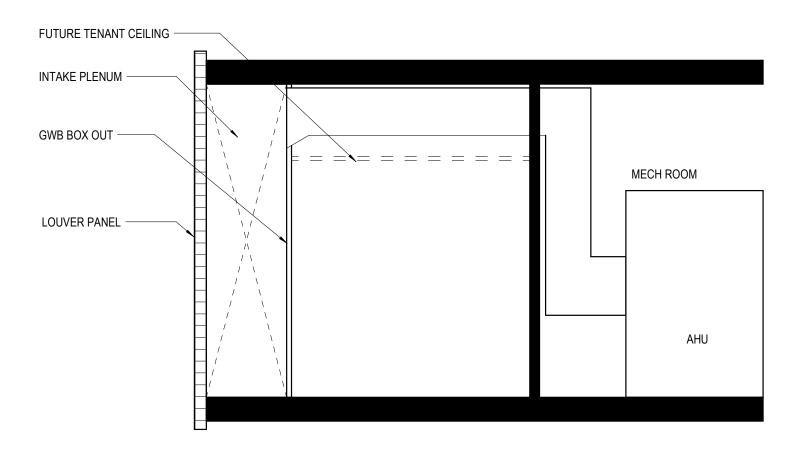


1 TYP FLOOR PLAN AHU STUDY
3/16" = 1'-0"





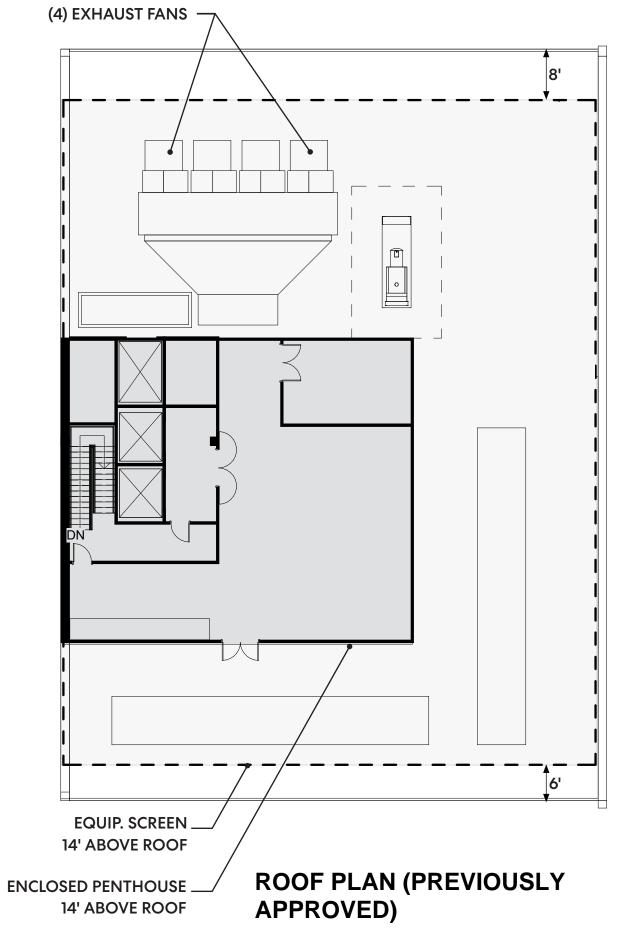
**ELEVATION** 

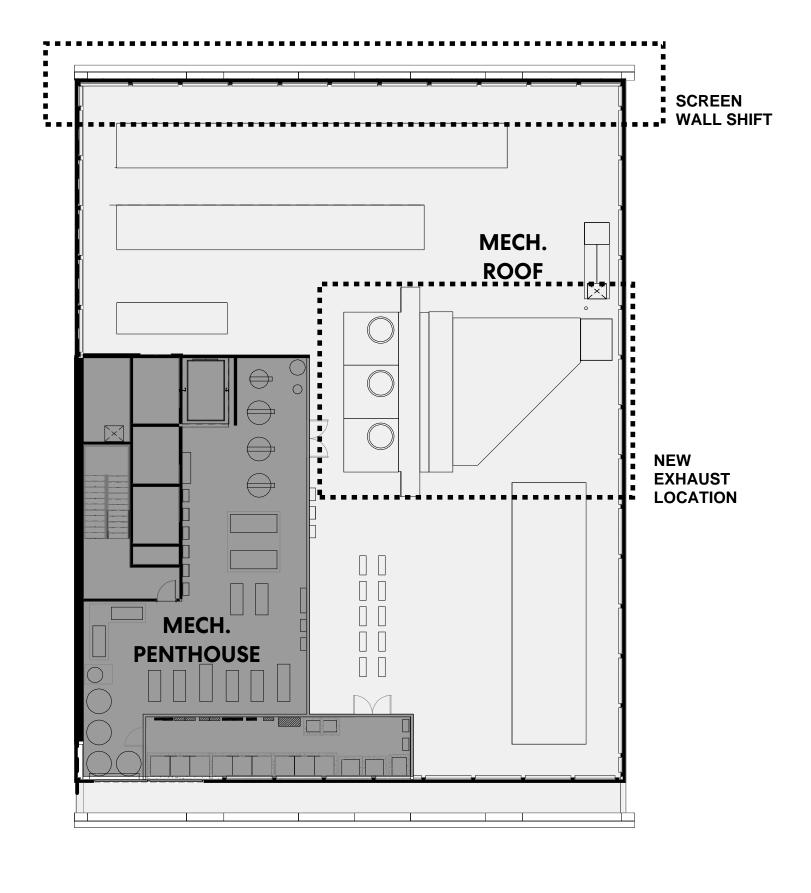


2 AHU LOUVER SECTION STUDY 1/4" = 1'-0"

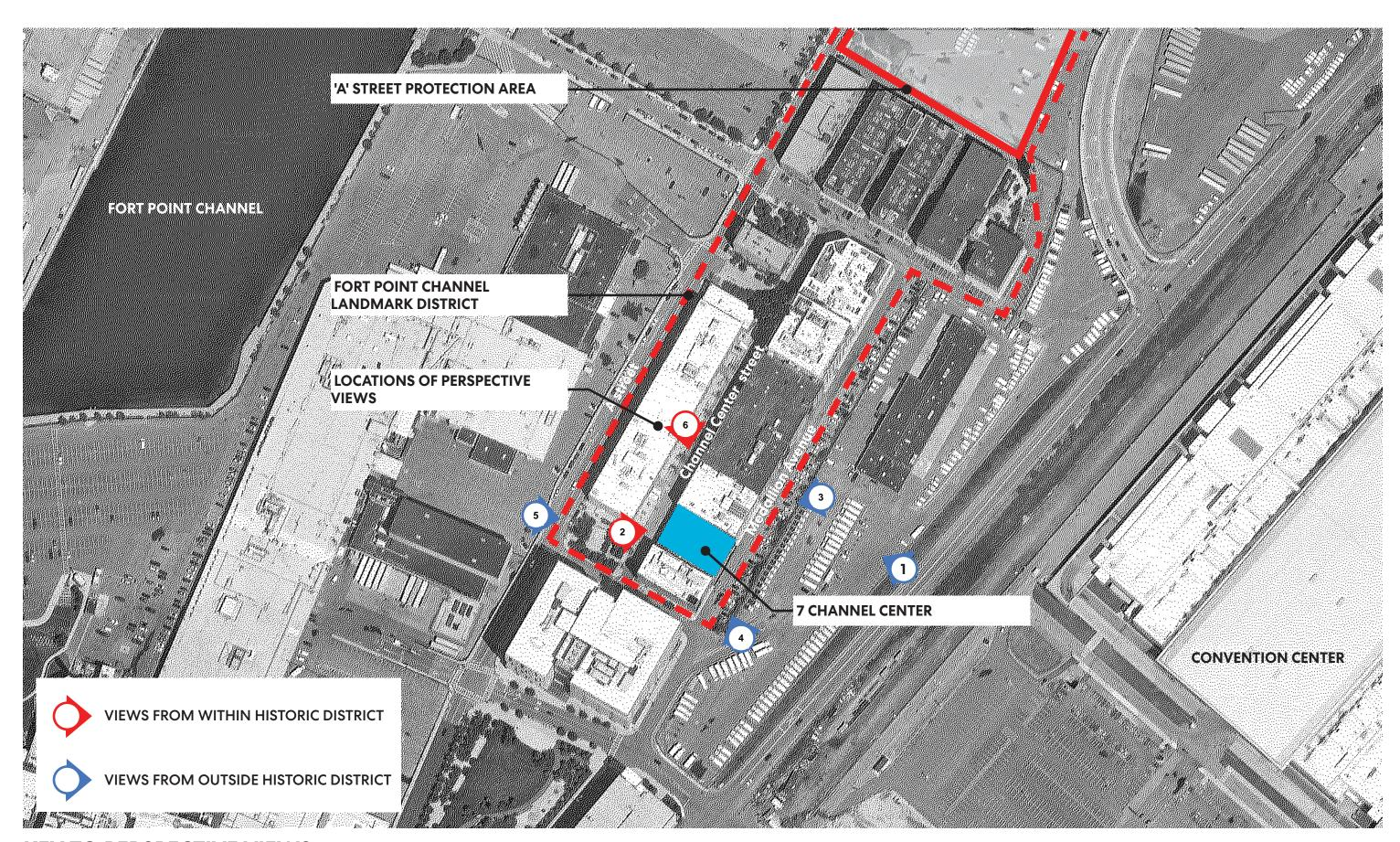


**East Elevation Perspective** 






**ROOF PLAN (CURRENT)** 



**KEY TO PERSPECTIVE VIEWS** 



1. View From South Boston Bypass Road Looking West (Viewed Outside Historic District)



2. View from Iron Street Park Looking Northeast (previously approved)



2. View from Iron Street Park Looking Northeast (updated)



3. View from Medallion Ave. Looking Southwest (Viewed Outside Historic District) (previously approved)



3. View from Medallion Ave. Looking Southwest (Viewed Outside Historic District) (updated)



4. View from Medallion Ave. Looking Northwest (Viewed Outside Historic District) (previously approved)



4. View from Medallion Ave. Looking Northwest (Viewed Outside Historic District) (updated)




5. View from A Street Looking East (Viewed Outside Historic District) (previously approved)



5. View from A Street Looking East (Viewed Outside Historic District) (updated)



6. View from 10-20 Channel Center Street Looking Southeast (previously approved)



6. View from 10-20 Channel Center Street Looking Southeast (updated)

