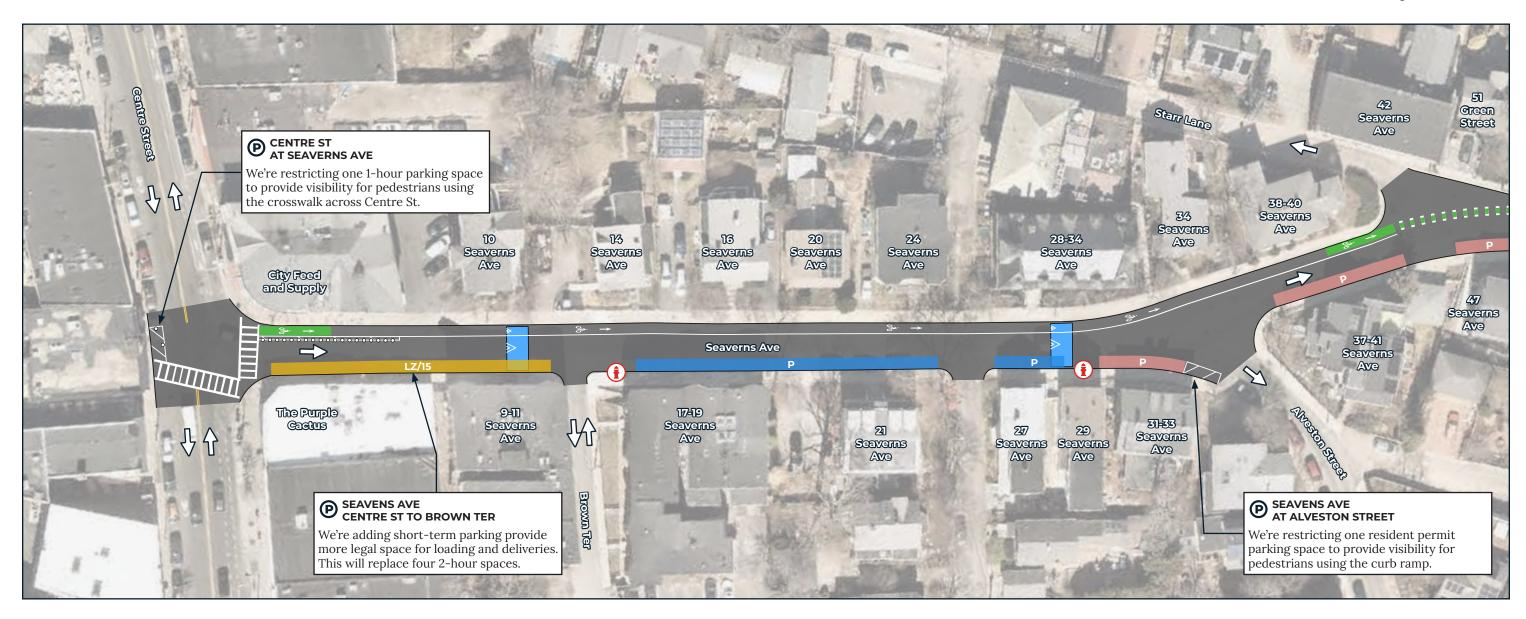
SEAVERNS AVENUE BETTER BIKE LANE

CITY of BOSTON Transportation

Design plans for pavement markings, speed humps, and parking

Published August 29, 2023



ABOUT THIS DOCUMENT

This is an illustration of our design plans for Green Street, Seaverns Avenue, and Gordon Street. Details are still subject to change. This is for informational and discussion purposes only. It is not drawn to scale and is not meant for construction.

For more information, visit <u>boston.gov/green-seaverns</u>. Share your feedback via email: <u>better-bike-lanes@boston.gov</u>.

PLANNED PARKING & CURB REGULATIONS

Curb regulations shown above are approximate and may be subject to change. Stopping is not allowed outside of color-shaded areas.

LZ/15 Loading zone 7am-4pm 15-minute parking 4pm-8pm

P Resident permit parking Mon-Fri 8a - 6p

P Unrestricted

LEGEND



Planned speed hump



Direction of travel: all vehicles



Fire hydrant



Existing signalized intersection



SEAVERNS AVENUE BETTER BIKE LANE

CITY of BOSTON & Transportation

Design plans for pavement markings, speed humps, and parking

Published August 29, 2023



ABOUT THIS DOCUMENT

This is an illustration of our design plans for Green Street, Seaverns Avenue, and Gordon Street. Details are still subject to change. This is for informational and discussion purposes only. It is not drawn to scale and is not meant for construction.

For more information, visit <u>boston.gov/green-seaverns</u>. Share your feedback via email: <u>better-bike-lanes@boston.gov</u>.

PARKING & CURB REGULATIONS

No changes are planned in the area shown above. Parking locations are approximate. Stopping is not allowed outside of color-shaded areas.

Resident permit parking Mon-Fri 8a - 6p

LEGEND



Planned speed hump



Direction of travel: all vehicles



Fire hydrant



Existing signalized intersection



Flexpost

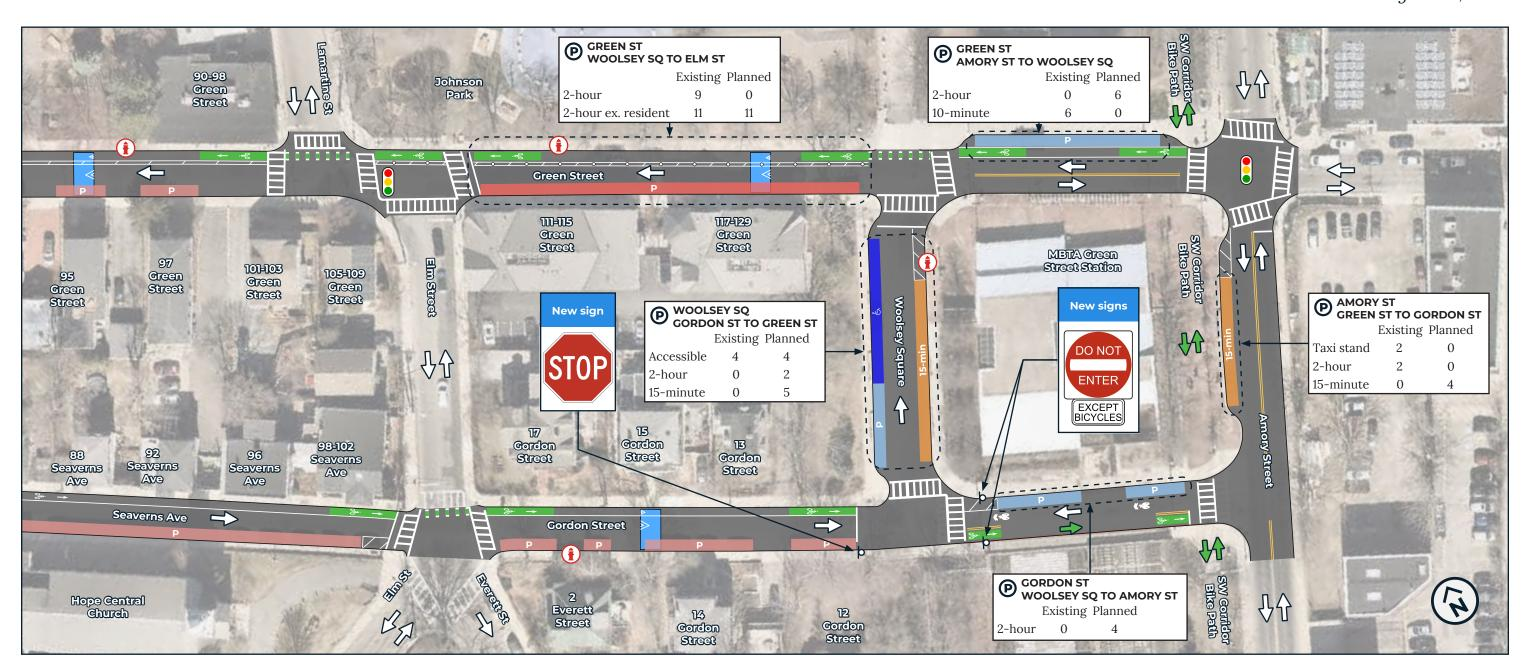
GREEN STREET, SEAVERNS AVENUE, AND GORDON STREET BETTER BIKE LANE

CITY of BOSTON Transportation



Published August 29, 2023

Design plans for pavement markings, speed humps, and parking



ABOUT THIS DOCUMENT

This is an illustration of our design plans for Green Street, Seaverns Avenue, and Gordon Street. Details are still subject to change. This is for informational and discussion purposes only. It is not drawn to scale and is not meant for construction.

For more information, visit <u>boston.gov/green-seaverns</u>. Share your feedback via email: <u>better-bike-lanes@boston.gov</u>.

PLANNED PARKING & CURB REGULATIONS

Curb regulations shown above are approximate and may be subject to change. Stopping is not allowed outside of color-shaded areas.

2 hour parking Mon-Fri 8a - 6p

Resident permit parking Mon-Fri 8a - 6p

2-hour parking Mon-Fri 8a - 6p except resident permit

Accessible (HP-V)

15-minute parking

LEGEND



Planned speed hump



Direction of travel: all vehicles



Direction of travel: bicycles only



Fire hydrant



Existing signalized intersection

Flexpost

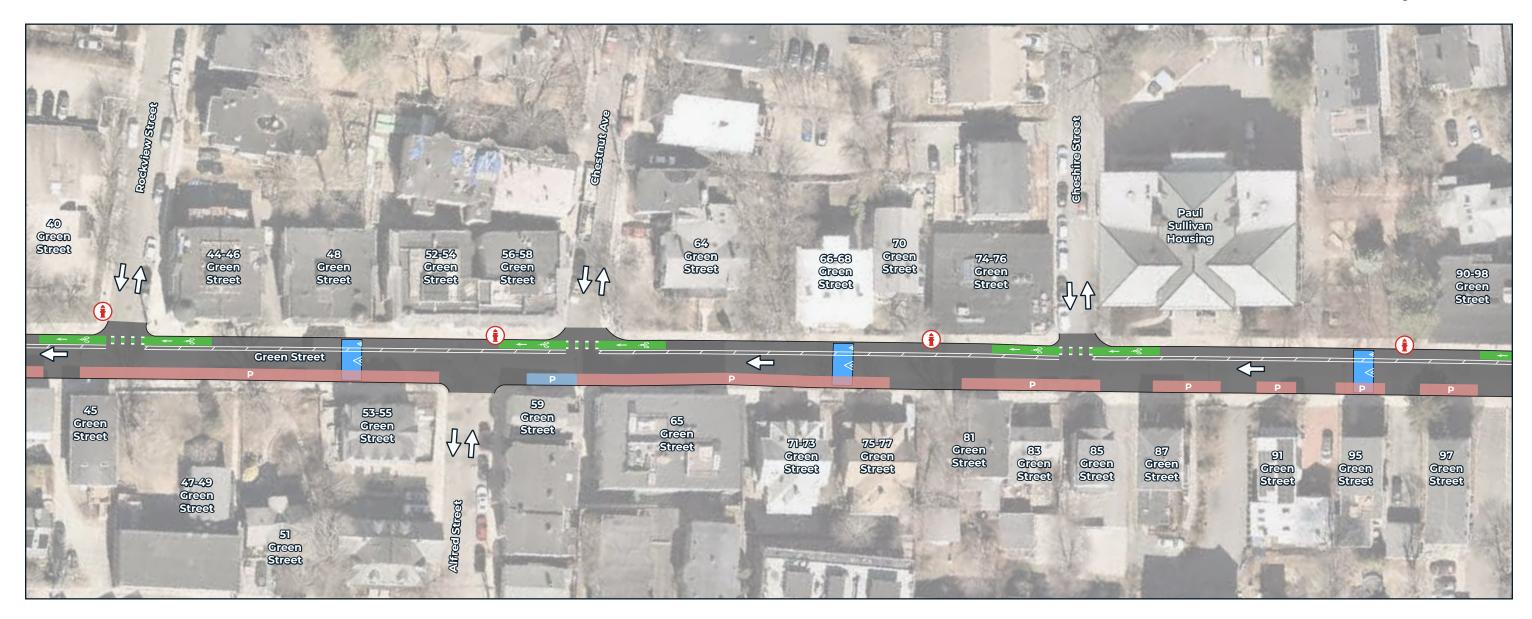
Page 3 of 5

GREEN STREET BETTER BIKE LANE

CITY of BOSTON Transportation

Design plans for pavement markings, speed humps, and parking

Published August 29, 2023



ABOUT THIS DOCUMENT

This is an illustration of our design plans for Green Street, Seaverns Avenue, and Gordon Street. Details are still subject to change. This is for informational and discussion purposes only. It is not drawn to scale and is not meant for construction.

For more information, visit <u>boston.gov/green-seaverns</u>. Share your feedback via email: <u>better-bike-lanes@boston.gov</u>.

PARKING & CURB REGULATIONS

No changes are planned in the area shown above. Parking locations are approximate. Stopping is not allowed outside of color-shaded areas.

Р

2 hour parking Mon-Fri 8a - 6p

P

Resident permit parking Mon-Fri 8a - 6p

LEGEND



Planned speed hump



Direction of travel: all vehicles



Direction of travel: bicycles only



Fire hydrant



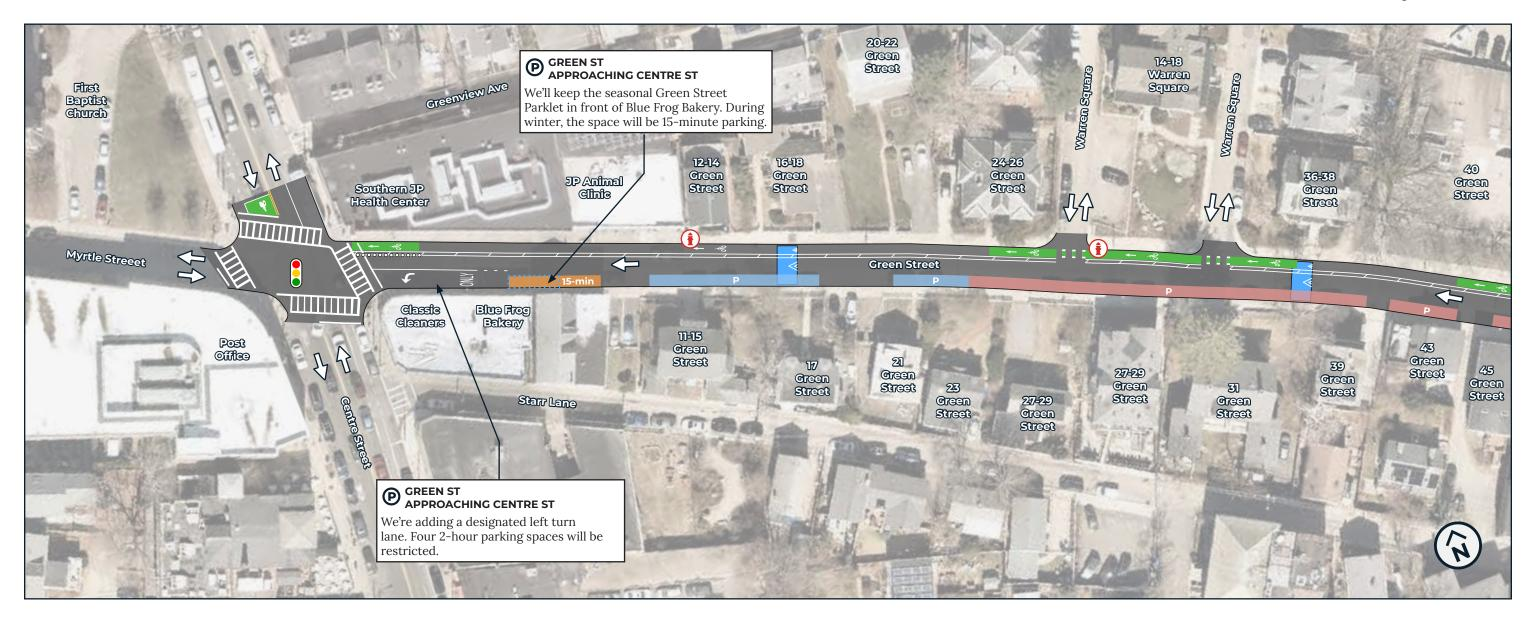
Existing signalized intersection

GREEN STREET BETTER BIKE LANE

CITY of BOSTON Transportation

Published August 29, 2023

Design plans for pavement markings, speed humps, and parking



ABOUT THIS DOCUMENT

This is an illustration of our design plans for Green Street, Seaverns Avenue, and Gordon Street. Details are still subject to change. This is for informational and discussion purposes only. It is not drawn to scale and is not meant for construction.

For more information, visit <u>boston.gov/green-seaverns</u>. Share your feedback via email: <u>better-bike-lanes@boston.gov</u>.

PARKING & CURB REGULATIONS

Parking locations shown above are approximate and may be subject to change. Stopping is not allowed outside of color-shaded areas.

15-min 15-minute parking

2 hour parking Mon-Fri 8a - 6p

P Resident permit parking Mon-Fri 8a - 6p

LEGEND



Planned speed hump



Direction of travel: all vehicles

Direction of travel: bicycles only



Fire hydrant



Existing signalized intersection

Flexpost