ELLIS ELEMENTARY SCHOOL PROJECT FILE NO.

PRELIMINARY RIGHT OF WAY **TITLE SHEET & INDEX**

BOSTON

MASSACHUSETTS DEPARTMENT OF TRANSPORTATION HIGHWAY DIVISION

PLAN AND PROFILE OF

ELLIS ELEMENTARY SAFE ROUTES TO SCHOOL

IN THE CITY OF

BOSTON SUFFOLK COUNTY

PRELIMINARY RIGHT OF WAY PLANS

INDEX

SHEET NO. DESCRIPTION

TITLE SHEET & INDEX

LEGEND, ABBREVIATIONS AND PROJECT DESCRIPTION

TYPICAL SECTIONS

PARCEL SUMMARY SHEETS

LOCATION PLAN

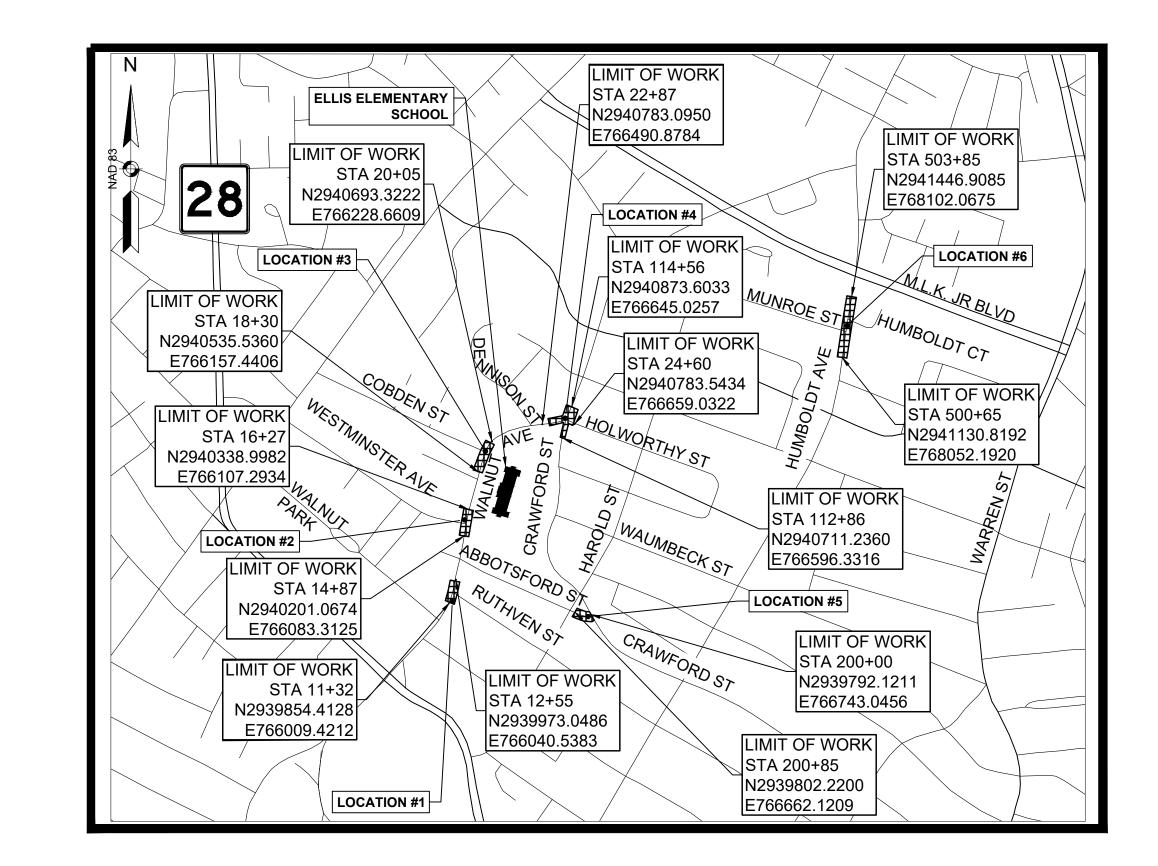
PROPERTY PLANS

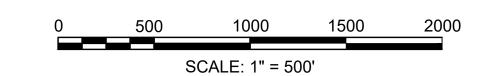
THE LAYOUT LINES, AS REPRESENTED ON THE PRELIMINARY RIGHT OF WAY PLANS, ARE BASED UPON AN INSTRUMENT SURVEY THAT MEETS 250 CMR 6.00 AND ARE SUITABLE TO BE USED FOR A RECORDABLE PLAN, AND MEET THE STANDARDS SET FORTH IN BOTH 250 CMR 6.01 AND 6.02.



BASE MAP NOTES

- 1. THE SURVEY BASE PLAN WAS PREPARED BY GREENMAN-PEDERSEN, INC. IN NOVEMBER, 2020 AND SUPPLEMENTED IN AUGUST 2022.
- 2. THE MOST RECENT SITE VISIT WAS COMPLETED IN APRIL, 2022 TO VERIFY THAT THE EXISTING CONDITIONS SHOWN ON THE PLAN ARE THE CURRENT CONDITIONS IN THE FIELD.
- 3. THE LAYOUT AND PROPERTY LINES SUBMITTED ON THE PLAN WERE CERTIFIED BY JEFFREY P. BRADFORD, A PLS IN DIRECT CHARGE AND SUPERVISION OF THE SURVEY BASEMAP.
- 4. THE OWNERS HAVE BEEN CHECKED AND UPDATED AS OF JANUARY, 2023, PER REGISTRY OF DEEDS.
- 5. THE PREQUALIFIED SURVEYOR UNDER THE S3 CATEGORY IS PARTICIPATING IN THE DEVELOPMENT OF THE ROW PLANS. GREENMAN-PEDERSEN, INC. HAS VERIFIED HIGHWAY LAYOUT BASELINES AND SIDELINES, VERIFIED MUNICIPAL LAYOUTS, VERIFIED THAT ABUTTERS PROPERTY LINES ARE CREATED BASED ON RECORD DEEDS AND PLANS, VERIFIED CURRENT ABUTTERS OWNERSHIP INFORMATION, VERIFIED EXISTING PERMANENT EASEMENTS, AND VERIFIED ANY OTHER ELEMENTS IN THE SURVEY BASE PLAN THAT AFFECTS DISPOSITIONS AND LAND ACQUISITIONS.





LENGTH OF PROJECT (WALNUT AVENUE) = 611.00 FEET = 0.116 MILES LENGTH OF PROJECT (CRAWFORD STREET) = 285.00 FEET = 0.054 MILES LENGTH OF PROJECT (ABBOTSFORD STREET) = 85.00 FEET = 0.016 MILES LENGTH OF PROJECT (HUMBOLDT AVENUE) = 320.00 FEET = 0.061 MILES

	REVISED 25% SUBMISSION	
	NEW PARCELS: TE-9, TE-10, TE-11, TE-12, TE-13, TE-14, TE-15, TE-16, TE-17, TE-18	
	ALTERED PARCELS: 9-C, 10-C, 14-C, 15-C, TE-1 TE-2, TE-4, TE-6	
02-23-2023	DELETED PARCELS: 1-C, 3-C, 4-C, 7-C, 11-C, 12-C, 13-C, 16-C, TE-3, TE-5	1
03-15-2022	25% SUBMISSION	0
DATE	DESCRIPTION	REV#



APPROVED

282 Merrimack St

| 311 Main Street 508-868-5104

| 169 Ocean Blvd PO Box 249 Worcester, MA 01608 | Hampton, NH 03842 603-601-8154

www.TheEngineeringCorp.com

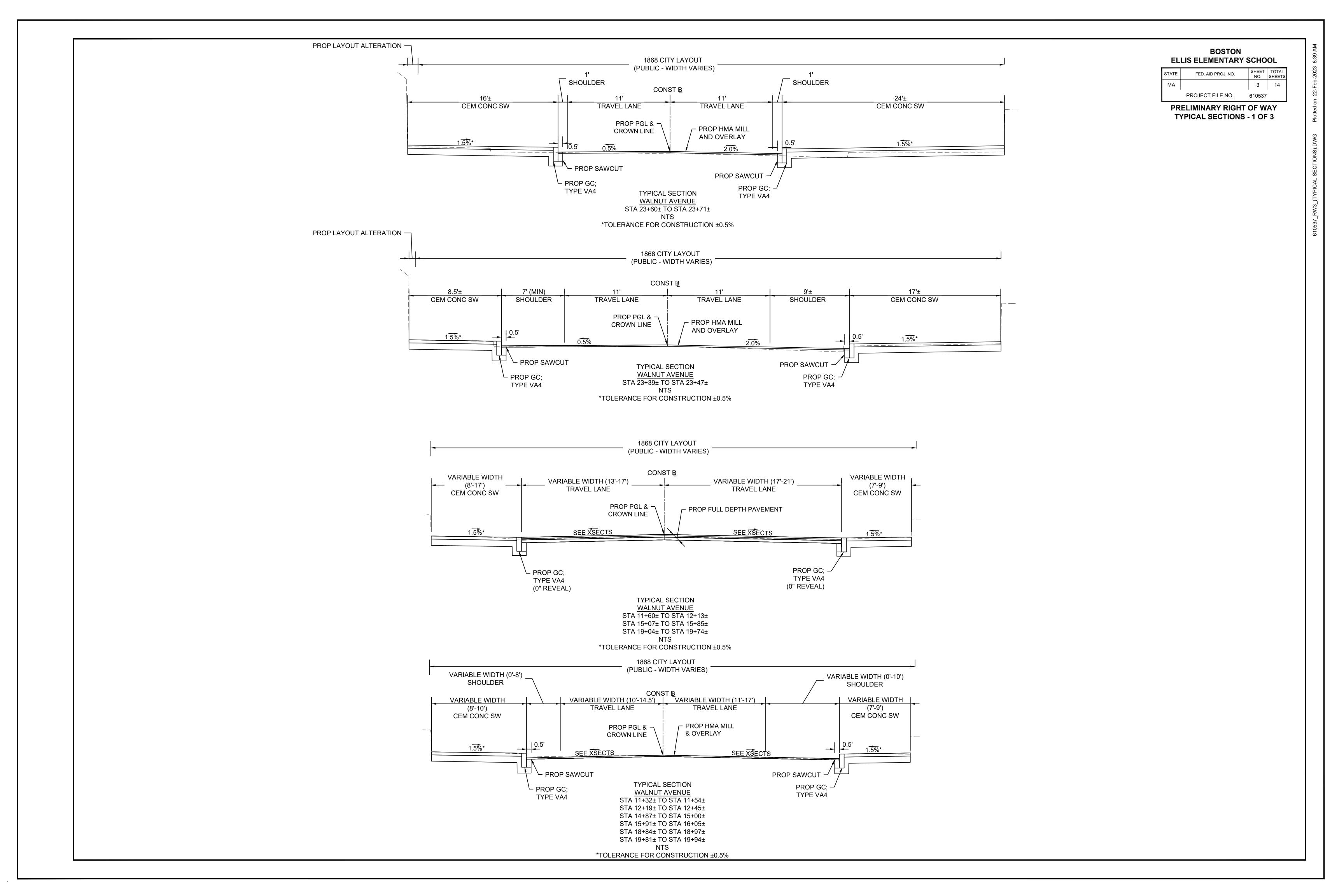
CHIEF ENGINEER

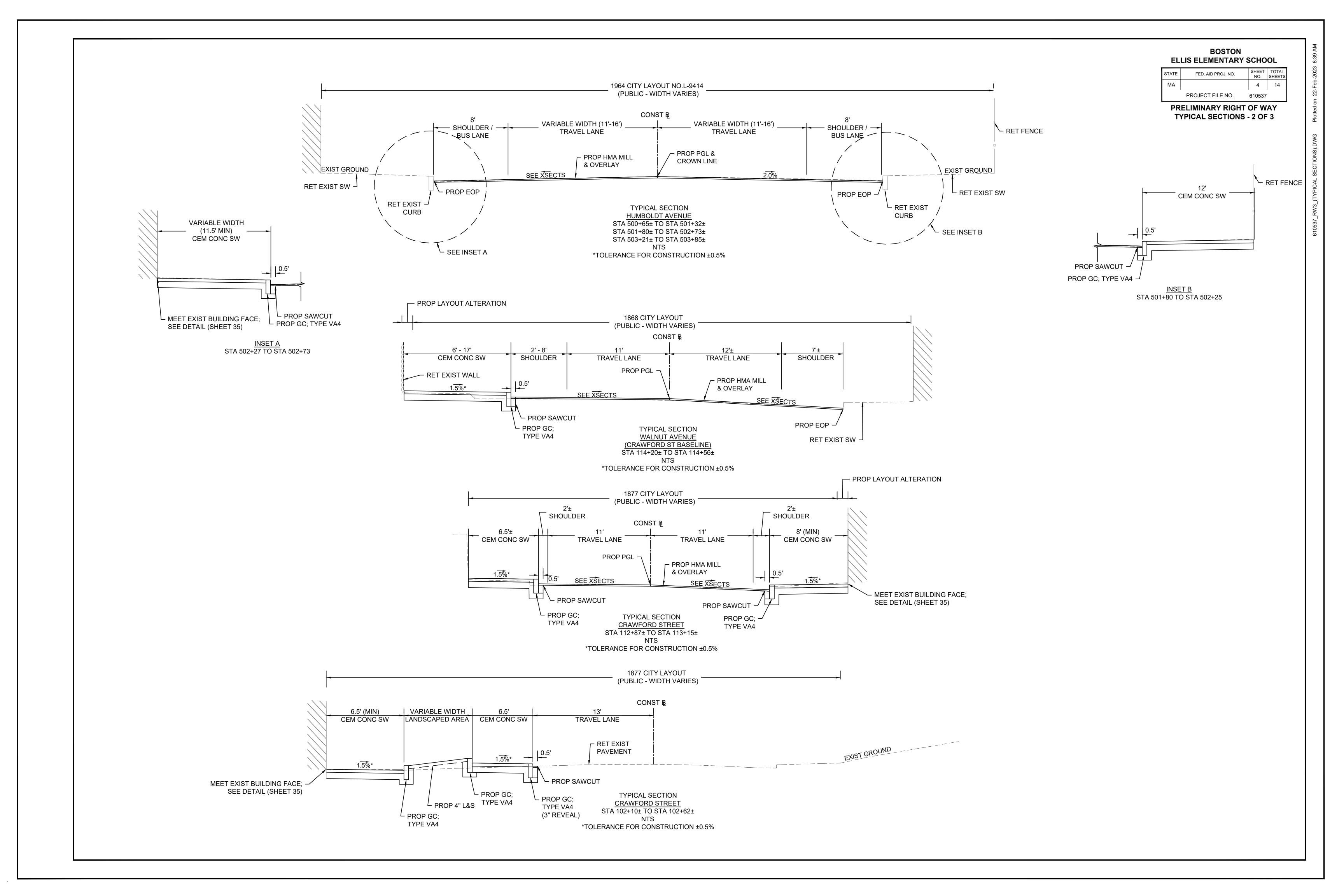
DATE

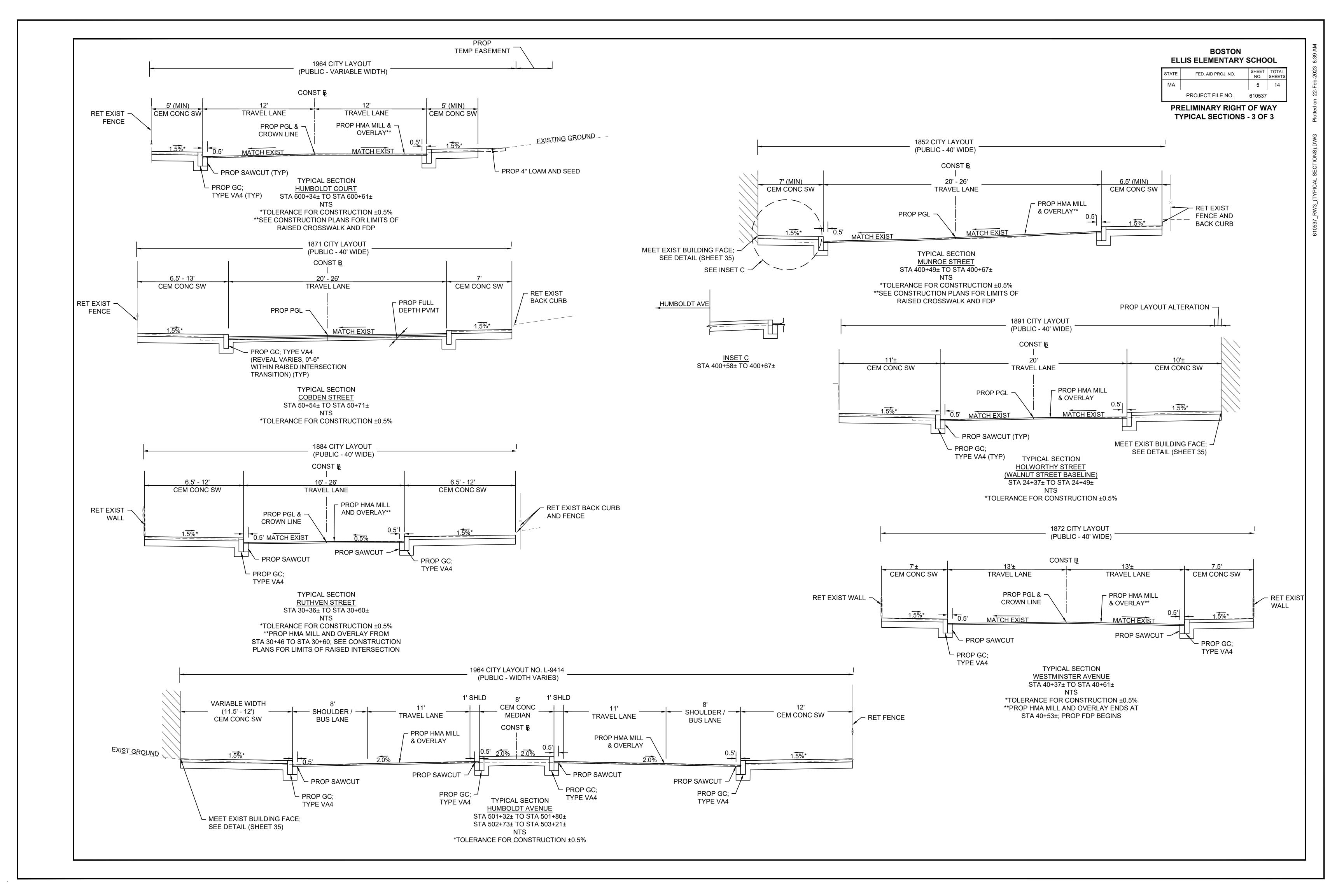
GENERAL SYM	IBOLS		TRAFFIC SY	MBOLS					BOSTON ELLIS ELEMENTARY SCHOOL
<u>EXISTING</u>	PROPOSED	DESCRIPTION	EXISTING	PROPOSED					STATE FED. AID PROJ. NO. SHEET TOTAL NO. SHEETS
<u> </u>	JB	JERSEY BARRIER							MA 2 14
⊞⊕⊞св	CB/G	GI CATCH BASIN OR GUTTER INLET		\boxtimes	CONTROLLER CABINET, FOUNDATION				PROJECT FILE NO. 610537
	(D) CBCI/GI	ICI CATCH BASIN OR GUTTER INLET W/ CURB INLET	\bowtie	\bowtie	CONTROLLER CABINET, FOUNDATION, CONC. PAD				PRELIMINARY RIGHT OF WAY
		FLAG POLE	w		MAST ARM FOUNDATION (SCALE OF BLOCK = DIAMETER IN INCHES)				LEGEND, ABBREVIATIONS AND
© GP □ MB	☐ GP □ MB	GAS PUMP MAIL BOX			MAST ARM (LENGTH NOTED)				PROJECT DESCRIPTION
		POST SQUARE	₩	•	EMERGENCY PREEMPTION CONFIRMATION STROBE LIGHT				
0	0	POST CIRCULAR	+>	+>	VEHICULAR SIGNAL HEAD				
⊕ WELL	⊕ WELL	WELL	- -	-0	PEDESTRIAN SIGNAL HEAD	ABBREVIA	TIONS	ABBREVI	ATIONS (cont.)
□ EHH	□ EHH O	ELECTRIC HANDHOLE FENCE GATE POST				<u>GENERAL</u>		<u>GENERAL</u>	
o GG	o GG	GAS GATE	7	٦	MAST ARM OR TS POLE MOUNTED SIGN	AADT	ANNUAL AVERAGE DAILY TRAFFIC	MHB	MASSACHUSETTS HIGHWAY BOUND
BHL #	BHL#	BORING HOLE	~	-	EMERGENCY PRE-EMPTION RECEIVER	ABAN ADJ	ABANDON ADJUST	MIN NIC	MINIMUM NOT IN CONTRACT
→ MW #	ф мw #	MONITORING WELL	‡	*	EMERGENCY PRE-EMPTION CONFIRMATION STROBE	APPROX.	APPROXIMATE	NO.	NUMBER
■ TP #	■ TP#	TEST PIT	•	•	PEDESTRIAN PUSH BUTTON	A.C.	ASPHALT CONCRETE	PC	POINT OF CURVATURE
<i>☆</i>	Ф Ж	HYDRANT LIGHT POLE		- 1111 1	YAGI ANTENNA	ACCM PIPE	ASPHALT COATED CORRUGATED METAL PIPE		POINT OF COMPOUND CURVATURE
□ CO.BD.	7 N	COUNTY BOUND			BICYCLE WIRE LOOP DETECTOR (SIZE AS NOTED)	ALT BIT.	ALTERATION BITUMINOUS	P.G.L. Pl	PROFILE GRADE LINE POINT OF INTERSECTION
		GPS POINT			WIRE LOOP DETECTOR (SIZE AND TYPE NOTED)	BC	BOTTOM OF CURB	POC	POINT ON CURVE
©	©	CABLE MANHOLE			TRAFFIC SIGN (1 POST)	BD.	BOUND	POT	POINT ON TANGENT
(b) (F)	(<u>0</u>)	DRAINAGE MANHOLE ELECTRIC MANHOLE				BL	BASELINE	PRC PROJ	POINT OF REVERSE CURVATURE PROJECT
©	<u> </u>	GAS MANHOLE	00	• •	TRAFFIC SIGN (2 POST)	BLDG BM	BUILDING BENCHMARK	PROJ PROP	PROJECT
M	M	MISC MANHOLE			PULL BOX 12"x12" (OR AS NOTED)	BO	BY OTHERS	PSB	PLANTABLE SOIL BORROW
<u>(S)</u>	<u>s</u>	SEWER MANHOLE		-	ELECTRIC HANDHOLE 12"x24" (OR AS NOTED)	BOS	BOTTOM OF SLOPE	PT	POINT OF TANGENCY
(T) (W)	① W	TELEPHONE MANHOLE WATER MANHOLE			TRAFFIC SIGNAL CONDUIT	BR.	BRIDGE CATCH BASIN	PVC PVI	POINT OF VERTICAL CURVATURE POINT OF VERTICAL INTERSECTION
w) ■ MHB	w ■ MHB	MASSACHUSETTS HIGHWAY BOUND	<+0+D	< + 	RECTANGULAR RAPID FLASHING BEACON (RRFB)	CB CBCI	CATCH BASIN CATCH BASIN WITH CURB INLET	PVI PVT	POINT OF VERTICAL INTERSECTION POINT OF VERTICAL TANGENCY
- MON	2	MONUMENT		. •		CC	CEMENT CONCRETE	PVMT	PAVEMENT
□ SB		STONE BOUND				CCM	CEMENT CONCRETE MASONRY	PWW	PAVED WATERWAY
■ TB		TOWN OR CITY BOUND TRAVERSE OR TRIANGULATION STATION				CEM	CEMENT	R R&D	RADIUS OF CURVATURE REMOVE AND DISPOSE
⊸ TPL or GUY	-> TPL or GUY					CI CIP	CURB INLET CAST IRON PIPE	RCP	REINFORCED CONCRETE PIPE
o HTP	11 2 31 331	TRANSMISSION POLE				CLF	CHAIN LINK FENCE	RD	ROAD
-∳- UFB	ے۔ UFB	UTILITY POLE W/ FIREBOX				CL	CENTERLINE	RDWY	ROADWAY
-∳- UPDL	-∳- UPDL	UTILITY POLE WITH DOUBLE LIGHT	D 4 \ / E 4 E 4 I T 4			CMP	CORRUGATED METAL PIPE	REM RET	REMOVE RETAIN
-&- ULT -o- UPL	-&- ULT -∽- UPL	UTILITY POLE W / 1 LIGHT UTILITY POLE	PAVEMENT N	IARKINGS S	YMBOLS	CSP CO.	CORRUGATED STEEL PIPE COUNTY	RET WALL	RETAINING WALL
©	O OFE	BUSH	EXISTING	PROP	OSED DESCRIPTION	CONC	CONCRETE	ROW	RIGHT OF WAY
•SIZE & TYPE		TREE	4	←	PAVEMENT ARROW - WHITE	CONT	CONTINUOUS	RR RRFB	RAILROAD RECTANGULAR RAPID FLASHING BEACON
0		STUMP	UNIA	∩N.	LEGEND "ONLY" - WHITE	CONST	CONSTRUCTION	R&R	RECTANGULAR RAPID FLASHING BEACON REMOVE AND RESET
∘ WG	• WG	SWAMP / MARSH WATER GATE	VIILI	VIV		CR GR DHV	CROWN GRADE DESIGN HOURLY VOLUME	R&S	REMOVE AND STACK
• WSO	• WSO	WATER SHUTOFF/CURB STOP		—		DI	DROP INLET	RT	RIGHT
• PM	• PM	PARKING METER	(48)	《 本	SHARROW	DIA	DIAMETER	SB SHLD	STONE BOUND
		— OVERHEAD CABLE/WIRE		SI	STOP LINE	DIP	DUCTILE IRON PIPE	SMH	SHOULDER SEWER MANHOLE
		— CURBING — CONTOURS (ON-THE-GROUND SURVEY DATA)			W CROSSWALK	DND DW	DO NOT DUMP STEADY DON'T WALK - PORTLAND ORANGE	ST	STREET
		— CONTOURS (PHOTOGRAMMETRIC DATA)		SW	SOLID WHITE LINE	DWY	DRIVEWAY	STA	STATION
		— UNDERGROUND DRAIN PIPE (DOUBLE LINE 24 INCH AND OVER)		SY		ECC	ECCENTRIC	SSD SHLO	STOPPING SIGHT DISTANCE STATE HIGHWAY LAYOUT LINE
		— UNDERGROUND ELECTRIC DUCT (DOUBLE LINE 24 INCH AND OVER)		BW		ELEV (or EL.)		SW	SIDEWALK
		— UNDERGROUND GAS MAIN (DOUBLE LINE 24 INCH AND OVER) — UNDERGROUND SEWER MAIN (DOUBLE LINE 24 INCH AND OVER)				EMB EOP	EMBANKMENT EDGE OF PAVEMENT	Т	TANGENT DISTANCE OF CURVE/TRUCK %
		— UNDERGROUND TELEPHONE DUCT (DOUBLE LINE 24 INCH AND OVER)		BY		EXIST (or EX)		TAN	TANGENT
		— UNDERGROUND WATER MAIN (DOUBLE LINE 24 INCH AND OVER)			'L 6" DOTTED WHITE LINE (3' LINE W/ 9' GAP)	EXC	EXCAVATION	TEMP TC	TEMPORARY TOP OF CURB
		> BALANCED STONE WALL		<u> DYI</u>	L 6" DOTTED YELLOW LINE (3' LINE W/ 9' GAP)	F&C	FRAME AND COVER	TOS	TOP OF SLOPE
		— GUARD RAIL - STEEL POSTS		<u>DWL</u>	Ex 6" DOTTED WHITE LINE EXTENSION (2' LINE W/ 6' GAP)	F&G FDN.	FRAME AND GRATE FOUNDATION	TYP	TYPICAL
		— GUARD RAIL - WOOD POSTS — CHAIN LINK OR METAL FENCE		– <u>DYLI</u>	Ex 6" DOTTED YELLOW LINE EXTENSION (2' LINE W/ 6' GAP)	FLDSTN	FIELDSTONE	UP VAB	UTILITY POLE
				DBW		GAR	GARAGE	VAR VERT	VARIES VERTICAL
		SEDIMENT CONTROL BARRIER		DBY		GC CD	GRANITE CURB	VC	VERTICAL CURVE
						GD GG	GROUND GAS GATE	WCR	WHEEL CHAIR RAMP
		— EDGE OF PAVEMENT SAWCUT LINE	· · · · · · · · · · · · · · · · · · ·	CT DESCRIPTION		GI	GUTTER INLET	WG WIP	WATER GATE WROLIGHT IRON PIPE
		— TOP OR BOTTOM OF SLOPE			ROUTES TO SCHOOL PROJECT INCLUDES PEDESTRIAN AND TRAFFIC CALMING X ISOLATED INTERSECTIONS IN THE VICINITY OF THE DAVID A. ELLIS ELEMENTARY SCHOOL.	GIP	GALVANIZED IRON PIPE	WIP WM	WROUGHT IRON PIPE WATER METER/WATER MAIN
			IIVIFROV	LIVILIVIO AI OI/	A TOOLATED HATEINOLOTIONAL HA THE VIONALLE OF THE DAVID A. ELLIG ELEMENTARY SUNDUL.	GRAN	GRANITE	X-SECT	CROSS SECTION
		BANK OF RIVER OR STREAM			OVEMENTS INCLUDE THE CONSTRUCTION OF RAISED INTERSECTIONS ALONG WALNUT AVE	GRAV GRD	GRAVEL GUARD		
		BORDER OF WETLAND		•	WESTMINSTER AVENUE, AND COBDEN STREET. THE WORK AT THESE INTERSECTIONS ALSO RECONSTRUCTION, ADA/AAB COMPLIANT LEVEL LANDINGS AND CROSSINGS, MUTCD	HDW	HEADWALL		
		100 FT WETLAND BUFFER 200 FT RIVERFRONT BUFFER			AND STRIPING, AND MINOR DRAINAGE IMPROVEMENTS.	HMA	HOT MIX ASPHALT		
		STATE HIGHWAY LAYOUT	THE PR	OPOSED IMPRO	OVEMENTS AT THE INTERSECTION OF WALNUT AVE AND CRAWFORD STREET INCLUDE THE	HOR	HORIZONTAL		
		TOWN OR CITY LAYOUT	CONST	RUCTION OF CL	JRB BUMPOUTS, SIDEWALK RECONSTRUCTION, ADA/AAB COMPLIANT PEDESTRIAN CURB	HYD INV	HYDRANT INVERT		
		— COUNTY LAYOUT — RAILROAD SIDELINE			GS, MUTCD COMPLIANT SIGNAGE AND STRIPING, AND MINOR DRAINAGE IE PROPOSED IMPROVEMENTS AT THE INTERSECTION OF ABBOTSFORD STREET AND	JCT	JUNCTION		
		TOWN OR CITY BOUNDARY LINE	CRAWF	ORD ROAD INC	LUDE THE CONSTRUCTION OF A CURB BUMPOUT TO REALIGN THE INTERSECTION AND	L	LENGTH OF CURVE		
P		PROPERTY LINE OR APPROXIMATE PROPERTY LINE			CROSSING DISTANCES. THE PROPOSED WORK ALSO INCLUDES SIDEWALK	LB 	LEACH BASIN		
		— EASEMENT		STRUCTION, AL CAPED AREA.	DA/AAB COMPLIANT PEDESTRIAN CURB RAMPS AND THE CONSTRUCTION OF A NEW	LL LO	LEVEL LANDING LAYOUT		
					OVERACNITO ALONO LIUNADOLDI AVE ATRAUNDOS OTDESTANDA UNIDOS DE CONTRACTORIO.	LOG	LIMIT OF GRADING		
					OVEMENTS ALONG HUMBOLDT AVE AT MUNROE STREET AND HUMBOLDT COURT INCLUDE OF MEDIAN ISLANDS WITH PEDESTRIAN REFUGES. AND THE CONSTRUCTION OF RAISED	LP	LIGHT POLE		
			CROSS	WALKS ON MUN	NROE STREET AND HUMBOLDT COURT. THE PROPOSED WORK ALSO INCLUDES SIDEWALK	L&S	LOAM AND SEED		
			RECON: STRIPIN	,	DA/AAB COMPLIANT PEDESTRIAN CURB RAMPS AND MUTCD COMPLIANT SIGNAGE AND	L I MAX	LEFT MAXIMUM		
			O I I di			MB	MAILBOX		
						MH	MANHOLE		

MH

MANHOLE







BOSTON
ELLIS ELEMENTARY SCHOOL
STATE FED. AID PROJ. NO. SHEET TOTAL NO. SHEETS

STATE	FED. AID PROJ. NO.	SHEET NO.	TOTAL SHEETS
MA		6	14
	PROJECT FILE NO.	610537	

PRELIMINARY RIGHT OF WAY
PARCEL SUMMARY SHEETS - 1 OF 2
. / (= 2 = 0 = 1

PARCEL PLAN				TITLE RE	FERENCE				AREA	S.F. +/-)			TOTAL	FRONTAGE			LAND									
PARCEL NO.	SHEET NO.	TITLEHOLDER	TITLEHOLDER	TITLEHOLDER	TITLEHOLDER	TITLEHOLDER	TITLEHOLDER	TITLEHOLDER	TITLEHOLDER	TITLEHOLDER	TITLEHOLDER	DEED	PAGE	LCC	CERT	TA	KEN	EASE	MENT	TOTAL	REMAINING	PROPERTY AREA	ON ROW PLAN	PROPERTY ADDRESS	REMARKS	RESTRICTION FROM THE
	NO.		воок	NO.	NO.	NO.	CITY	STATE	TYPE	AREA	TAKEN	REMAINING	(S.F.)	(FT.)			DEED									
2-C	9	CAROL I. SILVA	7588	43			57				57	5,805	5,862	143	346 WALNUT AVENUE	SIDEWALK										
5-C	9	WILSHIRE WESTMINSTER LLC	60258	8			3				3	120,539	120,542	830	30-108 WESTMINSTER AVENUE	SIDEWALK										
6-C	10	ALTON L. JOHNSON AND DOROTHY L. JOHNSON	8027	562			21				21	10,232	10,253	195	297-297A WALNUT AVENUE	SIDEWALK										
TE-4	10	ALTON L. JOHNSON AND DOROTHY L. JOHNSON	8027	562					TEMP	78						ACCESS FOR SIDEWALK RECONSTRUCTION										
8-C	11	CITY OF BOSTON (CITY COUNCIL)	15409	105			11				11	6,624	6,635	57	275 WALNUT AVENUE	SIDEWALK										
TE-7	14	CITY OF BOSTON (CITY COUNCIL)	8917	302					TEMP	181				26	61 HUMBOLDT AVENUE	GRADING (MAX 3:1), LOAM & SEED										
TE-8	14	CITY OF BOSTON (CITY COUNCIL)	8917	302					TEMP	178				26	63 HUMBOLDT AVENUE	GRADING (MAX 3:1), LOAM & SEED										
		,																								
9-C	11 & 12	WILLIAM F. PRIDGEN AND WILLIAM B. PRIDGEN	28682	306			41				41	8,194	8,235	61	273 WALNUT AVENUE	SIDEWALK										
							41		TEMP	46	41	0,104	0,200	01	273 WALNOT AVENUE											
TE-13	11 & 12	WILLIAM F. PRIDGEN AND WILLIAM B. PRIDGEN	28682	306					TEMP	16						CEMENT CONCRETE WALK RECONSTRUCTION										
10-C	11	CITY OF BOSTON (SCHOOL DEPARTMENT)	4274	309			28				28	39,099	39,127	552	HARRISHOF STREET	SIDEWALK										
TE-14	11 & 12	CITY OF BOSTON (SCHOOL DEPARTMENT)	4274	309					TEMP	1						CEMENT CONCRETE WALK RECONSTRUCTION										
14-C	11 & 12	163-165 CRAWFORD STREET REALTY TRUST	38665	143			68				68	8,666	8,734	195	163-165 CRAWFORD STREET	SIDEWALK AND CURB RAMP										
TE-15	11 & 12	163-165 CRAWFORD STREET REALTY TRUST	38665	143					TEMP	18						SIDEWALK AND WALK RECONSTRUCTION										
TE-16	11 & 12	163-165 CRAWFORD STREET REALTY TRUST	38665	143					TEMP	19						SIDEWALK AND WALK RECONSTRUCTION										
TE-17	11 & 12	163-165 CRAWFORD STREET REALTY TRUST	38665	143					TEMP	21						SIDEWALK AND WALK RECONSTRUCTION										
TE-18	11 & 12	163-165 CRAWFORD STREET REALTY TRUST	38665	143					TEMP	36						SIDEWALK AND WALK RECONSTRUCTION										
15-C	14	MALIK AND ELVA LEE ABDAL-KHALLAQ, LLC	52632	84			14				14	1,284	1,298	82	67 HUMBOLDT AVENUE	SIDEWALK										
TE-11	14	MALIK AND ELVA LEE ABDAL-KHALLAQ, LLC	52632	84					TEMP	13						SIDEWALK AND FRONT WALK RECONSTRUCTION										

PROJECT TOTALS

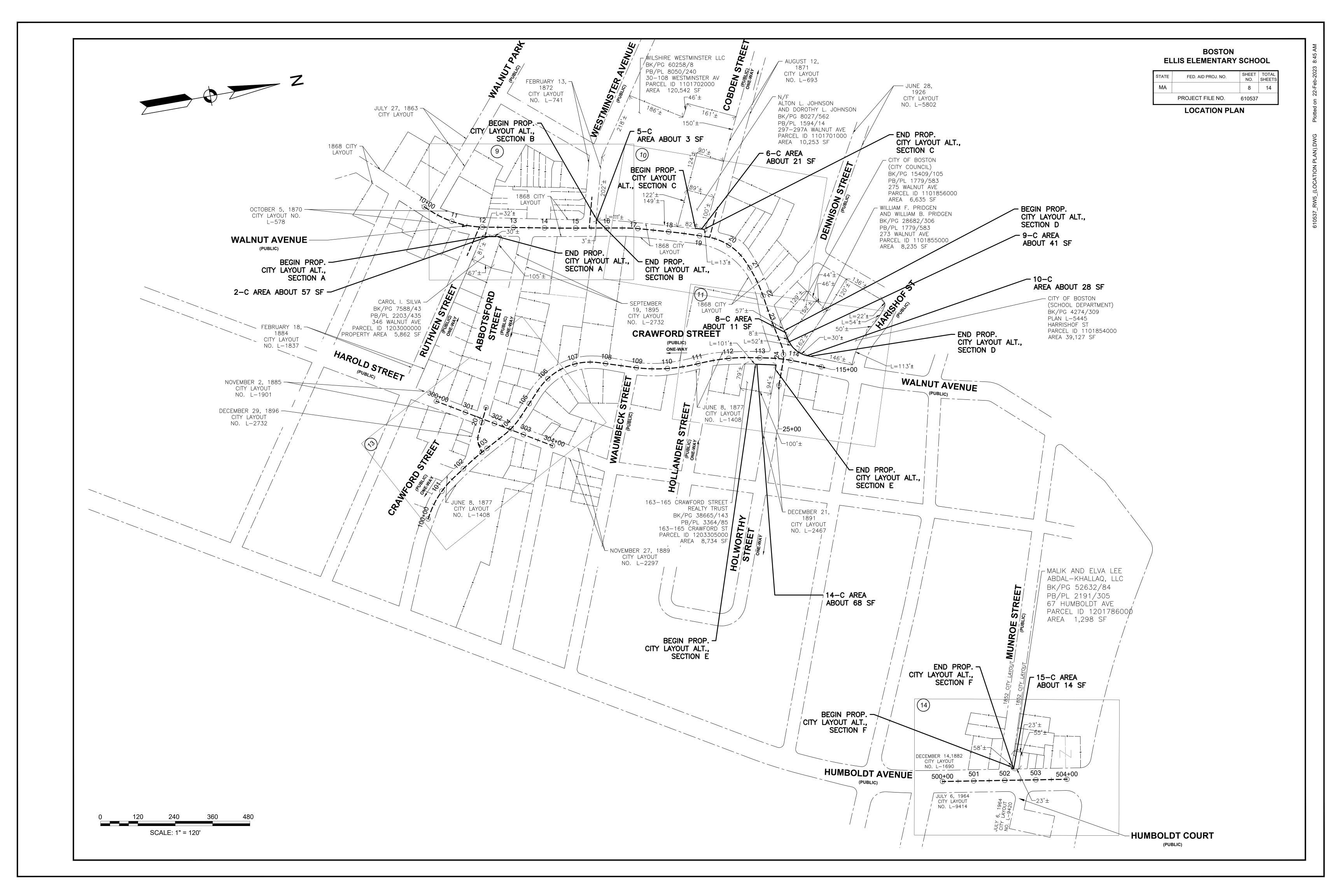
AFFECTED PROPERTIES

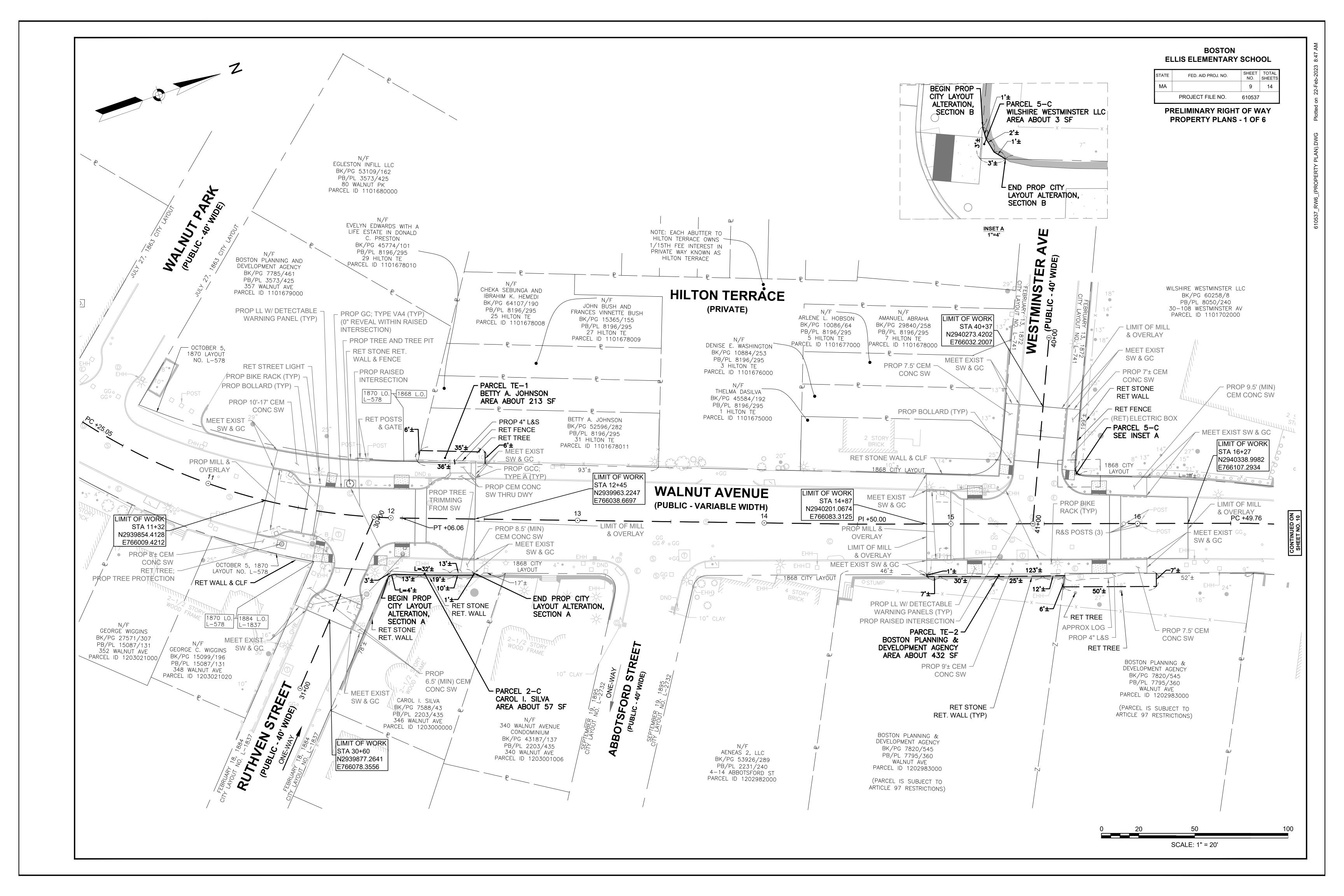
PERMANENT TEMPORARY EASEMENTS

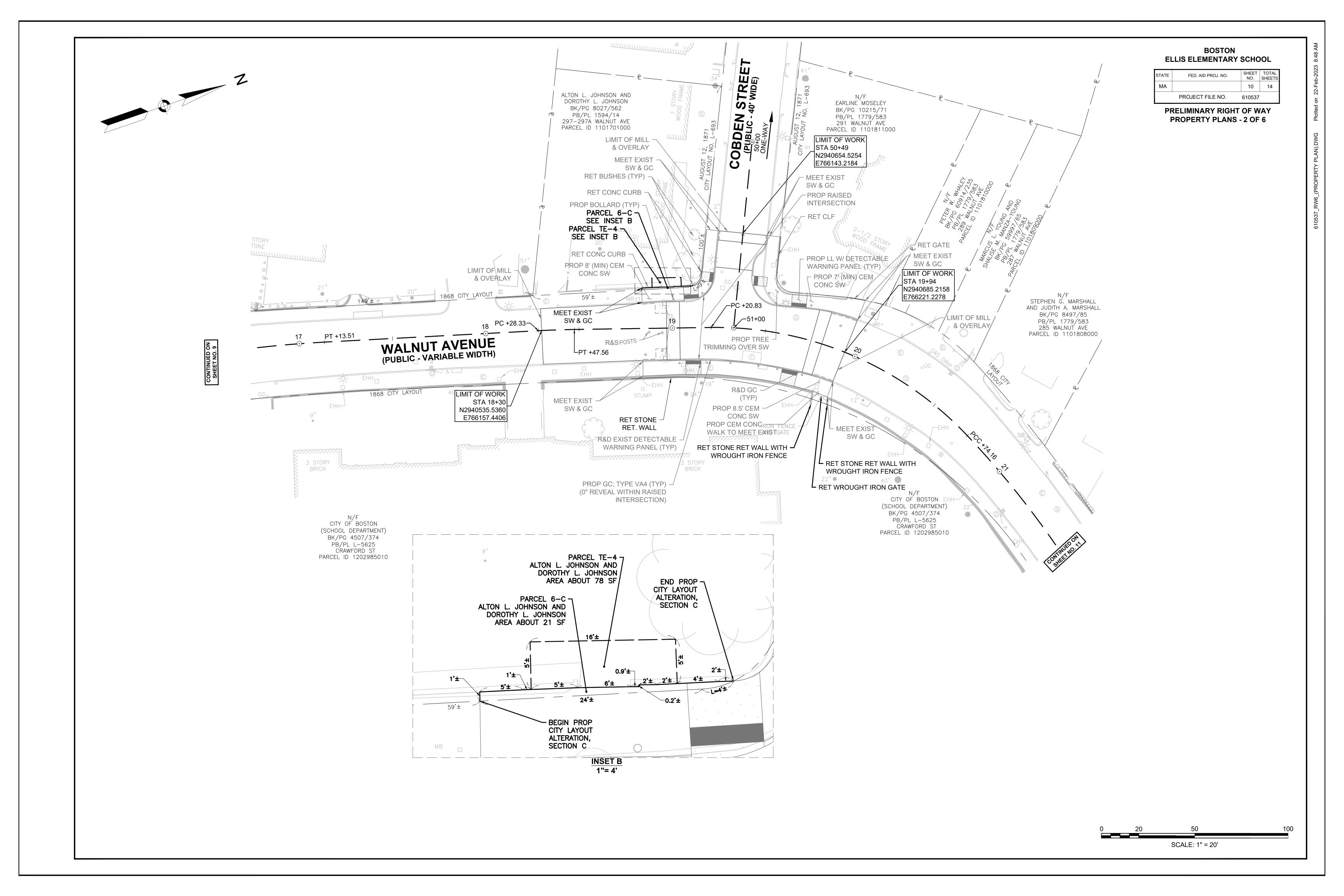
16

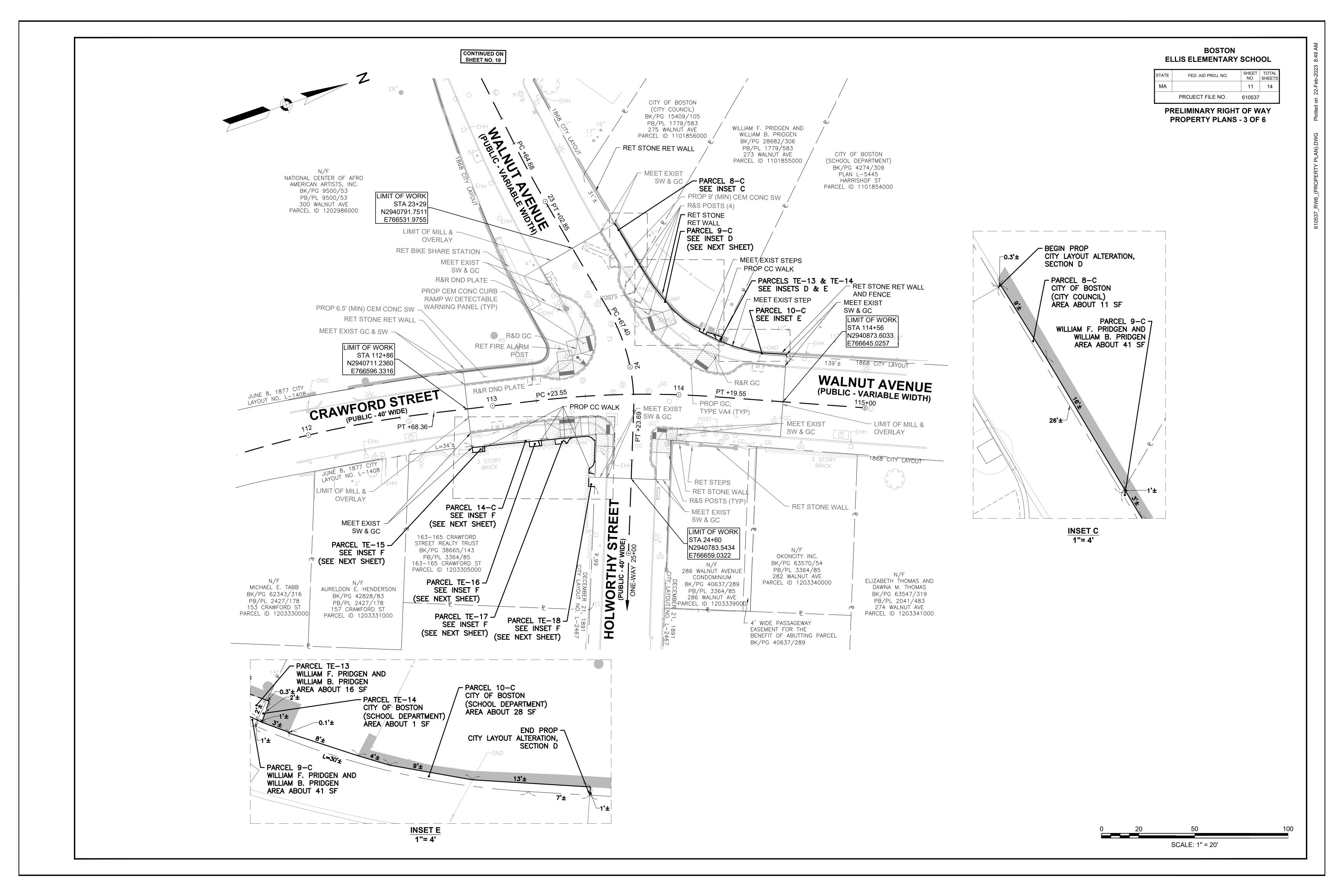
PRELIMINARY RIGHT OF WAY
PARCEL SUMMARY SHEETS - 2 OF 2

	PLAN		TITLE REFERENCE					AREA (S.F. +/-)						FRONTAGE			LAND
PARCEL NO.	SHEET NO.	TITLEHOLDER	DEED	PAGE	LCC	CERT	TA	KEN	EASE	MENT	TOTAL	REMAINING	PROPERTY AREA	ON ROW PLAN	PROPERTY ADDRESS	REMARKS	RESTRICTION FROM THE
	NO.		воок	NO.	NO.	NO.	CITY	STATE	TYPE	AREA	TAKEN	REMAINING	(S.F.)	(FT.)			DEED
TE-1	9	BETTY A. JOHNSON	52596	282					TEMP	213				129	31 HILTON TERRACE	GRADING (MAX 3:1), LOAM & SEED	
TE-2	9	BOSTON PLANNING & DEVELOPMENT AGENCY	7820	545					TEMP	432				221	WALNUT AVENUE	SIDEWALK RECONSTRUCTION	ARTICLE 97
TE-6	14	MARKSDALE GARDENS COOPERATIVE CORPORATION	11231	46					TEMP	486				2,036	40-54 HAZELWOOD COURT	GRADING (MAX 3:1), WALKWAY RECONSTRUCTION	
TE-9	14	71-73 HUMBOLDT AVENUE, LLC	23983	131					TEMP	66				64	71-73 HUMBOLDT AVENUE	GRADING (MAX 3:1), LOAM & SEED	
TE-10	14	IRVING L. FINEMANN	8931	384					TEMP	40				24	59 HUMBOLDT AVENUE	GRADING (MAX 3:1), LOAM & SEED	
TE-12	14	SHARIF A. ABDAL-KHALLAQ	10126	242					TEMP	48				27	65 HUMBOLDT AVENUE	SIDEWALK AND FRONT WALK RECONSTRUCTION	









PARCEL TE-14 CITY OF BOSTON

(SCHOOL DEPARTMENT)
AREA ABOUT 1 SF

PARCEL 10-C TOTAL OF BOSTON

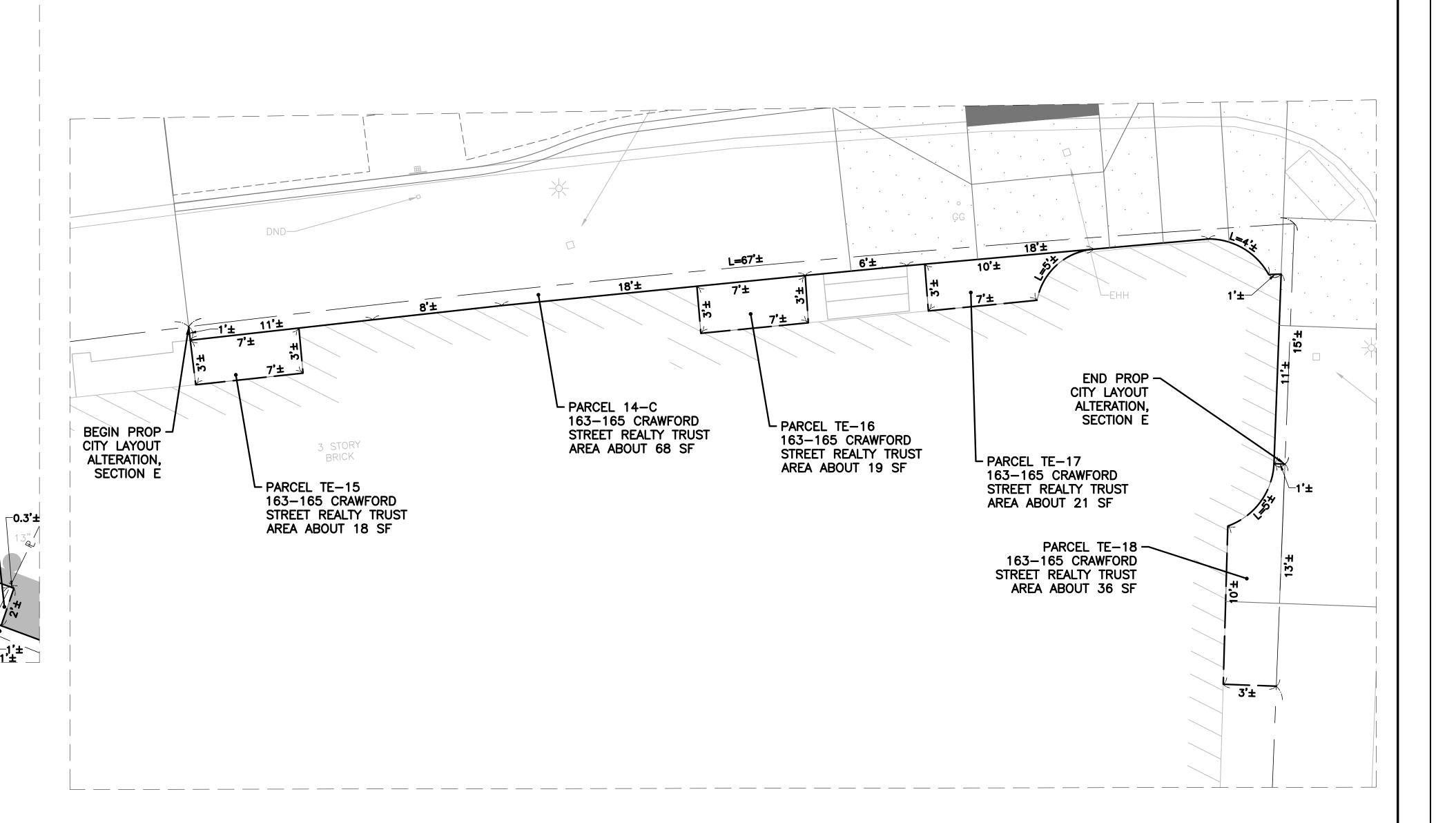
(SCHOOL DEPARTMENT)
AREA ABOUT 28 SF

PARCEL TE-13 -WILLIAM F. PRIDGEN AND WILLIAM B. PRIDGEN AREA ABOUT 16 SF

BOSTON ELLIS ELEMENTARY SCHOOL

TE	FED. AID PROJ. NO.	SHEET NO.	TOTAL SHEETS	
4		12	14	
	PROJECT FILE NO.	610537		

PRELIMINARY RIGHT OF WAY PROPERTY PLANS - 4 OF 6





- PARCEL 8-C CITY OF BOSTON

(CITY COUNCIL)
AREA ABOUT 11 SF

PARCEL 9-C
WILLIAM F. PRIDGEN AND
WILLIAM B. PRIDGEN
AREA ABOUT 41 SF

