

```
*A Street, H.P., Private way, from 33 Fulton
Street to 1406 Hyde Park Avenue.
```

A Street, S.B., Public way, from 347 Congress Street to between 200 and 220 Dorchester Avenue.

1 - 121, 2 - 130	6
	1
	2
	5
	02127
123 - 331, 132 - 330	6
	1
	2
	5
	02210

Abbot Street, Dor., Public way, from 798 Blue Hill Avenue to opposite 214 Harvard Street.

Avenue to opposite 214 Harvaru Street.		
1 - 35	14	
	9	
	4	
	3	
	02124	
2 - 36	14	
	7	
	4	
	3	
	02124	

Abbotsford Street, Rox., Public way, from 108 Crawford Street to 340 Walnut Avenue.

Abby Road, Bri., Public way, from 64 Waverly Street to approximately 275 feet southwesterly.

Aberdeen Street, B.P., Public way, from 857 Beacon Street to approximately 376 feet southeasterly at the M.B.T.A. Railroad.

Acacia Road, W.R., Public way, from Ansonia Road to 2231 Centre Street.

 *Academic Way, Bri., Private way, from North Harvard Street to Science Drive.

Wd

Academy Court, Rox., Public way, from Academy Road to approximately 150 feet northerly.

Academy Road, Rox., Public way, from opposite 1647 Columbus Avenue to approximately 640 feet southeasterly.

Academy Terrace, Rox., Public way, from Academy Road to approximately 150 feet northerly.

Academy Hill Road, Bri., from 344 Wash-ington Street to southwest of William Jackson Avenue.

Public way, from 344 Washington Street to approximately 48 feet southwest of Rushmore Street.

*Private way, from the end of the public way to southwest of William Jackson Avenue.

Acadia Street, S.B., Public way, from 853 East First Street to 832 East Second Street.

```
2
 02127
*Achorn Circle, W.R., Private way, from 53
 South Street to southwesterly.
 19
 9
 6
 2
 02130
Ackley Place, W.R., Public way, from 3275
 Washington Street to approximately 215 feet
northwesterly.
 11
 6
 6
 2
 02130
Acorn Street, B.P., Private way, from 5 West
 Cedar Street to opposite 9 Willow Street.
 3
 8
 02108
*Acton Street, H.P., Private way, from 152
Turtle Pond Parkway to opposite 15 Vernon
Street.
 18
 19
 5
 8
 02136
*Ada Street, W.R., Private way, from 195
 Cummins Highway to 8 Seymour Street.
 19
 10
 5
 6
 02131
Adair Road, Bri., Public way, from 387
Faneuil Street to approximately 528 feet
northeasterly.
 22
 7
 9
 4
 02135
Adams Park, W.R.
Note; see Irving W. Adams Park.
Adams Place, S.B., Private way, from 346 E
Street to northwesterly.
```

```
6
 3
 2
 5
 02127
Adams Street, Chsn., Public way, from
 Lowney Way to 61 Winthrop Street.
     1 - 27, 2 - 12
                                           2
                                           3
                                           1
                                      02129
     14 - 28
                                           2
                                           1
                                           1
                                      02129
Adams Street, Dor., Public way, from 339
 Bowdoin Street at Eaton Square to 500
 Gallivan Boulevard and after an interval,
 from 429 Gallivan Boulevard to the Boston
 and Milton Boundary Line.
     1 - 55
                                         15
                                          3
                                          3
                                          3
                                      02122
     2 - 80
                                         15
                                          4
                                           3
                                           3
                                      02122
     59 - 195, 84 - 208
                                         15
                                           9
                                          3
                                          3
                                      02122
     199 - 241, 224 - 256
                                         15
                                          8
                                          3
                                         3/7
                                      02122
     210 - 222
                                         15
                                           6
                                          3
                                          3
                                      02122
     260 - 396
                                         16
                                          2
                                           3
                                           7
                                      02122
     261 - 377
                                         16
                                          1
                                           3
                                      02122
     379 - 447, 400 - 496
                                          16
                                          5
                                           3
                                          7
                                      02122
     457 - 531
                                         16
                                          4
                                          3
```

Dist PWD Zip

Wd

```
Street
                                          WdPrec Dist PWD Zip
                                                                   Street
*Adirondack Place, Dor., Private way, from
2269 Dorchester Avenue to southwesterly.
 17
 13
 3
 7
 02124
Admiral George Dewey Square, B.P., at the
junction of Atlantic Avenue, Federal Street,
 Purchase Street and Summer Street.
 3
 6
 1
 02210
*Adrian Street, Rox., Private way, from 200
Blue Hill Avenue to 108 Dacia Street.
 1
 7
 3
 02125
Agassiz Park, W.R., Public way, from 48
Burroughs Street to approximately 230 feet
 southwesterly.
 19
 8
 6
 02130
Agassiz Road, B.P., from opposite 60 Fenway
 to opposite 55 Park Drive.
  Note; this is a park road, under the care,
 control and custody of the D.C.R.
 7
 8
 02215
Agawam Street, Dor., Public way, from 77
Neponset Avenue to 30 Train Street.
 16
 5
 3
 02122
Agganis Way, B.P.
Note; see Harry Agganis Way.
*Agnes Avenue, H.P., Private way, from 812
River Street to southerly at the M.B.T.A.
 Railroad.
```

18

```
Agri Street, S.B.
 Note; see Joseph Agri Street
Aguadilla Street, B.P., Public way, from 636
 Tremont Street to 664 Tremont Street.
 1
 2
 02118
Ainsley Street, Dor., Public way, from
 opposite
                   Rosemont
                                 Street
            18
 approximately 323 feet southeasterly at the
 Mary Hemenway Playground.
 16
 7
 3
 02122
Ainsworth Street, W.R., Public way, from
 1562 Centre Street to 57 Tyndale Street.
     1 - 3
                                          20
                                           4
                                           5
                                           6
                                      02131
     5 - 67, 2 - 68
                                          20
                                           7
                                           6
                                           6
                                      02131
Ainsworth Street Footway, W.R., Public way,
 from 207 Belgrade Avenue to 60 Tyndale
 Street.
 20
 7
 6
 6
 02131
*Akron Place, Rox., Private way, from 30
 Akron Street to northeasterly.
 12
 1
 7
 10
Akron Street, Rox., Public way, from opposite
 21 Alpine Street to 29 Regent Street.
 12
 1
 7
 10
 02119
Alabama Street, Dor., from 170 Almont Street
 to 634 Cummins Highway.
```

5

02126

Prec

*Private way, from 634 Cummins Highway to 171 Messinger Street.

```
1 - 143, 2 - 144
```

7 02126 147 - 241, 148 - 240 18 21 5 7

Alameda Road, W.R., Public way, from opposite 159 Manthorne Road to 163 Willow Street.

Alaric Street, W.R., Public way, from 2135 Centre Street to 38 Spring Street.

*Alaric Terrace, W.R., Private way, from 30 Alaric Street to southwesterly.

Alaska Street, Rox., Public way, from 125 Blue Hill Avenue to 62 Perrin Street.

Alban Street, Dor., Public way, from 156 Ashmont Street to opposite 74 Welles Avenue at Talbot Avenue.

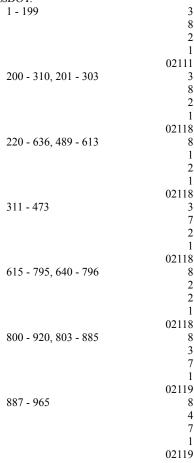
Albano Street, W.R., Public way, from 75 Kittredge Street to 80 Roslindale Avenue.

```
18
1 - 53, 2 - 54
                                        10
                                         5
                                         6
                                   02131
```

```
55 - 107, 56 - 108
                                       20
                                        2
                                        5
                                        6
                                   02131
```

Albany Street, B.P., Rox., Public way, from Eustis Street between Bethune Way and Dearborn Street to 99 Kneeland Street.

Note; the portion of Albany Street, from 99 Kneeland Street to a point approximately 130 feet northeast of Union Park Street, is under the care, control and custody of the MassDOT.



Albany Street Connector, B.P., Rox., Public way, from Frontage Road between West Fourth Street and Widett Circle to approximately 128 feet southeasterly.

*Albemarle Court, H.P., Private way, from 9 Albemarle Street to 15 Waterloo Street.

```
02136
*Albemarle Street, H.P., Private way, from
 151 Neponset Valley Parkway to 88 Readville
 Street.
 18
 20
 5
 8
 02136
Albemarle Street, Rox., Public way, from 174
 St. Botolph Street to approximately 266 feet
 southeasterly.
 5
 1
 02115
Albemarle Terrace, Rox., Private way, from
 opposite 13 Albemarle Street to northeasterly.
 5
 7
 02115
Albert Place, Dor., Private way, from 309
 Adams Street to southwesterly.
 16
 1
 3
 7
 02122
*Albert Street, Rox., Private way, from
 Prentiss Street between Mindoro Street and
 Tremont Street to Ruggles Street between
 Annunciation Road and Tremont Street.
 4
 7
 10
 02120
Alberta Street, W.R., Public way, from 2053
 Centre Street to 27 Elgin Street.
 20
 5
 6
 6
 02132
Albion Place, Chsn., Public way, from 413
 Main Street to approximately 350 feet
 northeasterly.
 7
 1
```

```
Albion Street, Dor., Public way, from opposite
 34 Clifton Street to opposite 535 Dudley
 Street.
 8
 5
 7
 3
 02119
Albion Street, H.P., Public way, from 41
 Beacon Street to 74 Highland Street.
 16
 5
 8
 02136
Albright Street, W.R., Public way, from
 opposite 34 Keith Street to 277 Vermont
 Street.
 20
 17
 6
 6
 02132
Alcorn Street, Bri., Public way, from between
 and opposite 86 and 120 Ashford Street to
 1055 Commonwealth Avenue.
 21
 3
 9
 4
 02134
Alcott Street, Bri., Public way, from 59
Franklin Street to 32 Mansfield Street.
 22
 2
 9
 4
 02134
Alden Road, W.R.
Note; see John Alden Road.
*Alder Street, W.R., Private way, from 155
 Roslindale Avenue to 106 Walworth Street.
     Odd
                                         20
                                          9
                                          5
                                          6
                                      02131
     Even
                                         20
                                          2
                                          5
                                          6
                                     02131
```

Wd

Everett Boundary Line.

```
WdPrec Dist PWD Zip
                   Street
 22
 2
 9
 02134
Aldo Terrace, H.P., Private way, from 27
 Williams Avenue to southwesterly.
 18
 5
 8
 02136
Aldrich Street, W.R., Public way, from 200
 Belgrade Avenue to between 700 and 716
 West Roxbury Parkway.
      1 - 83, 2 - 38
                                         20
                                          2
                                          5
                                          6
                                     02131
     44 - 168, 91 - 171
                                         20
                                          8
                                          5
                                          6
                                     02131
Aldwin Road, W.R., Public way, from
 opposite 10 Brookway Road to 3920
 Washington Street.
 19
 7
 6
 02131
Aldworth Street, W.R., Public way, from 835
 Centre Street to opposite 19 Dane Street.
 19
 8
 6
 10
 02130
Alexander Street, Dor., Public way, from 115
 Bird Street to 683 Dudley Street.
      1 - 25, 2 - 28
                                         13
                                          2
                                          7
                                          3
                                     02125
     29 - 129, 30 - 116
                                         13
                                          4
                                          7
                                          3
                                     02125
Alford Street, Chsn., Public way, from Maffa
 Way at Sullivan Square to the Boston and
```

```
02129
Alfred Street, W.R., Public way, from 55
 Green Street to 50 Seaverns Avenue.
 6
 6
 2
 02130
Alger Street, S.B., from 473 Dorchester
Avenue to approximately 480 feet westerly
and from 474 Dorchester Avenue to
southeasterly.
Public way, from 473 Dorchester Avenue to
 approximately 480 feet westerly.
Private way, from 474 Dorchester Avenue to
 southeasterly.
 5
 2
 5
 02127
Algonquin Square, Dor., at the junction of
 Algonquin Street, Bradlee Street and
 Washington Street.
 17
 1
 4
 02124
Algonquin Street, Dor., Public way, from 60
Harvard Street to 389 Washington Street.
 17
 1
 4
 3
 02124
Alhambra Road, W.R., Public way, from 45
 Maple Street to 76 Willow Street.
 20
 18
 6
 6
 02132
Alicia Road, Dor., Public way, from 270
 Gallivan Boulevard to 73 Mercier Avenue.
 17
 4
 3
 02124
Alkyris Road, W.R., Private way, from
 Amoret Road to south of Altair Road.
 20
 3
 6
```

```
6
02132
```

Allandale Street, W.R., Public way, from 1155 Centre Street to the Boston and Brookline Boundary Line.

maary Dinc.	
1 - 295	19
	2
	6
	2
	02130
2 - 296	20
	6
	6
	2
	02130

Alleghany Street, Rox., from 34 Calumet Street to 71 Terrace Street.

Public way, from 71 Terrace Street to approximately 692 feet northwest of 775 Parker Street.

*Private way, from the end of the public way

4 Calumet Street.	
1 - 17, 2 - 98	10
	5
	8
	10
	02120
27 - 97	10
	2
	8
	10
	02120
99 - 199, 100 - 198	10
	3
	8
	10
	02120

*Allen Road, Bri., Private way, from 473 Washington Street to northwesterly.

10 02135

*Allen Street, H.P., Private way, from 1503 Hyde Park Avenue to northwesterly.

*Allen Street, W.R., Private way, from 93 Brown Avenue to 73 Rowe Street.

```
19
10
5
6
02131
```

*Allen's Alley, B.P., Private way, from 219 Tremont Street to westerly.

Allenwood Street, W.R., Public way, from 100 Anawan Avenue to 34 Pelton Street.

Allerton Street, Rox., Public way, from 60 Gerard Street to 124 Magazine Street.

Alleyne Street, W.R., Public way, from opposite 45 Cowing Street to 41 Vershire Street

*Alliance Way, Rox., Private way, from Amory Avenue to Atherton Street.

Allstate Road, Dor., Public way, from 1170 Massachusetts Avenue to Willow Court.

Allston Square, Bri., Private way, from 75 Allston Street to northwesterly at the Stanley A. Ringer Playground.

```
4
02134
```

```
Allston Street, Bri., Public way, from 200 Brighton Avenue to 35 Washington Street.
```

ghton Avenue to 35 Washington S	treet.
1 - 47, 2 - 48	21
	6
	9
	4
	02134
49 - 139, 56 - 128	21
	7
	9
	4
	02134
157 - 197	21
	9
	9
	4
	02134
162 - 196	21
	8
	9
	4
	02134
198 - 260	21
	8
	9
	4
100 250	02146
199 - 259	21
	9 9
	4
	02146
262 210 264 220	21
263 - 319, 264 - 320	10
	9
	4
	02146
	02140

Allston Street, Chsn., Public way, from 247 Bunker Hill Street to 306 Medford Street.

Allston Street, Dor., Public way, from 120 Centre Street to 33 Melville Avenue.

Almont Street, Dor., Public way, from 1451 Blue Hill Avenue to 605 Walk Hill Street.

*Alna Place, E.B., Private way, from 217 Webster Street to southwesterly.

Alpha Road, Dor., Public way, from 388 Park Street to opposite 37 Waldeck Street.

Alpheus Road, W.R., Public way, from 70 Bateman Street to 595 Beech Street.

*Alpine Place, Rox., Private way, from 54 Alpine Street to northeasterly.

*Alpine Street, H.P., Private way, from 679 River Street to approximately 185 feet northwesterly.

Alpine Street, Rox., Public way, from 41 Regent Street to 46 St. James Street.

Alpine Way, Dor., Private way, from 5 Caspian Way to 131 Grampian Way.

Altacrest Road, W.R., Public way, from 27 Ansonia Road to approximately 285 feet southeasterly.

opposite 29 Greenough Avenue to 33

12

```
Wd
 16
                                                                                   Seaverns Avenue.
 6
                                                                                   19
02132
                                                                                   6
                                                                                   6
*Altair Road, W.R., Private way, from
                                                                                   2
Alkyris Road to 132 Grove Street.
                                                                                   02130
                                                                                  *Alveston Terrace, W.R., Private way, from 2
3
                                                                                   Alveston Street to southeasterly.
6
                                                                                   19
6
02132
                                                                                   6
                                                                                   6
Althea Street, Dor., Public way, from 339
                                                                                   2
Centre Street to 50 Whitten Street.
                                                                                   02130
     Odd
                                        16
                                                                                  Alward Road, W.R., Public way, from 88
                                         4
                                         3
                                                                                   Buchanan Road to 167 Weld Street.
                                         7
                                     02122
     Even
                                        16
                                                                                   6
                                         5
                                                                                   6
                                         3
                                                                                   6
                                                                                   02131
                                    02122
                                                                                  Alwin Street, H.P., Public way, from Dedham
Alther Street, Rox., Public way, from 68
                                                                                   Parkway to 236 Turtle Pond Parkway.
Hampden Street to opposite 68 Reading
Street.
                                                                                   19
8
                                                                                   5
3
                                                                                   8
                                                                                   02136
 10
                                                                                  Al Zwiercan Way, S.B., Public way, from 82
02119
                                                                                   Boston Street to approximately 42 feet
Alvah Kittredge Park, Rox., Public way, from
                                                                                   southeasterly.
35 Highland Street to opposite 6 Linwood
                                                                                   7
Street.
                                                                                   8
 9
                                                                                   2
 5
                                                                                   5
                                                                                   02127
 10
                                                                                  Amboy Street, Bri., Public way, from 15
 02119
                                                                                   Seattle Street to 10 Windom Street.
Alvan Terrace, Dor., Public way, from 73
Sumner Street to approximately 192 feet
                                                                                   22
northwesterly at the Dorchester North Burial
                                                                                   1
Ground.
                                                                                   9
                                                                                   4
                                                                                   02134
10
                                                                                  Ambrose Street, Rox., Public way, from 906
 7
                                                                                   Albany Street to Orchard Park Street at
3
                                                                                   Orchard Park.
 02125
Alvarado Avenue, H.P., Public way, from 5
                                                                                   8
Fairview Avenue to approximately 383 feet
                                                                                   3
westerly.
                                                                                   10
 18
 19
                                                                                  American Legion Highway, H.P., W.R.,
5
                                                                                   Public way, from 783 Blue Hill Avenue to
 8
                                                                                   800 Hyde Park Avenue.
02136
                                                                                       1 - 249
Alveston Street, W.R., Public way, from
```

Amory Avenue, Rox., Public way, from

Alliance Way to 75 Amory Street.

Dist PWD Zip

Prec

Anawan Terrace, W.R., Public way, from

approximately 133 feet southeasterly.

Anawan Avenue

opposite 31

```
WdPrec Dist PWD Zip
                   Street
                                                                   Street
 20
 8
 5
 02132
*Anchor Street, S.B., Private way, from
 Butler Street to D Street.
 1
 2
 5
 02210
Anchor Way, S.B., Private way, from Fid
 Kennedy Avenue to South Jetty.
 1
 2
 5
 02210
Anderer Lane, W.R., Private way, from 905
 La Grange Street to southeasterly.
 20
 17
 6
 6
 02132
Anderson Place, B.P., Private way, from 22
 Anderson Street to northeasterly.
 4
 8
 1
 02114
Anderson Street, B.P., Public way, from 272
 Cambridge Street to 65 Pinckney Street.
     1 - 65, 2 - 54
                                          8
                                      02114
      58 - 66
                                          5
                                          3
                                          8
                                      02114
Andover Road, W.R., Public way, from 32
 Buchanan Road to 1401 Centre Street.
 20
 6
 6
 6
 02131
Andrew Square, S.B., at the junction of
```

Boston Street, Dorchester Avenue, Dorchester Street, Preble Street and Southampton Street.

```
6/8
 2
 02127
Andrew Street, W.R.
 Note: see John A. Andrew Street.
Andrew P. McArdle Bridge, from 479
 Meridian Street (in the City of Boston) to
 Pearl Street (in the City of Chelsea).
 8
 1
 9
 02128
Andrews Footbridge, E.B.
    Note; see Charles Ernest Andrews
 Footbridge.
Andria Road, H.P., Public way, from opposite
 39 George Street to approximately 200 feet
 southwesterly.
 18
 6
 5
 8
 02126
Angell Street, W.R., Public way, from 50
 American Legion Highway to 861 Blue Hill
 Avenue.
 14
 9
 4
 02124
*Angus Place, Bri., Private way, from 386
 Washington Street to southwesterly.
 22
 3
 9
 02135
Anita Terrace, Rox., from 304 Roxbury Street
 to southeasterly.
Public way, from 304 Roxbury Street to
 approximately 138 feet southwesterly.
*Private way, from the end of the public way
 to southeasterly.
 11
 1
 7
 10
 02119
*Ann Street, Dor., Private way, from 38
 Minot Street to southeasterly.
```

```
WdPrec Dist PWD Zip
                   Street
                                                                   Street
 3
 02122
Annabel Street, Dor., Public way, from 641
 Columbia Road to 47 Sumner Street.
 10
 7
 3
 02125
Annafran Street, H.P., W.R., Public way, from
 515 Cummins Highway to between and
 opposite 86 and 92 Roanoke Road.
 18
 6
 5
 6
 02131
Annapolis Street, Dor., Public way, from 11
 Bakersfield Street to opposite 63 Sumner
 Street.
 13
 6
 3
 3
 02125
Annavoy Street, E.B., Public way, from 190
Bayswater Street to 1197 Saratoga Street.
 12
 1
 9
 02128
Annunciation Road, Rox., Public way, from
between 520 and 602 Parker Street to Ruggles
 Street (at the rear of 520 Parker Street).
 9
 7
 10
 02120
Ansel Road, Dor., Public way, from opposite
 54 Ashton Street to 1106 Blue Hill Avenue.
 14
 12
 4
 7
 02124
*Anselm Terrace, Bri., Private way, from 26
 Glenmont Road to approximately 350 feet
 southeasterly.
```

9

4

02135

```
Anson Street, W.R., Public way, from 204
 South Street to approximately 275 feet
 southeasterly.
 11
 10
 6
 2
 02130
Ansonia Road, W.R., Public way, from 23
 Acacia Road to opposite 54 Baker Street.
     1 - 37, 2 - 70
                                         20
                                         16
                                          6
                                          6
                                      02132
     41 - 69
                                         20
                                          5
                                          6
                                          6
                                      02132
*Anthony J. Grieco Terrace, E.B., Private
 way, from 92 Chelsea Street to northwesterly.
 4
 1
 9
 02128
Anthony "Rip" Valenti Way, B.P., Public
way, from Merrimac Street to 88 North
Washington Street.
     1 - 67, 2 - 66
                                          6
                                          1
                                      02114
     70 - 92, 71 - 95
                                          3
                                          4
                                      02114
Antrim Street, E.B., Public way, from 32
 Ashley Street to 1024 Bennington Street.
 13
 1
 Q
 02128
Antwerp Street, Bri., from 130 Lincoln Street
 to 400 Western Avenue.
Public way, from 130 Lincoln Street to 122
 Holton Street.
*Private way, from 123 Holton Street to 400
 Western Avenue.
     Odd
                                          2
                                          9
                                      02135
     Even
                                          5
```

Wd

Appian Place, E.B., Private way, from opposite 176 Marion Street to southwesterly.

Appian Way, Bri., Public way, from 118 Franklin Street to opposite 66 Raymond Street.

Appleton Street, B.P., Public way, from 398 Columbus Avenue to 439 Tremont Street.

1 - 67, 2 - 74	5
	1
	2
	1
	02116
69 - 165, 76 - 164	4
	1
	2
	1
	02116

*Aramon Street, E.B., Private way, from 200 Everett Street to 337 Maverick Street.

Arbella Road, Dor., Public way, from 44 Gallivan Boulevard to approximately 210 feet northwesterly.

Arborcrest Terrace, Dor., Public way, from opposite 50 Gladeside Avenue to 22 Ridgeview Avenue.

Arboretum Road, W.R., Public way, from 3895 Washington Street to approximately 358 feet northwesterly at the M.B.T.A Railroad.

 Arborfield Road, H.P., W.R., Public way, from opposite 30 Mansur Street to 410 Metropolitan Avenue.

Wd

Arborough Road, W.R., Public way, from 29 Conway Street to approximately 873 feet northeasterly at the Arnold Arboretum.

Arborview Road, W.R., Public way, from between and opposite 12 and 14 Malcolm Road to opposite 66 Malcolm Road at Whitcomb Avenue.

Arborway, W.R., from Forest Hills Street at the Forest Hills Rotary to 116 Prince Street.

Note; this is a park road, under the care, control and custody of the D.C.R. and MassDOT.

Wd

```
2
02130
```

*Arborway Terrace, W.R., Private way, from 869 Centre Street to approximately 207 feet northerly.

Arbroth Street, Dor., Public way, from opposite 18 Laban Pratt Road to 148 Train Street.

Arbutus Street, Dor., Public way, from 1070 Blue Hill Avenue to 19 Irma Street.

Arcadia Park, Dor., Public way, from 32 Arcadia Street to between 15 and 27 Ditson Street.

Arcadia Street, Dor., Public way, from 195 Adams Street to 3 Draper Street.

Arcadia Street, Rox., W.R., Public way, from 20 Atherton Street to 137 School Street.

Arcadia Terrace, Dor., Public way, from 16 Arcadia Street to approximately 110 feet southeasterly.

Arch Street, B.P., Public way, from 31 Milk Street to 50 Summer Street.

Archdale Road, W.R., from 562 South Street to southeasterly.

Public way, from 562 South Street to between 105 and 163 Brookway Road.

*Private way, from between and opposite 105 and 163 Brookway Road to southeasterly.

Note; the private portion of this street, is under the care, control and custody of the B.H.A.

*Archway Street, B.P., Private way, from 65 Richmond Street to northeasterly.

Arcola Street, Rox., Public way, from 71 Day Street to approximately 320 feet northwesterly.

Ardale Street, W.R., Public way, from 1438 Centre Street to 44 Walter Street.

Ardee Street, E.B., Public way, from 218 Everett Street to between 347 and 363 Mayerick Street.

```
Arden Street, Bri., Public way, from 26 Coolidge Road to opposite 23 Hooker Street.
```

Ardent Street, W.R., Public way, from 254 Belgrade Avenue to 23 Colberg Avenue.

Ardmore Road, W.R., Public way, from 17 Sidley Road to 68 Theodore Parker Road.

Odd 20
19
6
6
02132
Even 20
7
6
6
6
02132

*Argus Place, Bri., Private way, from 386 Washington Street to southwesterly.

Argyle Street, Dor., Public way, from 502 Talbot Avenue to 97 Welles Avenue.

*Argyle Terrace, Dor., Private way, from 9
Argyle Street to northeasterly at the M.B.T.A.
Railroad.

Arion Street, Dor., Public way, from 554 Columbia Road to Davern Avenue.

Arklow Street, Rox., Public way, from 25 Round Hill Street at Gay Head Street to 37

Walden Street.

Arlington Avenue, Chsn., Public way, from 62 Alford Street to the Boston and Somerville Boundary Line.

Arlington Court, Bri., Private way, from 72 Arlington Street to southerly.

Arlington Square, B.P., at the junction of Arlington Street, Fayette Street, Herald Street, Marginal Road and Tremont Street.

Arlington Street, B.P., Public way, from opposite 95 Beacon Street to 425 Tremont Street.

Arlington Street, Bri., Public way, from between 330 and 339 Market Street to opposite 245 Faneuil Street at 109 Oakland Street.

1 - 127, 2 - 36 22

Dist PWD Zip

```
Street
 02111
Ashburton Place, B.P., Public way, from 126
 Bowdoin Street to Somerset Street.
 6
 1
 1
 02108
Ashcroft Street, W.R., Public way, from 39
 Moraine Street to 82 Perkins Street.
 3
 6
 2
 02130
*Asheville Path, H.P., Private way, from 52
 Deforest Street to 347 West Street.
 18
 22
 5
 8
 02136
Asheville Road, H.P., Public way, from 717
 Beechmont Street to 59 Deforest Street.
 18
 22
 5
 8
 02136
Ashfield Street, W.R., Public way, from 26
 Fairview Street to 77 Walter Street.
 20
 4
 5
 6
 02131
Ashford Court, Bri., Private way, from
 opposite 52 Ashford Street to southwesterly.
 21
 4
 9
 4
 02134
Ashford Street, B.P., Bri., Public way, from
 300 Babcock Street to 38 Linden Street.
      1 - 75, 2 - 68
                                          21
                                           4
                                           9
```

72 - 120, 77 - 119

```
*Ashford Terrace, Bri., Private way, from 50
 Ashford Street to 15 Wadsworth Street.
 21
 4
 9
 4
 02134
*Ashland Avenue, W.R., Private way, from 66
 Cass Street to opposite 56 Summer Street.
 20
 5
 6
 6
 02132
Ashland Street, Dor., Public way, from
 Bernice Street to 40 Park Street.
 16
 2
 3
 7
 02122
Ashley Street, E.B., Public way, from 1072
 Bennington Street to 61 Boardman Street.
 13
 1
 9
 02128
Ashlev Street, Rox., Public way, from 22
 Armstrong Street to 53 Chestnut Avenue.
 10
 7
 6
 02130
Ashmont Court, Dor., Public way, from 451
 Ashmont Street to approximately 175 feet
 southeasterly.
 16
 9
 3
 7
 02122
Ashmont Park, Dor., Public way, from 212
 Ashmont Street to approximately 222 feet
 northwesterly.
 16
 6
 3
 02124
Ashmont Street, Dor., Public way, from 247
 Neponset Avenue to 760 Washington Street.
     1 - 103, 2 - 174
                                         17
                                           9
                                           3
```

*Ashwood Terrace, W.R., Private way, from 153 Cummins Highway to 9 Hawthorne Terrace.

Aspen Street, Rox., Public way, from 62 Copeland Street to 25 Montrose Street.

Athens Street, S.B., Public way, from 75 Dorchester Street to West Second Street near Dorchester Avenue.

Dist PWD Zip

Prec

Note; the portion of Athens Street, from a point approximately 335 feet southeast of A Street to B Street, has been discontinued as a public way.

```
1 - 239, 2 - 228
                                        6
                                        1
                                        2
                                        5
                                   02127
236 - 330, 245 - 337
                                        6
                                        3
                                        2
                                   02127
```

```
336 - 400, 349 - 411 6
4
2
5
02127
```

Atherstone Street, Dor., Public way, from opposite 34 Bailey Street to opposite 64 Fuller Street.

*Atherton Avenue, W.R., Private way, from 45 Albano Street to opposite 4309 Washington Street.

*Atherton Place, Rox., Private way, from 21 Atherton Street to northeasterly.

Atherton Street, Rox., W.R., Public way, from opposite 119 Lamartine Street to opposite 3080 Washington Street at Egleston Square.

Athol Street, Bri., Public way, from 36 Aldie Street to 17 Raymond Street.

Atkins Street, Bri., from 675 Washington Street to approximately 128 feet northeast of 33 Justin Road.

Public way, from 675 Washington Street to 33 Justin Road.

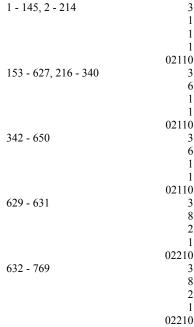
*Private way, from 33 Justin Road to approximately 128 feet northeasterly.

Atkinson Street, Rox., Public way, from 112 Southampton Street to 75 South Bay Avenue.

Atlantic Avenue, B.P., Public way, from 227 Commercial Street to 185 Kneeland Street (opposite the South Station M.B.T.A. Railroad Station).

Note; There is still a portion of the original Atlantic Avenue (before it was relocated in "1971"), that runs parallel with the current location of Atlantic Avenue, (from Milk Street to 237 State Street), that is still a public way.

Note; see Old Atlantic Avenue.



Atlantic Street, S.B., Public way, from 473 East Fourth Street to 22 Thomas Park.

Atlantis Street, W.R., Public way, from 82 Lasell Street to 864 Veterans of Foreign Wars Parkway.

Atwill Road, W.R., Public way, from 41 Park Street to approximately 620 feet southeast and southwest of 28 Richwood Street.

```
Street
 20
 12
 6
 6
 02132
*Atwood Square, W.R., Private way, from 71
South Street to southwesterly.
9
6
02130
```

Au Bon Pain Way, S.B., Private way, from Fid Kennedy Avenue to South Jetty. Note; this way, is not for public use.

Auburn Place, Chsn., Private way, from 15 Auburn Street to southeasterly.

Auburn Square, Chsn., Private way, from 32 Auburn Street to northwesterly.

Auburn Street, Chsn., Public way, from 366 Bunker Hill Street to 399 Main Street.

Odd 2 6 02129 Even 02129

Auburn Terrace, Chsn., Private way, from 47 Auburn Street to southeasterly.

Auckland Street, Dor., Public way, from 37 Belfort Street to opposite 9 Dewar Street. 13

1 - 47, 2 - 44

9

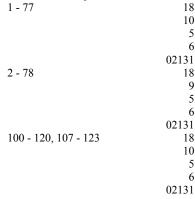
3

```
3
                                   02125
64 - 130, 65 - 97
                                       15
                                        6
                                        3
                                        3
                                   02125
```

Wd

Audubon Circle, B.P., at the junction of Beacon Street and Park Drive.

Augustus Avenue, W.R., Public way, from 1 Ethel Street to 181 Poplar Street.



Auriga Street, Dor., Public way, from 14 Westglow Street to approximately 234 feet northwest of Garner Road at the Mary Hemenway Playground.

*Austin Avenue, E.B., Private way, from 1141 Bennington Street to southwesterly at the M.B.T.A. Railroad.

Austin Street, Chsn., Public way, from 140 Main Street to the John F. Gilmore Bridge.

1 1

Austin Street, H.P., from 35 Gordon Avenue to 90 Sherrin Street.

Public way, from 35 Gordon Avenue to 134 Windham Road.

```
Street
*Private way, from 134 Windham Road to 90
Sherrin Street.
     1 - 137, 2 - 136
                                          18
                                          12
                                          5
                                           8
                                      02136
     119 - 249, 140 - 260
                                          18
                                         22
                                          5
                                           8
                                      02136
*Austin Street, W.R., Private way, from 156
 American Legion Highway to 337 Harvard
 Street.
     Odd
                                          14
                                          11
                                          3
                                           7
                                      02124
     Even
                                          14
                                          9
                                           4
                                           7
                                      02124
*Autumn Lane, S.B., Private way, from East
 Service Road to Stillings Street.
 6
 1
 5
 02201
Autumn Street, W.R., Public way, from 2163
 Centre Street to 50 Summer Street.
 20
 5
 6
 6
 02132
Avalon Road, W.R., Public way, from near
 240 Maple Street to between 608 and 625
 Weld Street.
 20
 20
 6
 6
 02132
Avenue De Lafayette, B.P., Public way, from
 opposite 88 Kingston Street to opposite 537
 Washington Street.
3
```

Wd Avenue Louis Pasteur, Rox., Public way, from 300 Fenway to 221 Longwood Avenue. *Averbuch Terrace, H.P., Private way, from 17 Madison Street to southwesterly. Averton Street, W.R., Public way, from 126 Walworth Street to 4441 Washington Street. *Avery Place, B.P., Private way, from 17 Avery Street to northeasterly. Avery Street, B.P., Public way, from 172 Tremont Street to opposite 580 Washington Street. Avila Road, H.P., Public way, from 1339 River Street to opposite 15 Valencia Road. *Avon Place, Chsn., Private way, from near and opposite 72 Sullivan Street to southeasterly. Avon Street, W.R., Public way, from 431 Pond Street to the Boston and Brookline Boundary

Line.

	Street	WdPrec Dist PWD Zip	Street	Wd		Prec	Dist PWD	Zip
	eet, Dor., Public way, Richmond Street to	from	Sirect	1 - 35, 2 - 36 37 - 101, 46 - 102	18 8 5 8 02136 18 15 5 8 02136		DIST I WE	Zгр
13 3 7 02124 Ayles Road, Happroximately Edwardson Str Public way, fr Edwardson Str *Private way,	rom 99 Safford Street	of 34 to 34		Ayr Road, Bri., Public way, from Street to opposite 27 Orkney Roa 21 14 9 4 02146				

B

B Street, H.P., Public way, from 1416 Hyde Park Avenue to the Neponset River.

B Street, S.B., Public way, from West Seventh Street at 284 Dorchester Avenue to Cypher Street and after an interval, from 390 Congress Street to 145 Seaport Boulevard.

Note; the portion of B Street, from Cypher Street to West First Street, is inaccessible for public use.

1 - 249 6
1
2
5
02127
251 - 399 6
1
2
5
02210

B Street Footway, H.P., Public way, from opposite 8 B Street, across the Neponset River, to between 39 and 50 Easton Avenue.

***Babbitt Street,** B.P., Private way, from 110 Cummington Street to 6 St. Mary's Street.

Babcock Street, B.P., Bri., Public way, from Ashford Street to 1001 Commonwealth Avenue.

Odd 21
2
8
4
02215
Even 21
3
9
4
02215

Babe Ruth Park Drive, S.B., from Columbia Road to William J. Day Boulevard.

Note; this is a park road, under the care, control and custody of the D.C.R.

6 9 2 5 02127

Babson Street, Dor., Public way, from 1366 Blue Hill Avenue to 1556 Blue Hill Avenue. 1 - 11, 2 - 116 18 2 4 7 02126 15 - 45 18 3 5 02126 69 - 117 18 21 5 7 02126 119 - 135, 120 - 130 18 4 4

*Back Street, B.P., Private way, from Embankment Road to Charlesgate East and after an interval, from Charlesgate West to Granby Street.

From Clarendon Street to Embankment Road. 5
6
8
1
02116
From Clarendon Street to Exeter Street. 5

8 1 02116
From Exeter Street to Gloucester Street. 5 8

5 8 8 1 1 02116 From Charlesgate East to Gloucester

Street. 5
9
8

From Charlesgate West to Granby Street. 5 10 8

1 02215

02126

*Badger Place, Chsn., Private way, from 65 Green Street to northwesterly.

```
Badger Road, H.P., Public way, from 16
 Cranmore Road to near 200 Wakefield
 Avenue.
```

Bagnal Street, Bri., Public way, from 16 Aldie Street to 48 Holton Street.

Bailey Street, Dor., Public way, from 1931 Dorchester Avenue to 824 Washington Street.

Baird Street, Dor., Public way, from 1141 Blue Hill Avenue to 652 Morton Street.

Odd Even

Baker Avenue, Dor., Public way, from 18 Bodwell Street to 266 Quincy Street.

*Baker Court, Dor., Private way, from 85 Willow Court to northeasterly.

Baker Place, W.R., from 346 Baker Street to southwesterly.

Public way, from 346 Baker Street to approximately 385 feet southwesterly.

*Private way, from the end of the public way to southwesterly.

*Baker Street, H.P., Private way, from a passageway in the Town of Dedham to southeasterly.

Note; this street, is within the City of Boston, running contiguous to the Boston and Dedham Boundary Line.

Baker Street, W.R., Public way, from 2315 Centre Street to the Boston and Newton Boundary Line.

```
1 - 165, 2 - 166
                                       20
                                       16
                                        6
                                        6
                                   02132
171 - 367, 180 - 278
                                       20
                                        5
                                        6
                                        6
                                   02132
290 - 910, 375 - 641
                                       20
                                       17
                                        6
                                        6
                                   02132
```

Baker's Alley, B.P., Private way, from 192 North Street to northwesterly.

Bakersfield Street, Dor., Public way, from 110 Stoughton Street to 26 Willis Street.

*Baldwin Place, B.P., Private way, from 116 Salem Street to southwesterly.

*Baldwin Place, Bri., Private way, from 374 Washington Street to southwesterly.

Baldwin Street, Chsn., Public way, from 500 Medford Street to 463 Rutherford Avenue.

Baldwin Street, H.P., Private way, from 43 Suncrest Road to northwesterly at the M.B.T.A. Railroad.

Balfour Street, Dor., Public way, from opposite 7 Dalkeith Street to 99 Wayland Street.

Balina Place, Dor., Public way, from 179 Norfolk Street to approximately 184 feet northwesterly at the M.B.T.A. Railroad.

Ball Street, Rox., Public way, from Shawmut Avenue opposite Hammond Street to opposite 2000 Washington Street.

Ballard Street, W.R., Public way, from 804 Centre Street to 29 Custer Street.

*Ballard Way, W.R., Private way, from 31 Jamaica Street to northeasterly.

Ballou Avenue, Dor., Public way, from opposite 95 Willowwood Street to between 52 and 70 Woodrow Avenue.

Wd

1 - 27	14
	10
	4
	7
	02124
2 - 162, 31 - 163	14
	13
	4
	7
	02124

*Ballou Place, Dor., Private way, from 14 Ballou Avenue to southeasterly at the M.B.T.A. Railroad.

14
13
4
7
02124
14
10
4
7
02124

*Balmoral Park, S.B., Private way, from 667
East Eighth Street to southerly.

Balsam Street, Dor., Public way, from 1090 Blue Hill Avenue to opposite 40 Irma Street.

Bancroft Street, Rox., Public way, from 1891 Columbus Avenue to 43 West Walnut Park.

Banfield Avenue, Dor., Public way, from 17 Wooddale Avenue to approximately 413 feet northeasterly.

Bangor Road, W.R., Public way, from 26 Bonad Road to 167 Russett Road.

```
19
 6
 02132
*Banks Street, W.R., Private way, from 65
 Brook Farm Road to 33 Furbush Road.
 17
 6
 6
 02132
Banton Street, Dor., Public way, from 1815
Dorchester Avenue to approximately 332 feet
northwesterly at the M.B.T.A. Railroad.
 16
 3
 3
 7
 02124
Bantry Way, S.B., Public way, from 734 East
Eighth Street to 183 N Street.
 1
 2
 5
 02127
Barbara Street, W.R., Public way, from 413
 Centre Street to 404 South Huntington
 Avenue.
 19
 3
 6
 2
 02130
Barclay Road, W.R., Public way, from
 opposite 537 La Grange Street to
 approximately 355 feet southwesterly.
 20
 13
 6
 6
 02132
*Bard Avenue, Rox., Private way, from 235
Dudley Street to southwesterly.
 8
 4
 7
 10
Bardwell Street, W.R., Public way, from 20
 Ballard Street to 39 South Street.
 19
 9
 6
 2
 02130
```

```
Barker Street, Bri., Public way, from opposite
 80 Goodenough Street to 109 Parsons Street.
 22
 12
 9
 4
 02135
*Barlow Street, W.R., Private way, from 28
 and 29 Wachusett Street to southeasterly and
 northwesterly.
  Note; Barlow Street, goes in two different
 directions, from 28 Wachusett Street to
 approximately 206 feet southeasterly and
 from 29 Wachusett Street to approximately
 195 feet northwesterly.
 19
 7
 6
 2
 02130
Barna Road, Dor., Public way, from opposite
 27 Galty Avenue to opposite 19 Range Road.
 17
 4
 3
 02124
*Barnard Place, S.B., Private way, from 597
 East Second Street to southerly.
 6
 5
 5
 02127
*Barnard Place, S.B., Private way, from 540
East Third Street to northerly.
 6
 5
 2
 5
 02127
Barnes Avenue, E.B., Public way, from
 Shawsheen Road to approximately 110 feet
 southwest of 3 Thurston Street and from 44
 Barnes Avenue to approximately 85 feet
 northeasterly at the M.B.T.A. Railroad.
 12
 1
 9
 02128
Barnes Street, W.R., Private way, from Durant
Street to approximately 95 feet southeast of
 Berwick Street.
```

```
6
6
02132
*Barre
```

*Barrett Avenue, S.B., Private way, from 211 M Street to westerly.

Barrington Road, Dor., Public way, from 16 Beaumont Street to Elmer Road opposite Rundel Park.

Barrows Street, Bri., Public way, from opposite 40 Armington Street to 514 Cambridge Street.

Barry Park, Dor., Public way, from 12 Barry Street to approximately 152 feet southeasterly.

Barry Street, Dor., Public way, from 425 Quincy Street to 42 Richfield Street.

1 - 61, 8 - 64	15
,	3
	3
	3
	02125
69 - 95, 74 - 104	15
	2
	4
	3
	02125
97 - 109	15
	1
	3
	3
	02125

Barry Street, H.P., from 1378 River Street to southeasterly at the M.B.T.A. Railroad.

Public way, from 1378 River Street to 42 Business Street.

*Private way, from 42 Business Street to southeasterly at the M.B.T.A. Railroad. Odd 18

5 8 02136
Even 18 18 5 8 02136

*Barstow Street, Bri., Private way, from 36 Saunders Street to northwesterly.

Wd

*Bartlett Avenue, W.R., Private way, from 40 and 41 Billings Street to northeasterly and southwesterly.

Note; Bartlett Avenue, goes in two different directions, from 40 Billings Street to northeasterly and from 41 Billings Street to southwesterly.

Bartlett Place, B.P., from 98 Salem Street to 18 Cooper Street and 13 Wiget Street. Public way, from 98 Salem Street to approximately 50 feet northwesterly.

*Private way, from the end of the public way to 18 Cooper Street and 13 Wiget Street.

Bartlett Street, Chsn., Public way, from 30 Monument Square to 55 School Street and after an interval, from 18 Pearl Street to 37 Walker Street.

aikei Sticet.	
1 - 41	2
	4
	1
	1
	02129
2 - 26	2
	3
	1
	1
	02129
30 - 76, 45 - 91	2
	5
	1
	1
	02129
80 - 122, 97 - 125	2
,	6
	1

Bartlett Street, Rox., Public way, from near 3 Dudley Street at 1 John Eliot Square to 2499 Washington Street.

Bartlett Station Drive, Rox., Public way, from Bartlett Street to Washington Street.

Basile Street, W.R., Public way, from 14 Lindall Street to 4196 Washington Street.

Basto Terrace, W.R., Public way, from 835 South Street to approximately 328 feet northeasterly.

Batchelder Street, Dor., Public way, from 69 Burrell Street to 68 Clifton Street.

Bateman Street, H.P., W.R., Public way, from 583 Beech Street to 20 Grassmere Road.

1 - 89, 2 - 104

1 - 89, 2 - 104

18

22

5

8

02131

91 - 119, 106 - 120

18

22

5

8

02136

Bateswell Road, Dor., Public way, from 68 Beaumont Street to opposite 72 Elmer Road.

Battery Street, B.P., Public way, from 441 Hanover Street to approximately 242 feet northeast of 357 Commercial Street.

Wd

1 - 41 3
1
1
1
02109
2 - 50 3
2
1
1
02109

Battery Wharf, B.P., Private way, from opposite 390 Commercial Street to northeasterly.

Batterymarch Street, B.P., Public way, from 174 High Street to Water Street at 1 Liberty Square.

Note; there is a branch to Batterymarch Street, from 42 Batterymarch Street to 75 Broad Street, this branch, is part of the Public way.

Baxter Street, S.B., Public way, from opposite 62 C Street to opposite 207 E Street.

***Bay Street,** B.P., Private way, from 56 Fayette Street to southeasterly.

Bay Street, Dor., Public way, from 1152 Dorchester Avenue to approximately 90 feet southeast of South Sydney Street at the M.B.T.A. Railroad.

1 - 69, 2 - 34 Bayard Street, Bri., Public way, from 21 Myrick Street to 243 North Harvard Street.

40 - 70

Bayside Street, Dor., Public way, from 183 Savin Hill Avenue to approximately 279 feet southwesterly at the McConnell Park.

*Bay State Place, S.B., Private way, from 543 East First Street to southerly.

Bay State Road, B.P., Public way, from opposite 583 Beacon Street at Charlesgate West to Granby Street.

> 1 - 217, 2 - 214 5 10 8 10 02215 225 - 233, 226 - 232 21 2 8 10 02215

Bayswater Street, E.B., from 1035 Saratoga Street near Barnes Avenue to southeast of 36 Annavoy Street.

Public way, from 1035 Saratoga Street to 36 Annavoy Street.

*Private way, from 36 Annavoy Street to southeasterly.

*Bay View Place, S.B., Private way, from 558 East Eighth Street to northerly.

2

2 5 02127

Street

Beach Street, B.P., Public way, from 727 Atlantic Avenue to 684 Washington Street.

Note; the portion of Albany Street, from Hudson Street to the John F. Fitzgerald Expressway Surface Road, is closed to vehicular traffic, it is open to pedestrian traffic only.

Beach Street, Dor., Public way, from 193 Freeport Street to 37 Park Street.

Beacham Street, Chsn., Public way, from 20 Arlington Avenue to Cambridge Street.

Beach Point Place, Dor., Private way, from Harbor Point Boulevard to Ocean View Drive.

Beachview Road, E.B., Public way, from 63 Montmorenci Avenue at Drumlin Road to 63 Orient Avenue.

Beacon Street, B.P., Bri., Public way, from opposite 58 Tremont Street to the Boston and Brookline Boundary Line (at St. Mary's Street) and after an interval (Beacon Street passes through the Town of Brookline), from the Boston and Brookline Boundary Line (at Ayr Road) to the Boston and Newton Boundary Line (at Stone Avenue).

Note; the portion of Beacon Street, from 700 Beacon Street to approximately 440 feet southwest of Mountfort Street, is under the care, control and custody of the MassDOT.

1 - 7, 2 - 22, 9 - 25

Street	WdPrec Dist PWD Zip	Street	Wd	Prec Dist PWD Zip
	1		1977 - 2193	21
	1 02108			16 9
27 - 65, 28 - 66	5 3			4 02146
	8		2496	21
	1 02108			16 9
67 - 99, 68 - 98	5			4
	5 8		2498 - 2506	02167 21
	1 02108			16 9
100 - 180, 101 - 201	5 6			4 02146
	8		Beacon Street, H.P., Public way, 1	
	1 02116		Fairmount Avenue to the Boston ar	
182 - 280, 203 - 297	5 7		Boundary Line.	
	8		18 16	
	1 02116		9	
282 - 400, 299 - 399	5 8		4 02136	
	8		*Beal Place, H.P., Private way,	from 20
	1 02116		Imbaro Road to southeasterly.	10.11 2 0
401 - 489, 402 - 504	5 9		18	
	8		19 5	
	1 02115		8	
491 - 535, 504 - 538	5 9		02136	
	8		Beale Street, Dor., Public way, f Dorchester Avenue to approximatel	y 551 feet
	1 02215		northeasterly at the M.B.T.A. Railroa	nd. 8
541 - 721, 590 - 722	5 10		3 02124	7
	8		Bearse Avenue, Dor., Public way, f	rom near
	10 02215		30 Medway Street to approximately	320 feet
776 - 880, 777 - 843	21 2		northeast of Butler Street at the River Reservation.	Neponset
	8 4		17	
0.47 0.07 0.07 0.00	02215		13	
845 - 925, 896 - 930	21 14		3 7	
	9 4		02124	
10/24 10/0 1014 10/0	02146		Beatty Circle, Dor. Note; see Dr. Mary Moore Beatty Ci	rcle.
1862A - 1868, 1914 - 1960	21 14		Beaufield Street, Dor., Public way,	from 27
	9 4		Granite Avenue to approximately southwesterly.	304 feet
1027 1075	02146			
1927 - 1975	21 14		16 11	
	9 4		3 7	
1962 - 2002	02146 21		02124	
1702 2002	15		*Beauford Lane, Dor., Private w	
	9 4		Dacia Street between Dewey St Woodcliff Street to opposite 120	
	02146		Avenue.	

```
13
 1
 10
 02125
Beaufort Road, W.R., Public way, from 539
 Centre Street to Lakeville Road.
 5
 6
 2
 02130
Beaumont Street, Dor., Public way, from 697
 Adams Street to 26 Carruth Street.
 16
 8
 3
 7
 02124
*Beaver Place, B.P., Private way, from 71
 Brimmer Street to David G. Mugar Way.
 5
 8
 1
 02108
Beaver Street, B.P., Public way, from 91
 Beacon Street to opposite 25 Beaver Place.
 5
 8
 1
 02108
Beaver Street, H.P., from Enneking Parkway
 to opposite 244 Reservation Road.
Public way, from opposite 244 Reservation
 Road to approximately 525 feet northeast of
 45 Cleveland Street.
*Private way, from the end of the public way
 to Enneking Parkway.
 18
 12
 5
 8
 02136
Beck Street, E.B., Public way, from Bremen
 Street to between 481 and 570 Chelsea Street.
     East side.
                                           1
                                          11
                                           1
                                           9
                                      02128
      West side.
                                          10
                                           1
                                           9
                                      02128
```

```
Wd
Becket Street, Dor., Public way, from 338
 Gallivan Boulevard to 3 Van Winkle Street.
 16
 11
 3
 7
 02124
Beckler Avenue, S.B., Public way, from 292 K
 Street to
               approximately
                                221
 northeasterly.
 6
 6
 2
 5
 02127
*Beckwith Street, Dor., Private way, from
 Hillsboro Street to 9 Harrow Street and from
 24 Harrow Street to approximately 88 feet
 northwesterly.
 10
 7
 02125
Bedford Street, B.P., Public way, from 50
 Chauncy Street to 125 Summer Street at
 Church Green.
 3
 8
 2
 1
 02111
Beech Street, H.P., W.R., Public way, from
 Beechmont Footway to 408 Belgrade Avenue
 at Kenneth Street.
     58 - 64
     59 - 67
     92 - 184, 93 - 203
     186 - 370, 205 - 319
     325 - 573
```

Street at Goff Street.

Beechmont Street, H.P., Public way, from

Beechmont Footway to near 141 Sherrin

Street. 1 - 43

2 - 60

Dorchester Avenue to opposite 75 Saxton

14 - 60	20
	11
	6
	6
	02132
225 - 327, 228 - 328	20
	10
	6
	6
	02132

Bellevue Hill Road, W.R., from 87 La Grange Street to 767 West Roxbury Parkway.

Note; this is a park road, under the care, control and custody of the D.C.R.

Bellflower Street, Dor., Public way, from 134 Boston Street to 769 Dorchester Avenue.

Bellingham Place, B.P., Private way, from 85 Revere Street to northwesterly.

Bellvista Road, Bri., Public way, from 198 Allston Street to the Boston and Brookline Boundary Line.

*Belmont Place, E.B., Private way, from 122 Everett Street to northeasterly.

Belmont Street, Chsn., Public way, from 295 Bunker Hill Street to between 354 and 412 Medford Street.

Belmore Terrace, W.R., Public way, from 14 Boylston Street to 15 Oakview Terrace.

Belnap Road, H.P., Public way, from 6 Eastmont Road to 80 Leighton Road.

Belnel Road, H.P., Public way, from 57 Osceola Street to between 36 Poydras Street and 750 River Street.

Belton Street, Dor., Public way, from 629 Gallivan Boulevard to 184 Milton Street.

Belvidere Street, B.P., Rox., Public way, from opposite 120 Huntington Avenue at West Newton Street to 154 Massachusetts Avenue.

Bennet Place, E.B., Private way, from 24 White Street to northerly.

Bennet Street, B.P., Public way, from between and opposite 150 and 200 Harrison Avenue to approximately 240 feet northwesterly.

```
8
2
1
02111
```

Bennett Street, Bri., Public way, from 359 Market Street to 91 Oakland Street.

iket birect to 71 Oakiana birect.	
1 - 27, 41 - 89	22
	12
	9
	4
	02135
2 - 38, 29 - 37	22
	3
	9
	4
	02135
42 - 126, 95 - 131	22
	10
	9
	4
	02135

Bennington Street, E.B., Public way, from 2 Porter Street at Central Square to the Boston and Revere Boundary Line.

Revere Boundary Line.	
1 - 125, 2 - 200	1
	6
	1
	9
	02128
149 - 187	1
	5
	1
	9
	02128
202 - 466, 215 - 465	1
,	10
	1
	9
	02128
467 - 619, 468 - 704	1
,,,,,,,,,,,,,,,,,,,,,,,,,,,,,,,,,,,,,,,	11
	1
	9
	02128
621 - 1349, 1170 - 1350	1
021 10.09, 1170 1000	12
	1
	9
	02128
708 - 1154	1
,00 110.	13
	1
	9
	02128
	02120

Benson Street, Bri., Public way, from 32 Antwerp Street to 35 Litchfield Street.

Bentham Road, Dor., Public way, from opposite 50 Draper Street to between 97 and 107 Mt. Ida Road.

Bentley Street, Bri., Public way, from 35 Henshaw Street to 22 Sparhawk Street.

Benton Street, Rox., Public way, from 716 Columbus Avenue to 981 Tremont Street.

Beram Avenue, W.R., Public way, from 417 Beech Street to Beechland Circle.

Berkeley Street, B.P., Public way, from James J. Storrow Memorial Drive to 505 Tremont Street.

Note; the portion of Berkeley Street, from Beacon Street to the James J. Storrow Memorial Drive, is under the care, control and custody of the D.C.R.

Note; the portion of Berkeley Street, from a point approximately 55 feet northwest of Cortes Street to approximately 252 feet southeasterly, is under the care, control and custody of the MassDOT.

```
1 - 221, 2 - 140
                                        1
                                        2
                                        1
                                   02116
142 - 218
                                        4
                                        2
                                        2
                                        1
                                   02116
224 - 308, 225 - 307
                                        5
                                        6
                                        8
                                   02116
```

*Berkshire Street, Dor., Private way, from 79
Beaumont Street to 33 Westmoreland Street.

```
7
02124
```

Bernard Street, Dor., Public way, from 144 Harvard Street to approximately 1,000 feet southeast of 91 Talbot Avenue at the M.B.T.A. Railroad.

D. I.I I. Italii oaa.	
1 - 19	14
	2
	4
	3
	02124
2 - 164, 43 - 93	14
	2
	4
	3/7
	02124
21 - 41	14
	7
	4
	3
	02124
95 - 159	14
	10
	4
	7
	02124

Bernardo O'Higgins Circle, Bri., at the junction of Kilsyth Road and Lanark Road.

Bernice Street, Dor., Private way, from 65 Ashland Street to southerly.

*Berry Street, Dor., Private way, from 47 Redfield Street to southeasterly.

Bertram Street, Bri., Public way, from 210 North Harvard Street to 9 Travis Street.

Bertson Avenue, W.R., Public way, from opposite 180 Dent Street to 632 La Grange Street.

Odd 20

```
Even 6 02132 Even 20 12 6 6 6 02132
```

Berwick Street, W.R., Public way, from 382 Baker Street to Barnes Street.

Beryl Street, W.R., Public way, from 38 Aldrich Street to 317 Cornell Street.

Bethune Way, Rox., Public way, from Eustis Street between 1010 Harriosn Avenue and opposite 36 Dearborn Street to opposite 93 Zeigler Street.

Beverly Street, B.P., Public way, from Causeway Street between Haverhill Street and Medford Street to opposite 45 North Washington Street.

Bexley Road, W.R., Public way, from 122 Florence Street to 4164 Washington Street.

Bickford Avenue, Rox., Public way, from 107 Heath Street to 36 Wensley Street.

7

9

4

northeasterly.

9

```
Street
                                          WdPrec Dist PWD Zip
                                                                   Street
 4
 10
 8
 10
 02115
*Biosquare Drive, B.P., Private way, from
 East Concord Street at the rear of 710 Albany
 Street to Frontage Road (Southbound side).
 1
 2
 5
 02118
*Birch Road, W.R., Private way, from Dana
 Road at the rear and opposite of 241 Cottage
 Road to 165 Grove Street.
 20
 15
 6
 6
 02132
Birch Street, W.R., Public way, from 166
 Durnell Avenue to 760 South Street.
 20
 2
 5
 6
 02131
Birchcroft Road, H.P., Public way, from 40
 Blake Street to approximately 150 feet
 northwest of 38 Pinewood Street.
 18
 6
 5
 8
 02126
Birchland Avenue, W.R., Public way, from 77
 Cass Street to 39 Johnson Street.
 16
 6
 6
 02132
Birchland Terrace, W.R., Public way, from 45
 Birchland Avenue to approximately 155 feet
 northwesterly.
 20
 16
 6
 6
 02132
```

Birchwood Street, W.R., Public way, from 351 Grove Street to 5268 Washington Street.

```
02132
*Bird Place, W.R., Private way, from 1931
 Centre Street to northwesterly.
 20
 12
 6
 6
 02132
Bird Street, Dor., Public way, from 21
Hancock Street to 160 Magnolia Street.
     1 - 53
                                         13
                                          5
                                          7
                                          3
                                      02125
     2 - 102, 61 - 103
                                         15
                                          1
                                          3
                                          3
                                      02125
     109 - 137, 110 - 138
                                         13
                                          4
                                          7
                                          3
                                      02125
Birmingham Parkway, Bri.
Note; see Leo M. Birmingham Parkway.
*Biscoe Place, Chsn., Private way, from 56
 Russell Street to southwesterly.
 6
 1
 1
 02129
Bishop Street, W.R., Public way, from 15
Everett Street to 6 Newbern Street.
 19
 6
 6
 02130
Bishop Joe L. Smith Way, Dor., Public way,
 from between 74 and 91 Geneva Avenue to
 98 Washington Street.
 14
 3
 4
 3
 02121
*Bismarck Street, Dor., Private way, from
 755 Cummins Highway to approximately 142
 feet southwest of 80 Fairlawn Avenue.
 18
 21
 5
```

Wd

```
WdPrec Dist PWD Zip
                   Street
                                                                   Street
 8
 02126
Bismarck Street, W.R., Public way, from 173
Boylston Street to Porter Street.
 11
 6
 6
 6
 02130
Bispham Street, Dor., Public way, from 60
 Gibson Street to 112 Park Street.
 16
 1
 3
 7
 02122
Blaban Place, Chsn., Private way, from 92
Pearl Street to northwesterly.
 5
 1
 1
 02129
Black Falcon Avenue, S.B., Private way, from
 1 Design Center Place to easterly.
 1
 2
 02210
*Blackfan Circle, Rox., Private way, from
 283 Longwood Avenue to approximately 373
 feet northeasterly.
 10
 8
 10
 02115
*Blackfan Street, Rox., Private way, from
 300 Longwood Avenue to southwesterly.
4
 10
 8
 10
 02115
Blackinton Street, E.B., Public way, from
between 1072 and 1088 Bennington Street at
 Ashley Street to opposite 202 Leyden Street.
 13
 1
```

Blackstone Street, B.P., Public way, from 151

Hanover Street to North Street near and

```
opposite Clinton Street.
 6
 1
 02109
Blackwell Street, Dor., Public way, from near
 4 Bowman Street to 321 Neponset Avenue.
 16
 10
 3
 7
 02122
Blackwood Street, B.P., Public way, from 158
 St. Botolph Street to approximately 266 feet
 southeasterly at the M.B.T.A. Railroad.
 5
 7
 1
 02115
Blagden Street, B.P., Public way, from 90
Exeter Street to 1 Huntington Avenue.
 2
 2
 10
 02116
Blaine Street, Bri., Public way, from 120
 Braintree Street to approximately 405 feet
 southwesterly.
 22
 2
 9
 4
 02134
Blake Street, Dor., H.P., Public way, from 146
 Greenfield Road to 811 River Street.
     1 - 47
                                          18
                                           5
                                           5
                                           8
                                      02126
     2 - 150, 49 - 153
                                          18
                                           6
                                           5
                                           8
                                      02126
Blakemore Street, W.R., Public way, from
 opposite 225 Florence Street to 435 Hyde
 Park Avenue.
     From Florence Street to the M.B.T.A.
     Railroad, Odd.
                                          19
                                          13
                                           5
                                           2
```

```
From Florence Street to the M.B.T.A.
     Railroad, Even.
                                        10
                                        5
                                         2
                                    02131
     From Hyde Park Avenue to
                                      the
     M.B.T.A. Railroad, Odd.
                                        19
                                        12
                                         6
                                        2
                                    02131
     From Hyde Park Avenue
     M.B.T.A. Railroad, Even.
                                        18
                                         7
                                         5
                                         2
                                    02131
Blakeville Street, Dor., Public way, from 150
```

Bowdoin Street to 58 Olney Street.

Blanchard Street, Rox., Public way, from 64 Bartlett Street to 40 Norfolk Street.

Blanche Street, Dor., Public way, from opposite 55 Everdean Street to 116 Victory Road.

Blandford Street Steps, B.P., Public way, from near 700 Beacon Street at the bridge crossing over the Massachusetts Turnpike to Blandford Street (Now Discontinued).

Blanvon Road, W.R., Public way, from 299 Hyde Park Avenue to approximately 208 feet northwesterly at the M.B.T.A. Railroad.

Odd Even

Blenford Road, Bri., Public way, from 125 Colborne Road at 24 Melton Road to the rear of 28 Priscilla Road.

```
28 - 52
                                      21
                                       11
                                        9
                                        4
                                   02135
33 - 41
                                      21
                                      13
                                        9
                                        4
                                   02135
```

Bloomfield Street, Dor., Public way, from 451 Geneva Avenue to 50 Greenbrier Street.

Bloomington Street, Dor., Public way, from 32 Tolman Street to 985 William T. Morrissey Boulevard.

Blossom Court, B.P., Public way, from Blossom Street between Emerson Place and William Cardinal O'Connell Way to approximately 270 feet northeasterly.

Blossom Street, B.P., Public way, from opposite 236 Cambridge Street to near 275 Charles Street.

Bluefield Terrace, Dor., Public way, from 75 Gladeside Avenue to 34 Ridgeview Avenue.

Street	WdPrec	Dist PWD Zip	Street	Wd	Prec Dist PWD Zip
				453 - 577	12 7
				478 - 658	7 3/10 02121 14
Blue Hill Avenue, Dor., Rox., W.R., P way, from 409 Dudley Street to 530 I Street at Mattapan Square. Note; the bridge crossing over the M.B.	River .T.A.			660 - 680	3 4 3/10 02121
Railroad, near Woodhaven Street, is unde care, control and custody of the MassDO Franklin Park side.	т the Г. 12 7			000 - 080	14 6 4 3
0 1 - 65, 35 - 130	3 3/10 2121 8			682 - 760	02121 14 7 4
	7 7 3/10			762 - 788	3 02121 14
2 - 34	2119 8 5 7				7 4 3 02124
67 - 249	3/10 2119 12 4			783 - 939, 798 - 870	14 9 4 7
	7 3/10 2119			890 - 966	02124 14 10
134 - 218, 230 - 292	13 1 7 3/10			947 - 1141	4 7 02124 14
253 - 279	2119 12 6 7				11 4 7 02124
281 - 345	3/10 2119 12			968 - 1138	14 12 4
0	6 7 3/10 2121			1140 - 1170	7 02124 14 13
294 - 310	13 1 7 3/10			1143 - 1175	4 7 02124 14
312 - 428	2121 14 1			1113 1173	14 4 7
	4 3/10 2121 12			1177 - 1305	02124 14 14 4
	2 7 3/10			1178 - 1246	7 02126 14
430 - 476	2121 14 1 4				5 4 7 02126
	3/10 2121			1248 - 1282	14 14 4

Blue Ledge Drive to southeasterly.

Prec Dist PWD Zip

Bodwell Street, Dor., Public way, from 92

Bird Street to 410 Columbia Road.

```
3
3
02125
```

Bogandale Road, W.R., Public way, from 2160 Centre Street to approximately 785 feet southeasterly.

Bolster Street, Rox., Public way, from opposite 28 Mozart Street to 10 Wyman Street.

*Bolton Place, Chsn., Private way, from 133 High Street to northeasterly.

Bolton Street, S.B., Public way, from 47 Dorchester Street to opposite 100 West Second Street at A Street.

Note; the portion of Bolton Street, from a point approximately 325 southeast of opposite 100 West Second Street at A Street to a point approximately 127 feet northwest of opposite 135 B Street, has been discontinued as a public way.

Bonad Road, Dedham, W.R., Private way, from Lower East Street (in the Town of Dedham) to a point near the rear of 5341 Washington Street (in the City of Boston).

Bonad Road, W.R., Public way, from 443 Weld Street to the Boston and Brookline Boundary Line.

Bonair Street, W.R., Public way, from 51 Dwinell Street to 741 Veterans of Foreign Wars Parkway.

***Bond Drive,** S.B., Private way, from Courthouse Way to Marina Park Drive.

Bond Street, B.P., Public way, from near 1 Hanson Street to 2A Milford Street.

Border Street, E.B., Public way, from 5 Condor Street to 60 Sumner Street.

Boston Street, Dor., S.B., Public way, from 716 Columbia Road at Edward Everett Square to opposite 598 Dorchester Avenue at Andrew Square.

1 - 45 7

Prec Dist PWD Zip

```
5
02127
2 - 174, 79 - 215
7
8
2
3
02125
176 - 274, 221 - 273
7
9
2
2
3
02125
```

Boston Fish Pier, S.B., Private way, from 212 Northern Avenue to northeasterly.

Boston University Bridge, from 785 Commonwealth Avenue (in the City of Boston) to Memorial Drive (in the City of Cambridge.

Note; this bridge, is under the care, control and custody of the D.C.R.

Boston Wharf Road, S.B., Public way, from Seaport Boulevard to approximately 300 feet southwest of 381 Congress Street at West Service Road.

Bostonia Avenue, Bri., Public way, from 54 Breck Avenue to approximately 285 feet southeast of 12 Regal Street.

*Boswell Lane, Chsn., Private way, from 146 Bunker Hill Street to Concord Avenue.

Bosworth Street, B.P., from 45 Province Street to 100 Tremont Street. Public way, from 100 Tremont Street to Chapman Place. *Private way, from Chapman Place to 45 Province Street.

Bothwell Road, Bri., Public way, from 237 Faneuil Street to 19 Hobson Street.

Boulevard Terrace, Bri., Public way, from opposite 196 Allston Street to 1462 Commonwealth Avenue.

Bourne Street, W.R., Public way, from Neponset Avenue opposite 628 Canterbury Street to 89 Walk Hill Street.

1 - 21. 2 - 216 19 7
6
2
02130
25 - 215 19
6
2
02130
02130

Bournedale Road, W.R., Public way, from Northbourne Road opposite 40 Bourne Street to opposite 259 Wachusett Street.

Bourneside Street, Dor., Public way, from 114 Melville Avenue to 228 Park Street.

1 - 31. 2 - 40 16 1 3 7 43 17 3 4 7

Boutwell Street, Dor., Public way, from 215 Neponset Avenue to 142 Train Street.

```
3
02119
```

Bowker Street, B.P., Public way, from opposite 24 New Chardon Street to Sudbury Street.

Bowman Street, Dor., Public way, from 12 Blackwell Street to 35 Chickatawbut Street.

Boxford Terrace, W.R., Public way, from 235 Park Street to approximately 230 feet southwesterly.

Boyd Street, Dor., Public way, from 106 Dakota Street to 101 Westville Street.

Boyden Street, Dor., Public way, from 68 Callender Street to 71 Woodrow Avenue.

Boyle Street, Chsn., Public way, from 29 Cordis Street to 52 Pleasant Street.

Boyle Way, S.B.

Note; see Mary Boyle Way.

***Boylston Place,** B.P., Private way, from 124 Boylston Street to southeasterly.

Boylston Place, W.R., Public way, from 156 Boylston Street to approximately 254 feet northeasterly.

Wd

*Boylston Square, B.P., Private way, from 32 Boylston Street to opposite 660 Washington Street

Boylston Street, B.P., Rox., Public way, from 200 Brookline Avenue near Park Drive to opposoite 636 Washington Street.

Note; from Dalton Street to the southwesterly line of Massachusetts Avenue, is under the care, control and custody of the MassDOT.

Note; from Hemenway Street and Ipswich Street to Ipswich Street at 1241 Boylston Street opposite Park Drive, is under the care, control and custody of the D.C.R.

Note; from a point approximately 240 feet northeast of Brookline Avenue to Brookline Avenue, is under the care, control and custody of the D.C.R.

Street	WdPrec Di	st PWD Zip	Street	Wd	Prec Dist PWD Zip
891 - 999	1 02116 5				6 2 02130
	9 8 1			Boynton Street, W.R., Public was McBride Street to 136 South Street	ay, from 103 eet.
998 - 1130	02115 4 6 8			11 10 6	
1005 - 1113	1 02115 5			2 02130 Brackett Street, Bri., Public	way from
	10 8 1			opposite 357 Faneuil Stre Washington Street.	et to 583
1115 - 1361	02115 5 2			22 7 9	
1134 - 1154	8 1 02215 4			4 02135 Bradbury Street, Bri., Public v	vay, from 81
110.	7 8 1			Franklin Street to 52 Mansfield S Odd	Street. 22 2
1240 - 1352	02215 5 2			France	9 4 02134
1365 - 1399	8 1 02215 21			Even	22 1 8 4
1303 - 1377	1 8 1			Braddock Park , B.P., Public Carleton Street to 437 Columbus	02134 way, from
1385 - 1400	02215 21 1			4 3	Avenue.
	8 1 02215			2 1 02116	
Boylston Street , W.R., Public Centre Street to 3161 Washin	ngton Street.			Bradeen Street, W.R., Public wa Washington Street to approxima southeasterly.	
1 - 27	19 3 6 2			19 11	
2 - 56A	02130 19 1			5 2 02131	
21 107 50 107	6 2 02130			Bradeen Street Footway, W.R., from 60 Bradeen Street to Brook	
31 - 107, 58 - 106	19 4 6 2			19 11 5 2	
119 - 219	02130 11 6			02131 Bradfield Avenue, W.R., Public	
120 220	6 2 02130			1540 Centre Street to 963 South	SUCCI.
120 - 220	11 4			6	

```
2
02131
```

*Bradford Circle, W.R., Private way, from between 979 and 987 South Street to approximately 175 feet northerly.

Bradford Road, Dor., Private way, from 150 River Street to the rear of 168 River Street.

Bradford Street, B.P., Public way, from 254 Shawmut Avenue to opposite 50 Waltham Street.

Bradlee Court, H.P., Public way, from 81 Bradlee Street to approximately 240 feet northeasterly.

Bradlee Lane, H.P., Public way, from 61 Bradlee Street to approximately 235 feet northeasterly.

Bradlee Park, H.P., Public way, from 49 Bradlee Street to approximately 235 feet northeasterly.

Bradlee Street, Dor., Public way, from 39 School Street to between 389 and 407 Washington Street at Algonquin Square.

 Bradlee Street, H.P., Public way, from Meacham Street at 138 Bradlee Street near American Legion Highway to 54 Safford Street.

Bradshaw Street, Dor., Public way, from 56 Esmond Street to opposite 128 Glenway Street.

Bradston Street, Rox., from opposite 99 Atkinson Street to the junction of 850 Massachusetts Avenue and 70 Southampton Street.

Note; this street, is under the care, control and custody of the MassDOT.

***Bradstreet Avenue,** W.R., Private way, from 65 Mt. Hope Street to southwesterly.

Bradwood Street, W.R., Public way, from 316 Belgrade Avenue to opposite 64 Colberg Avenue.

Braeburn Road, H.P., Public way, from 75 Myopia Road to approximately 140 feet

southwest of Chestnut Street. Braemore Road, Bri., Public way, from 14 Road to opposite Chiswick Commonwealth Avenue. Odd Even Braewood Street, H.P., Public way, from 58 Austin Street to 38 Braeburn Road. Bragdon Street, Rox., Public way, from 114 Amory Street to 3003 Washington Street. Brahms Street, W.R., from 4597 Washington Street to northwest of 41 Nikisch Avenue. Public way, from 4597 Washington Street to 41 Nikisch Avenue. *Private way, from 41 Nikisch Avenue to northwesterly. Brainard Street, H.P., Public way, from opposite 61 Cleveland Street to 253 Reservation Road. Brainerd Road, Bri., Public way, from 227 Harvard Avenue to 244 Kelton Street. 1 - 75, 2 - 12

```
Wd
      42 - 132, 83 - 123
                                          21
                                            8
                                            9
                                            8
                                       02134
Braintree Street, Bri., Public way, from 95
 Everett Street to 20 Franklin Street.
 22
 2
 9
 4
 02134
Branch Street, B.P., Public way, from 17
 Charles Street to 2 Spruce Street.
 5
 3
 8
 1
 02108
Branchfield Street, Dor., Public way, from
 Butler Street at the M.B.T.A. Railroad to 24
 Medway Street.
 17
 13
 3
 7
 02124
*Brandywyne Drive, E.B., Private way, from
 864 Saratoga Street to 910 Saratoga Street.
 13
 1
 9
 02128
Brannon-Harris Way, B.P., Private way, from
 589 Shawmut Avenue to northwesterly.
 Note; this way, is under the care, control and
 custody of the B.H.A.
 9
 3
 02118
Branton Street, Dor., Public way, from 586
 Gallivan Boulevard to 134 Minot Street.
 16
 9
 3
 02122
Brattle Way, B.P., Public way, from 65
 Cambridge Street to 40 Hawkins Street.
 Note; this way, is a public footway.
 3
 6
```

```
1
02114
```

Braves Field Way, B.P., Private way, from Babcock Street at the rear of 1001 Commonwealth Avenue to 8 Harry Agganis Way.

Bray Street, Rox., Public way, from 1900 Columbus Avenue to 3025 Washington Street.

Brayton Road, Bri., Public way, from 119 Kenrick Street to the Boston and Newton Boundary Line.

Breck Avenue, Bri., Public way, from opposite 60 Brayton Road to 610 Washington Street.

1 - 151, 32 - 154

22

4

9

4

02135

2 - 26

7

9

4

02135

Breed Square, E.B., at the junction of Bennington Street, Breed Street and Saratoga Street.

Breed Street, E.B., Public way, from 1010 Bennington Street to 176 Gladstone Street.

Bremen Street, E.B., Public way, from Curtis Street to between 230 and 239 Sumner Street.

1 - 161. 2 - 86

1

```
100 - 162
                                            4
                                            1
                                            9
                                       02128
      165 - 311, 172 - 312
                                            1
                                            5
                                            1
                                            9
                                       02128
      319 - 545, 320 - 550
                                           10
                                            1
                                            9
                                       02128
      551 - 659, 552 - 664
                                            1
                                           11
                                            1
                                            9
                                       02128
Bremen Terrace, W.R., Public way, from 50
```

Bremen Terrace, W.R., Public way, from 50 Orchardhill Road to approximately 180 feet northeasterly.

Brent Street, Dor., Public way, from opposite 28 Melbourne Street to 660 Washington Street.

1 - 49, 2 - 46 64 - 82, 65 - 101

Brenton Street, Dor., Public way, from 172 Glenway Street to opposite 124 Greenwood Street.

Brentwood Street, Bri., Public way, from 231 Everett Street to 116 Franklin Street.

Brewer Street, W.R., Public way, from 20 Burroughs Street to 21 Eliot Street.

```
8
6
2
02130
```

*Brewery Lane, Rox., Private way, from Alliance Way to Amory Street.

Brewster Street, S.B., Public way, from 526 East Eighth Street to 501 East Seventh Street.

Briarcliff Terrace, Dor., Public way, from 9 Gladeside Avenue to opposite 7 Ridgeview Avenue.

Brier Road, W.R., Public way, from 200 La Grange Street to between 140 and 185 St. Theresa Avenue.

Odd 20
5
6
6
02132
Even 20
10
6
6
02132

*Briggs Place, B.P., Private way, from 242 Shawmut Avenue to southeasterly.

Brigham Circle, Rox.

Note; see Francis G. Hanlon Square.

Brigham Street, E.B., Public way, from Ruth Street at the rear of 210 Marginal Street to 177 Webster Street.

Brighton Avenue, Bri., Public way, from 460 Cambridge Street to 1103 Commonwealth Avenue.

Wd

1 - 59, 2 - 80	21
	3
	9
	4
	02134
61 - 261	21
	4
	9
	4
	02134
84 - 188	21
	5
	9
	4
100 001	02134
190 - 264	21
	6
	9
	4
	02134

Brighton Square, Bri., at the junction of Academy Hill Road and Chestnut Hill Avenue.

Note; also know as George A. Wilson Square.

Brighton Street, Chsn., from 89 Cambridge Street to Maffa Way.

Public way, from 89 Cambridge Street to Perkins Street and after an interval, from a point approximately 310 feet southeast of Caldwell Street to Maffa Way.

*Private way, from Perkins Street to approximately 292 feet northerly.

Brimmer Street, B.P., Public way, from 84 Beacon Street to 112 Pinckney Street.

Brinsley Street, Dor., Public way, from 151 Columbia Road to 142 Washington Street.

Brinton Street, Rox., from 2856 Washington Street to approximately 165 feet southeast of Codman Park.

Public way, from 2856 Washington Street to approximately 75 feet southeast of Codman Park.

*Private way, from a point approximately 75 feet southeast of Codman Park to approximately 90 feet southeasterly.

Broad Street, B.P., Public way, from the John F. Fitzgerald Expressway Surface Road to 113 State Street.

ic Bircci.	
1 - 77	3
	6
	1
	1
	02109
2 - 70	3
	6
	1
	1
	02109
72 - 112, 79 - 149	3
	6
	1
	1
	02110

*Broadlawn Park, W.R., Private way, from a point approximately 620 feet south of the Boston and Newton Boundary Line to the Boston and Newton Boundary Line.

Broadway, B.P., S.B., Public way, from 8 Piedmont Street to opposite 78 Charles Street South and after an interval, from Albany Street across the Fort Point Channel to Dorchester Avenue at West Broadway.

Brock Street, Bri., Public way, from 94 Oakland Street to 487 Washington Street.

 Brockton Street, Dor., from 770 Cummins Highway to northeasterly.

Public way, from 770 Cummins Highway to approximately 206 feet northeast of Messinger Street.

Private way, from the end of the public way to northeasterly.

Bromfield Street, B.P., Public way, from 102 Tremont Street to 369 Washington Street.

Bromley Street, Rox., Public way, from 31 Heath Street to 38 New Heath Street.

Bronx Road, W.R., Public way, from opposite 51 Birchland Avenue to 2253 Centre Street.

```
1 - 29 20
5
6
2
02132
2 - 48, 23 - 51 20
16
6
2
02132
```

Brook Avenue, Dor., Public way, from 493 Dudley Street to 571 Dudley Street.

```
1 - 61, 2 - 62
                                        5
                                        7
                                        3
                                   02119
63 - 87
                                       13
                                        1
                                        7
                                        3
                                   02125
64 - 136, 89 - 135
                                       13
                                        2
                                        7
                                   02125
```

*Brook Street, W.R., Private way, from 76 Mt. Hope Street to approximately 797 feet northeasterly.

Brookdale Street, W.R., Public way, from 193 Florence Street to opposite 156 Sycamore Street.

1 - 23 19 13 5 2 02131 2 - 60, 29 - 59 19 10 5 2 02131

Brook Farm Road, W.R., Public way, from near 585 Baker Street to 330 Corey Street.

Brookfield Street, W.R., Public way, from 830 South Street to 49 South Fairview Street.

Brookford Street, Dor., Rox., Public way, from 188 Blue Hill Avenue to 77 Howard Avenue.

Brookledge Street, Rox., Public way, from near and opposite 118 Elm Hill Avenue to 268 Humboldt Avenue.

Brookley Road, W.R., Public way, from 297 Forest Hills Street to between and opposite 3521 and 3553 Washington Street.

11

6 2

02130

Brookline Avenue, B.P., Rox., Public way, from 645 Beacon Street and 540 Commonwealth Avenue at Kenmore Square to the Boston and Brookline Boundary Line.

Wd

Note; from a point approximately 300 feet northeast of Park Drive to a point approximately 180 feet southwest of Riverway (this the portion of Brookline Avenue that goes across Park Drive), is under the care, control and custody of the D.C.R.

Note; the bridge and its approaches over the Massachusetts Turnpike between Lansdowne Street and Newbury Street, are under the care, control and custody of the MassDOT.

Brook Marshall Road, Rox., Public way, from Melnea Cass Boulevard to Raynor

Note; the portion of Brook Marshall Road at Melnea Cass Boulevard has pedestrian access only.

Brooks Street, Bri., Public way, from 307 Faneuil Street to near 460 North Beacon Street.

Note; the portion of Brooks Street, from near 460 North Beacon Street to the Massachusetts Turnpike, is under the care, control and custody of the D.C.R.

ouy of the D.C.R.	
1 - 71, 2 - 58	22
	11
	9
	4
	02135
62 - 144, 87 - 147	22
	7
	9
	4
	02135

Brooks Street, E.B., Public way, from 282 Bremen Street to between 97 and 121 Condor Street.

eet.	
1 - 69, 2 - 70	1
	5
	1
	9
	02128
71 - 113, 74 - 112	1
	6
	1
	9
	02128
116 - 200, 141 - 155	1
,	7
	1
	9
	02128
125 - 139	1
	9
	1
	9
	02128
157 - 231, 202 - 246	1
10, 201, 202 210	8
	1
	9
	02128
	02120

Brooksdale Road, Bri., Public way, from 228 Parsons Street to 17 Ranelegh Road.

Brookside Avenue, W.R., from opposite 186 Boylston Street to southwesterly.

Public way, from opposite 186 Boylston Street to 157 Green Street.

*Private way, from 157 Green Street to southwesterly.

Brookstone Street, W.R., Private way, from 3968 Washington Street to southeasterly.

Brookvale Street, Dor., Public way, from 2092 Dorchester Avenue to between 21 and 37 Hutchinson Street.

Brookview Street, Dor., Public way, from 1059 Blue Hill Avenue to between 436 and 468 Harvard Street.

Brookway Footpath, W.R., Public way, from Brookway Terrace to 335 Hyde Park Avenue.

Brookway Road, W.R., from Brookway Terrace near 173 Brookway Road to 3904 Washington Street.

Public way, from Brookway Terrace near 173 Brookway Road to a point approximately 95 feet southwest of Aldwin Road.

*Private way, from 3904 Washington Street to approximately 95 feet southwest of Aldwin Road.

Brookway Terrace, W.R., Public way, from Brookway Footpath to 173 Brookway Road.

Brown Avenue, W.R., Public way, from near 229 Florence Street at Ridge Street to 292 Poplar Street.

```
19
10
5
2
02131
```

*Brown Terrace, W.R., Private way, from 11 Seaverns Avenue to southwesterly.

Brown Way, Dor.

Note; see Louis D. Brown Way.

Browning Avenue, Dor., Public way, from between 37 and 45 Bernard Street to 116 Wales Street.

Odd	14
	7
	4
	3
	02124
Even	14
	2
	4
	3
	02124

Brownson Terrace, W.R., Public way, from 16 Allandale Street to approximately 500 feet southerly and northwesterly.

Bruce Street, Dor., Public way, from 324 Ashmont Street to 61 Wrentham Street.

Brucewood Street, W.R., Public way, from 10 Rickerhill Road to 530 Veterans of Wars Parkway.

xway.	
1 - 27	20
	19
	6
	6
	02132
2 - 76, 31 - 75	20
	20
	6
	6
	02132

Brunswick Street, Dor., Rox., Public way, from 244 Columbia Road to approximately 316 feet northwesterly and after an interval, from between 43 and 61 Normandy Street to

approximately 270 feet northwest of 575 Warren Street.

```
1 - 67, 20 - 68

2

7

3/10

02121

77 - 211, 78 - 210

14

3/10

02121
```

Brush Hill Terrace, H.P., from between 232 and 256 Dana Avenue to the Boston and Milton Boundary Line.

Public way, from between 232 and 256 Dana Avenue to 128 Neponset Avenue.

*Private way, from 128 Neponset Avenue to the Boston and Milton Boundary Line.

*Brushwood Circle, H.P., Private way, from 965 Metropolitan Avenue to approximately 305 feet southwesterly.

Bryant Road, W.R., Public way, from 139 Stimson Street to approximately 270 feet northeasterly.

Bryon Road, Newton, W.R., Private way, from between 200 and 300 La Grange Street to between 200 and 300 La Grange Street, with a branch extending southwesterly.

Note; the portion of Bryon Road, from between 200 and 300 La Grange Street to between 200 and 300 La Grange Street, is within the City of Newton and the portion of Bryon Road, from 62 Bryon Road extending southwesterly, is within the City of Boston.

Buchanan Road, W.R., Public way, from 1369 Centre Street to 25 Morey Road.

```
6
6
02131
```

Buckingham Street, H.P., Public way, from 161 Neponset Valley Parkway to 104 Readville Street.

*Buckley Avenue, Rox., Private way, from 2 Johnson Avenue to northeasterly and southwesterly.

Bucknam Street, Rox., Public way, from 90 Fisher Avenue to 11 Lawn Street.

*Buick Street, B.P., Private way, from 881 Commonwealth Avenue to approximately 471 feet northeasterly.

Bulfinch Place, B.P., Public way, from 15 New Chardon Street to opposite 15 Sudbury Street. **Note**; this street, is a public footway only.

Bullard Street, Dor., Public way, from 52 Bowdoin Avenue to opposite 105 Bowdoin Street.

*Bullock Street, S.B., Private way, from Butler Street to D Street.

*Bumstead Court, B.P., Private way, from opposite 2 Boylston Street to northwesterly.

*Bungalow Road, W.R., Private way, from opposite 25 Camp Road to near 85 Overlook Road.

Bunker Street, H.P., Private way, from Neponset Valley Parkway near 1724 River Street to southeast of Manila Avenue.

Odd 18
19
5
8
02136
Even 18
20
5
8
02136

Bunker Hill Court, Chsn., Public way, from between 314 and 322 Bunker Hill Street to approximately 163 feet southwesterly.

Bunker Hill Street, Chsn., Public way, from Lowney Way to opposite 525 Main Street at Medford Street.

02129

Bunker Hill Industrial Park, Chsn., Public way, from 420 Rutherford Avenue to approximately 1,825 feet southwesterly and northwesterly.

332 - 366

Burard Street, W.R., Public way, from opposite 152 Dent Street to 580 La Grange Street.

Burbank Street, Rox., Public way, from Edgerly Road between Norway Street and Westland Avenue to 64 Hemenway Street.

straine i i veride to o i i reinen i a g	Street.
1 - 41	4
	5
	7
	10
	02115
2 - 82	4
	7
	8
	10
	02115
49 - 75	4
	6
	8
	10
	02115

Burgess Street, Dor., Public way, from 630 Dudley Street to 37 Leyland Street.

Burgoyne Street, Dor., Public way, from 365 Ashmont Street to 104 Beaumont Street.

Burke Street, Rox., Public way, from between 716 and 748 Columbus Avenue to 1011 Tremont Street.

Burke Street, S.B.

Note; see Reverend Richard A. Burke Street.

Burke's Court, E.B., Private way, from 84 Everett Street to northeasterly.

Burley Street, W.R., Public way, from 76 Dale Street to 355 Metropolitan Avenue.

Burlington Avenue, B.P., Public way, from 121 Brookline Avenue to approximately 506 feet northwesterly.

21 8 02215

Burmah Street, Dor., Public way, from 95 Edgewater Drive to approximately 341 feet northwesterly.

Burnett Street, W.R., from 3553 Washington Street to 3585 Washington Street.

Public way, from 3553 Washington Street to 3585 Washington Street.

*Private way, from 59 Burnett Street to southwesterly.

Burney Street, Rox., from 1502 Tremont Street to southwesterly.

Public way, from between 59 and 73 Delle Avenue to 1502 Tremont Street.

Private way, from 56 Delle Avenue to southwesterly.

```
WdPrec Dist PWD Zip
                                                                                                   Wd
                   Street
                                                                   Street
                                                                                          Odd
 10
 2
 8
 10
 02120
                                                                                          Even
Burnham Place, S.B., Public way, from 476
 East Third Street to approximately 153 feet
 northerly.
 6
 5
 2
 5
                                                                                     20
 02127
                                                                                     6
                                                                                     6
Burnside Avenue, W.R., Public way, from 27
                                                                                     6
 Peak Hill Road to 234 Weld Street.
                                                                                     02131
 20
 6
 6
 6
 02131
Burr Street, W.R., Public way, from 37
 Boylston Street to opposite 55 Spring Park
                                                                                          Even
 Avenue.
 19
 4
 6
 6
 02130
*Burrage Street, W.R., Private way, from 572
                                                                                     12
 Centre Street to northeasterly.
                                                                                     4
 19
                                                                                     10
 5
                                                                                     02119
 6
 2
 02130
Burrell Street, Dor., Public way, from 524
 Dudley Street to between 202 and 273
                                                                                     Street.
 Norfolk Avenue.
                                           8
     1 - 35
                                                                                     northeasterly.
                                           5
                                           7
                                                                                     22
                                           3
                                                                                     13
                                      02119
                                                                                     9
     2 - 106, 39 - 105
                                           8
                                                                                     4
                                           6
                                                                                     02135
                                           7
                                           3
                                      02119
*Burrill Place, S.B., Private way, from 165 I
 Steet to westerly.
                                                                                     19
                                                                                     6
 7
                                                                                     6
 2
```

Burroughs Street, W.R., Public way, from 697

Centre Street to 100 Pond Street.

```
5
                                           6
                                           2
                                      02130
                                          19
                                           8
                                           6
                                           2
                                      02130
Burrwood Road, W.R., Public way, from 11
 Gretter Road to 18 Morey Road.
Burt Street, Dor., Public way, from 101
 Ashmont Street to 800 Washington Street.
                                          17
                                           9
                                           3
                                           7
                                      02124
                                         17
                                         11
                                           4
                                           7
                                      02124
*Burton Avenue, Rox., Private way, from 27
 Copeland Street to southeasterly.
Burton Street, Bri., from 725 Washington
 Street to northeasterly.
Public way, from 725 Washington Street to
 approximately 225 feet northeast of Bellamy
Private way, from the end of the public way to
Burwell Road, W.R., Public way, from 108
 Church Street to 115 Theodore Parker Road.
 02132
Bushnell Street, Dor., Public way, from 1894
 Dorchester Avenue to 25 Weyanoke Street.
     1 - 83, 2 - 82
                                         16
```

84 - 100, 85 - 99

Business Street, H.P., Public way, from 1318 River Street opposite Gordon Avenue to 1502 River Street opposite Hillis Road.

of Burect opposite Hills Road.	
1 - 35, 2 - 40	18
	18
	5
	8
	02136
39 - 133, 44 - 136	18
	19
	5
	8
	02136

*Business Terrace, H.P., Private way, from 68 Business Street to southeasterly.

Bussey Street, W.R., Public way, from between 380 and 563 South Street to Walter Street between 1200 Centre Street and 2 Weld Street.

Note; this street, passes through the Arnold Arboretum.

Buswell Street, B.P., Public way, from 64 Mountfort Street at 15 Arundel Street to 74 St. Mary's Street (in the Town of Brookline).

***Butland Court,** S.B., Private way, from 141 O Street to westerly.

*Butler Row, B.P., Private way, from Butler Square to 100 State Street.

Butler Square, B.P., Public way, from Butler Row to 55 Chatham Street.

Butler Street, Dor., Public way, from opposite 98 Richmond Street to the Butler Street Walkway and from the Butler Street Walkway to 46 Ventura Street.

*Butler Street, S.B., Private way, from Cypher Street between D Street and E Street to Fargo Street between D Street and E Street.

Butler Street Walkway, Dor., Public way, from 68 Butler Street across the M.B.T.A. Railroad to Branchfield Street.

***Buttonwood Court,** Dor., Private way, from 45 Buttonwood Street to northeasterly.

Buttonwood Street, Dor., Public way, from 10 Crescent Avenue to 19 Locust Street.

```
1 - 51, 7 - 50 13
7
3
3
02125
72 - 162, 87 - 161 7
8
```

*Byron Street, B.P., Private way, from 70 Brimmer Street to 16 River Street.
5
5
8
1
02108
Byron Street, E.B., Public way, from 138
Coleridge Street to near 121 William F. McClellan Highway.
41 - 114, 45 - 205
11
1
9
02128
140 - 210
12
9
02128

Wd

Prec Dist PWD Zip

Wd

C Street, S.B., Public way, from 54 Old Colony Avenue to 51 West Seventh Street and after an interval, from 230 West Broadway to New Cypher Street.

Cypiler Street.	
1 - 325	6
	2
	2
	5
	02127
2 - 330	6
	1
	2
	5
	02127

Cabot Street, Rox., Public way, from 1004 Tremont Street near 110 Hammond Street to approximately 163 feet southwesterly and after an interval, from opposite 83 Ruggles Street to Whittier Street.

et to willtheir Bireet.	
1 - 195, 84 - 154	9
	4
	7
	10
	02120
2 - 76	9
	3
	7
	10
	02120
156 - 266, 197 - 291	9
	5
	7
	10
	02120

Caddy Road, Dor., Public way, from 17 Monson Street to between 46 and 58 Sanford Street.

*Cahners Place, B.P., Private way, from 219 Columbus Avenue to opposite 35 Stanhope Street.

Calder Street, W.R., Public way, from 24 American Legion Highway to 829 Blue Hill Avenue.

Caldwell Street, Chsn., Public way, from Maffa Way to 71 Perkins Street.

Caledonian Avenue, W.R., from 1440 Veterans of Foreign Wars Parkway to southeast of 3 Laurie Avenue.

Public way, from 1440 Veterans of Foreign Wars Parkway to 3 Laurie Avenue.

*Private way, from 3 Laurie Avenue to southeasterly.

Call Street, W.R., Public way, from 142 Carolina Avenue opposite Williams Street to near 116 McBride Street.

Callahan Tunnel, B.P., E.B., from Cross Street to Porter Street.

Note; this tunnel, is under the care, control and custody of the MassDOT.

Callender Street, Dor., Public way, from 1000 Blue Hill Avenue to Tucker Street.

Caltha Road, Bri., Public way, from opposite 25 Undine Road to approximately 350 feet southerly.

Calumet Street, Rox., Public way, from 260 Parker Hill Avenue to 724 Huntington Avenue opposite 1643 Tremont Street.

1 - 131, 2 - 136 10 3 8 10 02120 133 - 213, 140 - 234 10 5

*Calvin Place, S.B., Private way, from 44 Stillings Street to 47 Thomson Street.

Calvin Road, W.R., Public way, from 84 Louder's Lane to 93 Westchester Road.

Cambria Street, Rox., Public way, from 1044 Boylston Street at 134 Massachusetts Avenue to beneath the Dalton Street Bridge.

Cambridge Street, B.P., Public way, from Somerset Street and Sudbury Street to 100 West Cedar Street at Charles Circle.

or count street at charles choic.	
1 - 135, 155 - 191, 218	3
	6
	1
	1
	02114
141 - 151, 199 - 363	3
	5
	8
	1
	02114
222 - 342	5
	4
	8
	1
	02114
350 - 362	5
	5
	1
	1
	02114

Cambridge Street, Bri., Public way, from the Boston and Cambridge Boundary Line to 288 Washington Street.

Note; the portion of Cambridge Street, from Lincoln Street to Soldiers Field Road, is under the care, control and custody of the MassDOT.

1 - 295, 2 - 330 22

1

9

303 - 491	4 02134 22 2 9
334 - 450	4 02134 21 4 9
460 - 616, 501 - 667	4 02134 21 6 9
624 - 630	4 02134 21 9
632 - 780	4 02134 21 9
697 - 717	4 02135 22 6 9
731 - 779	4 02135 22 3 9 4
	4 02135

Cambridge Street, Chsn., Public way, from Maffa Way at Sullivan Square near 572 Rutherford Avenue to the Boston and Somerville Boundary Line.

1 1 02129

*Cambridge Street Avenue, B.P., Private way from 309 Cambridge Street to Charles Street at Charles Circle.

*Cambridge Terrace, Bri., Private way, from 542 Cambridge Street to 12 Imrie Road.

Camden Street, B.P., Public way, from 561 Shawmut Avenue to approximately 398 feet northwest of 627 Columbus Avenue at the M.B.T.A. Railroad.

```
1 - 239, 2 - 138
                                        3
                                        7
                                        1
                                   02118
140 - 240
                                        9
                                        4
                                   02118
```

*Camelia Road, H.P., Private way, from 25 Birchcroft Road to Trelawney Street between Blake Street and Laurel Avenue.

Camelot Court, Bri., Public way, from 79 Gordon Street to 110 Warren Street.

Cameron Street, Dor., Public way, from 141 Hancock Street to approximately 165 feet southwest of Tovar Street.

*Camp Road, W.R., Private way, from near and opposite 221 Cottage Road to near 25 Spring Road at the rear and opposite 71 Stimson Street.

*Canaan Street, Dor., Private way, from 102 Livermore Street to southeast of 182 Savannah Street.

Canal Street, B.P., Public way, from 125 Causeway Street to New Chardon Street.

*Candor Place, W.R., Private way, from 305 Chestnut Avenue to northwesterly.

Canterbury Lane, W.R., Public way, from Canterbury Street to Morton Street.

Canterbury Street, W.R., Public way, from opposite 500 Morton Street to 1 Grew Avenue opposite 363 Poplar Street.

Franklin Park side only, from American

Prec Dist PWD Zip

```
Capen Place, Dor., Public way, from 31 Capen
               approximately
 Street
        to
                                185
 southwesterly.
```

Capen Street, Dor., Public way, from opposite 253 Norfolk Street to 12 Wilmington Avenue.

Nortoik Succi to 12 Willing	ton Avenue.
1 - 121, 60 - 118	17
	10
	4
	7
	02124
2 - 50	17
	7
	4
	7
	02124
120 - 158, 123 - 157	17
	12
	3
	7
	02124

Capital Street, W.R., from 488 Baker Street to between 952 and 1100 Veterans of Foreign Wars Parkway.

Public way, from 488 Baker Street to approximately 342 feet southwesterly.

*Private way, from the end of the public way to between 952 and 1100 Veterans of Foreign Wars Parkway.

Capstan Way, S.B., Private way, from Fid Kennedy Avenue to South Jetty.

Note; this way, is not for public use.

Cardington Street, Rox., Public way, from 5 Cobden Street to approximately 218 feet northeasterly at Fenner Street.

Carleton Street, B.P., Private way, 43 Braddock Park to 34 Yarmouth Street. Note; this street, is under the care, control and

custody of the M.B.T.A.

Carlford Road, W.R., Public way, from 311 Hyde Park Avenue to approximately 210 feet northwesterly at the M.B.T.A. Railroad.

Carlisle Street, Rox., Public way, from 504 Warren Street to approximately 406 feet northeasterly.

Carlos Street, Dor., Public way, from 156 Callender Street to opposite 146 Woodrow Avenue.

Carlotta Street, Dor., Public way, from 355 Centre Street to approximately 221 feet southeasterly.

Carlson Circle, W.R., Public way, from opposite 174 Church Street to opposite 350 Weld Street.

Carlson Road, H.P., Public way, from the Boston and Milton Boundary Line to approximately 75 feet southwesterly.

Carmel Street, Rox., Public way, from near 73 Delle Avenue to 1528 Tremont Street.

```
8
10
02120
```

Carmela Lane, Dor., Public way, from 54 Bailey Street to 14 Burt Street.

Carmen Street, Dor., Public way, from 48 Norwell Street to 25 Vassar Street.

*Carney Court, Chsn., Private way, from Medford Street between Monument Street and Polk Street to O'Reilly Way between Monument Street and Polk Street.

Note: this court, passes through a Housing Development.

Carol Avenue, Bri., Public way, from Allston Street between Melvin Avenue and Summit Avenue to 1526 Commonwealth Avenue.

Carol Circle, W.R., Public way, from 4959 Washington Street to approximately 460 feet northwesterly.

Carolina Avenue, W.R., Public way, from Call Street at Everett Street and Williams Street to 62 South Street.

1 - 137 11 2 - 142 19 *Carolina Place, W.R., Private way, from 111 Carolina Avenue to southeasterly.

*Carolina Square, W.R., Private way, from 7 Carolina Avenue to southeasterly.

Carpenter Street, S.B., Public way, from 10 General William H. Devine Way to 15 Preble Street.

Carroll Street, W.R., Public way, from 293 Vermont Street to 886 Veterans of Foreign Wars Parkway.

Carrolton Road, W.R., Public way, from 30 Schiller Road to the Boston and Dedham Boundary Line.

Carruth Street, Dor., Public way, from 235 Ashmont Street to 410 Gallivan Boulevard.

Carson Street, Dor., Public way, from 44 Crescent Avenue to Sydney Street between Crescent Avenue and Moseley Street.

Wd

```
WdPrec Dist PWD Zip Street
                  Street
 3
02125
Carter Street, Chsn., Public way, from 108
Cambridge Street to opposite 40 Roland
Street.
2
 7
 1
02129
Carver Street, B.P., Public way, from 162
Boylston Street to approximately 100 feet
southerly.
5
 1
 2
 1
 02116
*Cary Place, Chsn., Private way, from 127
High Street to northeasterly and southeasterly.
6
1
 1
02129
Cary Street, W.R., Private way, from Forest
Hills Avenue to 16 Yale Terrace.
8
6
 2
02130
Caryll Street, Dor., Public way, from opposite
53 Maryknoll Street to 1087 Morton Street.
 17
 14
3
 7
02126
Casey Highway, W.R.
  Note; see Monsignor William J. Casey
 Highway.
Caspar Street, W.R., Public way, from 30
 Addington Road to 790 Veterans of Foreign
 Wars Parkway.
 20
 17
 6
 6
02132
Caspian Way, Dor., Public way, from 176
```

Savin Hill Avenue to approximately 56 feet

northeast of 20 Rockmere Street at Savin Hill

Park.

13

```
10
 3
 3
 02125
Cass Street, W.R., from 2205 Centre Street to
 92 Spring Street.
Public way, from 2205 Centre Street to 20
 Powell Street.
*Private way, from opposite 20 Powell Street
 to 92 Spring Street.
     1 - 93
                                          20
                                          16
                                           6
                                           6
                                       02132
     2 - 110, 95 - 111
                                          20
                                           5
                                           6
                                      02132
Cassnet Street, Dor., Public way, from 52
 Dickens Street to approximately 160 feet
 northerly.
 15
 8
 3
 3
 02122
Castle Court, B.P., Public way, from East
 Berkeley Street between Shawmut Avenue
 and Tremont Street to Emerald Court.
 5
 1
 7
 02118
*Castle Court, E.B., Private way, from 166
 Everett Street to southeasterly.
 1
 02128
Castlegate Road, Dor., Public way, from 490
 Blue Hill Avenue to opposite 190 Normandy
 Street at 53 Washington Street.
 14
 3
 4
 3
 02121
Castle Rock Street, Dor., Public way, from 10
 Caspian Way to 9 Grampian Way.
 13
 10
 3
 3
```

Castleton Street, W.R., Public way, from 234 Jamaicaway to 351 South Huntington Avenue.

Cataumet Street, W.R., from 215 Pond Street at 5 Arborway to approximately 460 feet northeasterly.

Public way, from 215 Pond Street at 5 Arborway to approximately 270 feet northeasterly.

*Private way, from the end of the public way to approximately 190 feet northeasterly.

Catawba Street, Rox., Public way, from Charlame Street to 10 Laurel Street.

*Catbird Court, W.R., Private way, from West Main Street to West Main Street.

*Catenaccia Way, W.R., Private way, from opposite and near 113 Morton Street to northwesterly.

Cathedral Square, B.P., at the junction of Union Park Street and Washington Street.

Catherine Street, W.R., Public way, from 133 Bourne Street to opposite 70 Florian Street.

12 6

02131

Caton Street, H.P., Public way, from 144 Hollingsworth Street to 645 River Street.

Causeway Street, B.P., Public way, from 164 Prince Street to 150 Staniford Street at Lomasney Way.

Cawfield Street, Dor., Public way, from opposite 10 Eastman Street to opposite 23 Elder Street.

Cazenove Street, B.P., Public way, from 77 Chandler Street to approximately 275 feet northwesterly at the M.B.T.A. Railroad.

Cedar Avenue, Dor., Private way, from 126 Bowdoin Avenue at 303 Geneva Avenue to 120 Olney Street.

*Cedar Park, Rox., Private way, from 114 Cedar Street to 40 Highland Park Street. **Note:** there is a branch to Cedar Park, from 3 Cedar Park to northwesterly.

```
WdPrec Dist PWD Zip Street
                   Street
 11
 1
 10
 02119
Cedar Place, Dor., Public way, from 61 Bird
 Street and 69 Monadnock Street to the
 M.B.T.A. Railroad.
      Odd
                                         13
                                          5
                                          7
                                          3
                                     02125
     Even
                                         15
                                          1
                                          7
                                          3
                                     02125
*Cedar Road, W.R., Private way, from 51
 Chestnut Road to opposite 119 Dana Road.
 15
 6
 6
 02132
Cedar Square, Rox., Private way, from
 between and opposite 7 and 21 Juniper Street
 to opposite 45 Thornton Street.
 5
 7
 10
 02119
Cedar Street, Chsn., Public way, from 6
 Bartlett Street to 27 High Street.
 2
 3
 1
 1
 02129
Cedar Street, Dor., Public way, from opposite
 197 Manchester Street to 101 River Street.
 17
 14
 3
 7
 02126
Cedar Street, Rox., Public way, from 100
 Terrace Street to 2665 Washington Street.
     1 - 69, 2 - 26
                                          5
                                          7
                                         10
```

28 - 102, 71 - 95

```
Wd
     99 - 177, 104 - 178
                                         11
                                         1
                                         7
                                        10
                                     02119
*Cedarcrest Circle, W.R., Private way, from
 opposite
           22 Cedarcrest Road
 approximately 540 feet southwesterly.
 20
 3
 6
 6
 02132
*Cedarcrest Lane, W.R., Private way, from
 41 Cedarcrest Road to West Boundary Road.
 20
 3
 6
 6
 02132
*Cedarcrest Road, W.R., Private way, from
 West Boundary Road to 82 Woodley Avenue.
 20
 3
 6
 6
 02132
*Cedarcrest Terrace, W.R., Private way,
 from 70 Cedarcrest Road to approximately
 240 feet southwesterly.
 20
 3
 6
 6
 02132
Cedar Grove Street, Dor., Public way, from 1
 Hill Top Street at Hallet-Davis Street to 23
 Whitridge Street.
 16
 12
 3
 02124
Cedar Lane Way, B.P., Public way, from 59
 Chestnut Street to approximately 170 feet
 northwest of 115 Pinckney Street.
    Note; from 115 Pinckney Street to
 approximately 170 feet northwesterly, is a
public footway only.
 5
 5
 8
 02108
```

Cedarwood Road, W.R., Public way, from 19 Hillcroft Road to 10 Moss Hill Road.

Cedric Street, Rox., Public way, from opposite 63 Langdon Street to opposite 60 Magazine Street.

Odd	8
	5
	7
	10
	02119
Even	8
	6
	7
	10
	02119

Cedrus Avenue, W.R., Public way, from 174 Walworth Street to approximately 628 feet southeast of Washington Street.

20
9
5
6
02131
18
10
5
6
02131

*Cefalo Road, W.R., Private way, from 1689 Centre Street to approximately 423 feet northwesterly.

Celia Road, W.R., Public way, from 200 Bellevue Street to approximately 210 feet northeasterly.

*Cemetery Lane, Dor., Private way, from 984 Washington Street to the Dorchester South Cemetery.

Cemetery Road, W.R., Public way, from opposite 297 Forest Hills Street to Morton Street (southeast of the Forest Hills Rotary).

Cenacle Road, Bri., Public way, from 185 Lake Street to 31 Willoughby Street.

Centervale Park, Dor., Public way, from 31 Bourneside Street to between 5 and 13 Upland Avenue.

Centola Street, Bri., Public way, from 60A Leo M. Birmingham Parkway to approximately 150 feet easterly.

Central Avenue, Dor., Public way, from 70 River Street to the Boston and Milton Boundary Line.

Central Avenue, H.P., Public way, from 655 Metropolitan Avenue and 71 Westminster Street to 1185 River Street.

1 - 17, 2 - 18 19 - 89, 20 - 90 94 - 150, 97 - 117

Central Square, E.B., at the junction of Bennington Street, Border Street, Liverpool Street, Meridian Street, Porter Street and Saratoga Street.

Note; this square, is also called, William C. Kelly Square.

Central Street, B.P., Public way, from Atlantic Avenue (the remaining portion of Atlantic Avenue, at it's original location, before it was relocated, in "1971") between Milk Street and State Street to 36 Broad Street.

Central Wharf, B.P., Private way, from 248 Atlantic Avenue to Boston Harbor.

Centre Avenue, Dor., Public way, from 197 Centre Street to 1683 Dorchester Avenue.

Centre Court, Dor., Public way, from 386 Centre Street to approximately 220 feet northerly.

*Centre Lane, W.R., Private way, from 2330 Centre Street to approximately 379 feet southeasterly.

*Centre Place, Dor., Private way, from 218 Centre Street to northwesterly.

*Centre Place, Rox., Private way, from 61 Centre Street to northwesterly.

Centre Street, Dor., Public way, from 411 Adams Street to opposite 607 Washington Street at Codman Square and to opposite 369 Talbot Avenue at Codman Square.

Centre Street, Rox., W.R., Public way, from 50 John Eliot Square opposite 205 Roxbury Street to Columbus Avenue at Heath Street and after an interval, from 1542 Columbus Avenue to the Boston and Dedham Boundary Line

Note; the portion of Centre Street, from the Arborway to the Veterans of Foreign Wars Parkway, is under the care, control and custody of the D.C.R.

Street	WdPrec Dist PWD Zip	Street	Wd	Prec Dist PWD Zip
315 - 339	10 6 6		021	6 32 20
324 - 360, 341 - 399	0 2 02130 10 9 6		021	12 6 6
364 - 456	2 02130 19 1 6		021	14 6 6
401 - 515, 462 - 502	2 02130 19 3 6		021	5 6 6
512 - 534	2 02130 19 4 6		021	16 6 6
535 - 697, 542 - 620	2 02130 19 5		2300 - 2000, 2423 - 2079	5 6 6
622 - 670, 674 - 754	6 2 02130 19 6		*Centre Street Terrace, Rox., Private w. from opposite 137 Centre Street to 1 Marcella Street.	
701 - 881	6 2 02130 19 8		11 1 7 10 02119	
762 - 880, 887 - 895	6 2 02130 19 9 6		Centre Terrace, W.R., Public way, from 22 Centre Street to approximately 604 for southeasterly.	
902 - 1198, 911 - 1161	2 02130 19 2 6		5 6 6 02132	70
1171 - 1449, 1509 - 1633	2 02130 20 6		Cerdan Avenue, W.R., Public way, from 1 Weld Street to approximately 170 for southwest of 2 Peak Hill Road.	78 eet
1200 - 1518, 1453 - 1507	6 6 02131 20 1		6 6 6 02131	
1520 - 1736, 1651 - 1735	5 6 02131 20 7		Cerina Road, W.R., Public way, from 2 Lamartine Street to between 9 and Oakdale Street.	
1741 - 1889, 1744 - 1884	6 6 02132 20 18 6		6 6 2 02130	

```
Ceylon Street, Dor., Public way, from near
 126 Bird Street to 310 Columbia Road.
      1 - 31, 2 - 32
                                          13
                                           4
                                           7
                                           3
                                      02125
      33 - 105, 34 - 106
                                          14
                                           1
                                           4
                                           3
                                       02125
Chamberlain Street, Dor., Public way, from
```

25 Algonquin Street to 30 Harvard Street.

Chamblet Street, Dor., Public way, from 38 Hartford Street to opposite 90 Magnolia Street.

Champlain Circle, Dor., Public way, from opposite 21 School Street to approximately 150 feet southeasterly.

Champney Place, B.P., Private way, from 43 Anderson Street to westerly.

Champney Street, Bri., Public way, from 431 Faneuil Street to 28 Justin Road.

Chandler Street, B.P., Public way, from 312 Columbus Avenue to approximately 400 feet northeast of Berkeley Street.

```
1 - 87, 2 - 98
                                          5
                                          1
                                          2
                                          1
                                    02116
101 - 139, 100 - 152
                                          4
                                          1
```

*Channel Street, S.B., Private way, from Harbor Street to approximately 247 feet northwesterly.

*Channel Center Street, S.B., Private way, from Binford Street to Iron Street.

Chapel Place, B.P., Private way, from 165 Friend Street to northeasterly.

Chapel Road, H.P., Public way, from 64 Farrar Avenue to opposite 125 Safford Street.

Chapin Avenue, W.R., from opposite 458 La Grange Street to 20 Mt. Vernon Street. Public way, from 20 Mt. Vernon Street to Preston Road.

*Private way, from opposite 458 La Grange Street to Preston Road.

Chapman Place, B.P., Public way, from Bosworth Street to 52 School Street.

Chappie Street, Chsn., Public way, from 385 Bunker Hill Street to 478 Medford Street.

```
02129
```

Charbonnier Street, Chsn., Public way, from 436 Main Street to 472 Main Street.

Charlame Place, Rox., Public way, from opposite 140 Charlame Street to approximately 172 feet southwesterly.

Charlame Street, Rox., Public way, from 12 Catawba Street to opposite 27 Laurel Street.

Charlemont Street, Dor., Public way, from near 51 Delmont Street to 113 Minot Street.

Charles Circle, B.P., at the junction of Cambridge Street, Charles Street, Embankment Road and the Longfellow Bridge.

Note; this circle, is under the care, control and custody of the D.C.R.

*Charles Road, Dor., Private way, from 183 Norfolk Street to northwesterly.

Charles Street, B.P., Public way, from opposite 200 Boylston Street to Leverett Circle.

Note; from a point approximately 30 feet south of the southerly line of Silver Place to Leverett Circle, is under the care, control and custody of the D.C.R.

```
3 - 29
                                       5
                                       3
                                       8
                                   02114
2 - 176, 31 - 175
                                       5
                                       8
                                   02114
183 - 401
                                       3
                                       5
                                       8
                                   02114
From Beacon Street to Boylston Street. 5
                                         8
                                    02114
```

Wd

Charles Street, Chsn., Public way, from opposite 411 Bunker Hill Street to between and opposite 472 and 504 Main Street.

Charles Street, Dor., Public way, from 1461 Dorchester Avenue to 462 Geneva Avenue.

Charles Street, H.P., Public way, from 18 Roxana Street to Town Street.

Charles Street Footway, Dor., Public way, from 23 Charles Street to 7 Toledo Terrace.

Note; this footway, goes around the Grover Cleveland School.

*Charles Street Place, Chsn., Private way, from 461 Main Street to approximately 280 feet northeasterly.

Charlesbank Road, B.P., from 170 Charles Street to David G. Mugar Way.

Note; this is a park road, is under the care, control and custody of the D.C.R.

From Charles Street to the Longfellow Bridge. 3
5
8
1
02114
From the Longfellow Bridge to Embankment Road. 5
8
1
02114
1
02114

Charles Ernest Andrews Footbridge, E.B., Public way, from 158 Wordsworth Street to 175 Wordsworth Street.

Charlesgate, B.P., Rox., the portion of the Parkway, southwest of Massachusetts Avenue, from the Charles River to the Back Bay Fens.

Note; this is a park road, is under the care, control and custody of the D.C.R.

Charlesgate East, B.P., Rox., from 1111 Boylston Street to near 30 Ipswich Street and after an interval, from near 425 Newbury Street to Charlesgate.

Note; this is a park road, is under the care, control and custody of the D.C.R.

Charlesgate West, B.P., Rox., from James J. Storrow Memorial Drive at Charlesgate to near 523 Newbury Street.

Note; this is a park road, is under the care, control and custody of the D.C.R.

5 10 8 10 02215

Charles Park Road, W.R., Public way, from 99 Rivermoor Street at Gardner Street to 1249 Veterans of Foreign Wars Parkway.

Wd

Charles River Avenue, Chsn., Public way, from near 75 Constitution Road to approximately 375 feet southeasterly.

Charles River Dam, B.P., Cambridge, from Charles Street at Leverett Circle (in the City of Boaton) to Land Boulevard (in the City of Cambridge).

Note; this dam, is under the care, control and custody of the D.C.R.

*Charles River Square, B.P., Private way, from Embankment Road between 32 Embankment Road and 141 Revere Street to approximately 200 feet easterly.

Note; there is a branch to Charles River Square, from 16 Charles River Square to between 117 and 141 Revere Street.

Charlesview Street, Bri., Public way, from 110 Bigelow Street to between 54 and 120 Newton Street.

Odd 22
11
9
4
02135
Even 22
13
9
4
02135

Charlotte Street, Dor., Public way, from 706 Blue Hill Avenue to opposite 50 Bradshaw Street.

Charme Avenue, W.R., Public way, from 61 Neponset Avenue to opposite 60 Starbird Avenue.

Charter Street, B.P., Public way, from 556 Commercial Street to 392 Hanover Street.

1 - 23, 2 - 24 3 23 - 115, 26 - 114 3

Chase Street, Dor., Public way, from opposite 226 East Cottage Street to 17 Willis Street.

Odd 13
6
3
3
02125
Even 7
9
2
3
02125

Chatham Row, B.P., Public way, from between 55 and 61 Chatham Street to 148 State Street.

Chatham Street, B.P., Public way, from 8 Commercial Street to 21 Merchants Row.

Chaucer Street, E.B., Public way, from 28 Moore Street to William F. McClellan Highway.

Chauncy Street, B.P., Public way, from 50 Essex Street to 55 Summer Street.

Wd

*Cheever Court, E.B., Private way, from 357 Sumner Street to southwesterly.

Chellman Street, W.R., Public way, from 56 Addington Road to 760 Veterans of Foreign Wars Parkway.

Chelmsford Street, Dor., Public way, from 722 Adams Street to opposite 19 Charlemont Street.

Chelsea Court, E.B., Private way, from 154 Chelsea Street to northwesterly.

Chelsea Street, Chsn., Public way, from New Rutherford Avenue at City Square to Terminal Street.

Chelsea Street, E.B., Public way, from 50 Maverick Square to the Chelsea Street Bridge.

 Prec Dist PWD Zip

4 02134

```
        Chester
        Street, Street
        Bri., Public way, from 35 Ashford
        Street to 1177 Commonwealth Avenue.

        1 - 83, 2 - 50
        21

        3
        9

        4
        02134

        62 - 110, 89 - 103
        21

        4
        4

        4
        4

        4
        4

        4
        4

        4
        4

        4
        4

        4
        4
```

Chesterfield Street, H.P., Public way, from Neponset Valley Parkway between Buckingham Street and Milton Street to 91 Vallaro Road.

1 - 61, 2 - 114	18
	20
	5
	8
	02136
65 - 111	18
	19
	5
	8
	02136

Chesterton Street, Rox., Public way, from Allerton Street between Gerard Street and Pompeii Street to 911 Massachusetts Avenue.

Chestnut Avenue, Rox., W.R., Public way, from 278 Centre Street at Wyman Place to 58 Green Street.

7 6 2 30
2
19
4
6
2
30
10
9
6
2
30
19
1
6
2
30
19
6
6
2
30

Chestnut Place, Bri., Private way, from 48 Winship Street to southeasterly.

*Chestnut Place, W.R., Private way, from 221 Chestnut Avenue to westerly.

*Chestnut Road, W.R., Private way, from 48 Linden Road to Oak Road between Cottage Road and Pond Road.

Chestnut Square, W.R., from 202 Chestnut Avenue to 226 Chestnut Avenue.

Public way, from 202 Chestnut Avenue to approximately 283 feet southwest of 5 Glenvale Terrace.

*Private way, from the end of the public way to 226 Chestnut Avenue.

Chestnut Street, B.P., Public way, from David G. Mugar Way to 21 Walnut Street.

Chestnut Street, Chsn., Public way, from Lowney Way at 28 Adams Street to 7 Monument Square.

1 - 21, 2 - 20 2
1
1
1
02129
22 - 72, 25 - 73
2
3
1
1
02129

Chestnut Street, W.R., from 203 Perkins Street to the Boston and Brookline Boundary Line.

Note; this is a park road, under the care, control and custody of the D.C.R.

Odd	19
	3
	6
	2
	02130
Even	10
	9
	6
	2
	02130

*Chestnut Terrace, W.R., Private way, from 235 Lamartine Street to northwesterly.

Chestnut Hill Avenue, Bri., Public way, from 360 Washington Street to the Boston and Brookline Boundary Line.

1 - 31, 2 - 56	22
	22 3 9 4
	9
	4
	02135
35	22
	9
	9
	4
	02135
41 - 81, 66 - 184	21
	13
	9
	4
	02135
83 - 225	22
	9 9
	9
	4
	02135
190 - 210	21
	15
	9
	4
	02135
229 - 348	21
	16
	9
	4
	02135

230 - 340	21
	16
	9
	4
	02135
350 - 374	21
	15
	9
	4
	02146
351 - 381	21
	16
	9
	4
	02146
392 - 402	21
3,2 102	14
	9
	4
	02146
	02140

Wd

Chestnut Hill Driveway, Bri., from Beacon Street, going around the Chestnut Hill Reservoir to 1950 Commonwealth Avenue.

Note; this is a park road, under the care, control and custody of the D.C.R.

Cheverus Road, Dor., Public way, from near 1709 Dorchester Avenue to approximately 378 feet southwesterly.

*Chickamauga Park, Rox., Private way, from 153 Highland Street to approximately 180 feet northwesterly.

Chickatawbut Street, Dor., Public way, from 40 Glide Street to 361 Neponset Avenue.

1 - 47, 2 - 30	16
	10
	3
	7
	02122
32 - 82 1/2, 49 - 81	16
	9
	3
	7
	02122

Chilcott Place, W.R., Public way, from 3160 Washington Street to approximately 477 feet southeasterly.

Child Street, H.P., Public way, from 12 Chestnut Street to 215 Reservation Road.

Child Street, W.R., Public way, from 89 Call Street to 90 South Street.

*Children's Way, Rox., Private way, from 43 Binney Street to Shattuck Street.

Chilton Road, W.R., from 678 Veterans of Foreign Wars Parkway to 625 Weld Street. Public way, from Maple Street between Avalon Road and Corey Street to 625 Weld Street.

*Private way, from Maple Street between Avalon Road and Corey Street to 678 Veterans of Foreign Wars Parkway.

Chipman Street, Dor., Public way, from 68 Norfolk Street to opposite 62 Torrey Street.

*Chisholm Lane, W.R., Private way, from 35 Chisholm Road to 30 Highfield Road.

Chisholm Road, W.R., Public way, from 15 Cornell Street to opposite 438 Poplar Street.

Chisholm Terrace, W.R., Public way, from 31 Chisholm Road to approximately 143 feet northwesterly.

Wd

Chiswick Road, Bri., Public way, from opposite 122 Englewood Avenue to approximately 94 feet northwest of Chiswick Terrace.

Chiswick Terrace, Bri., Public way, from 197 Chiswick Road to 45 Portina Road.

Chittick Road, H.P., Public way, from 842 Truman Parkway to approximately 435 feet southeast of 96 Washington Street.

6 - 40, 15 - 49

18

18

5

8

02136

68 - 138, 71 - 139

18

17

5

8

02136

Chmielinski Square, S.B.

Note; see Reverend John M. Chmielinski Square.

Choice Way, Rox., Public way, from Ruggles Street to Whittier Street.

Chopin Plaza, Rox., Public way, at the junction of Huntington Avenue and Massachusetts Avenue.

Note; in front of Symphony Hall.

Christopher Street, Dor., from 1534 Dorchester Avenue to northeast of 12 Sturtevant Street.

Public way, from 1534 Dorchester Avenue to approximately 286 feet northeasterly and after an interval, from opposite 309 Adams Street to 11 Sturtevant Street.

Private way, from 12 Sturtevant Street to northeasterly.

*Christy Lane, H.P., Private way, from 110 Turtle Pond Parkway northwesterly.

*Church Avenue, S.B., Private way, from 357 West Broadway to southwesterly.

*Church Court, Chsn., Private way, from 109 Warren Street to northeasterly.

Church Green, B.P., at the junction of Bedford Street, Lincoln Street and Summer Street.

Church Street, B.P., Public way, from opposite 27 Columbus Avenue to 351 Tremont Street.

Church Street, Dor., Public way, from Adams Street at 339 Bowdoin Street at Eaton Square to 23 East Street.

Church Street, H.P., from 1557 River Street to 66 Sunnyside Street.

Public way, from 1557 River Street to 48 Hillis Road.

*Private way, from 63 Hillis Road to 66 Sunnyside Street.

Church Street, W.R., Public way, from opposite 1646 Centre Street to the Boston and Brookline Boundary Line.

1 - 61 2 - 50 84 - 220, 95 - 229

Churchill Road, W.R., Public way, from 64 St. Theresa Avenue to approximately 444 feet northeasterly.

Ciao Footway, E.B.

Note; see Reverend Anthony Ciao Footway.

*Circuit Avenue, H.P., Private way, from Commonwealth Road to Ruskin Road.

Circuit Square, Rox., Private way, from 34 Circuit Street to opposite 47A Circuit Street.

Circuit Street, Rox., Public way, from 39 Walnut Avenue to opposite 2591 Washington Street.

City Square, Chsn., bounded by Chelsea Street, Harvard Street, Main Street, New Rutherford Avenue and Park Street.

City Hall Avenue, B.P., Public way, from Court Square (at the rear of 45 School Street at Pie Alley) to 31 School Street.

*City Point Court, S.B., Private way, from near 881 East First Street to southerly.

 *City View Road, Bri., Private way, from opposite 269 Summit Avenue to approximately 298 feet southwesterly.

Clancy Road, Dor., Public way, from 14 Pleasant Hill Avenue to 935 Washington Street

Clapp Street, Dor., Public way, from 221 Boston Street to 1200 Massachusetts Avenue.

Odd 7
8
2
3
02125
Even 7
9
2
3
02125

Clare Avenue, H.P., W.R., Public way, from opposite 969 Canterbury Street at Navarre Street to opposite 21 Collins Street.

Claremont Park, B.P., Public way, from Claremont Street to 535 Columbus Avenue.

Claremont Street, B.P., Private way, from Private Alley No. 536 to 29 Wellington Street.

Note; this street, is under the care, control and custody of the M.B.TA..

Clarence Street, Rox., Public way, from 436 Dudley Street to 113 George Street.

```
8
5
7
3
02119
```

*Clarendon Park, W.R., Private way, from 178 Metropolitan Avenue to 77 Whitford Street

Clarendon Square, B.P., at the junction of Clarendon Street and Columbus Avenue.

Clarendon Street, B.P., Public way, from James J. Storrow Memorial Drive to 557 Tremont Street.

Note; the portion of Clarendon Street, from 180 Beacon Street to James J. Storrow Memorial Drive, is under the care, control and custody of the D.C.R.

Claridge Terrace, Dor., Public way, from 17 Wentworth Street to approximately 199 northwesterly.

Clark Street, B.P., Public way, from near 300 Commercial Street to 391 Hanover Street.

Clarken Court, Chsn., Public way, from 314A Bunker Hill Street to approximately 155 feet southwesterly.

Clarkson Street, Dor., Public way, from 80 Barry Street to opposite 27 Hendry Street.

Clarkwood Street, Dor., Public way, from 1268 Blue Hill Avenue to 495 Norfolk Street.

Claron Street, W.R., Public way, from 531 Beech Street to opposite 32 Hautevale Street.

Claxton Street, W.R., Public way, from Brookway Road between Aldwin Road and Elven Road to 3936 Washington Street.

Odd 19
11
5
2
02131
Even 19
7
6
2
02131

```
*Clay Street, H.P., Private way, from 56
 Harvard Avenue to 1188 Hyde Park Avenue.
 18
 13
 5
 8
 02136
Claybourne Street, Dor., Public way, from 11
 Bowdoin Street to Park Street between
 Greenbrier Street and Washington Street.
      1 - 105, 34 - 60
                                          1
                                          4
                                          3
                                     02124
     2 - 22
                                         15
                                          5
                                          4
                                          3
                                     02124
      74 - 110
                                         17
                                          3
                                          4
                                          3
                                     02124
Claymont Terrace, Dor., Public way, from
 145 Neponset Avenue to 21 Queen Street.
 16
 5
 3
 7
 02122
Claymoss Road, Bri., Public way, from 1619
 Commonwealth Avenue to opposite 23
 Monastery Road.
     1 - 27
                                         21
                                         10
                                          9
                                          4
                                      02135
     2 - 86, 31 - 91
                                         21
                                         11
                                          9
                                          4
                                     02135
Clayton Place, Dor., Private way, from 54
 Clayton Street to southeasterly.
                                         15
     1 - 3
                                          6
                                          3
                                          3
                                      02122
     2
                                         15
                                          8
                                          3
                                          3
                                     02122
Clayton Street, Dor., Public way, from 67
 Greenwich Street to 51 Park Street.
```

1 - 39, 2 - 48

```
Wd
                                          3
                                          3
                                      02122
     41 - 89, 50 - 90
                                         15
                                          8
                                          3
                                          3
                                      02122
     91 - 131, 92 - 132
                                         16
                                          2
                                          3
                                          3
                                      02122
Clearwater Drive, Dor., Public way, from
 opposite 77 Maryknoll Street to 1111 Morton
 Street.
 17
 14
 3
 7
 02126
Clearway Street, Rox., from Belvidere Street
to 200 Massachusetts Avenue.
Public way, from 200 Massachusetts Avenue to
Dalton Street.
*Private way, from Dalton Street to Belvidere
Street.
 4
 6
 8
 10
 02115
Cleary Square, H.P., at the junction of Hyde
 Park Avenue and River Street.
 18
 12/18
 5
 8
 02136
*Cleaves Street, W.R., Private way, from
 2037 Columbus Avenue to 4 School Street
 Place.
 11
 5
 10
 02119
Clematis Street, Dor., Public way, from 291
 Centre Street to opposite 29 Whitten Street.
 16
 4
 3
 02122
Clement Avenue, W.R., from 152 Park Street
 to 641 West Roxbury Parkway.
Public way, from 152 Park Street to 73
 Anawan Avenue.
```

```
*Private way, from 74 Anawan Avenue to 641
 West Roxbury Parkway.
 20
 11
 6
 6
 02132
Clementine Park, Dor., Public way, from near
 168 Centre Stree to opposite 3 Dayton Street.
 17
 6
 4
 02124
Clermont Street, Dor., Public way, from 51
 Bailey Street to opposite 38 Fuller Street.
 11
 4
 7
 02124
Cleveland Circle, Bri., at the junction of
 Beacon Street, Chestnut Hill Avenue and
 Sutherland Road.
 2.1
 16
 9
 4
 02146
*Cleveland Park, Rox., Private way, from 4
Cleveland Street to southeasterly.
 12
 1
 7
 10
 02119
Cleveland Place, B.P., Public way, from 16
Margaret Street to 17 Snow Hill Street.
 3
 1
 1
 02113
Cleveland Street, H.P., Public way, from 37
 Brainard Street to 1385 River Street.
 18
 12
 5
 8
 02136
Cleveland Street, Rox., Public way, from 28
 Moreland Street to 37 Winthrop Street.
 12
 1
```

```
10
 02119
Clevemont Avenue, Bri., Public way, from 19
Everett Street to approximately 202 feet
```

southeasterly. 22 2 9 4 02134 Cliffmont Street, W.R., from between 1002 and 1022 Canterbury Street to 60 Grew Avenue. Public way, from between 1002 and 1022 Canterbury Street to approximately 1,183 feet southwesterly, *Private way, from the end of the public way to 60 Grew Avenue. 18 9 5 8 02131 Clifford Street, H.P., Public way, from 223 Neponset Valley Parkway to approximately 250 feet southwest of 59 Millstone Road. 18 20 5 8 02136 Clifford Street, Rox., Public way, from 165 Blue Hill Avenue to 300 Warren Street. 12 4 7 10 02119 Clifton Street, Dor., Rox., Public way, from 51 Shirley Street to 71 Clifton Street at Batchelder Street and from a point approximately 350 feet east and south of 71 Clifton Street at Batchelder Street to opposite 675 Dudley Street at the Uphams Corner M.B.T.A. Railroad Station. 1 - 15, 21 - 121, 38 - 100 8 5 7 3 02119 2 - 36, 17 - 19 8 6 7 3 02119 Cliftondale Street, W.R., Public way, from 35

Kittredge Street to 24 Rosecliff Street.

*Clinton Place, Chsn., Private way, from near 83 Cambridge Street to 40 Perkins Street. Note; vehicular access from 40 Perkins Street only.

Clinton Street, B.P., Public way, from the John F. Fitzgerald Expressway to opposite 20 North Street.

Odd 3
6
1
1
02109
Even 3
1
1
1
02109

Clipper Ship Lane, E.B., Public way, from Monsignor Albert A. Jacobbe Road to opposite 156 Sumner Street.

Clive Street, W.R., Public way, from 47 Boylston Street to opposite 69 Spring Park Avenue.

Clover Street, Dor., Public way, from 756 Gallivan Boulevard to 24 Minot Street.

Cobden Street, Rox., Public way, from 291 Walnut Avenue to opposite 2989 Washington Street.

Cocoanut Grove Lane, B.P., Private way, from opposite 18 Piedmont Street to Shawmut Street.

Wd

Codman Park, Rox., Public way, from 11 Brinton Street to approximately 61 feet southwest of 15 Townsend Street.

Codman Square, Dor., at the junction of Centre Street, Norfolk Street, Talbot Avenue and Washington Street.

Codman Street, Dor., Public way, from 88 Gallivan Boulevard to Nevada Street between and opposite Driscoll Drive and Fendale Avenue.

Codman Hill Avenue, Dor., Public way, from opposite 165 Milton Avenue to 905 Washington Street.

Coffey Street, Dor., Public way, from 283A Neponset Avenue to 14 Newhall Street.

Cohasset Street, W.R., Public way, from 73 Albano Street to 27 Corinth Street.

Colberg Avenue, W.R., Public way, from 234 Belgrade Avenue to between 684 and 700 West Roxbury Parkway.

Colbert Street, W.R., Public way, from 1680 Centre Street to 87 Guernsey Street.

Colborne Path, Bri., Public way, from 68 Colborne Road to 111 Nottinghill Road.

Colborne Road, Bri., Public way, from 52 Blenford Road to 1677 Commonwealth Avenue.

Colburn Street, Rox., Private way, from 872 Huntington Avenue to approximately 125 feet southeasterly and from 40 South Huntington Avenue to approximately 168 feet northeasterly.

Colby Road, W.R., Public way, from 1453 Centre Street to 160 Weld Street.

1 - 21, 22 - 26 20 2 - 20 20

Colchester Street, H.P., Public way, from 237 Neponset Valley Parkway to approximately 240 feet southwest of 67 Millstone Road.

Colebrook Street, S.B., Public way, from 151 H Street to approximately 223 feet westerly.

Coleman Street, Dor., Public way, from 118 Hamilton Street to 12 Hendry Street.

1 - 19, 2 - 20	15
	4
	3
	3
	02125
23 - 99, 24 - 96	15
	3
	3
	3
	02125

Coleridge Street, E.B., from 1 Short Street to approximately 200 feet northeast of 186 Wordsworth Street.

Coleus Park, Dor., Public way, from opposite 119 Intervale Street to 99 Lawrence Avenue.

Colgate Road, W.R., Public way, from 3969 Washington Street to approximately 461 feet northwesterly at the M.B.T.A. Railroad.

Collins Street, H.P., Public way, from 870 Hyde Park Avenue to approximately 330 feet northeast of 115 Bradlee Street.

```
8
02136
```

Colliston Road, Bri., Public way, from 78 Kilsyth Road to 27 Lanark Road.

Colonel Michael J. McDonough Way, S.B.,

Private way, from General Lawrence J. Logan Way between Monsignor Dennis F. O'Callaghan Way and Old Colony Avenue to Old Colony Avenue between General William H. Devine Way and General Lawrence J. Logan Way.

Note; this street, passes through a Housing Development.

Colonial Avenue, Dor., Public way, from New England Avenue between Mallard Avenue and Southern Avenue to 287 Talbot Avenue.

Colorado Street, Dor., from 654 Cummins Highway to 90 Mattapan Street.

Public way, from 90 Mattapan Street to 55 Monterey Avenue and after an interval, from 88 Messinger Street to approximately 480 feet southwesterly.

*Private way, from 56 Monterey Avenue to near 83 Messinger Street and from a point approximately 480 feet southwest of 88 Messinger Street to 654 Cummins Highway.

```
1 - 157, 20 - 158 18
3
7
7
02126
161 - 273, 162 - 274 18
21
5
7
```

Columbia Road, Dor., S.B., Public way, from 612 Blue Hill Avenue to Marine Park at Farragut Road and William J. Day Boulevard.

Note; from Edward Everett Square (the junction of Boston Street, Columbia Road, East Cottage Street and Massachusetts Avenue) to Old Colony Avenue, is under the care, control and custody of the MassDOT.

re, control and custody of the Ma	ssDOT.
1 - 15, 2 - 164	14
	3
	4
	3
	02121
21 - 111	14
	6
	4
	3
115 162	02121
115 - 163	14
	4
	4
	02121
165 205 166 210	02121 14
165 - 295, 166 - 310	
	1 4
	3
	02121
317 - 499, 320 - 490	15
317 - 499, 320 - 490	13
	3
	3
	02125
500 - 588, 505 - 589	13
200 200, 202 203	5
	7
	3
	02125
592 - 700, 595 - 701	7
,	10
	7
	3
	02125
703 - 801, 708 - 800	7
	9
	2
	3
	02125
802 - 898	7
	8
	2 3
900 975	02125
809 - 875	13
	7 3
	3
	02125
900 - 916	
200 210	7 8 2
	2
	3
	02127
928 - 1180, 939 - 1297	7
,	7
	2
	7 2 5 02127
	02127

Street	WdPrec	Dist PWD Zip	Street	Wd	Prec Dist PWD Zip
1188 - 1238	7 6				1 02116
	2 5			195 - 389	4 2
1240 - 1326)2127 7				2 1
	4 2			280 - 380	02116 4
(5 02127				1 2
1299 - 1519, 1328 - 1478	7 3				1 02116
	2 5			399 - 475, 400 - 450	4 3
1482 - 1518)2127 7				2
	2 2			474 - 560, 479 - 559	02116 4
	5)2127				4 7
1522 - 1812, 1523 - 1849	7 1				1 02118
	2 5			561 - 575, 564 - 574	9 2
1824 - 1890, 1851 - 1889	02127 6				7 1
	9 2			576 - 622, 577 - 629	02118 9
(5)2127				3 7
Columbia Square, Dor., at the junction Columbia Road, Dudley Street and Stou				620 724 621 721	10 02118
Street.	<i>y</i> •••			630 - 734, 631 - 731	9 4 7
7/13 5/10					10 02118
7 3				733 - 841, 736 - 834	9 4
02125	C				7 10
Columbia Street, H.P., Private way, opposite 980 American Legion Highw				1167 - 1499, 1206 - 1430	02120 11
104 Navarre Street.				1107 1199, 1200 1130	1 7
8 5					10 02120
8 02136				1432 - 1500	11 1
*Columbia Terrace, Dor., Private way,	from				7 10
2 Richfield Street and 315 Columbia Rosoutheasterly.				1501 - 1573, 1502 - 1572	02120 11
15					1 7
1 3					10 02119
3 02125				1574 - 1850	11 2
Columbus Avenue, B.P., Rox., Public					7 10
from near 20 Park Plaza at Park Squa Melnea Cass Boulevard and after an int	erval,			1575 - 1963, 1852 - 1948	02119 11
from Malcolm X Boulevard at Tremont to 377 Walnut Avenue. 1 - 187, 2 - 262	Street 5				4 6
1 - 10/, 2 - 202	1 2				10 02119
	<u> </u>				

 Prec Dist PWD Zip

Wd

Commonwealth	Avenue,	B.P.,	Bri	., R	οx.,
Public way,	from bety	ween	11	and	15
Arlington Stree	t to the I	Boston	and	New	ton
Boundary Line.					
	2 ~				

Note; the portion of Commonwealth Avenue, from Charlesgate East to Charlesgate West, is under the care, control and custody of the D.C.R.

Note; the bridge crossing over the Muddy River, is under the care, control and custody of the MassDOT.

Note; the portion of Commonwealth Avenue, from Essex Street to approximately 403 feet northwesterly, is under the care, control and custody of the MassDOT.

Note; the portion of Commonwealth Avenue, from between 11 and 15 Arlington Street to Kenmore Street, is part of, the Boston Park Road System.

1 - 89, 2 - 90	5
	6
	8
	1
	02116
91 - 193, 92 - 192	5
	7
	8
	1
	02116
194 - 280, 195 - 277	5
	8
	8
	1
	02116
281 - 387, 282 - 366	5
	9
	8
	1
	02116
370 - 390, 425 - 661	5
	10
	8
	1/4
	02215
389 - 419	5
	9
	8
	1
	02115

392 - 596	5 10 8
612 - 728, 671 - 1005	1/4 02159 21 2 8
732 - 1054, Town of Brookline.	4 02215 21 2 8
1007 - 1123	4 02215 21 3 9
1056 - 1122	4 02215 21 3 9
1124 - 1222	4 02215 21 3 9
1125 - 1197	4 02134 21 3 9
1201 - 1269, 1226 - 1322	4 02215 21 5 9
1277 - 1400	4 02134 21 7 9
1330 - 1386	4 02134 21 8 9
1396 - 1400	4 02134 21 9 9
1401 - 1427	4 02134 21 7 9
1402 - 1504	4 02135 21 9
1429 - 1597	4 02135 21 9

Commonwealth Avenue.

M.P.A.

Boston Wharf Road to Northern Avenue, is under the care, control and custody of the

northwesterly.

Prec Dist PWD Zip

Street	WdPrec	Dist PWD Zip	Street	Wd	P
Convent Path, E.B., Public way, from Breed Street to 136 Gladstone Street.	51			Coolidge Place, S.B., Private way Bolton Street to 217 West Second S	
1 13 1 9 02128				6 1 2 5 02127	
Converse Street, Bri., Public way, from Parsons Street to approximately 312 frontheasterly.				Coolidge Road, Bri., Public way Mansfield Street to 283 North Hard 1 - 73, 2 - 54	
22 11 9 4 02135				62 - 70	1 9 4 02134 22 2
Conway Street, W.R., Public way, from Fairview Street to 805 South Street.	23				9 4 02134
20 4 5				Cooper Street, B.P., Public way North Washington Street to 110 Sa	
6 02131				3 4 1	
Cook Street, Chsn., Public way, from 2 Bunker Hill Street to 330 Medford Street.	259			1 02113	
2 5 1 1 02129				Copeland Park, Rox., Public wa Copeland Street to approximatel southeasterly.	
*Cook Street Court, Chsn., Private way, fr 20 Cook Street to northwest of Sheafe Street				4 7 10 02119	
2 5 1				*Copeland Place, Rox., Private w. Copeland Street to southeasterly.	ay, from 69
02129				12	
Cookson Terrace, Dor., from 98 Babson Str to 10 Dania Street. Public way, from 98 Babson Street to				4 7 10 02119	
Merola Park. *Private way, from 26 Merola Park to Dania Street.	10			Copeland Street, Rox., Public wa Moreland Street to 260 Warrer Waverly Street.	
18 4 4 7				Odd	12 4 7 10
02126				Even	02119 12
*Coolidge Avenue, B.P., Private way, fr 120 Cambridge Street to southeasterly a from 34 Temple Street to northeasterly.					1 7 10 02119
3 6 1				Copenger Street, Rox., Public wa Parker Hill Avenue to approximate southwesterly.	y, from 27
02114				10	

```
8
10
02120
```

Copley Square, B.P., at the junction of Boylston Street, Dartmouth Street, Huntington Avenue, St. James Avenue and Trinity Place.

Copley Street, Rox., W.R., Public way, from opposite 158 School Street to approximately 138 feet northeast of Atherton Street.

Coppens Square, Dor.

Note; see Reverend Francis X. Coppens Square.

*Coppersmith Way, E.B., Private way, from 71 Border Street to 62 Liverpool Street.

Copp's Hill Terrace, B.P., Public way, from 93 Charter Street to 536 Commercial Street.

*Copp's Hill Terraces, B.P., Private way, bounded by Charter Street, Commercial Street, Copp's Hill Terrace and Jackson Avenue.

Coral Place, Chsn., Private way, from 92 Pearl Street to northwesterly.

Corbet Street, Dor., Public way, from 926 Morton Street to 308 Norfolk Street.

Corcilius Way, W.R.

Note; see Teddy Corcilius Way.

Corcoran Drive, H.P., Public way, from 29 New Bedford Street to approximately 235 feet southwesterly.

Cordis Street, Chsn., Public way, from 34 High Street to 91 Warren Street.

Cordis Street Avenue, Chsn., Public way, from 19 Cordis Street to 42 Pleasant Street.

Corey Road, Bri., Public way, from near 239 Kelton Street to the Boston and Brookline Boundary Line.

Corey Street, Chsn., Public way, from Medford Street between Decatur Street and Tufts Street to Moulton Street near and opposite 34 Vine Street.

Corey Street, W.R., Public way, from opposite 117 Park Street to the Boston and Newton Boundary Line.

Prec Dist PWD Zip

```
5
02124
```

Coronado Road, H.P., Public way, from 24 Belnel Road to 9 Osceola Street.

Cortes Street, B.P., Public way, from 145 Arlington Street to 119 Berkeley Street.

Corwin Street, Dor., Public way, from 17 Arcadia Street to near 261 Westville Street.

Odd Even

*Costello Circle, S.B., Private way, from Crowley-Rogers Way to Crowley-Rogers Way.

Costello Place, Dor.

Note; see Reverend Robert M. Costello Place.

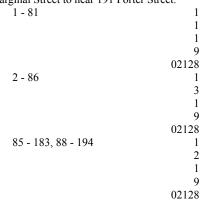
*Cottage Court, Rox., Private way, from 17 Gayland Street to 30 Julian Street.

*Cottage Place, H.P., Private way, from 12 Winslow Street to southwesterly.

*Cottage Road, W.R., Private way, from 2444 Centre Street to 48 Spring Road.

Cottage Street, E.B., Public way, from 118 Marginal Street to near 191 Porter Street.

Wd



*Cottage Street, S.B., Private way, from 190 Old Colony Avenue to 169 West Ninth Street.

Cotting Street, B.P., Public way, from Lomasney Way to approximately 225 feet northeasterly.

Cotton Street, W.R., Public way, from 46 Fairview Street to 109 Walter Street.

*Cottrell Street, Dor., Private way, from 84 Mt. Vernon Street to the State Highway location.

Cotuit Street, W.R., Public way, from 416 Baker Street to Barnes Street between Berwick Street and Durant Street.

```
6
6
02132
```

Coughlin Bypass Road, E.B.

Note; see Martin A. Coughlin Bypass Road.

Countryside Drive, Dor., Public way, from opposite 1082 Morton Street to approximately 435 feet southwesterly.

Court Square, B.P., Public way, from opposite 17 Court Street around the Old City Hall Annex Building to 40 Court Street.

Court Street, B.P., Public way, from 2 Tremont Street to 201 Washington Street.

Courthouse Way, S.B., Public way, from Liberty Drive to 12 Northern Avenue.

Courtland Road, Dor., Public way, from 544 Harvard Street to 619 Morton Street.

1 - 35 14 2 - 30 14

Courtney Road, W.R., from 90 Parklawn Road to southwest of 176 Russett Road. Public way, from 90 Parklawn Road to 176 Russett Road at the Boston and Brookline Boundary Line.

*Private way, from 176 Russett Road to southwesterly.

 Coventry Street, Rox., Public way, from 752 Columbus Avenue to 1031 Tremont Street.

Covington Street, S.B., Public way, from 1326 Columbia Road to 53 Thomas Park.

Odd 7
3
2
5
02127
Even 7
4
2
5
02127

Cowan Avenue, W.R., Private way, from Amoret Road to High View Avenue.

Cowing Street, W.R., from 156 La Grange Street to 4797 Washington Street.

Public way, from 4797 Washington Street to 1 Franclaire Drive.

*Private way, from 1 Franclaire Drive to 156 La Grange Street.

Cowper Street, E.B., Public way, from near 116 Moore Street to approximately 200 feet northeast of 178 Wordsworth Street.

93 - 135, 94 - 136 1 137 - 185, 138 - 186 1

*Crab Alley, B.P., Private way, from 22 Batterymarch Street at 4 Liberty Square to 53 Broad Street.

```
Street
 02109
*Craft Place, W.R., Private way, from 47
 Wenham Street to southeasterly.
 19
 7
 6
 10
02130
*Craftsman Street, Bri., Private way, from
 229 Brighton Avenue to 460 Cambridge
 Street.
 21
 4
 4
 02134
*Craftson Way, Rox., Private way, from 70
 Jamaicaway to 75 South Huntington Avenue.
 10
 8
 8
 10
 02130
Cragmere Terrace, Dor., Public way, from 89
 Gladeside Avenue to 40 Ridgeview Avenue.
 18
 4
 4
 02126
Crandall Street, W.R., Public way, from
 opposite 15 Augustus Avenue to opposite 29
 Hillview Avenue.
 18
 9
 5
 6
02131
Crane Street, H.P., Public way, from opposite
 86 Bradlee Street to approximately 280 feet
 northeasterly.
 18
 8
 5
```

Cranmore Road, H.P., Public way, from 127

Needham Road to 1080 Truman Parkway.

Cranston Street, W.R., Public way, from 5 Sheridan Street to 53 Sheridan Street. Crawford Street, Rox., Public way, from opposite 273 Walnut Avenue at Holworthy Street to 621 Warren Street. 1 - 39, 2 - 38 40 - 88, 41 - 77 81 - 165, 90 - 166 Creek Square, B.P., Public way, from 54 Blackstone Street to 10 Marshall Street. Crehore Road, W.R., Public way, from opposite 106 Leland Road to 260 West Roxbury Parkway. Creighton Street, Rox., Public way, from 367 Centre Street to 66 Day Street. 1 - 39, 2 - 2024 - 60 41 - 61 Crescent Avenue, Dor., Public way, from 938 Dorchester Avenue to 202 Sydney Street.

```
WdPrec Dist PWD Zip Street
                   Street
 13
 3
 3
 02125
Crescent Court, B.P., Private way, from 274
Friend Street to southwesterly.
 3
 6
 1
 1
 02114
*Crescent Street, Chsn., Private way, from
near 56 Roland Street to the Boston and
 Somerville Boundary Line (at the rear of 135
 Cambridge Street).
 7
 1
 1
 02129
Crest Street, W.R., Public way, from 20 Kirk
 Street to approximately 208 feet southwest of
 26 Whittemore Street.
 20
 12
 6
 6
02132
Cresthill Road, Bri., Public way, from 190
Parsons Street to opposite 205 Parsons Street.
 22
 11
 9
 4
 02135
Creston Park, Rox., Public way, from
 opposite 11 Creston Street to approximately
 144 feet northeasterly.
 14
 1
 4
 3
 02121
Creston Street, Dor., Rox., Public way, from
 342 Blue Hill Avenue to 5 Normandy Street.
 14
 1
4
 3
 02121
*Crestview Road, W.R., Private way, from 60
```

Augustus Avenue to approximately 245 feet

southeasterly.

```
02131
Crestway Road, E.B., Public way, from 113
 Faywood Avenue to 150 Waldemar Avenue.
 14
 1
 9
 02128
Crestwood Park, Rox., Public way, from
 opposite 135 Townsend Street to opposite 171
 Townsend Street.
 12
 2
 10
 02121
Cricket Lane, W.R., Public way, from 2
Ledgewood Road to 3 Ledgewood Road.
 20
 20
 6
 6
 02132
Crispus Attucks Place, Rox., Public way,
 from opposite 2613 Washington Street near
 Juniper Terrace to opposite 2665 Washington.
 9
 5
 10
 02119
Crockers Lane, W.R., Public way, from 9
 Shaw Street to opposite 191 St. Theresa
 Avenue.
 20
 10
 6
 6
 02132
Crockett Avenue, Dor., Public way, from 565
 Gallivan Boulevard to 51 Hill Top Street.
 16
 12
 3
 7
 02124
Croftland Avenue, Dor., Public way, from 48
 Alicia Road to 892 Washington Street.
 17
 4
 3
 02124
```

Cromwell Road, H.P., from 463 Huntington Avenue to 17 Park Street.

Public way, from 463 Huntington Avenue to approximately 260 feet northwesterly.

Private way, from the end of the public way to 674 Metropolitan Avenue and after an interval, from 22 Laval Street to 17 Park Street.

```
1 - 35, 2 - 34

1 - 35, 2 - 34

14

5

8

02136

36 - 68, 37 - 69

18

15

5

8

02136
```

*Crosby Square, W.R., Private way, from 64 Everett Street to the M.B.T.A. Railroad.

*Cross Road, W.R., Private way, from between 12 and 28 Bungalow Road to 65 Overland Road.

Cross Street, B.P., Public way, from 117 Atlantic Avenue to 45 North Washington Street at Cooper Street.

Cross Street, Chsn., Public way, from 20 Bartlett Street to 41 High Street.

Cross Street, H.P., Public way, from 128 Readville Street to approximately 150 feet southeasterly.

Crossland Place, Bri., Private way, from 36 Winship Street to southeasterly.

Crossman Street, Dor., Public way, from 72 Babson Street to 243 West Selden Street.

Crosstown Avenue, Dedham, W.R., from opposite 2598 Centre Street to 216 Stimson Street.

Public way, from 216 Stimson Street to the Boston and Dedham Boundary Line then after an interval, from 141 Salman Street to Vogel Street.

*Private way, from the Boston and Dedham Boundary Line to 141 Salman Street and then after an interval, from Vogel Street to opposite 2598 Centre Street.

Crowell Street, Dor., Public way, from 97 Evans Street to 278 Norfolk Street.

*Crowley-Rogers Way, S.B., Private way, from B Street between Gold Street and Silver Street opposite West Fourth Street to opposite 221 D Street.

1 - 38 6
1
2
5
02127
40 - 70 6
2
5
02127

Crown Path, Dor., Public way, from 75 Claybourne Street to 420 Washington Street.

```
17
1
4
3
02124
```

Crown Street, H.P., Public way, from 45 Birchcroft Road to Trelawney Street between and opposite Laurel Avenue and Orchard Street.

*Crown Point Drive, H.P., Private way, from Margaretta Drive to Margaretta Drive.

*Croydon Street, Dor., Private way, from 255
Itasca Street to near 110 Livermore Street.

Crystal Place, Chsn., Private way, from 20 Mead Street to northwesterly.

Cufflin Street, Bri., Public way, from 135 Nonantum Street to 134 Tremont Street.

Culbert Street, Dor., Public way, from near 11 Woodhaven Street to approximately 369 feet northwesterly.

Cumberland Street, B.P., Public way, from 192 Huntington Avenue to approximately 266 feet southeast of 136 St. Botolph Street at the M.B.T.A. Railroad.

Cummings Road, Bri., Public way, from 1670 Commonwealth Avenue to 64 Corey Road.

*Cummings Street, Rox., Private way, from 160 Southampton Street to opposite 70 South Bay Avenue.

Cummins Highway, Dor., W.R., Public way, from opposite 530 River Street at Mattapan Square to 4228 Washington Street.

Cumston Place, B.P., Public way, from 7 Cumston Street to 460 Shawmut Avenue.

Cumston Street, B.P., Public way, from near 22 Rutland Street to opposite 78 West Concord Street.

Cunard Street, Rox., Public way, from 776 Columbus Avenue to 1053 Tremont Street.

Cunard Way, E.B., Public way, from opposite 27 Havre Street to London Street between Mayerick Street and Sumner Street.

Cunningham Street, Dor., Public way, from 55 Hartford Street to 180 Howard Avenue.

1 - 21, 2 - 40 13 23 - 39 13

Curlew Street, W.R., Public way, from 116 Maplewood Street to approximately 350 feet southwesterly.

*Curley Street, W.R., Private way, from 596 American Legion Highway to 89 Paine Street.

*Currier Street, Dor., Private way, from 65 Itasca Street to Kennebec Street at the New Cavalry Cemetery.

Wd

Curtis Street, E.B., Public way, from 516 Bennington Street to 9 Chaucer Street and after an interval, from the northwesterly side of the William F. McClellan Highway to near 570 Chelsea Street.

Cushing Avenue, Dor., Public way, from opposite 572 Columbia Road to 45 Sawyer Avenue.

1 - 65, 2 - 56	13
	5
	7
	3
	02125
58 - 110, 69 - 77	13
	6
	3
	3
	02125
95 - 139, 114 - 140	13
	9
	3
	3
	02125

Cushman Road, Bri., from 38 Glencoe Street to southeast of 81 Dustin Street.

Public way, from 38 Glencoe Street to 82 Dustin Street.

*Private way, from 81 Dustin Street to southeasterly.

```
1 - 51, 2 - 68 22
6
9
4
02135
Southeast of Dustin Street. 21
6
9
4
02135
```

Custer Street, W.R., Public way, from 186 Arborway to 61 South Street.

```
1 - 53 19
6
6
2
02130
```

Cygnet Street, Bri., Public way, from 50 Antwerp Street to 49 Litchfield Street.

Note; the portion of D Street, from Congress Street to Summer Street, is under the care, control and custody of the M.P.A.

nor and custody of the ivi.r.A.	
1 - 113, 2 - 94	7
,	5
	2.
	2 5
	02127
100 - 254, 119 - 197	6
100 - 254, 119 - 197	2
	2
	5
100 200	02127
199 - 309	6
	3
	2
	5
	02127
256 - 350, 317 - 349	6
	1
	2
	5
	02127
351 - 463, 352 - 464	6
,	1
	2
	5
	02210
	02210

Dabney Street, Rox., Public way, from Fountain Street to 36 Regent Street.

Dacia Street, Rox., Public way, from 25 Brookford Street to 118 Quincy Street.

*Dacy Street, H.P., Private way, from 1441 Hyde Park Avenue to the M.B.T.A. Railroad.

*Dade Street, Rox., Private way, from 2131 Washington Street to 40 Williams Street.

*Dailey Way, Dor., Private way, from 872 Washington Street to approximately 148 feet northeasterly.

Wd

Dakota Street, Dor., Public way, from 427 Geneva Avenue to 378 Washington Street.

eneva Avenue to 3/8 Washington Street.	
1 - 25, 2 - 18	7
1	Ĺ
4	ļ
3	3
02124	ļ
20 - 150	;
5	;
4	ļ
3	3
02124	ļ
39 - 149	7
2	2
4	ļ
3	3
02124	ļ

*Dakota Terrace, Dor., Private way, from 101 Dakota Street to southeasterly.

Dale Street, H.P., W.R., Public way, from 427 Metropolitan Avenue to opposite 479 Poplar Street.

Odd 18
22
5
8
02131
Even 18
9
5
8
02131

Dale Street, Rox., Public way, from 301 Warren Street to opposite 2693 Washington Street.

1 - 9 2 - 48 17 - 101, 50 - 74

17 - 53, 20 - 52

Prec Dist PWD Zip

Street to D Street.

*Danby Street, S.B., Private way, from Butler

Prec Dist PWD Zip

```
02210
```

Dane Street, W.R., Public way, from 32 Eliot Street to 35 Orchard Street.

Danforth Street, Rox., W.R., Public way, from 76 Boylston Street to 99 Wyman Street.

Dania Street, Dor., Public way, from 55 Cookson Terrace to 55 Faunce Road.

2 - 14 18 4 4 7 02126 15 - 51, 16 - 36 18 4 7 02126

Dania Terrace, Dor., Public way, from 39 Dania Street to approximately 110 feet northwesterly.

Daniel Court, H.P., Public way, from opposite 15 Dietz Road to approximately 180 feet southeasterly.

Daniel Webster Square, B.P., at the junction of High Street and Summer Street.

Danny Road, H.P., from 127 Readville Street to 50 Sanford Street.

Public way, from 7 Reynold Road to opposite 36 Vallaro Road.

*Private way, from 127 Readville Street to opposite 7 Reynold Road and after an interval, from 36 Vallaro Road to 50 Sanford

Danube Street, Dor., Public way, from opposite 38 Brookford Street to 38 Dewey Street.

Danville Street, W.R., Public way, from 140 Bellevue Street to 53 Wren Street.

Darling Street, Rox., from opposite 41 Calumet Street at Pequot Street to opposite 125 Parker Hill Avenue.

Public way, from opposite 41 Calumet Street at Pequot Street to 141 Hillside Street.

*Private way, from 144 Hillside Street to opposite 125 Parker Hill Avenue.

Darlington Street, Dor., Public way, from opposite 100 Norfolk Street to opposite 91 Southern Avenue.

Dartmouth Place, B.P., Public way, from 65 Dartmouth Street to approximately 473 feet northeasterly.

```
2
1
02116
```

Dartmouth Street, B.P., Public way, from James J. Storrow Memorial Drive at Back Street to 607 Tremont Street.

Note; the portion of Dartmouth Street, from 234 Beacon Street to James J. Storrow Memorial Drive at Back Street, is under the care, control and custody of the D.C.R.

Davenport Street, Rox., Public way, from 702 Columbus Avenue to 971 Tremont Street.

Davern Avenue, Dor., Public way, from 530 Columbia Road to 28 Virginia Street.

David Road, W.R., Public way, from Mossbank Footway at the rear of 55 Louder's Lane to 186 Moss Hill Road.

David G. Mugar Way, B.P., from near 96 Beacon Street to 165 Mt. Vernon Street.

Note; this is a park road, under the care, control and custody of the D.C.R.

Note; David G. Mugar Way is a portion of Embankment Road.

David Ortiz Drive, B.P., Public way, from 65 Brookline Avenue to Maitland Street and

Overland Street.

Davidson Avenue, Dor., Public way, from 57 Richfield Street to approximately 160 feet southwesterly.

Davis Court, E.B., Private way, from 207 London Street to southeasterly.

Davis Street, Dor.

Note; see Hallet-Davis Street.

Davison Street, H.P., Public way, from 32 Arlington Street to 54 Fairmount Avenue.

Davitt Street, Dor., Public way, from 339 Savin Hill Avenue to approximately 247 feet northeasterly.

Dawes Street, Dor., Public way, from 211 East Cottage Street to 31 Willis Street.

*Dawes Terrace, Dor., Private way, from 7 Dawes Street to approximately 120 feet northwesterly.

```
3
02125
```

Dawson Street, Dor., Public way, from 48 Mallet Street to 92 Monsignor Patrick J. Lydon Way.

Day Boulevard, Dor., S.B.

Note; see William J. Day Boulevard.

Day Square, E.B., at the junction of Bennington Street, Chelsea Street and Prescott Street.

Day Street, Rox., Public way, from 397 Centre Street to 148 Minden Street.

34 - 66	10
	6
	6
	10
	02130
49 - 89, 68 - 96	10
	8
	8
	10
	02130
97 - 137, 98 - 138	10
	9
	6
	10
	02130

Dayton Street, Dor., Public way, from 23 Nixon Street to approximately 222 feet southwesterly at the M.B.T.A. Railroad at

Clementine Park.

Deacon Street, B.P., Public way, from 76 West Concord Street to 15 Worcester Street.

Deaconess Road, Rox., Public way, from opposite 454 Brookline Avenue to Pilgrim Road between Francis Street and Joslin Place.

Deady's Lane, S.B., Private way, from 397 K Street to westerly.

Dean Street, Dor., Public way, from 47 Howard Avenue to 28 Judson Street.

1 - 17	13
	2
	7
	3
	02125
2 - 40, 21 - 41	13
	1
	7
	3
	02125

*Dean Way, S.B., Private way, from 924 East Fourth Street to northerly.

Dearborn Square, Rox., at the junction of Albany Street, Dearborn Street and Mall Street.

Dearborn Street, Rox., Public way, from 256 Dudley Street to between 99 and 125 Eustis Street.

Odd 8
4
7
10
02119
Even 8
3
7
10
02119

Deblois Street, B.P., Public way, from Deacon Street to 480 Shawmut Avenue.

Decatur Street, E.B., Public way, from between 75 and 139 Border Street to opposite 79 Meridian Street near 90 Havre Street.

Deckard Street, Rox., Public way, from 112 Humboldt Avenue to 471 Warren Street.

Dedham Parkway, H.P., from the junction of Enneking Parkway and Turtle Pond Parkway to the Boston and Dedham Boundary Line.

Note; this is a park road, under the care, control and custody of the D.C.R.

Dedham Street, H.P., Public way, from 250 Reservation Road to approximately 1,320 feet southwesterly.

Deer Island, Boston Harbor.

Deer Street, Dor., Public way, from opposite 14 Roach Street to 17 Savin Hill Avenue.

Deerfield Street, B.P., Public way, from 541 Commonwealth Avenue to James J. Storrow

Memorial Drive at Back Street.

Deering Road, Dor., W.R., Public way, from 1195 Blue Hill Avenue to West Main Street.

Wd

```
1 - 119, 2 - 90
                                       14
                                       14
                                        4
                                        7
                                   02126
96 - 116
                                       14
                                        8
                                        4
                                        7
                                   02126
```

Deforest Street, H.P., W.R., Public way, from 566 Poplar Street to 295 West Street.

Degautier Way, Rox., Public way, from Eustis Street between Bethune Way and 1010 Harrison Avenue to near and opposite 69 Zeigler Street.

*Delano Court, W.R., Private way, from 5 Delano Park to northwesterly.

Delano Park, W.R., Public way, from 285 Poplar Street to between 74 and 90 Whitford Street.

*Delano Street, Dor., Private way, from 26 Levant Street to approximately 130 feet northwesterly.

*Delany Circle, Bri., Private way, from 12 Mt. Vernon Street to approximately 170 feet

```
southwesterly.
                                                                                    2
                                                                                    8
                                                                                    10
 22
 9
                                                                                    02120
 9
                                                                                   Dellmore Road, W.R., Public way, from 327
 4
                                                                                   Hyde Park Avenue to approximately 211 feet
 02135
                                                                                    northwesterly at the M.B.T.A. Railroad.
*Delaware Place, Bri., Private way, from
                                                                                    19
 between 8 and 22 Arlington Street to
                                                                                    12
 southwesterly.
                                                                                    6
                                                                                    2
 22
                                                                                    02130
 12
 9
                                                                                   Delmont Street, Dor., Public way, from 698
 4
                                                                                    Adams Street to 64 Charlemont Street.
 02135
                                                                                    16
Deldorf Street, W.R., Private way, from 1
                                                                                    9
 Fensmere Road to 130 Westmoor Road.
                                                                                    3
                                                                                    7
 20
                                                                                    02122
 3
 6
                                                                                   *Delnore Place, Dor., Private way, from 55
 6
                                                                                    Fremont Street to approximately 208 feet
 02132
                                                                                    southwesterly.
Delford Street, W.R., Public way, from
 between 37 and 51 Archdale Road to
                                                                                    18
 approximately 275 feet southwesterly.
                                                                                    1
                                                                                    4
 19
 11
                                                                                    02126
 5
                                                                                   *Delore Circle, W.R., Private way, from
 2
 02131
                                                                                    opposite 21 Seymour Street to approximately
                                                                                    152 feet northeasterly.
Delhi Street, Dor., Public way, from near and
 opposite 9 Crossman Street to approximately
                                                                                    19
 405 feet northeast of Wooddale Avenue.
                                                                                    10
                                                                                    5
 18
                                                                                    6
 2
                                                                                    02131
 4
 7
                                                                                   Delos Street, W.R., Private way, from near 59
 02126
                                                                                    Grove Street to southwesterly.
Dell Avenue, H.P., Public way, from 82
                                                                                    20
 Central Avenue to 1128 Hyde Park Avenue.
                                                                                    15
                                                                                    6
                                                                                    6
 13
                                                                                    02132
 5
                                                                                   Denby Road, Bri., Public way, from 433
 02136
                                                                                    Cambridge Street to opposite 40 Rugg Road.
*Dell Terrace, H.P., Private way, from 71
                                                                                    22
                                                                                    2
 Central Avenue to southeasterly.
                                                                                    9
 18
                                                                                    4
 13
                                                                                    02134
 5
 8
 02136
Delle Avenue, Rox., Public way, from 739
                                                                                        1 - 13, 2 - 56
 Parker Street to approximately 72 feet
 northwest of 17 Carmel Street.
```

```
Dennis Street, Rox., Public way, from 457
 Dudley Street to 25 Woodville Street.
                                      02119
```

Prec Dist PWD Zip

```
02129
```

Dever Street, Dor., Public way, from 180 Bowdoin Street to approximately 219 feet northwesterly.

Devine Way, S.B.

Note; see General William H. Devine Way.

Devon Street, Dor., Rox., from 578 Warren Street to the M.B.T.A. Railroad.

Public way, from 578 Warren Street to 67 Vaughan Avenue.

Private way, from 67 Vaughan Avenue to the M.B.T.A. Railroad.

```
1 - 21, 2 - 22
                                       12
                                        2
                                        7
                                        3
                                   02121
25 - 177, 26 - 178
                                       14
                                        1
                                        4
                                        3
                                   02121
```

Devonshire Place, B.P., Private way, from opposite 56 Devonshire Street to 228 Washington Street.

Devonshire Street, B.P., Public way, from 31 State Street to 84 Summer Street.

1 - 135	3
	6
	1
	1
	02109
136 - 297	3
	6
	1
	1
	02110

Dewar Street, Dor., Public way, from 1188 Dorchester Avenue to approximately 380 feet southeast of 130 Auckland Street.

Dewey Square, B.P.

Note; see Admiral George Dewey Square.

Dewey Street, Dor., Rox., Public way, from 218 Blue Hill Avenue to 103 Howard Avenue.

*Dewey Terrace, Rox., Private way, from 10 Dewey Street to northeasterly.

Dewitt Drive, Rox., Public way, from opposite 712 Shawmut Avenue to opposite 808 Shawmut Avenue.

> 9 1 - 123, 2 - 126 4 7 10 02120 125 -149, 128 - 150 9 5 7 10

> > 02120

De Wolf Street, Dor., Public way, from 22 Downer Avenue to 200 Hancock Street.

Dexter Row, Chsn., Public way, from 1 Church Court at Thompson Square to Green Street at 169 Main Street at Thompson Square.

2 3 02129

Dexter Street, Chsn., Public way, from 215 Alford Street to the Boston and Everett Boundary Line.

2 1

Dexter Street, S.B., Public way, from 559 Dorchester Avenue to opposite 7 Ellery Street.

Wd

```
02127
Dickens Street, Dor., Public way, from 248
 Adams Street to near 77 Clayton Street.
 15
 8
 3
 3
 02122
Dickinson Road, Bri., Public way, from 492
 Washington Street to approximately 471 feet
 southwesterly.
 22
 10
 9
 4
 02135
Dietz Court, H.P., Public way, from 28 Dietz
 Road to approximately 170 feet southeasterly.
 18
 9
 5
 8
 02136
Dietz Road, H.P., Public way, from 16 Alwin
 Street to 137 Leighton Road opposite
 Eastmont Road.
 18
 19
 5
 8
 02136
Dighton Street, Bri., Public way, from 29
 Chestnut Hill Avenue and Eastburn Footway
 to 396 Washington Street.
      1 - 49, 32 - 50
                                         22
                                          9
                                          9
                                          4
                                     02135
     2 - 30
                                         22
                                          3
                                          9
                                          4
                                     02135
Dimock Street, Rox., Public way, from
 opposite 89 Amory
                         Street to
 Washington Street.
     1 - 65
                                         11
                                          2
                                         10
                                      02119
     2 - 86, 71 - 85
                                         11
                                          4
```

```
Dingley Place, B.P., from 19 Fayette Street to
 33 Fayette Street.
Public way, from 33 Fayette Street to
 approximately 90 feet northwesterly.
*Private way, from the end of the public way
 to 19 Fayette Street.
 5
 1
 2
 02116
*District Avenue, Dor., Private way, from Jan
 Karski Way to Lucy Street.
 8
 2
 3
 02125
*Ditmus Court, B.P., Private way, from
 Kendall Street to Lenox Street.
 3
 1
 02118
Ditson Street, Dor., Public way, from 31
 Charles Street to 207 Westville Street.
 15
 8
 3
 3
 02122
Dix Street, Dor., Public way, from 377 Adams
 Street to 1616 Dorchester Avenue.
     Odd
                                          16
                                           5
                                           3
                                           7
                                      02122
     Even
                                          16
                                           4
                                           3
                                           7
                                      02122
Dixfield Street, S.B., Public way, from 36
 Covington Street to opposite 89 Old Harbor
 Street.
 4
 2
 02127
Dixwell Street, W.R., Public way, from 1991
 Columbus Avenue to 69 School Street.
 5
 6
```

```
2
02119
```

Dock Square, B.P., at the junction of Congress Street, Faneuil Hall Square and Union Street.

Dodge Road, H.P., Public way, from 33 Dietz Road to approximately 323 feet southwest of 51 Joan Road.

Dolphin Way, S.B., Private way, from Fid Kennedy Avenue to South Jetty.

Note; this way, is not for public use.

Don Street, Dor., Public way, from 170 Callender Street to 157 Woodrow Avenue.

Odd 14
10
4
7
02124
Even 14
7
02124
02124

Donald Road, Dor., Public way, from 985 Blue Hill Avenue to 368 Harvard Street.

Doncaster Street, W.R., Public way, from opposite 25 Dale Street to 289 Metropolitan Avenue.

Donegal Square, B.P., at the junction of 175 Endicott Street and 85 North Margin Street.

 Donna Terrace, H.P., Private way, from 1406 River Street to southeasterly.

Donnybrook Road, Bri., Public way, from 205 Faneuil Street to 53 Hobson Street.

Odd 22
11
9
4
02135
Even 22
10
9
4
02135

*Donovan Road, Bri.

Note; see Lieutenant Pamela Donovan Road.

Donwood Terrace, Dor., Public way, from 111 Gladeside Avenue to 62 Ridgeview Avenue.

Doone Avenue, Dor., from a point approximately 130 feet northwest of 49 Lorna Road to approximately 86 feet southeast of 14 Glenhill Road.

Public way, from 48 Lorna Road to approximately 86 feet southeast of 14 Glenhill Road.

*Private way, from 49 Lorna Road to approximately 130 feet northwesterly.

Dorchester Avenue, B.P., Dor., S.B., from Congress Street to the junction of Adams Street and Washington Street at Pierce Square.

Public way, from Congress Street to Summer Street and after an interval, from the southerly

Street	WdPrec	Dist PWD Zip	Street	Wd	Prec Dist PWD Zip
side of the Fort Point Channe junction of Adams Street at Street at Pierce Square. Private way, from Summer	nd Washington Street to the			1246 - 1444	3 3 02125 15
southerly side of the Fort Bridge. 1 - 11	Point Channel				6 3 3
	6 1 5			1289 - 1441	02125 15 9
19 - 51	02205 3 8 2			1443 - 1473, 1446 - 1474	3 3 02122 15
55 - 263, 56 - 284	5 02127 6			1713 1773, 1710 1777	8 3 3/7
	1 2 5			1476 - 1620, 1477 - 1605	02122 16 1
265 - 489, 304 - 508	02127 7 5 2			1607 - 1698	3 7 02122 16
510 - 622, 525 - 581	5 02127 7 6				3 3 7 02122
	2 5 02127			1622 - 1700	16 4 3
601 - 825, 648 - 674	7 8 2			1700 - 1899	7 02122 16
626 - 636	5 02127 7 7				3 3 7 02124
	2 5 02127			1702 - 1756	16 4 3
827 - 907	7 9 2 3			1764 - 1892	7 02124 16
894 - 974, 911 - 969	02125 13 7				6 3 7 02124
971 - 1051, 978 - 1032	3 3 02125 13			1894 - 2012	16 8 3 7
7/1 1001,7/0 1002	8 3 3			1907 - 1959	02124 17 11
1034 - 1100, 1053 - 1099	02125 13 9 3			1961 - 2123	4 7 02124 17
1103 - 1285	3 02125 15			1701 - 2125	4 3 7
	4 3 3			2014 - 2210	02124 16 11
1106 - 1246	02125 15 6				3 7 02124

Dorchester Square, Dor., at the junction of Adams Street, Bowdoin Street, Church Street and Winter Street.

Street

Note; this is the Park Land, at these junctions.

Dorchester Street, S.B., Public way, from near and opposite 426 East First Street to the junction of Boston Street, Dorchester Avenue, Preble Street and Southampton Street at Andrew Square.

drew Square.	
1 - 117, 30 - 124	6
	4
	3 5
	5
	02127
2 - 20	6
	5
	5 3 5
	5
	02127
126 - 172, 133 - 169	7
	4 2 5
	2
	02127
171 - 351, 174 - 310	7
	5 2 5
	2
	02127
320 - 400, 363 - 405	7
	6
	6 2 5
	02127

Doris Street, Dor., Public way, from 41 Auckland Street to 15 Treadway Road.

Dorr Street, Rox., Public way, from 68 Highland Street to opposite 64 Lambert Avenue.

Odd	11
	2
	7
	10
	02119
Even	9
	5
	7

Dorrance Street, Chsn., Public way, from 78 Arlington Avenue to near 635 Main Street at 1 Mystic Avenue.

Dorset Street, Dor., Public way, from 160 Boston Street to between 785 and 813 Dorchester Avenue.

Douglas Street, S.B., Public way, from 1430 Columbia Road to 455 East Eighth Street.

Douglass Court, B.P., Private way, from 147 Endicott Street to northeasterly.

*Douglass Park, Rox., Private way, from Columbus Avenue between Camden Street and Davenport Street to Tremont Street between Camden Street and Davenport Street.

Douglass Square, Rox.

Note; see Frederick Douglass Square.

***Dove Court,** Rox., Private way, from 5 Dove Street to southwesterly.

Dove Street, Rox., Public way, from 252 Blue Hill Avenue to 32 Dacia Street.

```
3
02125
```

Dow Road, W.R., Public way, from a point approximately 65 feet southeast of 9 Cutter Road to approximately 750 feet northwesterly.

Downer Avenue, Dor., Public way, from 129 Pleasant Street to 76 Sawyer Avenue.

Odd		13
		9
		3
		3
	02	125
Even		13
		6
		3
		3
	02	125

*Downer Court, Dor., Private way, from 388 Bowdoin Street to northwesterly.

Downer Square, Dor., at the junction of Hancock Street and Pleasant Street.

Downey Court, Dor., Public way, from 95 Brook Avenue to approximately 175 feet southeasterly.

*Dr. Mary Moore Beatty Circle, Dor., Private way, from opposite 168 River Street to approximately 1,750 feet northwesterly.

Dr. Michael Gavin Way, S.B., Public way, from General Lawrence J. Logan Way near 391 Old Colony Avenue to Monsignor Dennis F. O'Callaghan Way.

Dracut Street, Dor., Public way, from 16 Bruce Street to 1872 Dorchester Avenue.

*Drake Place, E.B., Private way, from 98 Chelsea Street to Paris Place.

Note; there is a branch to Drake Place, from 4 Drake Place to northeasterly.

*Draper Road, H.P., Private way, from 302 Neponset Valley Parkway to Neponset River Reservation at the rear of 1233 Truman Parkway.

Draper Street, Dor., Public way, from near 34 Arcadia Street to 261 Bowdoin Street.

```
1 - 15, 2 - 16
                                       15
                                        8
                                        3
                                        3
                                   02122
20 - 36
                                       15
                                       5
                                        4
                                        3
                                   02122
21 - 73
                                       15
                                        9
                                        3
                                        3
                                   02122
38 - 154, 77 - 155
                                       15
                                        7
                                        3
                                        3
                                   02122
```

Draper's Lane, B.P., Private way, from Ivanhoe Street between 46 Upton Street and 111 West Dedham Street to southeasterly.

Dresden Street, W.R., Public way, from 55 Boylston Street to 78 Spring Park Avenue.

Dresser Street, S.B., Public way, from 11 Dorchester Street to E Street between 307 West First Street and 314 West Second Street.

Driftwood Road, W.R., Public way, from 20 Mossdale Road to 70 Mossdale Road.

Driscoll Drive, Dor., Public way, from Nevada Street at and opposite 130 Gallivan Boulevard to 919 Washington Street.

Drohan Square, Dor., at the junction of the two branches of Edison Green near Pond Street.

Dromey Street, Dor., from 36 Brookford Street to opposite 43 Judson Street. Public way, from 36 Brookford Street to

Public way, from 36 Brookford Street to opposite 43 Judson Street.

*Private way, from opposite 19 Dromey Street (at the bend in Dromey Street) to southeasterly.

Druid Street, Dor., Public way, from 67 Gallivan Boulevard to 1110 Morton Street.

Wd

Drumlin Road, E.B., Public way, from opposite 101 Beachview Road at 63 Montmorenci Avenue to 165 Orient Avenue.

Drummond Street, Dor., Public way, from 51 Glenway Street to 32 McLellan Street.

Drury Road, H.P., Public way, from 45 Sunnyside Street to approximately 197 feet northwesterly.

Dry Dock Avenue, S.B., Private way, from Summer Street between and opposite Fargo Street and Pappas Way to approximately 3,580 feet easterly.

Dubois Street, Rox., Public way, from opposite 134 Hampden Street to Orchard Park Street.

***Dudley Place,** Rox., Private way, from 46 Dudley Street to northeasterly.

Dudley Street, Dor., Rox., Public way, from 2 Centre Street at John Eliot Square to Guild

northeasterly.

Row and after an interv		10
Washington Street to 594 Col		7 3
1 - 109, 2 - 148	9 5	02125
	7	
	10	Duke
	02119	Ormo
111 - 217	12	
	1 7	
	10	
	02119	_
150 - 256, 219 - 253	8	E
	4	
	7 10	
	02119	
255 - 305, 258 - 306	8	Duke S
	3	37 D
	7	northe
	10 02119	1.4
312 - 416, 317 - 409	8	14
312 110, 317 107	7	4
	7	7
	10	02126
412 551 420 409	02119 8	Dumas
413 - 551, 420 - 498	5	Masco
	7	
	3	14
500 516	02119	13
500 - 516	8 6	7
	7	02124
	3	Dunba
	02119	Washi
522 - 552	8	Terrac
	5 7	
	3	17
	02119	8
554 - 688	8	4 7
	5	02124
	7 3	
	02125	*Dunb
555 - 687	13	12 Ch
	2	southe
	7	20
	3 02125	3
690 - 788	7	6
0,0 ,00	10	6 02132
	7	02132
	3	Dunbo
691 - 781	02125 13	Bigelo
091 - /01	5	22
	7	7
	3	9
	02125	4
Dudley Terrace, Dor., Public	way, from 728	02135
Dudley Street to approxim		*Dunc

```
10
    25
      Street, Dor., Public way, from 36
    ond Street to 61 Wellington Hill Street.
    Odd
                                         14
                                          4
                                     02126
    Even
                                         14
                                          8
                                          4
                                          7
                                     02126
    Street Footway, Dor., Public way, from
    Duke Street to approximately 100 feet
    neasterly.
    26
    as Street, Dor., Public way, from 53
    cot Street to 50 Willowwood Street.
    24
    ar Avenue, Dor., Public way, from 711
    hington Street to opposite 38 Wentworth
    ace.
    nbarton Road, W.R., Private way, from
    Cheriton Road to approximately 539 feet
    heasterly.
    32
    oy Street, Bri., Public way, from 183
     low Street to 351 Faneuil Street.
    35
Duncan Place, Dor., Private way, from 15
Duncan Street to southwesterly.
```

```
Street
                                          WdPrec Dist PWD Zip Street
 6
 3
 02122
Duncan Street, Dor., Public way, from 9
 Greenwich Street to 38 Leonard Street.
 15
 6
 3
 3
 02122
*Duncan Terrace, Dor., Private way, from 31
 Duncan Street to southwesterly.
 6
 3
 3
 02122
Duncklee Street, Bri., Public way, from 69
 Harriet Street to opposite 39 Madeline Street.
     Odd
                                         12
                                          9
                                          4
                                      02135
     Even
                                         22
                                         11
                                          9
                                          4
                                     02135
Dunford Street, Rox., Public way, from 19
 Cobden Street to Fenner Street.
 11
 3
 10
 02119
Dungarven Road, W.R., Public way, from 39
 Kenton Road to 74 Williams Street.
 11
 7
 6
 02130
Dunkeld Street, Dor., Public way, from 76
 Fayston Street to 191 Quincy Street.
 13
 1
 2
 3
 02121
Dunlap Street, Dor., Public way, from 527
 Washington Street to 85 Whitfield Street.
 17
```

```
02124
Dunmore Street, Rox., Public way, from
 opposite 395 Dudley Street to 10 Magazine
 Street.
 7
 10
 02119
*Dunn Street, Dor., Private way, from 116
 Pleasant Street to southeasterly.
 15
 4
 3
 3
 02125
*Dunn's Terrace, Dor., Private way, from 36
 Minot Street to southeasterly.
 16
 10
 3
 7
 02122
*Dunning Way, W.R., Private way, from 465
 Arborway to southeasterly.
 11
 8
 6
 2
 02130
Dunreath Street, Rox., Public way, from 3
 Aspen Street to 230 Warren Street.
 12
 1
 7
 10
 02119
Dunstable Street, Chsn., Public way, from 280
 Main Street to 300 Main Street.
     1 - 47, 2 - 34
                                           2
                                           6
                                           1
                                           1
                                      02129
     36 - 58, 49 - 59
                                           2
                                      02129
Dunster Road, W.R., Public way, from 811
 Centre Street to 122 Pond Street.
 19
 8
 6
```

Wd

```
2
 02130
Dunwell Street, W.R., Public way, from 240
 Baker Street to 11 Heldun Street.
 5
 6
 6
 02132
Durant Street, W.R., Public way, from 428
 Baker Street to Barnes Street.
 17
 6
 6
 02132
Durham Street, B.P., Public way, from 116 St.
 Botolph Street to approximately 266 feet
 southeasterly at the M.B.T.A. Railroad.
 4
 5
 7
 1
 02115
Durland Street, Bri., Public way, from 30
 Hardwick Street to approximately 200 feet
 northeasterly.
 22
 7
 9
 4
 02135
Durnell Avenue, W.R., Public way, from 50
 Walworth Street to 4379 Washington Street.
     51 - 206, 61 - 145
                                         20
                                          2
                                           5
                                           6
                                      02131
      153 - 213
                                          20
                                           9
                                           5
                                           6
                                      02131
Dustin Street, Bri., Public way, from 677
 Cambridge Street to 116 North Beacon Street.
      Odd
                                          21
                                           6
                                           9
                                           4
                                      02135
     Even
                                          22
                                           6
                                           9
```

Duval Street, Bri., Public way, from 62 Antwerp Street to opposite 56 Waverly Street and opposite 64 South Waverly Street. Duxbury Road, Dor., Public way, from 224 River Street to Riverdale Road. Dwight Street, B.P., Public way, from 225 Shawmut Avenue to 520 Tremont Street. Dwinell Street, W.R., Public way, from 15 Addington Road to 266 Corey Street. Dyer Avenue, S.B., Private way from 324 Athens Street to 291 West Third Street. *Dyer Court, Dor., Private way, from 17 Capen Street to southwesterly. Dyer Street, Dor., Public way, from 28 Capen Street to 47 Evans Street. Note; there is a branch to Dyer Street, from 10 Dyer Street to Ufford Street (this is part of the Public way).

```
E Street, S.B., Public way, from Fargo Street
 to 190 Old Colony Avenue.
      147 - 191, 152 - 192
                                             5
                                             2
                                             5
                                        02127
      193 - 221, 196 - 272
                                             6
                                             2
                                             2
                                             5
                                        02127
      223 - 361, 280 - 372
                                             6
                                             3
                                             2
                                             5
                                        02127
      363 - 449
                                             6
                                             4
                                             2
                                             5
                                        02127
      380 - 448
                                             6
                                             1
                                             2
                                             5
                                        02127
      450 - 582
                                             6
                                             1
                                             2
                                             5
                                        02210
      451 - 575
                                             6
                                             4
                                             2
                                             5
                                        02210
```

Eagle Square, E.B., at the junction of Chelsea Street and East Eagle Street.

Eagle Street, W.R., from 82 Maplewood Street to southwest of Willet Street.

Public way, from 82 Maplewood Street to Willet Street.

*Private way, from Willet Street to southwesterly.

Earhardt Road, W.R., Private way, from 60 Clarendon Park to southeasterly.

*Earl Street, S.B., Private way, from opposite 163 Old Colony Avenue to 141 West Ninth Street.

Earnshaw Street, W.R., Public way, from 32 Miami Avenue to approximately 187 feet southeasterly.

East Street, B.P., Public way, from between 695 and 711 Atlantic Avenue to between 60 and 86 South Street.

East Street, Dor., Public way, from 34 Adams Street to 1259 Dorchester Avenue.

***East Street Place,** B.P., Private way, from 9 East Street to southwesterly.

East Berkeley Street, B.P., Public way, from between 275 and 363 Albany Street to between 494 and 512 Tremont Street.

1 - 273 2 - 68 72 - 284 **East Boston Expressway,** E.B., from Porter Street near Havre Street to the William F. McClellan Highway at Chaucer Street.

Note; there is a branch to the East Boston Expressway, from the East Boston Expressway to the Logan International Airport.

Note; this expressway, is under the care, control and custody of the MassDOT.

East Boundary Road, H.P., W.R., from near and opposite 4635 Washington Street through the Stony Brook Reservation to Enneking Parkway.

Note; this is a park road, under the care, control and custody of the D.C.R.

Eastbourne Street, W.R., Public way, from 744 West Roxbury Parkway to approximately 477 feet northeast of 236 Beech Street.

East Broadway, S.B., Public way, from 100 Dorchester Street to 65 Farragut Road.

481 - 609, 490 - 600	6
	4
	2
	5
(04 752 (12 751	02127
604 - 752, 613 - 751	6
	5
	2 5
	02127
753 - 787, 754 - 922	6
133 - 181, 134 - 922	7
	2
	5
	02127
789 - 869	6
, 63 663	8
	2
	5
	02127
871 - 969, 928 - 970	6
	9
	2
	5
	02127

^{*}East Brookline Gardenz, B.P., Private way, from East Brookline Street between Harrison

Avenue and Washington Street to northeasterly.

Note; these gardenz, are under the care, control and custody of the B.H.A.

East Brookline Street, B.P., Public way, from 609 Albany Street to opposite 1525 Washington Street.

Odd 8
2
2
1
02118
Even 8
1
2
1
02118

Eastburn Footway, Bri., Public way, from 45 Dighton Street to 14 Eastburn Street.

Eastburn Place, Bri., Private way, from 32 Eastburn Street to 41 Mt. Vernon Street.

Note; there is a branch to Eastburn Place, from 6 Eastburn Place to northeasterly.

Eastburn Street, Bri., Public way, from 59 Mt. Vernon Street to 424 Washington Street.

Eastburn Terrace, Bri., Private way, from 24 Eastburn Street to southeasterly.

East Canton Street, B.P., Public way, from 595 Albany Street to 660 Harrison Avenue.

```
Street
 02118
East Concord Street, B.P., from Biosquare
Drive to 1638 Washington Street.
Public way, from 1638 Washington Street to
 715 Albany Street.
*Private way, from opposite 715 Albany Street
 to Biosquare Drive.
 8
 2
 2
 1
 02118
East Cottage Street, Dor., Public way, from
 949 Dorchester Avenue to 554A Dudley
 Street.
     1 - 59, 2 - 40
                                           8
                                           5
                                           7
                                           3
                                      02125
     42 - 56
                                           8
                                           6
                                           7
                                           3
                                      02125
     62 - 98, 63 - 187
                                           7
                                          10
                                           7
```

East Dedham Street, B.P., Public way, from between 540 and 587 Albany Street to between 642 and 660 Harrison Avenue.

East Eagle Street, E.B., Public way, from 460 Chelsea Street to 48 Putnam Street.

```
East Eighth Street, S.B., Public way, from 1780 Columbia Road to 232 Dorchester Street.

224 - 288, 225 - 289

7
5
```

Eastern Avenue, B.P., Public way, from opposite 266 Commercial Street to approximately 407 feet southeasterly.

East Fifth Street, S.B., Public way, from 121 Farragut Road to 64 G Street.

```
East First Street, S.B., Public way, from
                                                                                                                                 5
 Farragut Road to 370 West First Street.
                                                                                                                             02127
      464 - 598, 465 - 599
                                                                                      East India Row, B.P., Public way, from
                                           5
                                                                                       Atlantic Avenue between and opposite Broad
                                           2
                                                                                       Street and India Street to Milk Street opposite
                                           5
                                                                                       Old Atlantic Avenue.
                                      02127
      603 - 895, 620 - 936
                                           6
                                                                                       3
                                           7
                                                                                       6
                                           2
                                           5
                                                                                       1
                                                                                       02110
      From Farragut Road to P Street, Odd.
                                           9
                                                                                      Eastland Road, W.R., Public way, from 16
                                           2
                                                                                       Bourne Street to 114 Bourne Street.
                                      02127
                                                                                       19
      From Dorchester Street to West First
                                                                                       7
      Street.
                                                                                       6
                                                                                       2
                                           2
                                                                                       02130
                                           5
                                                                                      East Lenox Street, B.P., Rox., Public way,
                                       02127
                                                                                       from 21 Fellows Street to between 1854 and
East Fourth Street, S.B., Public way, from
                                                                                       1888 Washington Street.
 124 Dorchester Street to approximately 115
 feet east of I Street and after an interval, from
                                                                                       8
 a point approximately 269 feet west of K
                                                                                       3
 Street to 85 Farragut Road.
      463 - 491
                                                                                       10
                                           4
                                                                                       02118
                                           2
                                           5
                                                                                      *East Main Street, W.R., Private way, from
                                       02127
                                                                                       Austin Street to Kingbird Road.
      464 - 616
                                           6
                                           4
                                                                                       14
                                           2
                                                                                       9
                                           5
                                                                                       4
                                      02127
                                                                                       7
      493 - 595
                                           7
                                                                                       02124
                                           3
                                                                                      Eastman Street, Dor., Public way, from 664
                                           2
                                                                                       Columbia Road to 34 Elder Street.
                                           5
                                      02127
      601 - 727
                                           6
                                                                                       10
                                           6
                                           2
                                                                                       7
                                                                                       3
                                           5
                                                                                       02125
                                       02127
      622 - 728
                                           6
                                                                                      Eastmont Road, H.P., Public way, from 53
                                           5
                                                                                       Dietz Road to opposite 53 Leighton Road.
                                           2
                                           5
                                                                                       18
                                      02127
                                                                                       19
      729 - 763, 730 - 764
                                           6
                                                                                       5
                                           7
                                                                                       8
                                           2
                                           5
                                      02127
                                                                                      East Newton Street, B.P., from Biosquare
      765 - 853, 766 - 854
                                           6
                                                                                       Drive to 1562 Washington Street.
                                           8
                                                                                      Public way, from 1562 Washington Street to
                                           2
                                                                                       635 Albany Street.
                                           5
                                                                                      *Private way, from opposite 635 Albany Street
                                       02127
                                                                                       to Biosquare Drive.
      855 - 941, 858 - 940
                                           6
                                           9
                                                                                       8
                                           2
                                                                                       2
                                                                                       2
```

East Ninth Street, S.B., Public way, from 254 Dorchester Street to Mercer Street between East Eighth Street and Reverend Richard A. Burke Street.

Easton Avenue, H.P., Public way, from 61 Dana Avenue to approximately 650 feet southwesterly.

Easton Street, Bri., Public way, from 91 Franklin Street to 263 North Harvard Street.

East Pier Drive, E.B., Private way, from Lewis Street to Piers Park Lane.

Note; this drive, is under the care, control and custody of the M.P.A.

East Second Street, S.B., Public way, from opposite 11 Dorchester Street to 23 M Street and after an interval, from 40 N Street to 27 Farragut Road.

East Seventh Street, S.B., Public way, from 1812 Columbia Road to 108 G Street.

```
399 - 455, 400 - 480
                                       3
                                       2
                                       5
                                  02127
480 ½ - 620, 481 - 617
                                       2
                                       2
                                       5
                                  02127
632 - 678
                                       6
                                       6
                                       2
                                       5
                                  02127
633 - 809
                                       1
                                       2
                                  02127
680 - 776
                                       6
                                       8
                                       2
                                       5
                                  02127
778 - 830
                                       6
                                       9
                                       2
                                       5
                                  02127
```

East Sixth Street, S.B., Public way, from Farragut Road near Columbia Road to 84 G Street.

CCI.	
409 - 479, 418 - 470	7
	3
	2
	5
	02127
481 - 621	7
	2
	2
	5
	02127
490 - 670, 627 - 675	6
	6
	2
	5
	02127
682 - 778, 685 - 770	6
,	8
	2
	5
	02127
780 - 900, 781 - 885	6
	9
	2
	5
	02127
	0212/

East Springfield Street, B.P., Public way, from near 817 Harrison Avenue to 1718 Washington Street.

```
02118
```

*East Stoughton Street, B.P., from between 700 and 710 Albany Street to Biosquare Drive.

East Third Street, S.B., Public way, from 58 Dorchester Street to 45 M Street and after an interval, from 56 N Street to 47 Farragut Road.

401 - 441, 402 - 422	6
	4
	2
	1
	02127
428 - 612, 463 - 611	6
,	5
	2
	1
	02127
613 - 807, 614 - 810	6
	7
	2
	1
	02127
816 - 860, 819 - 859	6
	9
	2
	- 1
	02127
	02127

Eastwood Circuit, W.R., Public way, from 19 Laurie Avenue to opposite 68 Laurie Avenue.

Eastwood Court, W.R., Private way, from 23 Eastwood Circuit to southwesterly.

*Eastwood Place, W.R., Private way, from 47
Eastwood Circuit to approximately 212 feet southwesterly.

Eaton Square, Dor., at the junction of Adams Street, Bowdoin Street and Church Street.

Eatonia Street, Bri., from 316 North Harvard Street to opposite 27 West Sorrento Street. Public way, from of opposite 27 West Sorrento

Public way, from of opposite 27 West Sorrento Street to approximately 180 feet southwesterly.

Private way, from 316 North Harvard Street to northeasterly.

Eden Street, Chsn., Public way, from opposite 338 Main Street to 74 Russell Street.

Edgar Street, Rox., Public way, from opposite 20 Annunciation Road to 520 Parker Street.

Edgebrook Road, W.R., Public way, from 10 Bonad Road to 165 Russett Road.

Edge Hill Street, Rox., Public way, from 18 Gay Head Street to 62 Round Hill Street.

Edgemere Road, W.R., Public way, from 5140 Washington Street to approximately 90 feet southeast of 5 Willers Street.

1 - 95, 2 - 102 20 110 - 154 18

```
WdPrec Dist PWD Zip
                                                                                                   Wd
                   Street
                                                                   Street
Edgemont Street, W.R., Public way, from 36
                                                                                    Edgewood Street, Rox., Public way, from 213
 Ainsworth Street to 1021 South Street.
                                                                                     Blue Hill Avenue to 344 Warren Street.
                                                                                     7
 7
                                                                                     10
 6
                                                                                     02119
 6
 02131
*Edgerly Place, B.P., Private way, from
 opposite
            39
                   Winchester Street
                                                                                     3
 southeasterly.
                                                                                     8
                                                                                     2
                                                                                     1
 1
                                                                                     02111
 2
 02116
                                                                                     Street.
Edgerly Road, Rox., Public way, from 16
                                                                                         Odd
 Haviland Street to opposite 14 Westland
 Avenue.
   Note; there is a portion of the original
 Edgerly Road location remaining, from 49
 Burbank Street to approximately 79 feet
                                                                                         Even
 northeasterly, this portion is still a public way.
     1 - 65, 2 - 44
                                          6
                                          8
                                         10
                                      02115
      48 - 64
                                          4
                                          5
                                          7
                                         10
                                                                                     16
                                      02115
                                                                                     5
Edgewater Drive, Dor., H.P., from 540 River
                                                                                     02136
 Street to 51 Mattakeeset Street.
Public way, from 540 River Street to 51
 Mattakeeset Street.
                                                                                     Avenue to
Private way, from 51 Mattakeeset Street to
                                                                                     northwesterly.
 southwesterly.
                                                                                     16
 18
                                                                                     11
 1
                                                                                     3
 4
                                                                                     7
 8
                                                                                     02124
 02126
Edgeway Terrace, H.P., W.R., Public way,
 from 71 Dale Street to approximately 1,200
                                                                                         Odd
 feet southwesterly.
 Note; this terrace, is a public footway.
 12
                                                                                         Even
 5
 8
 02131
*Edgewood Park, Rox., Private way, from
 opposite 3 Edgewood Street to northeasterly.
 12
 4
```

```
Edinboro Street, B.P., Public way, from 72
 Beach Street to between 83 and 105 Essex
Edison Green, Dor., Public way, from between
 905 and 921 Dorchester Avenue to 10 Pond
                                          9
                                          2
                                          3
                                      02125
                                         13
                                          7
                                          3
                                          3
Edith Street, H.P., Public way, from 122
 Beacon Street to 854 Metropolitan Avenue.
Edna Road, Dor., Public way, from 63 Granite
                approximately
                                 350
Edson Street, Dor., Public way, from opposite
 53 Milton Avenue to 142 Norfolk Street.
                                         17
                                          7
                                          4
                                          7
                                      02124
                                         17
                                          8
                                          4
                                          7
                                      02124
Edson Street, H.P., Public way, from 28
 Norton Street to approximately 179 feet
 southwest of 88 Chesterfield Street.
      1 - 11, 6 - 18
                                         18
                                         19
                                          5
```

Egleston Street, W.R., Public way, from 200

Boylston Street to 100 School Street.

2

5

3

5

8

6

3 7

9

4

```
9
02128
```

Elder Street, Dor., Public way, from 682 Columbia Road to 8 Humphreys Street.

Eldon Street, Dor., Public way, from opposite 4 Rosseter Street to 198 Washington Street.

Eldon Street, W.R., Private way, from 15 Robken Road to Selwyn Street between Hazelmere Road and Robken Road.

Eldora Street, Rox., Public way, from 162 Hillside Street to 8 Sunset Street.

Eldridge Road, W.R., Public way, from 264 Hyde Park Avenue to opposite 70 Patten Street.

1 - 9, 2 - 68 19
7
6
2
02130
11 - 65 19
6
2
02130

Eleanor Street, Bri., Public way, from 614 Cambridge Street to opposite 58 Ridgemont Street.

Odd 21
9
9
4
02134
Even 21
6
9
4
02134

Electric Avenue, Bri., Public way, from Goodenough Street between Faneuil Street

and North Beacon Street to 225 Parsons Street.

Elene Street, Dor., from 19 Alabama Street to the New Cavalry Cemetery.

Public way, from 19 Alabama Street to opposite 3 Wabash Street.

*Private way, from opposite 3 Wabash Street to the New Calvary Cemetery.

Elgin Street, W.R., Public way, from 2069 Centre Street to approximately 140 feet northwest of Hillcrest Street at the M.B.T.A. Railroad.

Elinor Road, W.R., Private way, from 62 Grove Street to northeasterly.

Odd 20
3
6
6
02132
Even 20
5
6
02132

Eliot Place, B.P., Private way, from 71 Stuart Street to northeasterly.

***Eliot Place,** W.R., Private way, from 39 Eliot Street to northeasterly.

Eliot Square, Rox.

Note; see John Eliot Square.

Prec Dist PWD Zip

Eliot Street, B.P., Public way, from 4 Columbus Avenue to Park Plaice.

Eliot Street, W.R., Public way, from 783 Centre Street to Pond Street between Burroughs Street and Dunster Road.

*Eliot Terrace, Rox., Private way, from 4 Centre Street to southeasterly.

Elizabeth Street, Dor., from 472 Norfolk Street to the M.B.T.A. Railroad.

Public way, from 472 Norfolk Street to 50 Astoria Street.

*Private way, from 50 Astoria Street to the M.B.T.A. Railroad.

Odd 18
2
4
7
02126
Even 14
7
02126
02126

*Elkins Street, S.B., Private way, from 72 K Street to Summer Street between East First Street and Power House Street.

Elko Street, Bri., Public way, from 747 Cambridge Street to 10 Sparhawk Street.

Ellard Road, H.P., Public way, from between 64 and 76 Ayles Road to 253 Wood Avenue.

 *Ellerton Road, W.R., Private way, from 20 Cheriton Road to approximately 306 feet southwesterly at the Cemetery.

*Ellery Court, S.B., Private way from 40 Ellery Street to northeasterly.

Ellery Street, S.B., from 25 Boston Street to approximately 153 feet north of 29 Dexter Street.

Public way, from 25 Boston Street to 29 Dexter Street.

*Private way, from 29 Dexter Street to approximately 153 feet northerly.

Ellet Street, Dor., Public way, from 144 Adams Street to approximately 95 feet northeasterly and after an interval, from a point approximately 91 feet southwest of 1345 Dorchester Avenue to 1345 Dorchester Avenue.

Ellington Street, Dor., Public way, from 624 Blue Hill Avenue to near 15 Greenwood Street.

1 - 61, 2 - 60 14 64 - 152, 65 - 143 14

Ellingwood Street, Rox., Public way, from 4 Estey Street to northwesterly.

```
Street
 8
 10
 02120
Ellis Street, H.P., Public way, from 24 Hillis
 Road to 1539 River Street.
 19
 5
 8
 02136
Ellis Street, Rox., Public way, from opposite
 41 Hawthorne Street to opposite 126
 Thornton Street.
 11
 2
 10
 02119
Ellison Avenue, Dor., Public way, from 101
 Gallivan Boulevard to 1162 Morton Street.
 17
 12
 3
 02126
Ellswood Street, W.R., Public way, from 440
 Baker Street to approximately 320 feet
 southwesterly.
 17
 6
 6
 02132
Ellsworth Street, Dor., Public way, from
 between 1326 and 1342 Dorchester Avenue to
 79 Freeport Street.
 15
 6
 3
 3
 02122
Ellwood Street, Chsn., from 20 Adams Street
 to 7 Putnam Street.
Public way, from 7 Putnam Street to
 approximately 214 feet northeasterly.
*Private way, from the end of the public way
 to 20 Adams Street.
 2
 1
 1
 02129
```

Elm Street, Chsn., Public way, from 69 High

Street to near 256 Medford Street.

1 - 39, 2 - 74

```
02129
      43 - 125, 76 - 130
                                            2
                                            4
                                            1
                                       02129
Elm Street, Dor., Public way, from 13 Everett
 Street to approximately 276 feet southwest of
 9 Ashland Street at the M.B.T.A. Railroad.
 16
 2
 3
 7
 02122
Elm Street, H.P., Public way, from 70
 Arlington Street to 67 West Street.
      Odd
                                           18
                                          15
                                            5
                                            8
                                       02136
      Even
                                          18
                                          14
                                            5
                                            8
                                       02136
Elm Street, W.R., Public way, from 105 Green
 Street to opposite 93 Sedgwick Street.
      1 - 73, 2 - 96
                                           19
                                            6
                                            6
                                            2
                                       02130
      83 - 95
                                          19
                                            9
                                            6
                                            2
                                       02130
Elmdale Street, Dor., Public way, from 416
 Adams Street to 72 King Street.
 16
 5
 3
 02122
Elmer Road, Dor., Public way, from 653
 Adams Street to 10 Carruth Street.
 16
 8
 3
 02124
Elm Hill Avenue, Rox., Public way, from 218
 Seaver Street to 545 Warren Street.
      1 - 81
                                           12
                                            9
                                            7
                                           10
                                       02121
```

291 Centre Street to approximately 237 feet northeasterly.

Elmont Street, Dor., Public way, from 30 Vassar Street to 7 Waterlow Street.

41 Kenberma Road.

Elwyn Road, Dor., Public way, from 525 Park

Street to approximately 103 feet northwest of

```
WdPrec Dist PWD Zip Street
                  Street
 4
 3
 02124
Ely Road, Dor., Public way, from opposite 19
Frederika Street to Kenmare Road.
 11
 3
 7
 02124
Embankment Road, B.P., from 100 Beacon
 Street to 160 Charles Street.
  Note; this is a park road, under the care,
 control and custody of the D.C.R.
 Note; the portion of Embankment Road, from
 near 96 Beacon Street to 165 Mt. Vernon
 Street, was name changed to David G. Mugar
 Way.
 5
 5
 8
 1
 02114
Embassy Road, Bri., Public way, from 183
 Chestnut Hill Avenue to opposite 5 Chiswick
 Terrace.
 22
 9
 9
 4
 02135
Emelia Terrace, W.R., Public way, from
 opposite 103 Willow Street to approximately
250 feet southwesterly.
 20
 18
 6
 6
 02132
Emerald Court, B.P., Public way, from
 Shawmut Avenue between East Berkeley
 Street and Millicent Way to approximately
 350 feet northwesterly and northeasterly.
 1
 2
 1
 02118
Emerson Place, B.P., Private way, from
 Blossom Street to northerly.
```

Note; this place, is not for public use.

Emerson Street, S.B., Public way, from 22 Dorchester Street to 99 M Street. 1 - 117 2 - 212, 133 - 199 225 - 275, 234 - 324 281 - 323 *Emery Road, Bri., Private way, from 449 Cambridge Street to near 32 Rugg Road. Emmet Place, E.B., Private way, from 17 Everett Street to 37 Everett Street. *Emmet Street, H.P., Private way, from 30 Hale Street to northwesterly. Emmet Street, S.B., Public way, from 613 East Second Street to 524 East Third Street. Emmons Street, E.B., Public way, from 28 Chelsea Street to 75 Paris Street.

Emmonsdale Road, W.R., Public way, from 34 Linnet Street to 81 Martin Street.

1 - 39, 2 - 66	20
	14
	6
	6
	02132
43 - 87, 66 - 86	20
	10
	6
	6
	02132

Empire Street, Bri., from 5 Hooker Street to approximately 271 feet northeast of North Harvard Street.

Public way, from near 510 Lincoln Street to approximately 271 feet northeast of North Harvard Street.

*Private way, from 5 Hooker Street to near 510 Lincoln Street.

Emrose Terrace, Dor., Public way, from 119 Magnolia Street to approximately 190 feet northwesterly.

***Endicott Court,** B.P., Private way, from 178 Endicott Street to southwesterly.

Endicott Street, B.P., Public way, from 283 Causeway Street to near 28 Cross Street.

1 - 67, 2 - 50 3 52 - 220, 73 - 225 3

*Endicott Terrace, Dor., Private way, from 1653 Dorchester Avenue to northwesterly.

Enfield Street, W.R., Public way, from 90 Robinwood Avenue to 47 Spring Park Avenue.

Wd

Englewood Avenue, Bri., Public way, from 332 Chestnut Hill Avenue to the Boston and Brookline Boundary Line.

Note; addresses: 1 - 37, 2 - 36; are within the Town of Brookline.

Enneking Parkway, H.P., W.R., from 82 Gordon Avenue through the Stony Brook Reservation to Washington Street opposite 2 La Grange Street and also to opposite 4635 Washington Street at the West Roxbury Parkway.

Note; this is a park road, under the care, control and custody of the D.C.R.

Ennis Road, W.R., Public way, from 26 School Street to approximately 370 feet southwesterly.

11 5 7 2

Enterprise Street, Dor., Public way, from 195 Boston Street to 79 Clapp Street.

Epping Street, Dor., Public way, from 26 Norfolk Street to opposite 622 Washington Street.

```
7
02124
```

Eric Road, Bri., Public way, from 65 Adamson Street to 274 Lincoln Street.

Ericsson Street, Dor., Public way, from opposite 74 Lawley Street to 192 Walnut Street.

*Erie Place, W.R., Private way, from 70 School Street to southwesterly.

Erie Street, Dor., Public way, from near 40 Glenway Street to 181 Washington Street.

1 - 23	14
	4
	4
	3
	02121
2 - 14	14
	2
	4
	3
	02121
16 - 158, 29 - 89	14
	7
	4
	3
	02121
93 - 143	14
	3
	4
	3
	02121

Erie Street, H.P., Private way, from between and opposite 490 and 570 Truman Parkway to between and opposite 490 and 570 Truman Parkway.

Ernest Avenue, H.P., Public way, from 1900 River Street to 2 West Milton Street.

```
1 - 29, 2 - 30
18
20
5
```

```
8
02136
33 - 49, 34 - 50
18
19
5
8
02136
```

Ernst Street, Rox., Public way, from between 60 and 70 Bragdon Street to 61 West Walnut Park.

Errol Street, Dor., Private way, from 606 Harvard Street to 39 Westmore Road.

Eskridge Street, Dor., Private way, from 37 Maryknoll Street to northwest of 28 Freeland Street.

Esmond Street, Dor., Public way, from 750 Blue Hill Avenue to 183 Harvard Street.

Essex Street, B.P., Public way, from near 695 Atlantic Avenue to 622 Washington Street.

Essex Street, Chsn., Public way, from 358 Main Street to Rutherford Avenue between Baldwin Street and West School Street.

Estabrook Road, Rox., Public way, from Dewitt Drive between Ruggles Street and 759 Shawmut Avenue to 759 Shawmut Avenue.

1 - 87, 2 - 88

```
Street
 5
 10
 02120
Estella Street, Dor., Public way, from between
520 and 536 Harvard Street to 607 Morton
 Street.
 14
 11
 4
 7
 02126
*Estes Avenue, Dor., Private way, from 50
 Wilrose Street to northeasterly.
 1
3
 3
 02121
Estey Street, Rox., Public way, from 170
 Fisher Avenue to 103 Lawn Street.
 10
8
 8
 10
 02120
 Greaton Road to approximately 165 feet
northeast of 25 Russett Road.
 7
 6
 6
 02132
```

```
Esther Road, W.R., Public way, from 3
Greaton Road to approximately 165 feet northeast of 25 Russett Road.

20
7
6
6
02132

Estrella Street, Rox., Public way, from 298
Centre Street to opposite 47 Priesing Street.

10
7
7
10
02130

Ethel Street, W.R., from opposite 121
Augustus Avenue to southeasterly
Public way, from opposite 121 Augustus
Avenue to approximately 70 feet southeast of 20 Granada Avenue.
```

*Private way, from the end of the public way

Etna Street, Bri., Public way, from 156 North

Beacon Street to approximately 208 feet

southwest of Elmira Street.

to southeasterly.

```
4
                                     02135
     93 - 107, 94 - 108
                                          3
                                          9
                                          4
                                     02135
Euclid Street, Dor., Public way, from 659
 Washington Street to opposite 31 Withington
 17
 8
 4
 7
 02124
Euclid Street, H.P., Private way, from 15
 Poydras to Neponset River Reservation.
 18
 5
 5
 8
 02126
Eugene Circle, Rox., Private way, from
 between 251 and 283 Heath Street to
 northeasterly.
 10
 8
 8
 10
 02130
Eugenia Road, W.R., Public way, from 350
 Beech Street to 181 Walworth Street.
 20
 9
 5
 6
 02131
Eulita Terrace, Bri., Public way, from 115
 Union Street near 56 Chestnut Hill Avenue to
 opposite 56 Winship Street.
 22
 3
 9
 4
 02135
Eunice Street, Dor., Public way, from 170
 Bowdoin Street to approximately 235 feet
 northwesterly.
 15
 2
 4
 3
 02122
Eustis Square, Rox.
```

Note; see Governor Eustis Square.

```
Eustis Street, Rox., Public way, from 24
Magazine Street to 2128 Washington Street.
     1 - 111, 2 - 100
                                            4
                                            7
                                           10
                                       02119
      116 - 306, 117 - 173
                                            8
                                            3
                                            7
                                           10
                                       02119
      185 - 305
                                            8
                                            7
                                            7
                                           10
                                       02119
```

Euston Path, Bri., Private way, from 38 Euston Road to 93 Nottinghill Road.

Euston Road, Bri., Public way, from 1695 Commonwealth Avenue to 108 Washington Street.

1 - 85, 2 - 100	21
	11
	9
	4
	02135
91 - 99	21
	10
	9
	4
	02135

Eutaw Street, E.B., Public way, from between 315 and 327 Border Street to 85 White Street.

```
1 - 99, 2 - 98 1
7
1
9
02128
100 - 124, 101 - 145 1
8
1
9
02128
```

Evandale Terrace, Dor., Public way, from 257 Savin Hill Avenue to approximately 285 feet northeasterly.

Evans Road, Bri., Public way, from 63 Corey Road to the Boston and Brookline Boundary Line.

Evans Street, Dor., Public way, from 83 Milton Avenue to 884 Morton Street.

1 - 67	17
	7
	4
	7
	02124
2 - 130, 71 - 137	17
	10
	4
	7
	02124

Evans Way, Rox., from near 230 Fenway to near 555 Huntington Avenue.

Note; this is a park road, under the care, control and custody of the Boston Parks and Recreation Department.

Evelyn Street, Dor., Public way, from 1282 Blue Hill Avenue to 529 Norfolk Street.

Odd	18
	2
	4
	7
	02126
Even	14
	14
	4
	7
	02126

Everdean Street, Dor., Public way, from 333 Freeport Street to 110 Victory Road.

Everett Avenue, Dor., Public way, from 26 Jerome Street to 75 Stoughton Street.

```
Odd 13
5
7
7
7
02125
Even 13
6
3
7
02125
```

***Everett Court,** E.B., Private way, from 248 Everett Street to northeasterly.

***Everett Place,** E.B., Private way, from 240 Everett Street to northeasterly.

*Everett Square, Bri., Private way, from 38 Westford Street to northeasterly.

Everett Square, Dor.

Note; see Edward Everett Square.

Everett Square, H.P., at the junction Fairmount Avenue, Central Avenue and River Street.

Everett Street, Bri., Public way, from 31 North Beacon Street to 1200 Soldiers Field Road.

Note; there is a portion of Everett Street, from near 33 Everett Street, that runs parallel, with the other portion of Everett Street (the portion of Everett Street that goes over the Massachusetts Turnpike) and ends at Braintree Street. It is also the same situation on the northerly side of the Massachusetts Turnpike. This portion of Everett Street, also runs parallel, with the other portion of Everett Street (the portion of Everett Street that goes over the Massachusetts Turnpike) and goes from near 171 Everett Street to 214 Lincoln Street.

Note; the portion of Everett Street, from 1200 Soldiers Field Road to 293 Western Avenue, is under the care, control and custody of the D.C.R.

1 - 287, 140 - 286 22 2 - 128 22

From Soldiers Field Road to Western Avenue, Odd.

From Soldiers Field Road to Western Avenue,
Even

Everett Street, Dor., Public way, from opposite 10 Mill Street to opposite 17 Park Street.

Everett Street, E.B., Public way, from 17 Jeffries Street to 81 Orleans Street.

Everett Street, H.P., Public way, from 26 Central Avenue to 1220 Hyde Park Avenue.

Everett Street, W.R., Public way, from 142 Carolina Avenue and Williams Street to Elm opposite 102 Seaverns Avenue.

Evergreen Street, Rox., Public way, from 99 Day Street to 246 South Huntington Avenue.

Odd 10 Even 10

Wd

Everton Street, Dor., Public way, from 280 Geneva Avenue to 92 Olney Street.

*Ewer Street, S.B., Private way, from 24 Damrell Street to 135 West Ninth Street.

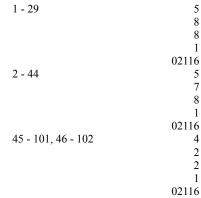
Exchange Place, B.P., Public way, from 50 Congress Street to Kilby Street between State Street and Water Street.

Exeter Plaza, B.P., at the junction of Boylston Street and Exeter Street.

Exeter Street, B.P., from Back Street between Dartmouth Street and Fairfield Street to 51 Huntington Avenue.

Public way, from 282 Beacon Street to 51 Huntington Avenue.

*Private way, from Back Street between Dartmouth Street and Fairfield Street to 282 Beacon Street.



 $\mathbf{W}\mathbf{d}$

Street

```
F Street, S.B., Public way, from 200 West
 Eighth Street to 361 West First Street.
      1-75
                                             5
                                             2
                                             5
                                       02127
      2-38
                                             6
                                             2
                                             2
                                             5
                                        02127
      46-184
                                             6
                                             3
                                             2
                                             5
                                       02127
      77-111
                                             7
                                             4
                                             2
                                             5
                                        02127
      115-221, 186-222
                                             6
                                             4
                                             2
                                             5
```

Fabyan Street, Dor., Public way, from 1029 Blue Hill Avenue to 400 Harvard Street.

*Factory Street, H.P., Private way, from 1351 Hyde Park Avenue to the M.B.T.A. Railroad.

Fairbanks Street, Bri., Public way, from 304 Faneuil Street to 533 Washington Street.

Fairbury Street, Rox., Public way, from 170 Blue Hill Avenue to opposite 38 Rand Street.

Fairfax Street, Dor., Public way, from 23 Beaumont Street to 34 Carruth Street.

 Fairfield Place, B.P., Private way, from 10 Harris Street to northeasterly.

Fairfield Street, B.P., from Back Street between Exeter Street and Gloucester Street to 795 Boylston Street.

Public way, from 332 Beacon Street to 795 Boylston Street.

*Private way, from Back Street between Exeter Street and Gloucester Street to 332 Beacon Street.

Fairland Street, Rox., Public way, from 66 Moreland Street to opposite 94 Mt. Pleasant Avenue.

Fairlane Road, W.R., Public way, from 2473 Centre Street to 54 New Haven Street.

*Fairlawn Avenue, Dor., Private way, from opposite 15 Bismarck Street to 61 Greenfield Road.

Fairmount Avenue, H.P., Public way, from 1178 River Street at Everett Square to the Boston and Milton Boundary Line.

Street	WdPrec	Dist PWD Zip	Street	Wd	Prec Dist PWD Zip
1 - 169	18 18 5 8			4 4 7 02126	
2 - 116	2136 18 13 5			*Falcon Lane, W.R., Private way, Deering Road to east of West Main Street	
124 - 310, 173 - 311	8 2136 18 16 5			14 9 4 7 02124	
	8 2136			Falcon Street, E.B., Public way, from Border Street to between 6 and 24 Gle Street.	
*Fairmount Court, H.P., Private way, between and below 99 and 165 Fairm Avenue to southeasterly and southwesterl From southeast of Fairmount Avenu	ount y.			1 - 135, 2 - 136	1 8 1 9 2128 1
From southwest of Fairmount Avenu	2136 i.e. 18 18 5 8			Falkland Street, Bri., Public way, from	9 1 9 2128 1 42
Fairmount Street, Dor., Public way, from Morton Street to 871 Washington Street. 1 - 93, 2 - 98	2136 .988 .17 .4 .3 .7			Brooksdale Road to 187 Faneuil Street. 22 11 9 4 02135	
97 - 209, 102 - 210	2124 17 12 3 7 2124			*Fall Road, W.R., Private way, from beta and opposite 201 and 221 Cottage Road Overlook Road.	
Fairview Avenue, H.P., Public way, River Street near Alvarado Avenue opp 75 Turtle Pond Parkway to the Fair	from osite			15 6 6 02132	
Cemetery. 18 19 5 8 02136				Faneuil Street, Bri., Public way, from Market Street to 639 Washington Stre Oak Square. 1 - 93, 2 - 148	
Fairview Street, W.R., Public way, from Arnold Arboretum opposite 2 Mendum S to 817 South Street.				95 - 205, 164 - 188	2135 22 11 9
20 4 5 6 02131				192 - 288, 211 - 413	4 2135 22 10 9
Fairway Street, Dor., Public way, from Blue Hill Avenue to opposite 885 Cum Highway.				294 - 406	4 2135 22 7

Prec Dist PWD Zip

```
02135
415 - 431
                                    22
                                     13
                                     9
                                      4
                                 02135
```

Faneuil Hall Marketplace, B.P., bounded by Chatham Street, Clinton Street, Commercial Street, Faneuil Hall Square and North Street.

Faneuil Hall Square, B.P., bounded by Chatham Street, Clinton Street, Congress Street, Dock Square, Faneuil Hall Marketplace and North Street.

*Fan Pier Boulevard, S.B., Private way, from Seaport Boulevard to Waterside Avenue.

Faraday Street, H.P., Public way, from 880 Truman Parkway to the Boston and Milton Boundary Line.

Fargo Street, S.B., Public way, from 437 D Street to Summer Street between D Street and Pappas Way.

1 - 69, 2 - 70 73 - 149, 74 - 150

Farmington Road, W.R., Public way, from 560 Veterans of Foreign Wars Parkway to opposite 100 Westover Street.

Farnham Street, Rox., from 68 Hampden Street to 100 Magazine Street.

Public way, from 68 Hampden Street to near 73 Reading Street.

*Private way, from near and opposite 73 Reading Street to 100 Magazine Street.

> 1 - 63, 2 - 6266 - 100, 67 - 111

Farnsworth Street, S.B., Private way, from 344 Congress Street to northeasterly.

Farguhar Street, W.R., Public way, from 1480 Centre Street to 893 South Street.

Farragut Road, S.B., Public way, from Columbia Road at East Sixth Street to opposite 940 East First Street.

*Farragut Street, W.R., Private way, from 460 Baker Street to approximately 440 feet southwesterly.

Farrar Avenue, H.P., Public way, from 83 Tacoma Street to 129 Wood Avenue.

Farrin Street, H.P., Public way, from 102 Chesterfield Street to approximately 254 feet southwesterly.

Farrington Avenue, Bri., Public way, from 58 Harvard Avenue to 29 Linden Street.

Farwell Avenue, H.P., Public way, from 143 Milton Avenue to 54 Summit Street.

Father Anthony Songin Way, S.B., Public way, from 38 Boston Street to 635 Dorchester Avenue.

Father Francis J. Gilday Street, B.P., Public way, from 30 East Concord Street to 11 East Newton Street.

> 1 - 87, 2 - 86 89 - 123, 108 - 134

*Faulkner Circle, Dor., Private way, from 21 Faulkner Street to the M.B.T.A. Railroad.

Faulkner Street, Dor., Public way, from 1491 Dorchester Avenue to near 24 Freeman Street.

Faunce Road, Dor., Public way, from 48 Fremont Street to 2 Merola Park and 244 West Selden Street.

1 - 47	18
	4
	4
	7
	02126
20 - 60	18
	2
	4
	7
	02126
53 - 55	18
	1
	4
	7
	02126
	02120

Favre Street, Dor., Public way, from 760 Cummins Highway to approximately 277 feet northeast of 19 Messinger Street.

1 - 69, 2 - 7073 - 89, 74 - 90

Favndale Road, W.R., Public way, from 49 Stellman Road to 4062 Washington Street.

> Odd Even

*Faxon Street, Rox., Private way, from 1457 Tremont Street to approximately 120 feet northeasterly.

Fay Street, B.P., Public way, from 105 East Berkeley Street to 409 Harrison Avenue.

Fayette Street, B.P., Public way, from 121 Charles Street South to Marginal Road between Arlington Street and Tremont Street.

```
Street
                                          WdPrec Dist PWD Zip Street
 02116
Favston Street, Dor., Rox., Public way, from
 310 Blue Hill Avenue to between 7 and 21
 Mascoma Street.
      Odd
                                          1
                                           4
                                          3
                                      02121
     Even
                                          13
                                          1
                                           7
                                           3
                                      02121
Faywood Avenue, E.B., Public way, from 29
 Orient Avenue to near 255 Orient Avenue.
 14
 1
 9
 02128
*Federal Court, B.P., Private way, from 115
 Federal Street to Milton Place.
 6
 1
 1
 02110
Federal Street, B.P., Public way, from 75 Milk
 Street to Summer Street near 265 Purchase
 Street.
 3
 6
 02110
Fellows Street, B.P., Rox., Public way, from
 10 Northampton to approximately 64 feet
 southwest of East Lenox.
 8
 3
 7
 1
 02119
*Fellsway Street, Dor., Private way, from 951
 Adams Street to 1 Milton Street.
 16
 11
 3
 7
 02124
```

*Fencourt Street, Rox., Private way, from

between 218 and 238 Hemenway Street to

between 393 and 407 Huntington Avenue.

```
10
 02115
Fendale Avenue, Dor., Public way, from
 opposite 8 Nevada Street to 913 Washington
 Street.
 17
 4
 3
 02124
Fenelon Street, Dor., Public way, from
 opposite 14 Merrill Street to 163 Washington
 Street.
 14
 4
 4
 3
 02121
Feneno Terrace, Bri., Public way, from 42
 Brainerd Road to the Boston and Brookline
 Boundary Line.
     Odd
                                         21
                                          8
                                          9
                                          4
                                     02134
     Even
                                         21
                                          5
                                          9
                                          4
                                     02134
*Fenner Street, Rox., Private way, from 6
 Cardington Street to northwest of 6 Dunford
 Street.
 11
 3
 7
 10
 02119
Fenno Street, Rox., Public way, from opposite
 69 Walnut Avenue to approximately 210 feet
 southeasterly.
 12
 1
 7
 3
 02119
Fensmere Road, W.R., Public way, from
 Deldorf Street at the rear of 166 Woodley
 Avenue to opposite 35 Willers Street.
 20
 3
 6
 6
 02132
```

Fenton Street, Dor., Public way, from opposite 18 Clayton Street to 14 Duncan Street.

Fenway, Rox., from 1154 Boylston Street to near 274 Brookline Avenue.

Note; this is a park road, under the care, control and custory of the D.C.R.

2 - 114	4
	7
	8
	10
	02215
120 - 238	4
	9
	7
	10
	02215
274 - 450	4
	10
	8
	10
	02215

Fenwick Place, Rox., Public way, from 58 Circuit Street to approximately 120 feet westerly.

Fenwood Road, Rox., Public way, from Brookline Avenue between Francis Street and Riverway to 747 Huntington Avenue.

Fermoy Heights Avenue, W.R., Public way, from Franklin Hill Avenue to Franklin Hill Avenue.

Fern Street, Bri., Public way, from 116 Franklin Street to opposite 8 Holton Street.

 Fernald Terrace, Dor., Public way, from 394 Quincy Street to approximately 415 feet northeasterly.

Fernboro Street, Dor., Public way, from opposite 89 Intervale Street to 55 Lawrence Avenue.

Ferncroft Road, W.R., Public way, from 182 Corey Street to opposite 20 Kirk Street.

Ferndale Street, Dor., Public way, from 119 Norfolk Street to 124 Southern Avenue.

Fernwood Road, W.R., Public way, from 295 La Grange Street to 32 Landseer Street.

Ferrin Street, Chsn., Public way, from 108 Bunker Hill Street to approximately 445 feet southeasterly and after an interval, from a point approximately 140 feet northwest of Lowney Way to Lowney Way.

Ferrin Way, Chsn., Public way, from 75 Ferrin Street to Hickory Avenue at the rear of 86 Bunker Hill Street.

02126

```
WdPrec Dist PWD Zip Street
                   Street
 02129
Fessenden Street, Dor., Public way, from 1294
 Blue Hill Avenue to 557 Norfolk Street.
 2
 4
 7
 02126
*Fidelis Way, Bri., Private way, from 1542
 Commonwealth Avenue to 135 Washington
 Street.
     Odd
                                          9
                                          9
                                          4
                                     02135
     Even
                                         21
                                         10
                                          9
                                          4
                                     02135
Fid Kennedy Avenue, S.B., Private way, from
 Dolphin Way to approximately 2,450 feet
 westerly.
 6
 1
 2
 02210
Field's Corner, Dor., at the junction of Adams
 Street and Dorchester Avenue.
 15
 6/9
 3
 3/7
 02122
*Field's Court, Dor., Private way, from 65
 Willow Court to northeasterly.
 8
 2
 3
 02125
Fieldmont Street, H.P., Public way, from
 opposite 130 Bradlee Street to approximately
 150 feet southeasterly.
 18
 8
 5
 8
 02136
*Field Sparrow Way, W.R., Private way,
```

from West Main Street to West Main Street.

14

```
Fifield Street, Dor., Public way, from 12
 Church Street to 7 Winter Street.
 15
 4
 3
 3
 02122
Fifth Avenue, Chsn., Public way, from
 opposite 114 Sixteenth Street to 6 Thirteenth
 Street.
 2
 2
 1
 1
 02129
Fifth Street, Chsn., Public way, from 93
 Chelsea Street to First Avenue.
 2
 2
 02129
*Filomena Road, W.R., Private way, from 19
Hayes Road to approximately 215 feet
northeasterly.
 20
 2
 5
 6
 02131
*Finch Street, W.R., Private way, from
 Warbler Way to West Main Street.
 14
 8
 4
 02126
First Avenue, Chsn., from Fifth Street to
Sixteenth Street.
Public way, from Fifth Street to Thirteenth
 Street.
Private way, from Thirteenth Street to
Sixteenth Street.
 2
2
 1
 1
 02129
Firth Road, W.R., Public way, from opposite
 137 Florence Street to 4140 Washington
 Street.
 19
 13
```

Wd

```
Street
                                          WdPrec Dist PWD Zip Street
 5
 02131
Fish Lane, S.B., Private way, from 535 East
 Third Street to southerly.
 5
 2
 5
 02127
Fisher Avenue, Rox., Public way, from 841
 Parker Street to 83 Parker Hill Avenue.
      1 - 229, 2 - 90
                                         10
                                          5
                                          8
                                         10
                                      02120
     94 - 166
                                         10
                                          6
                                          6
                                         10
                                      02120
      174 - 230
                                         10
                                          8
                                          8
                                         10
                                      02120
Fisher Road, W.R., Private way, from opposite
 111 Grove Street to northeasterly.
 20
 3
 6
 6
 02132
Fiske Terrace, Bri., Public way, from 18
 Brainerd Road to the Boston and Brookline
 Boundary Line.
 21
 5
 9
 4
 02134
Fiske's Wharf, B.P., Private way, from 455
 Commercial Street to northeasterly.
 2
 1
 1
 02109
Fitzgerald Expressway, B.P.
 Note; see John F. Fitzgerald Expressway.
Flagship Avenue, Chsn., Public way, from 197
 Eight Street to approximately 555 feet
```

southwesterly and southeasterly.

```
02129
*Flaherty Way, S.B., Private way, from 59 B
 Street to 200 D Street.
      14 - 74
                                           6
                                           1
                                           2
                                           5
                                       02127
      111 - 175
                                           6
                                           2
                                           5
                                       02127
Flavia Street, Dor., Public way, from 71
 Chickatawbut Street to 73 Oakton Avenue.
 16
 9
 3
 7
 02122
Fleet Street, B.P., Public way, from 252
 Commercial Street to 361 Hanover Street.
     1 - 7
                                           3
                                       02113
      2 - 32, 9 - 29
                                           3
                                       02113
     31 - 61, 34 - 66
                                           3
                                           1
                                           1
                                      02109
*Fleet Street, H.P., Private way, from 55
 Milton Street to 166 Readville Street.
 20
 5
 8
 02136
Fletcher Street, W.R., Public way, from 81
 Montclair Avenue to 909 South Street.
      1 - 129, 2 - 106
                                          20
                                           5
                                           2
                                       02131
      110 - 130
                                          20
                                           6
                                           6
                                           2
                                       02131
*Flint Place, S.B., Private way, from 124
 Marine Road to northerly.
```

```
WdPrec Dist PWD Zip Street
                  Street
 02127
Flint Street, Dor., Public way, from 434
Norfolk Street to approximately 416 feet
 southeasterly at the M.B.T.A. Railroad.
 14
 5
 4
 7
 02126
Flood Square, S.B., at the junction of East
 Broadway, Emerson Street and I Street.
 4/5
 2
 5
 02127
*Floral Place, H.P., Private way, from 43
 Williams Avenue to southwesterly.
 18
 18
 5
 8
 02136
Florence Street, W.R., from 415 Hyde Park
 Avenue to the M.B.T.A. Railroad and after an
 interval, from 179 Brown Avenue at 2
 Blakemore Street to opposite 79 Poplar
 Street.
Public way, from 179 Brown Avenue at 2
 Blakemore Street to opposite 79 Poplar
 Street.
*Private way, from 415 Hyde Park Avenue to
 the M.B.T.A. Railroad.
     1 - 49, 2 - 52, 201 - 231
                                        19
                                        10
                                         5
                                     02131
     60 - 220, 63 - 195
                                        19
                                        13
                                         5
                                         2
                                     02131
     From Hyde Park
                          Avenue
                                       the
     M.B.T.A. Railroad.
                                        19
                                        12
                                         6
                                         2
                                     02131
Florian Street, W.R., Public way, from 398
Hyde Park Avenue to 25 Southbourne Road.
     7 - 75
                                        19
```

12

6

2 02131

19

12

79 - 99

```
02131
Florian Way, W.R., Public way, from 37
 Florian Street to approximately 300 feet
 southwesterly.
 19
 12
 6
 2
 02131
Florida Street, Dor., Public way, from 336
 Ashmont Street to opposite 24 King Street.
      1 - 39, 2 - 38
                                          16
                                           4
                                           3
                                           7
                                       02124
      40 - 134, 43 - 129
                                          16
                                           6
                                           3
                                           7
                                       02124
Floyd Street, Dor., Public way, from 986 Blue
 Hill Avenue to opposite 140 Callender Street.
      1 - 51, 2 - 58
                                          14
                                          12
                                           4
                                           7
                                       02124
      55 - 109, 62 - 110
                                          14
                                          10
                                           4
                                       02124
Follen Street, B.P., Public way, from 86 St.
 Botolph Street to approximately 266 feet
 southeasterly at the M.B.T.A. Railroad.
      Odd
                                           5
                                           7
                                       02116
      Even
                                           4
                                           2
                                           2
                                           1
                                       02116
*Folsom Avenue, Rox., Private way, from 777
 Parker Street to northwesterly.
 10
 5
 8
 10
 02120
Folsom Street, Dor., Public way, from
 opposite 630 Dudley Street to 17 Robin Hood
 Street.
 13
 2
 7
```

```
Street
                                         WdPrec Dist PWD Zip
                                                                  Street
 3
 02125
Folsom Street, H.P., Private way, from 3 Dana
 Avenue to southwesterly.
 18
 5
 8
 02136
Folsom Street, W.R., Private way, from 7
 Florian Street to 8 Neponset Avenue.
 19
 12
 6
 2
 02131
Foodmart Road, Rox., Public way, from
 Widett Circle to Widett Circle.
 7/8
 2/5
 2
 5
 02118
Forbes Street, Rox., W.R., Public way, from
 362 Centre Street to 107 Chestnut Avenue.
                                         19
     Odd
                                          6
                                          2
                                     02130
     Even
                                         10
                                          9
                                          6
                                          2
                                     02130
Ford Street, E.B., Public way, from opposite
 15 Breed Street to 972 Saratoga Street.
 1
 13
 1
 9
 02128
*Fordham Court, W.R., Private way, from
 218 South Street to northeasterly.
 10
 6
 02130
Fordham Road, Bri., Public way, from 48
 Brighton Avenue to 1161 Commonwealth
 Avenue.
```

```
*Forest Place, Chsn., Private way, from 26
 Eden Street to northeasterly.
 2
 6
 1
 02129
*Forest Place, Rox., Private way, from 62
 Forest Street to northeasterly.
 8
 7
 10
 02119
Forest Street, Rox., Public way, from 12 Mt.
 Pleasant Avenue to opposite 143 Mt. Pleasant
 Avenue.
      1 - 41, 2 - 26
                                            8
                                            3
                                            7
                                           10
                                       02119
      30 - 86, 45 - 85
                                            8
                                            7
                                            7
                                           10
                                       02119
Forest Hills Avenue, W.R., Private way, from
 near 131 Morton Street to the Forest Hills
 Cemetery.
 11/19
 7/8
 6
 2
 02130
Forest Hills Square, W.R., at the junction of
 Morton Street and Washington Street.
 11
 7/8
 6
 2
 02130
Forest Hills Street, W.R., Public way, from
 near and opposite 113 Morton Street to 3320
 Washington Street.
      1 - 31, 2 - 32
                                           11
                                            5
                                            7
                                            2
                                       02130
      34 - 180, 81 - 245
                                           11
                                            7
                                            6
```

Prec Dist PWD Zip

Even

Forsyth Way, Rox., from Fenway at the rear of 465 Huntington Avenue to near 409 Huntington Avenue.

2 - 44

50 - 134, 133 - 143

Prec Dist PWD Zip

Francis Street, Rox., Public way, from 733

Huntington Avenue to near 334 Riverway.

Prec Dist PWD Zip

Jamaicaway opposite 200 Pond Street to opposite 329 Perkins Street. Note; this is a park road, under the care,

control and custody of the D.C.R.

8

2

1

8

3

7 7 2

12 9

7

10

02120

Franklin Hill Avenue, W.R., Public way, from

between 86 and 156 American Legion

Prec Dist PWD Zip

*Franklin Place, W.R., Private way, from 3892 Washington Street at 6 Brookway Road to southeasterly.

Franklin Square, Bri., at the junction of Fern Street and Franklin Street.

Franklin Street, B.P., Public way, from India Street at the John F. Fitzgerald Expressway Surface Road to opposite 369 Washington Street.

Franklin Street, Bri., Public way, from 375 Cambridge Street to 4 Braintree Street and after and interval, from 320 Lincoln Street to 223 North Harvard Street.

1 - 81, 2 22 85 - 201, 204 22

Franklin Street, Chsn., Public way, from 132 High Street to 301 Main Street.

*Franklin Street, Dor., Private way, from near 83 Walnut Street to 36 Water Street.

 Franklin Street, H.P., from 20 Dedham Street to opposite 18 Sunnyside Street.

Wd

Public way, from opposite 18 Sunnyside Street to 24 Thompson Street.

*Private way, from 23 Thompson Street to 20 Dedham Street.

Franklin Terrace, H.P., Public way, from 46 Warren Avenue to approximately 332 feet northeasterly.

Frawley Street, Rox., Public way, from 181 Hillside Street to 804 Huntington Avenue.

*Frazer Street, Dor., Private way, from 5 Marsh Street to 200 Milton Street.

Frazer Street, H.P., Public way, from 13 Reddy Avenue to 311 Wood Avenue.

Frederick Street, S.B., Public way, from 23 Lark Street to opposite 182 West Ninth Street.

Frederick Douglass Square, Rox., at the junction of Cabot Street, Hammond Street and Tremont Street.

```
10
02120
```

Frederika Street, Dor., Public way, from 440 Gallivan Boulevard to 280 Minot Street.

*Fredonia Street, Dor., Private way, from 79 Westville Street to southeasterly.

Freeland Street, Dor., Public way, from 63 Standard Street to approximately 151 feet northwest of Eskridge Street.

Freeman Avenue, W.R., Public way, from opposite 171 Grove Street to 5135 Washington Street.

Freeman Place, B.P., Private way, from 15 Beacon Street to northwesterly.

Freeman Street, Dor., Public way, from 28 Charles Street to near 33 Faulkner Street.

Freeport Street, Dor., Public way, from 1246 Dorchester Avenue to 730 William T. Morrissey Boulevard and after an interval, from opposite 944 William T. Morrissey Boulevard to 248 Neponset Avenue.

Note; the portion of Freeport Street, from 650 William T. Morrissey Boulevard to 730

William T. Morrissey Boulevard, is under the care, control and custody of the D.C.R.

1 - 159, 2 - 160	15
	6
	3
	3
	02122
162 - 508, 163 - 519	16
	2
	3
	3/7
	02122
516 - 626	16
	10
	3
	7
	02122
525 - 603	16
	7
	3
	7
	02122

Freeport Way, Dor., Public way, from 50 Freeport Street to approximately 440 feet northeasterly.

Fremont Street, Dor., Public way, from opposite 1525 Blue Hill Avenue to 401 River Street.

1 - 69, 50 - 72 2 - 18 24 - 48

French Street, Dor., Public way, from 216 Delhi Street to 15 Violet Street.

*French Terrace, Rox., Private way, from 10 Gore Street to approximately 129 feet southwesterly.

```
10
02120
```

Fresno Street, W.R., Public way, from Alder Street at the rear of 106 Walworth Street to 111 Durnell Avenue.

Friend Street, B.P., Public way, from 111 Causeway Street to Market Street, Merrimac Street and New Chardon Street.

Friendship Road, H.P., Public way, from 50 Belnel Road to 25 Osceola Street.

Frontage Road, B.P., Rox., from 400 Southampton Street to West Fourth Street between Albany Street and Dorchester Avenue.

Note; this road, is under the care, control and custody of the MassDOT.

Frontenac Street, Dor., Public way, from 1158 Blue Hill Avenue to 137 Lucerne Street.

Frost Avenue, Dor., Public way, from 20 Boutwell Street to opposite 87 Westglow Street.

*Fruean Place, Dor., Private way, from 52 Church Street to 233 Hancock Street.

 Fruit Street, B.P., Public way, from 215 Charles Street to 36 North Grove Street.

Fulda Street, Rox., Public way, from 6 Ellis Street to opposite 219 Highland Street.

Fuller Street, Bri., Public way, from 1114 Commonwealth Avenue to the Boston and Brookline Boundary Line.

Fuller Street, Dor., Public way, from 1953 Dorchester Avenue to 972 Morton Street.

1 - 113	17
	11
	4
	7
	02124
2 - 210	17
	4
	3
	7
	02124
117 - 341	17
	10
	4
	7
	02124
214 - 340	17
	12
	3
	7
	02124

Fullerton Street, B.P., from opposite 148
Brookline Avenue to the M.B.T.A. Railroad.
Public way, from opposite 148 Brookline
Avenue to approximately 450 feet
northwesterly.

Private way, from the end of the public way to the M.B.T.A. Railroad.

Fulton Place, B.P., Public way, from 149 North Street to approximately 78 feet

```
southeasterly.
3
1
1
1
02109
```

Fulton Street, B.P., Public way, from Cross Street between Commercial Street and North Street to near 3 Lewis Street.

*Fulton Street, H.P., Private way, from near 10 A Street to northeast of 20 Margin Street.

Furbush Road, W.R., from 370 Corey Street to 819 La Grange Street.

Public way, from 370 Corey Street to approximately 75 feet southwest of Banks Street and after an interval, from a point approximately 402 feet northeast 819 La Grange Street to 819 La Grange Street.

*Private way, from a point approximately 75 feet southwest of Banks Street to a point approximately 402 feet northeast of 819 La Grange Street.

Furnival Road, W.R., Public way, from opposite 24 Parkside Drive to 321 Pond Street.

Street	warrec	DIST P WD ZIP	Street	wu	rrec
G Street, S.B., Public way, from 1406 Co				Gallups Island, Boston Harbor.	1
Road to opposite 402 East Third S Dorchester Street.				Galty Avenue, Dor., Public way, from 60 Mer. Avenue to approximately 63 feet southeast of	
1 - 41, 2 - 44	6 4			Barna Road.	17 43
	2 5				7
42 175 47 177	02127			02124	
43 - 165, 46 - 166	7 3 2 5			Gannett Street, Rox., Public way, from Gaston Street to opposite 18 Holborn Street.	
	02127			02121	10
Gage Street, B.P., Public way, from opportunity of the Street at the Str	rear of			Garden Court Street, B.P., Public way, fro Fleet Street to 3 North Square.	om 7
699 Massachusetts Avenue.	8 22			Odd	3
02118	1				1
Gainsborough Street, B.P., Rox., Publ	ic way			00	1 2113
from 120 Hemenway Street to approx 215 feet southeast of St. Botolph Stree	imately			Even	3
M.B.T.A. Railroad.	4 87				1 1
	10			02	2113
02115				Garden Street, B.P., Public way, from Cambridge Street to 63 Myrtle Street.	240 5
Gallivan Boulevard, Dor., from oppos Morton Street to 415 Neponset Aven Neponset Circle.				,	48 1
Note; this boulevard, is under the care,	control			02114	
and custody of the MassDOT. 1 - 121, 2 - 80	17			*Garden Street Arch, B.P., Private way, 1 19 Garden Street to westerly.	
	12 3			19 Garden Street to Westerry.	5 48
	7 02124			02114	1
84 - 306, 123 - 281	17			Gardena Street, Bri., from 248 Market Stre	et to
	4 3 7			southeast of 61 Dustin Street. Public way, from 248 Market Street to 60 Du Street.	ıstin
299 - 497, 310 - 500	02124 16			*Private way, from 61 Dustin Street	to
,	11 3			southeasterly. 1 - 99, 2 - 100	22 6
	7 02124				9
503 - 815	16 12			02	4 2135
	3			Southeast of Dustin Street.	21 6
	7 02124				9
512 - 710	16 9			02	4 2135
	3 7			Gardenside Street, W.R., Public way, from Brown Avenue to opposite 80 Sherwood Stre	
712 - 720	02124 16			10	19 56
	9				
	7			02131 Condoor Place S.B. Private year from 170.1	Wast
726 - 816	02122 16			Gardner Place, S.B., Private way, from 170 Broadway to northeasterly.	6
	10				12 5
	7			02127	-
	02122				

Wd

Roxbury Street.

Street	WdPrec	Dist PWD Zip	Street	Wd	Prec Dist PWD	Zip
	57 10			General Lawrence J. Logan Way, S.B., I way, from opposite 32 General Willia	Public m H.	
02119				Devine Way to near 391 Old Colony Avenu		
Gay Head Street, Rox., Public way, from					72 5	
Centre Street to opposite 83 Minden Street.	10 66			02127		
02130	2			General William H. Devine Way, S.B., I way, from 622 Dorchester Avenue to 34.		
Gayland Street, Rox., Public way, from opp				Colony Avenue. Odd	7	
14 Judson Street to 90 West Cottage Street.	13 17				6 2	
00105	3				5	
02125					02127	
Gaylord Street, Dor., Public way, from opposite 21 Chamberlain Street to 369 Washin				Even	7 7	
Street.	17				2	
	14				5)2127	
02124	3					
	100			Geneva Avenue, Dor., Rox., Public way, 476 Blue Hill Avenue to 213 Park Street.	from	
*Gem Avenue, Bri., Private way, from Academy Hill Road to northwesterly.	109 22			1 - 111	14	
reading 1111 Road to northwesterry.	99				3 4	
02125	4				3	
02135)2121	
Gene Street, Dor., Public way, from 48 B Street to opposite 29 Humphreys Street.	7			2 - 232	14 1 4	
7	10 3				3	
02125				135 - 295)2121 14	
				133 - 293	4	
					4	
					3)2121	
General Casimir Pulaski Skyway, Dor.,				236 - 294	15	
S.B., from its connection with the Jol Fitzgerald Expressway in the vicinity					2 4	
Massachusetts Avenue and Southampton	Street				3	
to its connection with the Sargent Willia Walsh Memorial Expressway at Nep				300 - 394, 305 - 429)2121 15	
Circle.				300 - 394, 303 - 429	5	
Note ; this skyway, is under the care, contro	l and				4	
custody of the MassDOT.					3)2122	
General Casimir Pulaski Square, S.B., a junction of Al Zwiercan Way and Boston St				414 - 490	15	
Janotton of the Ewickean Way and Boston St	78				8 3	
	25				3	
02127					02122	
General Heath Square, Rox., at the juncti	on of			433 - 489	17 2	
Heath Street, New Heath Street, Parker S	Street				4	
and Wensley Street.	10 76				3)2122	
	10			491 - 531, 492 - 536	16	
02130					1 3	
General Jozef Pilsudski Way, S.B., Public					7/3	
from James O'Neill Street to Reverend Ric A. Burke Street.	chard 7)2122	
II. Buike succe.	62			*Geneva Street, E.B., Private way, from	n 254	
02127	5			Maverick Street to northeast of 168 Gove S	treet.	
02127					12 19	
					17	

02128	
George Street, H.P., Public way, from 21 Jo Road to 829 River Street.	18 65
	8
02126	
George Street, Rox., Public way, from Hampden Street to 50 Shirley Street. 1 - 75, 2 - 80	152 8
1 - 73, 2 - 80	3
	7
02	10 119
77 - 141, 82 - 122	8
*	5
	7 10
02	119
124 - 146	8
	6
	7 10
02	119
George R. Visconti Road, E.B., Public v	vav.
from near 184 Bremen Street to near London Street.	177
Note; this road, runs parallel with the north- side of the State Highway. Note; the portion of George R. Visconti Re- from London Street to Paris Street, is under care, control and custody of the MassDOT.	oad, the 1
	41
02128	9
George A. Wilson Square, Bri., at the junc of Academy Hill Road and Chestnut Avenue.	tion Hill
Note; also know as Brighton Square.	22
3/9	94
02135	
	1
Georges Island, Boston Harbor.	1
Georgetowne Drive, H.P., W.R., from oppo 50 Dedham Parkway to 23 Willers Street. Public way, from 23 Willers Street approximately 95 feet southeasterly.	site to
*Private way, from the end of the public way opposite 50 Dedham Parkway.	y to 18
_	23
5 02136	6
Georgetowne Place, H.P., W.R., Private v	vav.
from near 681 Georgetowne Drive	to
southwesterly.	18
5	23 6
02136	-

Georgia Street, Rox., Public way, from 455 Blue
Hill Avenue to 62 Elm Hill Avenue. 1 - 95, 70 - 96
2 7
10 02121
2 - 68 12 7
7 3
02121
Geraghty Terrace, H.P., Public way, from 208 Wood Avenue to approximately 199 feet northeasterly. 18
02136
Gerald Road, Bri., Public way, from 2039 Commonwealth Avenue to opposite 56 Greycliff Road.
89 4
02135
Gerard Street, Rox., Public way, from 34 Howard Street to 875 Massachusetts Avenue. 1 - 157 8
7
02119
2 - 130 8
7 10
02119 140 - 158
5 7
10 02119
Germania Street, W.R., Public way, from 207
Boylston Street to 22 Brookside Avenue. 11 666 2
02130
Gerrish Street, Bri., Public way, from opposite 62 Brooks Street to approximately 820 feet northwesterly.
9 02135
Gertrude Road, W.R., Public way, from 275 Park Street to opposite 117 Wren Street. 20
6 02132
Gibson Street, Dor., from 1568 Dorchester Avenue to Sturtevant Street between Christopher
Street and Parkman Street. Public way, from 1568 Dorchester Avenue to 329 Adams Street.

*Private way, from 326 Adams Street to Sturtevant Street between Christopher Street and	02130
Parkman Street. 1 - 79, 2 - 78 16 1 3	Gladeside Avenue, Dor., Public way, from 349 River Street to approximately 85 feet northeast of Donwood Terrace. 1 - 111, 2 - 18 18
7 02122	4
83 - 101, 84 - 100	4 7
2 3 7 02122	02126 24 - 112 18 1
	4 7
*Gifford Place, S.B., Private way, from 16 Ward Street to northeasterly.	02126
62 5	Gladeside Terrace, Dor., Public way, from near 68 Gladeside Avenue to approximately 152 feet
02127	westerly. 18
Gilday Street, B.P. Note; see Father Francis J. Gilday Street.	02126
*Gillespie's Lane, Dor., Private way, from 500 River Street to the M.B.T.A. Railroad. 18	Gladstone Street, E.B., from 10 Walley Street to near and opposite 440 William F. McClellan Highway.
02126	Public way, from 10 Walley Street to approximately 508 feet northwest of Breed Street.
Gillette Park, S.B., Private way, from Dorchester Avenue between the Fort Point Channel and West Second Street opposite Foundry Street to southeasterly. 6	*Private way, from the end of the public way to near and opposite 440 William F. McClellan Highway.
5	1 02128
02127	
Gilman Street, W.R., Public way, from 914 Canterbury Street to 73 Mt. Calvary Road. 18 75 2	Gleason Street, Dor., Public way, from opposite 15 Bradshaw Street to opposite 152 Harvard Street.
02131	02121
Gilmer Street, Dor., Public way, from 96 Wellington Hill Street to 62 Westmore Road. 14 84 7	Glen Lane, W.R., from near and opposite 640 Blue Hill Avenue to 91 Glen Road. Note; this lane, is within Franklin Park, it is
02126	under the care, control and custody of the Boston Parks and Recreation Department. 12
Gilmore Bridge, Chsn., Cambridge. Note; see John F. Gilmore Bridge.	77 2
Gilmore Terrace, W.R., Public way, from 221	02130
Park Street to approximately 200 feet southwesterly. 20 11	Glen Road, W.R., Public way, from Glen Lane within Franklin Park to 3346 Washington Street.
6 02132	7 62
Ginita Street, Dor., Public way, from 373 Centre	02130
Street to approximately 171 feet southeasterly. 16 5 37	Glen Street, Dor., Public way, from 34 Glendale Street to 19 Trull Street. 15
02122	02125
Glade Avenue, W.R., Public way, from 79 Glen Road to approximately 358 feet southwesterly.	Glenarm Street, Dor., Public way, from 408 Seaver Street to 139 Washington Street. 1 - 35, 26 - 34
7 62	6

1	Street	WdPrec	Dist PWD Zip	Street	Wd	Prec Dist PWD	Zip
2-22 14 4 4 6212 4 4 6212 6 14 4 6212 6 14 4 6212 6 15 6 6 6 6212 6 16 6 6 7 17 6 16 16 16 16 17 6 16 16 17 6 16 16 17 6 16 16 17 6 16 17 6 16 17 6 17		4			80 - 220, 85 - 215	20	
2-22 14					·		
4	2 - 22						
Gleaburne Street, Rox. Public way, from 10	2 - 22				0		
Openation					Glenham Street WR Public way	from	
OFForeign Wars Parkway at 543 Baker Street. 20		_					
Holborn Street to approximately 230 feet northeasterly. 67						et. 20	
12					6		
Glenhaven Road, W.R., Public way, from 2335 Centre Street to 18 Joyce Kilmer Road. 20 Centre Street, Dist., Public way, from 2355 Centre Street, Dist., Public way, from 35 Centre Street, Dist., Public way, from 36 Centre Street, Dist., Public way, from 18 Centre Street, Dist., Public way, from 18 Centre Street of 18 Joyce Kilmer Road. W.R., Public way, from 18 Centre Street of 496 Poplar Street in 496 Poplar						O	
Centre Street to 18 Joyce Kilmer Road 20	•				Clenhaven Road WR Public way from	2335	
Clenburaic Road, W.R., Public way, from opposite 7 Burnside Avenue to 35 Cerdan Avenue.	02121	10					
opposite 7 Burnside Avenue to 35 Cerdan Avenue. 66 6 02131 6102132 6102132 6102132 6102132 6102132 6102132 6102132 6102133 6102132 6102133 6102134 6102133 6102134 6102133 6102134 6102133 6102134 6102133 6102134 6102133 6102134 610					_		
Clenhill Road, Dor., Public way, from 35						6	
Tiverton Road to approximately 375 feet southwest of 25 Doone Avenue. 18 Gleneliff Road, W.R., Public way, from 37 Dale Street to 496 Poplar Street. 18 22 5 8 02131							
Southwest of 25 Donne Avenue. 18 14 14 15 16 15 16 16 16 16 16							
Clenchiff Road, W.R., Public way, from 37 Dale Street to 496 Poplar Street.	02121	6					
Street to 496 Poplar Street.							
S S R O2131 Street Bri., Public way, from 182 North Beacon Street to approximately 175 feet southwest of 31 Elmira Street.					02126	7	
Brayton Road to approximately 525 feet westerly. 22 22 22 23 24 24 202135 22 24 24 202135 22 24 24 202135 22 24 24 202135 22 24 24 202135 22 24 24 202135 22 24 24 202135 22 24 24 202135 22 24 24 202135 22 24 24 202135 24 24 202135 24 24 202135 24 24 202135 24 24 202135 24 24 202135 24 24 202135 24 24 202135 24 24 202135 24 24 202135 25 25 25 25 25 25 25	Street to 450 Topiai Street.					60	
Section Sect							
Beacon Street to approximately 175 feet southwest of 31 Elmira Street. 1 - 75, 2 - 76 22 6 6 9 4 1 - 23 22 2 1 - 23 22 9 9 9 9 1 - 23 9 9 9 1 - 23 9 9 9 9 9 9 9 9 9	02131						
Southwest of 31 Elmira Street. 1 - 75, 2 - 76 2							
Clenmont Road, Bri., Public way, from 143 Foster Street to 181 Lake Street. 1 - 23 22 1 - 23 22 1 - 23 22 1 - 23 22 1 - 23 22		175 feet			02135	4	
Glendor Road, Br., Public way, from 143 Foster Street to 181 Lake Street. 1 - 23		22				1.10	
1 - 23 22					Glenmont Road, Bri., Public way, from Foster Street to 181 Lake Street	143	
79 - 91, 80 - 92 22 3 9 102135 9 102135 2 - 70, 27 - 69 22 22 3 64 62 - 70, 27 - 69 22 63 64 62 - 70, 27 - 69 62 - 70, 27 - 69 63 - 7 64 64 65 - 7 66 - 7 67 68 - 7 68 - 7 69 - 7							
Second Street to 280 East Eagle Street. 18 10 18 16 19 16 16 19 19 16 16		=					
Q2135 Q2125 Q2135 Q2125 Q2126 Q212	79 - 91, 80 - 92						
O2135 S O2135 S O2135 S O2135 S O2135 Street to 61 Hancock Street. 15 O2135 Street to 280 East Eagle Street. 18 Groveland Street to 5 Standard Street. 18 O2126 O2124 O2130 O2132 O2130 O2132 O2							
Street to 61 Hancock Street. 15 02135 02135 02135 02135 02135 02135 02135 02135 02135 02135 02135 02135 02135 02135 02135 02135 02125 02126 03130 02126 03130 0314					2 - 70, 27 - 69		
Street to 61 Hancock Street. 15 02135		02135					
*Glenmore Street, Dor., Private way, from 18 Glendon Street, E.B., Public way, from near 255 Condor Street to 280 East Eagle Street. 91 92128 Glendower Road, W.R., Public way, from 314 Kittredge Street to 485 Poplar Street. 18 10 5 02121 Glenside Avenue, W.R., Public way, from 65 02131 Glenellen Road, W.R., Public way, from 8 Glenhaven Road to 185 Stimson Street. 1 - 55, 4 - 78 20 Glenvale Terrace, W.R., Public way, from 9 16 6 02132 *Glenvale Street, Dor., Private way, from 18 Groveland Street, 18 02126 Glenrose Road, Dor., Public way, from 519 Adams Street to 55 St. Marks Road. 16 43 7 College Road, W.R., Public way, from 65 Glen Road to approximately 355 feet southwesterly. 11 76 02130 Glenvale Terrace, W.R., Public way, from opposite 9 Chestnut Square to 239 Lamartine Street. 19 46 02132							
3	Street to 61 Hancock Street.				0	2135	
Clendon Street, E.B., Public way, from near 255 Condor Street to 280 East Eagle Street.					*Glenmore Street, Dor., Private way, from	n 18	
Condor Street, E.B., Public way, from near 255 Condor Street to 280 East Eagle Street.	02125				Groveland Street to 5 Standard Street.		
October Street to 280 East Eagle Street.	Glendon Street, E.B., Public way, from	near 255					
O2128 Glenrose Road, Dor., Public way, from 519	Condor Street to 280 East Eagle Street.				02126	,	
O2128					Glenrose Road. Dor. Public way from	519	
Colorado N.R., Public way, from 314 10 10 10 10 10 10 10	02128					16	
Kittredge Street to 485 Poplar Street. 18 10 5 6 6 02131 Glenside Avenue, W.R., Public way, from 65 Glen Road to approximately 355 feet southwesterly. 11 76 Glenellen Road, W.R., Public way, from 8 Glenhaven Road to 185 Stimson Street. 1 - 55, 4 - 78 20 Glenvale Terrace, W.R., Public way, from opposite 9 Chestnut Square to 239 Lamartine Street. 19 6 9 19 6 19 6 19 6 19 6 19 6 19 6 19	Glendower Road, W.R., Public way, f	From 314					
Glenside Avenue, W.R., Public way, from 65 Glen Road to approximately 355 feet southwesterly. Glenellen Road, W.R., Public way, from 8 Glenhaven Road to 185 Stimson Street. 1 - 55, 4 - 78 20 Glenvale Terrace, W.R., Public way, from opposite 9 Chestnut Square to 239 Lamartine Street. 19 6 6 76 8 19 6 9 19 6 19		18			02124	/	
Glen Road to approximately 355 feet southwesterly. Glenellen Road, W.R., Public way, from 8 Glenhaven Road to 185 Stimson Street. 1 - 55, 4 - 78 20 Glenvale Terrace, W.R., Public way, from opposite 9 Chestnut Square to 239 Lamartine Street. 19 6 6 02132	5					n 65	
Clenellen Road, W.R., Public way, from 8 O2130		O					
Clenellen Road, W.R., Public way, from 8 O2130 O2130							
Glenellen Road, W.R., Public way, from 8 Glenhaven Road to 185 Stimson Street. 02130 1 - 55, 4 - 78 20 6 Opposite 9 Chestnut Square to 239 Lamartine Street. 19 6 Opposite 9 Chestnut Square to 239 Lamartine Street. 19 6 Opposite 9 Chestnut Square to 239 Lamartine Street. 20 10 Opposite 9 Chestnut Square to 239 Lamartine Street. 20 20 Opposite 9 Chestnut Square to 239 Lamartine Street. 20 20 Opposite 9 Chestnut Square to 239 Lamartine Street. 20							
1 - 55, 4 - 78 20 16 0 posite 9 Chestnut Square to 239 Lamartine Street. 19 6 02132 Glenvale Terrace, W.R., Public way, from opposite 9 Chestnut Square to 239 Lamartine Street. 24 46 25 26 27 28 29 20 20 20 20 20 20 20 20 20					02130	-	
16 opposite 9 Chestnut Square to 239 Lamartine 6 Street. 19 6 46 02132 2					Glenvale Terrace. W.R. Public way	from	
6 02132 46 2	•	16			opposite 9 Chestnut Square to 239 Lama	rtine	
02132					Street.		
					02130		

	Street	WdPrec	Dist PWD Zip	Street	Wd	Prec Dist PWD	Zip
Glenville Avenue, Allston Street to 17		rom 114			*Glines Avenue, W.R., Private way, from		
1 - 33, 2 - 36		21			-	11 57	
		5				2	
		9 4			02119		
37 - 137, 38 -	132	02134 21 7			Gloria Road, W.R., Public way, from 16 Centre Street to approximately 372 for	eet	
		9			,	20 76	
		4				2	
		02134			02132		
*Glenville Terrace	, Bri., Private way, f				Gloucester Street, B.P., from Back Street to 8 Boylston Street.		
northeasterly.	to approximately a	21 59			Public way, from 401 Beacon Street to 8 Boylston Street.	85	
02134		4			*Private way, from Back Street to 401 Beac Street.	on	
	D1.1: C	1 4			1 - 51	5	
Glenway Street, Do 640 and 682 Blue Harvard Street.	Hill Avenue to oppo					8 8 1	
1 - 127, 48 - 70	0	14			021	-	
		6			2 - 52	5	
		4 3				9	
		02121				8	
2 - 44		14			021	•	
		3					
		4 3			Glover Court, S.B., Public way, from Woodward Street to approximately 189 for		
		02121			southwesterly.	7	
74 - 194, 131 -	- 195	14				62	
		2 4			02127	5	
		3					
		02121			*Glover Place, Dor., Private way, from Church Street to northeasterly.	64 15	
	to 858 Truman Park	way and				43 3	
	from Glenwood ponset River Reserv				02122		
	feet northwest of				*C. H Store Dri Drivets Some	24	
Street at the M.B.T.					*Goddard Street, Bri., Private way, from Seattle Street to approximately 127 for		
1 - 115, 2 - 120	0	18				22	
		18 5				19	
		8			02134	4	
105 155 100	1.10	02136					
127 - 155, 132	148	18 17 5			Goethe Street, W.R., Public way, from Schiller Road to Boston and Dedham Bounda Line.		
		8				15	
		02136				6	
Glenwood Avenue	Footway, H.P., Pub d Avenue at the N				02132 Goff Street, H.P., from 5 Asheville Road to 1	<i>4</i> 1	
	to opposite 858				Sherrin Street. Public way, from 141 Sherrin Street to		
•		18			Lodgehill Road.		
5 02136		8			*Private way, from 50 Lodgehill Road to Asheville Road.	5 18	
Glide Street, Dor.,	Public way, from 9	9 Minot				22	
Street to 51 Oakton		16 93			5 02136	8	
02122		7			Gold Street, S.B., Public way, from 1	37	
02122					Dorchester Street to 209 D Street and after		

Street	WdPrec	Dist PWD Zip	Street	Wd	Prec Dist PWD	Zip
interval, from 50 B Street to the South	h Boston				56	
Haul Road. 1 - 53, 2 - 50	6			02130	2	
	1 2			Goodridge Alley, B.P., Private way, from		
	5			Charter Street to northeasterly.	3 21	
151 - 239, 152 - 238	02127 6				1	
,	3			02113		
	2 5			Goodridge Court, B.P., Private way, fr Goodridge Alley to northwesterly.	rom 3	
241 297 244 297	02127			Goodings They to nothing sterry.	21	
241 - 287, 244 - 286	7 4			02113	1	
	2 5			Goodway Road, W.R., Public way, from	87	
	02127			Bourne Street to 99 Florian Street.	19	
*Goldfinch Court, W.R., Private wa	av from			6	12 2	
West Main Street at Deering Road to W Street at Field Sparrow Way.				02130	2	
Street at Field Sparrow way.	84			*Goodwin Court, S.B., Private way, from		
02126	7			Ward Street at Preble Street to northeasterly.	7 62	
				02127	5	
*Goldsmith Place, W.R., Private way, 1 Centre Street to southeasterly.	from 526 19			02127	==	
Succession solutions and succession.	46			Goodwin Place, B.P., Private way, from Revere Street to northerly.	5	
02130	2			, and the second	48	
Goldsmith Street, W.R., Public way, f	rom 828			02114	1	
Centre Street to between 47 and 60 S Street.				Gordon Avenue, H.P., from near 1319 Ri Street to northwesterly.	ver	
1 - 13, 2 - 46	19 9 6			Public way, from near 1319 River Street approximately 140 feet northwest of Hor Street.		
	2 02130			*Private way, from the end of the public way	v to	
45 - 51, 48 - 50	11			northwesterly.	18 12	
	9 6			5	8	
	2 02130			02136		
Condata Bond Day Buildings from				*Gordon Place, Dor., Private way, from near		
Goodale Road, Dor., Public way, from 1215 and 1243 Blue Hill Avenue				Leonard Street to northwesterly.	15 63	
Wellington Hill Street.	14 14				3	
4	7			02122		
02126 Goodenough Street, Bri., Public way, 1	From 290			Gordon Street, Bri., Public way, from 14 Commonwealth Avenue to 58 North Bear Street.		
North Beacon Street to approximately southeast of 5 Barker Street.				1 - 47, 2 - 44	21	
1 - 43	22 11				9	
	9 4			48 - 98	134 21	
2 100 52 105	02135			10 70	7	
2 - 108, 53 - 105	22 12				9 4	
	9 4				134	
	02135			51 - 107	21	
Goodrich Road, W.R., Public way, fi					9	
Centre Street to approximately 4 northwesterly.	92 feet 19			02	4 135	

Gordon Street, W.R., Public way, from near and opposite 500 Amory Street to Elm Street at 2 Everett Street.	9 02128
02130 66 2	Governor Eustis Square, Rox., at the junction of Eustis Street and Harrison Avenue. 8 47
Gore Street, Rox., Public way, from 716 Parker	02119
Street to 30 Terrace Street. 10 58 10 02120	Governor Shirley Square, Rox., at the junction of Dudley Street, Dunmore Street and Hampden Street.
Gorham Street, Bri., Public way, from opposite 42 Brainerd Road to 1284 Commonwealth Avenue.	02119
59 4 02134	*Grace Court, S.B., Private way, from 788 East Third Street to northerly. 6 72
*Gould Street, Bri., Private way, from 99	02127
Litchfield Street to Telford Street.	Grace Street, Dor., Public way, from 18 Roslin
1 - 10 22 2 9	Street to 15 Walton Street. 17 94 7
4 02135	02124
11 - 20 22 5 9 4	Grafton Street, Dor., Public way, from 22 Buttonwood Street to 908 Dorchester Avenue. 13 73 3
02135	02125
Gould Street, W.R., from 59 Belle Avenue to 276 Spring Street. Public way, from 276 Spring Street to approximately 152 feet southeast of Laurie Avenue.	*Graham Court, Dor., Private way, from Enterprise Street at the rear of 68 Willow Court to northwesterly. 7 82
*Private way, from the end of the public way to	02125
59 Belle Avenue. 20 16 6 02132	Graham Terrace, W.R., Public way, from 20 Maple Street to approximately 198 feet southwesterly. 20
Gouldville Terrace, Dor., Public way, from opposite 92 Brook Avenue to approximately 235 feet southwesterly.	6 02132
02125	Grampian Way, Dor., Public way, from 144 Savin Hill Avenue to 184 Savin Hill Avenue. 13 10
Gove Street, E.B., Public way, from 89 Meridian	3 3
Street to Reverend Anthony Ciao Footway and from Reverend Anthony Ciao Footway to approximately 80 feet southeast of Geneva Street.	O2125 Granada Avenue, W.R., Public way, from opposite 39 Ethel Street to 181 Metropolitan Avenue. 18
1 - 47, 2 - 66 1	5 6
1 9	02131
02128 51 - 63 1 3	Granada Park, W.R., Public way, from 46 School Street to approximately 438 feet southwesterly. 11 57
9 02128	02119
67 - 199, 68 - 200 1 2 1	Granby Street, B.P., Public way, from Back Street to 675 Commonwealth Avenue.

Street Wd	Prec Dist PWD Zip	Street	Wd	Prec Dist PWD	Zip
1	5) 3		*Grant Road, Dor., Private way, from Rosseter Street to southwesterly.	14 44	
Even 0221	5		02121 Grant Street, Dor., Public way, from 31 Cresc Avenue to 20 Harbor View Street.	seent 13	
0221	1 5		00105	73 3	
Grandview Street, W.R., Public way, from 46: Beech Street to approximately 450 fee southwesterly.	t 3		*Grant's Court, Chsn., Private way, from North Mead Street to southeasterly.	2	
5 02131			02129	51 1	
Granfield Avenue, W.R., Public way, from Fawndale Road to opposite 4085 Washington Street.	1)		Grantley Street, H.P., Public way, from 14 Hyde Park Avenue to the Neponset Ri Reservation.		
5 02131			5 02136	2	
Granger Street, Dor., Public way, from 3: Clayton Street to opposite 31 Duncan Street. Odd 1.			Granville Street, Dor., Public way, from oppo 472 Gallivan Boulevard to 80 Milton Street.		
	3		02124		
	5		Grassmere Road, H.P., Public way, from Deforest Street to 60 Hallron Street.	18 22	
	3 3 2		5 02136	8	
Granite Avenue, Dor., Public way, from 49 Gallivan Boulevard to the Boston and Milton Boundary Line.			Gravel Lane, Chsn., Private way, from Harvard Square to 18 Main Street.	25 2 11 1	
Note; the portion of Granite Avenue, from a Milton Street to the Boston and Milton Boundary Line, is under the care, control and custody of the MassDOT.	1		02129 Gray Street, B.P., Public way, from 40 Berke Street to 35 Clarendon Street.	5	
1 - 165, 2 - 172	2		02116	12	
At the Neponset River. 1	7		Grayfield Avenue, W.R., Public way, from 2 Corey Street to opposite 182 Mt. Vernon Street	et. 20	
	3 7		12 02132	66	
*Grant Place, Dor., Private way, from 106 Washington Street to northwesterly.)		Grayson Street, Dor., Public way, from betw 607 and 625 Gallivan Boulevard to 176 Mil Street.		
02124			3 02124	12 7	
*Grant Place, H.P., Private way, from 123 Hyde Park Avenue to Providence Street.	3		Greaton Road, W.R., Public way, from 1' Centre Street to 528 Weld Street. 1 - 61, 2 - 60	721 20	
5 02136	5			7 6 6 132	

Street	WdPrec	Dist PWD Zip	Street	Wd	Prec Dist PWD	Zip
62 - 152, 63 - 149	20 19 6 6 02132			75 - 117, 92 - 114	3 2124 17 3 4	
Green Street, Chsn., Public way, fr Bunker Hill Street to 169 Main Street.	om 190			02	3 2124	
1 - 17	2 1 1 1 02129			Greenbrook Road, H.P., Public way, fron Austin Street to 8 Chestnut Street. 5 02136	1 22 18 12 2	
2 - 56	2 3 1 1 02129			Greendale Road, Dor., Public way, from Courtland Road to opposite 159 Wellington Street and at the rear of 663 Morton Street.		
21 - 57	2 5			4 02126	7	
61 - 91, 64 - 98	1 1 02129 2 4 1 1 02129			Greenfield Road, Dor., Public way, from Cummins Highway at Weybosset Stree Greenfield Road Footway at and under M.B.T.A. Railroad. 57 - 145	t to the 18 21 5	
Green Street, W.R., Public way, from 64 Street to 3345 Washington Street.	0 Centre			62 - 86	8 2126 18 5	
1 - 141, 2 - 140	19 6 6 2 02130			92 - 210, 149 - 207	5 8 2126 18 6	
147 - 217	11 7 6 2 02130				5 8 2126	
154 - 210	11 6 6 2 02130			Greenfield Road Footway, Dor., Public from opposite 57 Greenfield Road to Hollingsworth Street. Note; this street, runs parallel, with the proportion of Rector Road, as it exits, from uthe tracks of the M.B.T.A. Railroad	vate nder	
Greenbaum Street, S.B., Public wa Dorchester Avenue opposite 1 West B to opposite 71 Foundry Street.				Hollingsworth Street. 02126	18 44 8	
02127	5			Greenhalge Street, Dor., Public way, from Columbia Road to 47 Roseclair Street.	764 7	
Greenbrier Street, Dor., Public way, fi 23 Bowdoin Street to opposite 388 Park	Street.			02125	92 3	
1 - 29, 2 - 28	15 5 4 3			Greenheys Street, Dor., Public way, from Magnolia Street to opposite 21 Mascoma Str		
33 - 67	02124 17 1 4			1 02121	43	
34 - 90	3 02124 17 2 4			Green Hill Street, Dor., from 40 Mill Stre easterly. Public way, from 40 Mill Street to 14 Bla Street.		

*Private way, from 14 Blanche Street to easterly. 16 2 37		Greenville Park, Rox., Private way, from 7 Greenville Street to southwesterly. 12 17
		02119
02122		
Greenley Place, W.R., Public way, from 190 Green Street to approximately 346 feet northeasterly. 11 66	t L	Greenville Street, Rox., Public way, from opposite 210 Dudley Street to 40 Winthrop Street. Odd 12
02130		7 10
*Greenmount Place, Dor., Private way, from 16 Greenmount Street to southwesterly. 15 43	5	Even 8 4 7
02125		10 02119
Greenmount Street, Dor., Public way, from 1187 Dorchester Avenue to 152 Pleasant Street. 15 43 02125	5	Greenwich Court, Rox., Public way, from 21 Greenwich Street to approximately 100 feet southwesterly. 9 37
		02120
Greenock Street, Dor., Public way, from 1009 Blue Hill Avenue to 390 Harvard Street. 14		02120
11 4 02124		Greenwich Park, B.P., Public way, from Claremont Street to 511 Columbus Avenue. 4 47
Greenough Avenue, W.R., Public way, from	ı	02118
opposite 763 Centre Street to 73 Elm Street. Odd 19)	Greenwich Street, Dor., Public way, from 1396 Dorchester Avenue to 139 Freeport Street. 15 63
2		02122
Even 02130 66 67 202130) 5 5	O2122 Greenwich Street, Rox., Public way, from 32 Warwick Street to opposite 12 Westminster Street. 9 37 10
Greenough Lane, B.P., Public way, from 23	}	02120
Charter Street to 438 Commercial Street. Odd 3 1 1 1 02113	; - -	Greenwood Avenue, H.P., from opposite 630 Metropolitan Avenue at Greenwood Square to 109 Providence Street. Public way, from opposite 630 Metropolitan Avenue at Greenwood Square to 994 Hyde Park Avenue and 2 Thatcher Street.
Even 3 2 1 1	<u>.</u> !	*Private way, from 989 Hyde Park Avenue to 109 Providence Street. 18 14 5
02113	}	02136
*Greenough Park, W.R., Private way, from 18 Greenough Avenue to northeasterly. 19 66 2)	Greenwood Circle, H.P., Public way, from 34 Greenwood Avenue to approximately 270 feet southwesterly and northwesterly. 18
02130		5 8
Greenview Avenue, W.R., Public way, from 638 Centre Street to 10 Warren Square abutting 32 Greenview Avenue. 19 66 2	2	*Greenwood Park, Dor., Private way, from opposite 120 Park Street to northwesterly. 16 13 7
02130		02122

Greenwood Square, H.P., at the junction of Central Avenue, Greenwood Avenue,	02122
Metropolitan Avenue and Westminster Street. 18 14	Griggs Place, Bri., Private way, from 47 Allston Street to Higgins Street.
5 02136	Odd 21
Greenwood Street, Dor., Public way, from opposite 15 Erie Street to 139 Harvard Street.	6 9 4
1 - 23 14 6	02134 Even 21
4 3	7 9
02121 2 - 150, 25 - 149 14	4 02134
2 4	Griggs Street, Bri., Public way, from 59 Brainerd
3 02121	Road to 1302 Commonwealth Avenue. 21 59
Gretter Road, W.R., Public way, from 34 Morey Road to 237 Weld Street. 20	02134
66 6	Grimes Street, S.B., Public way, from 184 West Eighth Street to 179 West Seventh Street. 6
02131	02127
*Grew Avenue, H.P., W.R., Private way, from 1084 Canterbury Street to southwest of 51	Groom Street, Dor., Public way, from opposite
Mansur Street. 18 95 8	19 Hillsboro Street to 21 Humphreys Street. 7
02131	7 02125
Grew Hill Road, W.R., Public way, from 45 Alpheus Road to opposite 4 Jeffers Street. 18 22	Grotto Glen Road, Rox., from 49 Day Street to northwesterly. Public way, from 49 Day Street to approximately
5 02131	261 feet northwesterly. *Private way, from the end of the public way to
Greycliff Road, Bri., Public way, from 2051 Commonwealth Avenue to 289 Foster Street. 22	northwesterly. 10 88 10
02135	02130
Greylock Road, Bri., Public way, from 80 Allston Street to 43 Glenville Avenue. 21 79	*Grouse Street, W.R., Private way, from 51 Heron Street to 4895 Washington Street. 20 10
1	6 02132
02134 Greymere Road, Bri., Public way, from 506	Grove Place, B.P., Private way, from 17 Grove Street to westerly.
Washington Street to approximately 328 feet southwesterly. 22	48
9 10 1	02114
02135 Gridley Street, B.P., Public way, from 117 High	Grove Road, W.R., Private way, from 203 Grove Street to 30 Overlook Road. 20 56
Street to 169 Purchase Street. 3 61	02132
02110	Grove Square, B.P., Public way, from 108 Myrtle
Grieco Terrace, E.B. Note; see Anthony J. Grieco Terrace.	Street to approximately 58 feet southerly. 5 48
*Griffin Court, Dor., Private way, from 38	02114
Clayton Street to approximately 80 feet southeasterly. 15 63	Grove Street, B.P., Public way, from 310 Cambridge Street to 109 Myrtle Street. 5 48

Street	wurter DistrwD Zip	Street	wu	riec Distriv
02114	1		7	66
02114			02131	
Grove Street, W.R., Public way, fr and opposite 2383 and 2403 Centre Boston and Dedham Boundary Line. 1 - 381	Street to the		Guest Street, Bri., Public way, from Street to opposite 135 Market Street.	Everett 22 59
	15 6 6		02135	4
2 - 56	02132 20 5 6		Guild Row, Rox., Public way, from 6 Mal Boulevard to opposite 2430 Washington S	
	6 02132		10 02119	
62 - 382	20 3 6 6 02132		Guild Street, Rox., Public way, from 46 I Avenue to opposite 2574 Washington Street 02119	
*Grove Terrace, W.R., Private was Grove Street to southwesterly.	20 15 6		Guilford Street, Bri., Public way, 1 Pomeroy Street to 21 Saunders Street.	from 4 21 69 4
O2132 Groveland Street, Dor., Public opposite 233 Manchester Street to Street.	139 River		O2134 Gurney Street, Rox., Public way, fro Parker Street to Station Street oppositions. Halleck Street and also to near 1427 T Street.	ite 133
Odd Even	17 14 3 7 02126 18		Note; this street, goes in two d directions, one to Station Street and Tremont Street.	
	1 4 7 02126		O2120 Gustin Street, S.B., Public way, from 2 Colony Avenue to approximately 17 northeasterly.	
Grovenor Road, W.R., Public way Centre Street to 14 Pond Street.	y, from 615 19 56 2		Note; there is a branch to Gustin Street point approximately 32 feet southeast Colony Avenue to approximately 4 southeasterly.	of Old 5 feet 7 52
Grover Avenue, W.R., Private wa Wyvern Street to southwesterly.	y, from 71 19		02127	5
6 02131	12 2		Gwinnett Street, H.P., Public way, from Marston Street to near 193 West Street.	18 22
Guernsey Street, W.R., Public opposite 1569 Centre Street to 24 Co	37		5 02136	8

 $\mathbf{W}\mathbf{d}$

Prec Dist PWD Zip

H Street, S.B., Public way, from 1482 Columbin Road to approximately 350 feet southeasterly. *H Street Place, S.B., Private way, from 47 H Street to westerly. *H Street Place, S.B., Private way, from opposite 69 Hackensack Circle, W.R., Public way, from opposite 69 Hackensack Road to approximately 350 feet southeasterly. *H Carbon Street, Dor., Public way, from 70 Hackensack Road to approximately 350 feet southeasterly. *Backensack Road to approximately 316 feet southerly. *H Hadassh Way, B.P., Public way, from 20 Hadassh Way, B.P., Public way, from 20 Public way, from 50 Public way, from 645 I Hadassh Way, B.P., Public way, from 20 Public way, from 50 Public way, from 645 I Hadassh Way, B.P., Public way, from 30 Public way, from 645 I Frankins Street to 900 Public way, from 645 I Frankins Street to 900 Public way, from 645 I Frankins Street to 900 Public way, from 66 Public way, from 70	Prec Dist PW
Road to opposite 462 East First Street. 1 - 29, 2 - 56 5 1 - 29, 2 - 56 5 1 - 29, 2 - 56 5 1 - 20, 2 - 56 6 - 5 1 - 20, 2 - 56 1 - 20, 2 - 56 1 - 20, 2 - 56 1 - 20, 2 - 56 1 - 20, 2 - 57 41 - 71, 60 - 84 6 - 20 1 - 20, 2 - 57 94 - 138 6 - 6 1 - 20, 2 - 5 95 - 209 1 - 20 2 - 20 2	2
5 2 2 3 4 3 5 5 4 3 4 4 4 - 71, 60 - 84 6 6 4 2 5 5 5 5 5 5 5 5 5 5 5 5 5 5 5 5 5 5	71
## Hadwin Way, W.R., Public way, from 11 E Street 10 for Dealth Street to 16 Hardshack Court, W.R., Public way, from 70 Hardshack Road to approximately 295 feet southeasterly. ## Hakensack Court, W.R., Public way, from 70 Hackensack Road to approximately 350 feet southeasterly. ## Hakensack Road, W.R., Public way, from 90 Hakensack Road to approximately 350 feet southeasterly. ## Hakensack Road, W.R., Public way, from 8 Crebor Road to the Boston and Brookline Boundary Line. ## Hakensack Road to approximately 36 feet southers Road. ## Hakensack Road to approximately 36 feet southers Road. ## Hakensack Road to approximately 36 feet southers Road and proximately 36 feet southers Road to approximately 36 feet southeasterly. ### Hakensack Road to approximately 36 feet southeasterly. #### Hakensack Road to approximately 36 feet southeasterly. ##### Hakensack Road to approximately 36 feet southeasterly. ###################################	1
41 - 71, 60 - 84 41 - 71, 60 - 84 41 - 71, 60 - 84 42 - 5 64 - 138 65 - 62 95 - 209 75 - 209 76 - 20127 146 - 210 77 - 20127 146 - 210 78 - 2127 **H Street Place, S.B., Private way, from 47 H Street to westerly. 65 - 20127 Hackensack Circle, W.R., Public way, from opposite 69 Hackensack Road to approximately 350 feet southeasterly. 66 - 602167 Hackensack Road, W.R., Public way, from 8 Crebore Road to the Boston and Brookline Boundary Line. 66 - 602167 Hackensack Road to approximately 316 feet southeaster Kerrace, W.R., Public way, from 90 dackensack Road to approximately 316 feet southeaster Kerrace, W.R., Public way, from 90 dackensack Road to approximately 316 feet southeaster Kerrace, W.R., Public way, from 90 dackensack Road to approximately 316 feet southeaster Kerrace, W.R., Public way, from 90 dackensack Road to approximately 316 feet southeaster Kerrace, W.R., Public way, from 90 dackensack Road to approximately 316 feet southeaster Kerrace, W.R., Public way, from 90 dackensack Road to approximately 316 feet southers. 66 do 20167 Hackensack Road to approximately 316 feet southers. 67 do 20167 Hackensack Road to approximately 316 feet southers. 68 do 20167 Hackensack Terrace, W.R., Public way, from 90 dackensack Road to approximately 316 feet southers. 69 do 20167 Hackensack Road to approximately 316 feet southers. 60 do 20167 Hackensack Road to approximately 316 feet southers. 60 do 20167 Hackensack Road to approximately 316 feet southers. 60 do 20167 Hackensack Road to approximately 316 feet southers. 61 do 20167 Hackensack Road to approximately 316 feet southers. 62 do 2017 Hackensack Road to approximately 316 feet southers. 63 do 2018 Half Place, S.B., Private way, from 645 label	
41 - 71, 60 - 84 41 - 71, 60 - 84 6	10
41-71, 60-84 4 2 5 02127 94-138 6 6 2 02127 95-209 02127 146-210 7 7 146-210 7 8 1 2 2 15	
4 2 5 9 12127 94 - 138 6 6 6 6 6 7 9 12127 95 - 209 7 7 95 - 209 7 7 9 12126 146 - 210 7 7 92 1227 146 - 210 7 7 92 1227 146 - 210 7 7 92 1227 146 - 210 8 7 8 12 8 12 8 12 8 12 8 12 8 12 8 12	18
94 - 138 02127 94 - 138 06 6 02127 95 - 209 02127 146 - 210 7 146 - 210 7 146 - 210 7 146 - 210 7 146 - 210 7 147 148 Street, B.B., Private way, from 47 H Street to westerly. 15 16 17 18 18 18 18 18 18 18 18 18	75
94-138 02127 94-138 6 02127 95-209 77 95-209 77 95-209 77 95-209 77 96-20127 146-210 78 12 146-210 79 14ale Street, H.P., from 103 Gordon Avenue to Emstreet. Public way, from 103 Gordon Avenue to Emstreet. Private way, from 103 Gordon Avenue to Emstreet. Private way, from Emmet Street to the St Brook Reservation. Public way, from Emmet Street to the St Brook Reservation. 15 16 17 18 18 18 18 18 18 18 18 18 18 18 18 18	6
94 - 138 6 6 2 5 102127 95 - 209 02127 95 - 209 7 7 144born Street. Dor., Public way, from Delhi Street to 181 West Selden Street. 95 - 209 7 7 144born Street. Dor., Public way, from Delhi Street to 181 West Selden Street. 95 - 20127 146 - 210 7 7 14born Street. Dor., Public way, from Delhi Street to 181 West Selden Street. 96 - 2 2 14born Street. Dor., Public way, from 103 Gordon Avenue the Stony Brook Reservation. 97 - 2 2 14born Street. Dor., Public way, from 103 Gordon Avenue the Stony Brook Reservation. 98 - 20127 14born Street Delay, From 103 Gordon Avenue to Em Street. 99 - 20127 14born Street Delay, From 103 Gordon Avenue to Em Street. 90 - 20127 15born Street to 181 West Selden Street. 90 - 20127 15born Street to 181 West Selden Street. 90 - 20127 15born Street to 181 West Selden Street. 90 - 20126 15born Street to 181 West Selden Street. 90 - 20126 15born Street to 181 West Selden Street. 90 - 20126 15born Street to 181 West Selden Street. 90 - 20126 15born Street to 181 West Selden Street. 90 - 20126 15born Street to 181 West Selden Street. 90 - 20126 15born Street to 181 West Selden Street. 90 - 20126 15born Street to 181 West Selden Street. 90 - 20126 15born Street to 181 West Selden Street. 90 - 20126 15born Street to 181 West Selden Street. 90 - 20126 15born Street to 181 West Selden Street. 90 - 20126 15born Street to 181 West Selden Street. 90 - 20126 15born Street to 181 West Selden Street. 90 - 20126 15born Street to 181 West Selden Street. 90 - 20126 15born Street to 181 West Selden Street. 90 - 20126 15born Street to 103 Gordon Avenue to 181 West Selden Street. 90 - 20126 15born Street to 181 West Selden Street. 90 - 20126 15born Street to 181 West Selden Street. 90 - 20126 15born Street to 181 West Selden Street. 90 - 20126 15born Street to 191 West Selden Street. 90 - 20126 15born Street to 191 West Selden Street. 90 - 20126 15born Street to 191 West Selden Street. 90 - 20126 15born Street to 191 Street. 90 - 20126 15born Street to 191 Street. 90 - 20126 1	
95 - 209 95 - 209 95 - 209 96 - 209 97 98 - 209 97 98 - 209 98 - 209 98 - 209 99 - 209 99 - 209 99 - 209 99 - 209 99 - 209 90 - 2	
2 5 02130 95 - 209 7 7 Halborn Street, Dor., Public way, from Delhi Street to 181 West Selden Street. 146 - 210 7 7 Hale Street, H.P., from 103 Gordon Avenue the Stony Brook Reservation. 2 1	19
95 - 209 7 7 Halborn Street, Dor., Public way, from Delhis Street, Brown, From Delhis Street to 181 West Selden Street. 146 - 210 7 2 Hale Street, H.P., from 103 Gordon Avenue the Stony Brook Reservation. 2 2 2 4 2 5 5 8 1 1 1 1 1 1 1 1 1 1 1 1 1 1 1 1 1	86
95 - 209 95 - 209 95 - 209 95 - 209 95 - 209 95 - 209 96 - 209 97 - 3 3 - 20127 146 - 210 97 - 20127 146 - 210 98 - 20127 146 - 210 99 - 20127 146 - 210 90 - 20127 146 - 210 90 - 20127 146 - 210 90 - 20127 146 - 210 90 - 20127 146 - 210 90 - 20127 146 - 210 90 - 20127 148 - 210 90 - 20127 148 - 210 90 - 2127 148 - 210 90 - 2127 149 - 2126 140 - 210 90 - 2127 140 - 210 90 - 2127 140 - 210 90 - 2127 141 - 210 90 - 2127 142 - 210 90 - 2127 143 - 210 90 - 2127 144 - 210 90 - 2127 145 - 210 90 - 2127 146 - 210 90 - 2126 90 - 2126 90 - 2136 90 - 2136 90 - 2136 90 - 2136 90 - 2136 90 - 2136 90 - 2136 90 - 2136 90 - 2136 90 - 2136 90 - 2136 90 - 2136 90 - 2136 90 - 2136 90 - 2136 90 - 2130	2
Delhi Street to 181 West Selden Street. 2	
2 5 5 6 146 - 210 7 7	
146 - 210 146 - 210 146 - 210 146 - 210 146 - 210 146 - 210 146 - 210 146 - 210 146 - 210 147 146 - 210 147 148 - 210 148 - 210 149 - 215 148 - 210 148 - 210 148 - 210 148 - 210 149 - 215 149 - 215 140 - 210 141 - 210 141 - 210 142 - 210 142 - 210 143 - 210 144 - 210 144 - 210 145 - 210 146 - 210 147 148 - 210 148 - 210 149 - 210 140 - 2	19
146-210 7 146-210 7 146-210 7 146-210 7 146-210 7 146-210 7 146-210 7 146-210 7 146-210 7 146-210 7 146-210 7 146-210 7 146-210 7 146-210 7 146-210 8 147-25 8 148-148-148-148-148-148-148-148-148-148-	24 7
Hale Street, H.P., from 103 Gordon Avenue the Stony Brook Reservation. Public way, from 103 Gordon Avenue the Stony Brook Reservation. Public way, from 103 Gordon Avenue to Em Street. *H Street Place, S.B., Private way, from 47 H Street to westerly. 42 52 02127 Hackensack Circle, W.R., Public way, from opposite 69 Hackensack Road to approximately 295 feet southeasterly. 66 02167 Hackensack Court, W.R., Public way, from 70 Hackensack Road to approximately 350 feet southeasterly. 66 02167 Hackensack Road, w.R., Public way, from 8 Crebore Road to the Boston and Brookline Boundary Line. 66 60 02167 Hackensack Road, W.R., Public way, from 8 Crebore Road to the Boston and Brookline Boundary Line. 66 60 02167 Hackensack Terrace, W.R., Public way, from 90 Hackensack Road to approximately 316 feet southerly. 66 60 02167 Hackensack Road to approximately 316 feet southerly. 66 60 02167 Hackensack Road to approximately 316 feet southerly. 66 60 02167 Hackensack Road to approximately 316 feet southerly. 66 60 02167 Hackensack Road to approximately 316 feet southerly. 60 60 02167 Hackensack Road to approximately 316 feet southerly. 60 60 02167 Hackensack Road to approximately 316 feet southerly. 60 60 02167 Hackensack Road to approximately 316 feet southerly. 60 60 02167 Hadassah Way, B.P., Public way, from 20 15 Pond View Avenue to 409 South Hunting Avenue. 02130 80 81 81 81 81 81 81 81 81 8	,
2 2 2 2 2 2 2 2 2 2 2 2 2 2 2 2 2 2 2	
*H Street Place, S.B., Private way, from 47 H Street to westerly. *B Street to W.R., Public way, from 47 H Street to westerly. *B Street to W.R., Public way, from 47 H Street southeasterly. *B Street Rox., Public way, from 47 m Street to 160 Harrishof Street. *B Street Rox., Public way, from 48 Male Moon Place, B.P., Private way, from 57 m Franklin Street to 160 Harrishof Street. *B Street Rox., Public way, from 48 Male Moon Place, B.P., Private way, from 58 Wendell Street to 66 Magnolia Street. *B Street Road to approximately 350 feet southeasterly. *B Street Road to 48 Male Moon Street, Dor., Public way, from 48 Crehore Road to the Boston and Brookline Boundary Line. *B Street Road to 48 Male Male Road, W.R., Public way, from 90 Mackensack Road to approximately 316 feet southerly. *B Street Road Road to 316 feet Southerly. *B Street Road Road to 32132 *B Halffax Street, W.R., Public way, from 90 D Street Road Road to 32132 *B Halffax Street, W.R., Public way, from 90 D Street Road Road to 32132 *B Halffax Street, W.R., Public way, from 90 D Street Road Road to 32132 *B Street Road Road Road Road to 32132 *B Halffax Street, W.R., Public way, from 90 D Street Road Road Road Road Road Road Road Road	e to
Street. **H Street Place, S.B., Private way, from 47 H Street to westerly. 42 02127 **Hakensack Size Private way, from 47 H Street to westerly. 42 02127 **Hakensack Circle, W.R., Public way, from opposite 69 Hackensack Road to approximately 295 feet southeasterly. 66 02167 **Hakensack Court, W.R., Public way, from 70 Hackensack Road to approximately 350 feet southeasterly. 66 02167 **Hakensack Road, W.R., Public way, from 8 Crehore Road to the Boston and Brookline Boundary Line. 66 02167 **Hakensack Road to approximately 316 feet southerly. 66 02167 **Hakensack Terrace, W.R., Public way, from 90 Hackensack Road to approximately 316 feet southerly. 66 02167 **Hakensack Terrace, W.R., Public way, from 90 Hackensack Road to approximately 316 feet southerly. 66 02167 **Hakensack Terrace, W.R., Public way, from 90 Hackensack Road to approximately 316 feet southerly. 66 02167 **Hakensack Terrace, W.R., Public way, from 90 Hackensack Road to approximately 316 feet southerly. 66 02167 **Hakensack Terrace, W.R., Public way, from 90 Hackensack Road to approximately 316 feet southerly. 66 02167 **Hakensack Terrace, W.R., Public way, from 220 Boylston Street to opposite 10 Park Plaza. 5 **Hall Place, S.B., Private way, from 645 In 12 **Hall Place, S.B., Private way, from 645 In 12 **Hall Place, S.B., Private way, from 645 In 12 **Hall Place, S.B., Private way, from 645 In 12 **Hall Place, S.B., Private way, from 645 In 12 **Hall Place, S.B., Private way, from 645 In 12 **Hall Place, S.B., Private way, from 645 In 12 **Hall Place, S.B., Private way, from 645 In 12 **Hall Place, S.B., Private way, from 645 In 12 **Hall Place, S.B., Private way, from 645 In 12 **Hall Place, S.B., Private way, from 645 In 12 **Hall Place, S.B., Private way, from 645 In 12 **Hall Place, S.B., Private way, from 645 In 12 **Hall Place, S.B., Private way, from 645 In 12 **Hall Place, S.B., Private way, from 645 In 12 **Hall Place, S.B., Private way, from 645 In 12 **Hall Place, S.B., Private way,	
**H Street Place, S.B., Private way, from 47 H Street to westerly. 42 5 02127 **Hackensack Circle, W.R., Public way, from opposite 69 Hackensack Road to approximately 295 feet southeasterly. 66 02167 **Hackensack Court, W.R., Public way, from 70 Hackensack Road to approximately 350 feet southeasterly. 66 02167 **Hackensack Road, W.R., Public way, from 8 Crebore Road to the Boston and Brookline Boundary Line. 66 02167 **Hatkensack Terrace, W.R., Public way, from 90 Hackensack Road to approximately 316 feet southerly. 66 02167 **Hadassah Way, B.P., Public way, from 20 Boylston Street to opposite 10 Park Plaza. 5 **Hall Place, S.B., Private way, from 645 In Place, S.B., Private way, from 645	imet
*H Street Place, S.B., Private way, from 47 H Street to westerly. 6 6 7 6 7 6 7 6 7 6 7 6 7 6 7 6 7 6 7 7	
Street to westerly. 42 5 02127 Hakensack Circle, W.R., Public way, from opposite 69 Hackensack Road to approximately 295 feet southeasterly. 66 02167 Hackensack Court, W.R., Public way, from 70 Hackensack Road to approximately 350 feet southeasterly. 66 6 02167 Hackensack Road to approximately 350 feet southeasterly. 66 6 6 02167 Hackensack Road, W.R., Public way, from 8 Crehore Road to the Boston and Brookline Boundary Line. 66 6 02167 Hackensack Terrace, W.R., Public way, from 90 Hackensack Road to approximately 316 feet southerly. 66 02167 Hackensack Terrace, W.R., Public way, from 90 Hackensack Road to approximately 316 feet southerly. 66 02167 Hackensack Road to approximately 316 feet southerly. 67 02167 Hackensack Road to approximately 316 feet southerly. 68 02132 Halifax Street, W.R., Public way, from opposite 90 15 Pond View Avenue to 409 South Hunting Avenue. 75 76 76 77 78 78 78 78 78 78 78 78 78 78 78 78	•
102127 Hackensack Circle, W.R., Public way, from opposite 69 Hackensack Road to approximately 295 feet southeasterly. 102167 Hackensack Court, W.R., Public way, from 70 Hackensack Road to approximately 350 feet southeasterly. 102167 Hackensack Court, W.R., Public way, from 70 Hackensack Road to approximately 350 feet southeasterly. 102167 Hackensack Road to approximately 350 feet southeasterly. 102167 Hackensack Road, W.R., Public way, from 8 Crehore Road to the Boston and Brookline Boundary Line. 102167 Hackensack Road, W.R., Public way, from 8 Crehore Road to the Boston and Brookline Boundary Line. 102167 Hackensack Road to approximately 316 feet southerly. 102167 Hackensack Road to approximately 316 feet southerly. 102132 Halford Road, W.R., Public way, from 90 Hackensack Road to approximately 316 feet southerly. 102132 Halfax Street, W.R., Public way, from opposite 90 Normal Pool of 15 Pond View Avenue to 409 South Hunting Avenue. 102130 *Hall Place, S.B., Private way, from 645 In 12	18 12
Description of the composite of the comp	8
Hakensack Circle, W.R., Public way, from opposite 69 Hackensack Road to approximately 295 feet southeasterly. 20 66 02167 Hackensack Court, W.R., Public way, from 70 Hackensack Road to approximately 350 feet southeasterly. 20 66 02167 Half Moon Place, B.P., Private way, from Franklin Street to opposite 85 Wendell Street opposite 85 We	-
Hackensack Circle, W.R., Public way, from opposite 69 Hackensack Road to approximately 295 feet southeasterly. 20 66 02167 Hackensack Court, W.R., Public way, from 70 Hackensack Road to approximately 350 feet southeasterly. 20 66 02167 Hackensack Road, w.R., Public way, from 8 Crehore Road to the Boston and Brookline Boundary Line. 20 66 02167 Hackensack Terrace, W.R., Public way, from 90 Hackensack Terrace, W.R., Public way, from 90 Hackensack Road to approximately 316 feet southerly. 20 66 02167 Hackensack Terrace, W.R., Public way, from 90 Hackensack Road to approximately 316 feet southerly. 20 66 02167 Hadassak Way, B.P., Public way, from 220 Boylston Street to opposite 10 Park Plaza. 5 12 Dennison Street to 160 Harrishof Street. 02119 Half Moon Place, B.P., Private way, from Franklin Street to opposite 85 Wendell Street 02110 Half Moon Street, Dor., Public way, from Elingard Street to 65 Magnolia Street. 02125 Halford Road, W.R., Public way, from Church Street to 87 Theodore Parker Road. 6 02132 Halfax Street, W.R., Public way, from opposite 19 Park Plaza. 5 12 *Hall Place, S.B., Private way, from 645 In the private way from 645 In the p	ita 1
opposite 69 Hackensack Road to approximately 295 feet southeasterly. 20 66 02167 Half Moon Place, B.P., Private way, from Franklin Street to opposite 85 Wendell Street Hackensack Court, W.R., Public way, from 70 Hackensack Road to approximately 350 feet southeasterly. 20 66 02167 Hackensack Road, W.R., Public way, from 8 Crehore Road to the Boston and Brookline Boundary Line. 20 66 6 02167 Hackensack Terrace, W.R., Public way, from 90 Hackensack Terrace, W.R., Public way, from 90 Hackensack Road to approximately 316 feet southerly. 20 66 60 02167 Hadassah Way, B.P., Public way, from 220 Boylston Street to opposite 10 Park Plaza. 5 12 *Hall Place, S.B., Private way, from 645 In *Hall Place, S.B., Private way, from 645 In	11
295 feet southeasterly. 20 66 02167 Half Moon Place, B.P., Private way, from Franklin Street to opposite 85 Wendell Street Hackensack Court, W.R., Public way, from 70 Hackensack Road to approximately 350 feet southeasterly. 20 66 02167 Hackensack Road, W.R., Public way, from 8 Crehore Road to the Boston and Brookline Boundary Line. 20 66 6 02167 Hackensack Terrace, W.R., Public way, from 90 Hackensack Terrace, W.R., Public way, from 90 Hackensack Road to approximately 316 feet southerly. 20 66 60 02167 Hadsensack Road to approximately 316 feet southerly. 20 66 60 02167 Hadsensack Road to approximately 316 feet southerly. 20 66 60 02167 Halifax Street, W.R., Public way, from opposite 90 feet southerly. 20 61 02167 Hadssah Way, B.P., Public way, from 220 Boylston Street to opposite 10 Park Plaza. 5 12 *Hall Place, S.B., Private way, from 645 In the private wa	37
02167 Hackensack Court, W.R., Public way, from 70 Hackensack Road to approximately 350 feet southeasterly. 02167 Hackensack Road, W.R., Public way, from 8 Crehore Road to the Boston and Brookline Boundary Line. 02167 Hackensack Terrace, W.R., Public way, from 90 Hackensack Road to approximately 316 feet southerly. 02167 Hackensack Terrace, W.R., Public way, from 90 Hackensack Road to approximately 316 feet southerly. 02167 Hackensack Road to approximately 316 feet southerly. 02167 Hadassah Way, B.P., Public way, from 220 Boylston Street to opposite 10 Park Plaza. 5 12 Half Moon Street, Dor., Public way, from 2110 Bull Moon Street, Dor., Public way, from 2110 Coll Half Moon Street, Dor., Public way, from 2110 Bull Moon Street, Dor., Public way, from 8 02125 Halford Road, W.R., Public way, from 90 Church Street to 87 Theodore Parker Road. 6 02132 Halfax Street, W.R., Public way, from opposite 15 Pond View Avenue to 409 South Hunting Avenue. 02167 Hadassah Way, B.P., Public way, from 220 Boylston Street to opposite 10 Park Plaza. 5 12	10
Half Moon Place, B.P., Private way, from Franklin Street to opposite 85 Wendell Street southeasterly. Hackensack Road to approximately 350 feet southeasterly. 20 66 6 02167 Hackensack Road, W.R., Public way, from 8 Crehore Road to the Boston and Brookline Boundary Line. 20 66 6 02167 Halford Road, W.R., Public way, from 8 Crehore Road to the Boston and Brookline Boundary Line. 66 6 02167 Hackensack Terrace, W.R., Public way, from 90 Hackensack Road to approximately 316 feet southerly. 20 66 6 02132 Halfax Street, W.R., Public way, from opposite 10 Park Plaza. 5 12 Hall Place, S.B., Private way, from 645 In the souther southers and the souther southers and the souther southers and the souther southers are southers. 4 Private way, from Franklin Street to opposite 85 Wendell Street opposite 85 Wendell Street southers, which is southered to approximately 310 feet southers. 6 O2110 Half Moon Street, Dor., Public way, from 8 02125 Halford Road, W.R., Public way, from Church Street to 87 Theodore Parker Road. 6 O2132 Halfax Street, W.R., Public way, from opposite 15 Pond View Avenue to 409 South Hunting Avenue. 9 O2130 Boylston Street to opposite 10 Park Plaza. 5 12	
Hackensack Court, W.R., Public way, from 70 Hackensack Road to approximately 350 feet southeasterly. 20 2110 Half Moon Street, Dor., Public way, from 8 Crehore Road to the Boston and Brookline Boundary Line. 20 66 6 02167 Hackensack Road, W.R., Public way, from 8 Crehore Road to the Boston and Brookline Boundary Line. 20 66 6 02167 Hackensack Terrace, W.R., Public way, from 90 Hackensack Road to approximately 316 feet southerly. 20 66 6 02167 Halfax Street, W.R., Public way, from 90 Hackensack Road to approximately 316 feet southerly. 20 15 Pond View Avenue to 409 South Hunting Avenue. 02167 Hadassah Way, B.P., Public way, from 220 Boylston Street to opposite 10 Park Plaza. 5 12 *Hall Place, S.B., Private way, from 645 In the Court of t	297
Hackensack Court, W.R., Public way, from 70 Hackensack Road to approximately 350 feet southeasterly. 20 66 02167 Half Moon Street, Dor., Public way, from 8 Crehore Road to the Boston and Brookline Boundary Line. 20 66 6 02167 Halford Road, W.R., Public way, from 8 Crehore Road to the Boston and Brookline Boundary Line. 66 6 02167 Hackensack Terrace, W.R., Public way, from 90 Hackensack Road to approximately 316 feet southerly. 20 Halfax Street, W.R., Public way, from 90 Hackensack Road to approximately 316 feet southerly. 20 15 Pond View Avenue to 409 South Hunting Avenue. 02167 Hadassah Way, B.P., Public way, from 220 Boylston Street to opposite 10 Park Plaza. 5 12 *Hall Place, S.B., Private way, from 645 In the Court of the Street way, from 645 In the Court of the Street way, from 645 In the Court of the Street way, from 645 In the Court of the Street way, from 645 In the Court of the Street way, from 645 In the Court of the Court of the Street way, from 645 In the Court of the Court of the Street way, from 645 In the Court of t	
Hackensack Road to approximately 350 feet southeasterly. 20 66 02167 Hackensack Road, W.R., Public way, from 8 Crehore Road to the Boston and Brookline Boundary Line. 20 66 6 02167 Halford Road, W.R., Public way, from 8 Crehore Road to the Boston and Brookline Boundary Line. 66 6 02167 Hackensack Terrace, W.R., Public way, from 90 Hackensack Road to approximately 316 feet southerly. 20 Halfax Street, W.R., Public way, from 90 Hackensack Road to approximately 316 feet southerly. 20 15 Pond View Avenue to 409 South Hunting Avenue. 02167 Hadassah Way, B.P., Public way, from 220 Boylston Street to opposite 10 Park Plaza. 5 12 *Hall Place, S.B., Private way, from 645 In the southeastern of	61
Half Moon Street, Dor., Public way, from Lingard Street to 65 Magnolia Street. Hackensack Road, W.R., Public way, from 8 Crehore Road to the Boston and Brookline Boundary Line. 20 66 6 02167 Hackensack Terrace, W.R., Public way, from 90 Hackensack Road to approximately 316 feet southerly. 20 Halford Road, W.R., Public way, from 90 Hackensack Road to approximately 316 feet southerly. 20 Halifax Street, W.R., Public way, from opposite 10 Park Plaza. 5 Hallassah Way, B.P., Public way, from 220 Boylston Street to opposite 10 Park Plaza. 5 Hall Place, S.B., Private way, from 645 Hallassah Way, S.B., Private way, from 645 Hallassah Place, S.B	1
102167 Half Moon Street, Dor., Public Way, from Lingard Street to 65 Magnolia Street. Hackensack Road, W.R., Public way, from 8 Crehore Road to the Boston and Brookline Boundary Line. 20 Halford Road, W.R., Public way, from Church Street to 87 Theodore Parker Road. 6 Hackensack Terrace, W.R., Public way, from 90 Hackensack Road to approximately 316 feet southerly. 20 Halifax Street, W.R., Public way, from opposite 10 Park Plaza. 5 Hall Place, S.B., Private way, from 645 Halifax Street, S.B., Private way, from 645 Halifax Street to 65 Magnolia Street. 02125 Halford Road, W.R., Public way, from 2132 Halifax Street to 87 Theodore Parker Road. 6 02132 Halifax Street, W.R., Public way, from opposite 15 Pond View Avenue to 409 South Hunting Avenue. 02167 Hadassah Way, B.P., Public way, from 220 Boylston Street to opposite 10 Park Plaza. 5 Hall Place, S.B., Private way, from 645 Halifax Street to 65 Magnolia Street.	
Hackensack Road, W.R., Public way, from 8 Crehore Road to the Boston and Brookline Boundary Line. 20 Halford Road, W.R., Public way, from 66 Church Street to 87 Theodore Parker Road. 6 Hackensack Terrace, W.R., Public way, from 90 Hackensack Road to approximately 316 feet southerly. 20 Halfax Street, W.R., Public way, from opposite 10 Park Plaza. 5 Hallassah Way, B.P., Public way, from 220 Boylston Street to opposite 10 Park Plaza. 5 Hall Place, S.B., Private way, from 645 Hallassah Place, S.B., Place,	ı 16
Hackensack Road, W.R., Public way, from 8 Crehore Road to the Boston and Brookline Boundary Line. 20 Halford Road, W.R., Public way, from Church Street to 87 Theodore Parker Road. 6 Hackensack Terrace, W.R., Public way, from 90 Hackensack Road to approximately 316 feet southerly. 20 Halifax Street, W.R., Public way, from opposite 10 Park Plaza. 5 Hall Place, S.B., Private way, from 645 Halifax Street way, from 645 Halifax Street to opposite 10 Park Plaza.	13
Crehore Road to the Boston and Brookline Boundary Line. 20 66 02167 Hackensack Terrace, W.R., Public way, from 90 Hackensack Road to approximately 316 feet southerly. 20 66 02167 Halford Road, W.R., Public way, from Church Street to 87 Theodore Parker Road. 6 02132 Halifax Street, W.R., Public way, from opposite 10 Park Plaza. 6 02167 Hadassah Way, B.P., Public way, from 220 Boylston Street to opposite 10 Park Plaza. 5 12 Hall Place, S.B., Private way, from 645 Hall Place	47
Boundary Line. 20 66 6 02167 Hackensack Terrace, W.R., Public way, from 90 Hackensack Road to approximately 316 feet southerly. 20 66 6 02132 Halifax Street, W.R., Public way, from opportant of the property of the prop	3
66 6 02167 Hackensack Terrace, W.R., Public way, from 90 Hackensack Road to approximately 316 feet southerly. 20 66 6 02167 Hadassah Way, B.P., Public way, from 220 Boylston Street to opposite 10 Park Plaza. 5 12 Hall Place, S.B., Private way, from 645 In the control of	
6 02167 Hackensack Terrace, W.R., Public way, from 90 Hackensack Road to approximately 316 feet southerly. 20 66 02167 Hadassah Way, B.P., Public way, from 220 Boylston Street to opposite 10 Park Plaza. 5 12 Church Street to 87 Ineodore Parker Road. 6 02132 Halifax Street, W.R., Public way, from opposite 10 80 North Hunting Avenue. 02130 *Hall Place, S.B., Private way, from 645 Ineodore Parker Road. 6 02132 Halifax Street, W.R., Public way, from opposite 10 Park Plaza. 5 12	88
02167 Hackensack Terrace, W.R., Public way, from 90 Hackensack Road to approximately 316 feet southerly. 20 66 6 02132 Halifax Street, W.R., Public way, from opposite 10 Park Plaza. 5 12 Hall Place, S.B., Private way, from 645 In the street of the street way.	20
Hackensack Terrace, W.R., Public way, from 90 Hackensack Road to approximately 316 feet southerly. 20 Halifax Street, W.R., Public way, from opposite 10 Park Plaza. 5 Hall Place, S.B., Private way, from 645 Hall Place, S.B., Private way, from 6	19
Hackensack Road to approximately 316 feet southerly. 20 66 02167 Hadassah Way, B.P., Public way, from 220 Boylston Street to opposite 10 Park Plaza. 5 12 Halifax Street, W.R., Public way, from opposite 10 Park Plaza. 5 12 Halifax Street, W.R., Public way, from opposite 15 Pond View Avenue to 409 South Hunting Avenue. 02130 *Hall Place, S.B., Private way, from 645 In the Place of the P	6
southerly. 20 66 02167 Hadassah Way, B.P., Public way, from 220 Boylston Street to opposite 10 Park Plaza. 5 12 Hadassah Way, B.P., Private way, from 645 In the south of t	
66 6 02167 Hadassah Way, B.P., Public way, from 220 Boylston Street to opposite 10 Park Plaza. 5 12 Avenue. 02130 *Hall Place, S.B., Private way, from 645 II	osite
Avenue. O2167 Hadassah Way, B.P., Public way, from 220 Boylston Street to opposite 10 Park Plaza. 5 12 Avenue. O2130 *Hall Place, S.B., Private way, from 645 I	C
Hadassah Way, B.P., Public way, from 220 Boylston Street to opposite 10 Park Plaza. 5 12 02130 *Hall Place, S.B., Private way, from 645 I	19
Boylston Street to opposite 10 Park Plaza. 5 12 *Hall Place, S.B., Private way, from 645 I	36 2
Boylston Street to opposite 10 Park Plaza. 5 12 *Hall Place, S.B., Private way, from 645 I	2
*Hall Place, S.B., Private way, from 645 I	
min a	East
i i i i i i i i i i i i i i i i i i i	6
02116	62
Hadley Street, Chsn., Public way, from 35 Parker	5
Street to the Boston and Somerville Boundary 02127	

Wd

Prec Dist PWD Zip

Street

and after an interval, from 14 Parkson Street to approximately 240 feet southwest of 47

3

3

4 3

3

3

3 3

4

3

Hallam Street, Dor., Public way, from opposite 26 Auckland Street to 1064 Dorchester Avenue.

33

02125

02120

Halleck Street, Rox., Public way, from Prentiss Street between Mindoro Street and Parker Street to Station Street between Mindoro Street and Parker Street. 47 10

Hallet Street, Dor., Public way, from 42 Minot Street to approximately 214 feet southeast of 4 Hill Top Street at the Southeast Expressway.

o p - o - o - o - o - o - o - o - o	
1 - 35	16
	9
	3
	7
	02122
2 - 30	16
	10
	3
	7
	02122
34 - 72, 37 - 151	16
	12
	3
	7
	02124

Hallet-Davis Street, Dor., from 1 Hill Top Street to opposite 24 Marsh Street.

Public way, from 1 Hill Top Street to 204 Milton Street.

*Private way, from opposite 24 Marsh S	treet to
204 Milton Street.	16
	12
3	7
02124	

Halliday Street, W.R., Public way, from between 149 and 167 Bourne Street to between 92 and 100 Neponset Avenue. 19 12 2

02131

*Halloway Street, Rox., Private way, from Alliance Way to Amory Street. 11 46 2 02119

Hallowell Street, Dor., Public way, from 744 Cummins Highway to approximately 166 feet northeast of 2 Newcastle Street. 18 21

Street	WdPrec	Dist PWD Zip	Street	Wd	Prec Dist PWD	Zip
Millstone Road.	18				1	
5	20 8			59 - 77 and the State House.	02114	
02136					3	
Hamlet Street, Dor., Public way, from 33					8 1	
Street to 622 Columbia Road.	7 10				02114	
7	3			Hancock Street, Chsn., Public way, from 6		
02125	1.140			Street to 77 Green Street.	2 41	
Hamlin Street, S.B., Public way, from Columbia Road to 467 East Eighth Street				02129	1	
-	32 5				m 521	
02127	3			Hancock Street, Dor., Public way, from Columbia Road to 1245 Dorchester Avenu		
Hammond Street, B.P., Rox., Public wa	y, from			1 - 21, 2 - 92	13 5	
Shawmut Avenue between Kendall Str Windsor Street to 958 Tremont Street.	eet and				7	
windsor street to 938 Tremont street.	37				3 02125	
02120	1			27 - 83	15	
02120					1 3	
					3	
Hampden Street, B.P., Rox., Public way 850 Albany Street to opposite 385				85 - 319, 240 -296	02125 15	
Street.	-				4	
1 - 191, 2 - 182	8 3				3 3	
	7			96 - 218	02125 13	
	10 02119			70 - 210	6	
188 - 208, 193 - 207	8 7				3 3	
	7				02125	
	10 02119			Hancock Street Stairs., Dor., Public way		
Hampstead Footway, W.R., Public way, f				58 Downer Avenue to 134 Hancock Street.	. 13 63	
Hampstead Road to 185 South Street.	11			02125	3	
6	10 2			02125		
02130	_			Hanlon Square, Rox. Note; see Francis G. Hanlon Square.		
Hampstead Lane, W.R., Public way, fi				Hannon Street, Dor., Public way, from	n 854	
Hampstead Road to 56 Hampstead Road.	11 10			Morton Street to 368 Norfolk Street.	14 54	
6 02130	2				7	
	.m. 200			02124		
Hampstead Road, W.R., Public way, from Arborway to approximately 173 feet no				Hano Street, Bri., Public way, from between and 120 Braintree Street to 461 Camb		
of Hampstead Lane.	11 10			Street.	22	
6	2				29 4	
02130				02134		
Hancock Square, Chsn., at the junction of Street, Main Street and Tibbett's Town W				Hanover Avenue, B.P., Public way, from		
Street, Main Street and Thoolie 5 Town W	61			Hanover Street to 372 North Street.	3 11	
02129	1			02100	1	
Hancock Street, B.P., Public way, fro	m 156			02109	212	
Cambridge Street to 31 Mt. Vernon Street				Hanover Place, B.P., Private way, from Hanover Street to northwesterly.	n 212 3	
1 - 57, 2 - 40	3 6				31 1	
	1			02113	1	

	Street	warrec	Dist PWD Zip	Street	wa	Prec Dist PW
Commercial Street. 139 - 153, 140 - 158 3					Drive.	
1		east of 409			02125	3
155 - 209, 160 - 196 3 3 1 1 1 1 1 1 1 1	139 - 153, 140 - 158	6 1 1			Northern Avenue to approximatel	y 420 feet 6
Note: Harborview Lane, S.B., from Congress Street to Northern Avenue. Note: this lane, is under the care, control and custody of the M.P.A. 12 12 13 12 12 13 14 12 12 13 14 14 14 14 14 14 14	155 - 209, 160 - 196	3 3			02210	
02113 02216 02217 02218 02218 02218 02218 02218 02213 02218 02213 02213 02213 02213 02213 02215 02213 02213 02215 0221	198 - 352, 211 - 357	1 02108 3 3 1			Northern Avenue. Note; this lane, is under the care,	control and 6 12
Street. Odd 13 At 33 - 541, 466 - 500 3 At 3 - 541, 466 - 500 3 Baseline Street, Dor., Public way, from 1071 Blue Hill Avenue to 468 Harvard Street. 14 At 1 - 7 Blansborough Street, Dor., Public way, from 1071 Blue Hill Avenue to 468 Harvard Street. 14 At 1 - 7 Blansford Street, Rox., Public way, from opposite 150 Warren Street to approximately 266 feet southeast of 38 St. Botolph Street at the opposite 150 Warren Street to approximately 100 feet southeast of 13 St. Botolph Street at the M.B.T.A. Railroad. At 1 - 22 At 1 - 21 Blansford Street, Rox., Public way, from opposite 155 feet westerly. At 1 - 22 At 1 - 22 At 2 - 22 At 3 - 24 Blansford Street, B.P., Public way, from poposite 150 Warren Street to approximately 266 feet southeast of 13 St. B. Botolph Street at the M.B.T.A. Railroad. At 2 - 22 Blansford Street, B.P., Public way, from 290 Cummins Highway to 10 opposite 150 Warren 200 Cummins Highway to 10 opposite 200 Marken 200 Mark	354 - 464, 361 - 445	02113 3			Harbor View Street, Dor., Public wa	ay, from 978
Hansborough Street, Dor., Public way, from 1071 Blue Hill Avenue to 468 Harvard Street, 14 02125 4 7 02124 Hansford Street, Rox., Public way, from opposite 150 Warren Street to approximately 266 feet southeast of 38 St. Botolph Street at the M.B.T.A. Railroad. 4 22 22 17 02116 Hanson Street, B.P., Public way, from 269 Shawmut Avenue to 540 Tremont Street. 3 72 1 1 2 1 2 1 2 2 1 2 2 1 2 2 1 2 2 1 2 2 2 1 2 2 2 1 2	453 - 541, 466 - 500	1 1 02113 3 2 1 1			Street. Odd	13 8 3 3 02125 13
Harcourt Street, B.P., Public way, from near 116 Huntington Avenue to approximately 266 feet southeast of 38 St. Botolph Street at the opposite 150 Warren Street to approximately 155 feet westerly. 17 10 02119 Hanson Street, B.P., Public way, from 269 Shawmut Avenue to 540 Tremont Street. 3 12 02118 Harbell Terrace, Dor., Public way, from opposite 38 Leonard Street to approximately 100 feet southeast of 10 Stella Road. Private way, from 10 Stella Road to approximately 360 feet north and southeasterly. 83 02122 Harbor Street, S.B., Private way, from Dry Dock Avenue to Northern Avenue. 6 12 02210 Harbor Crest Court, Dor., Private way, from Peninsula Place 13 3 02125 Harbor Point Boulevard, Dor., Private way, from Poposite 33 02125 Harbor Point Boulevard, Dor., Private way, from Poposite 41 Harbor Point Boulevard, Dor., Private way, from Poposite 82 Harbor Point Boulevard, Dor., Private way, from Poposite 82 Harbor Street, S.B., Public way, from 44 Harbor Point Boulevard, Dor., Private way, from Poposite 82 Hardor Street, S.B., Public way, from 44 Hardor Street, S.B., Public way, from 44 Hardwick Street to approximately 110 feet northeasterly. 79 02125 Hardwork Street to approximately 110 feet northeasterly. 79 02135 Hardwork Street to approximately 110 feet northeasterly. 79 02135 Hardwork Street to approximately 110 feet northeasterly. 79 02135 Hardwork Street to approximately 110 feet northeasterly. 79 02135 Hardwork Street to 40 Approximately 110 feet northeasterly. 79 02135 Hardwork Street to 40 Approximately 110 feet northeasterly. 79 02135 Hardwork Street to 64 Marine Road. 7		ard Street. 14				3 3
17 10 02116 Harding Road, W.R., from 290 Cummins Highway to approximately 360 feet north and southeast of 10 Stella Road. Public way, from 290 Cummins Highway to 10 Stella Road. Public way, from 290 Cummins Highway to 10 Stella Road. Public way, from 290 Cummins Highway to 10 Stella Road. *Private way, from 10 Stella Road to approximately 360 feet north and southeasterly. 83 Leonard Street to approximately 100 feet approximately 100 feet approximately 360 feet north and southeasterly. 83 approximately 360 feet north and southeasterly. 83 approximately 360 feet north and southeasterly. 84 approximately 360 feet north and southeasterly. 85 approximately 360 feet north and southeasterly. 86 approximately 360 feet north and southeasterly. 87 approximately 360 feet north and southeasterly. 88 approximately 360 feet north and southeasterly. 89 approximately 360 feet north and southeasterly. 80 2131 80 22121 80 2131 80 2131 80 2135 81 approximately 360 feet north and southeasterly. 82 approximately 360 feet north and southeasterly. 84 approximately 360 feet north and southeasterly. 85 approximately 360 feet north and southeasterly. 86 approximately 360 feet north and southeasterly. 87 approximately 360 feet north and southeasterly. 88 approximately 360 feet north and southeasterly. 89 approximately 360 feet north and southeasterly. 80 2131 80 22131 80 22131 80 22135 81 approximately Street, Sri., Public way, from 44 Hardwick Street to approximately 110 feet northeasterly. 22 approximately 360 feet north and southeasterly. 80 2135 81 approximately 360 feet north and southeasterly. 82 approximately 360 feet north and southeasterly. 83 approximately 360 feet north and southeasterly. 84 Bardwick Street, Bri., Public way, from opposite proximately 100 feet northeasterly. 90 2135 90 2135 90 2135 90 2135 90 2135	02124 Hansford Street, Rox., Public opposite 150 Warren Street to ap	7 way, from pproximately			Huntington Avenue to approximate southeast of 38 St. Botolph St.	ely 266 feet reet at the 4
Hanson Street, B.P., Public way, from 269 Shawmut Avenue to 540 Tremont Street. 3 Fighway to approximately 360 feet north and southeast of 10 Stella Road. 4 Public way, from 290 Cummins Highway to 10 Stella Road to approximately 100 feet southwesterly. 56 62122 Harbor Street, S.B., Private way, from Dry Dock Avenue to Northern Avenue. 6 6 12 1 62210 Harbor Crest Court, Dor., Private way, from Private way, from Peninsula Place to Peninsula Place. 13 3 62125 Harbor Point Boulevard, Dor., Private way, from Point Street to South Point form 270 Mt. Verson Street to South Point Street to South Point Street to 164 Marine Road. 7 8 11 8 12 13 8 13 8 14 15 8 16 17 18 7 18 7 18 7 18 7 18 7 18 7 1	133 tool Westerly.	17			02116	1
#Private way, from 10 Stella Road to approximately 360 feet north and southeasterly. #Private way, from 10 Stella Road to approximately 360 feet north and southeasterly. ### 18	Hanson Street, B.P., Public way	reet. 3 72			Highway to approximately 360 fee southeast of 10 Stella Road. Public way, from 290 Cummins Hig	et north and
Harbell Terrace, Dor., Public way, from opposite 38 Leonard Street to approximately 100 feet southwesterly. 15 83 02131 02122 Hardwick Street, Bri., Public way, from opposite 80 Bigelow Street to 70 Dunboy Street. 22 4 02135 Hardwick Terrace, Bri., Public way, from 44 Hardwick Terrace, Bri., Public way, from 44 Hardwick Terrace, Bri., Public way, from 44 Hardwick Street to approximately 110 feet northeasterly. 22 13 02125 Harbor Point Boulevard, Dor., Private way, from 270 Mt. Verson Street to South Point form 270 Mt. Verson Street to South Point Found Terrace, Bri., Public way, from opposite 724 East Eighth Street to 164 Marine Road.						
Harbor Street, S.B., Private way, from Dry Dock Avenue to Northern Avenue. 6 12 1 02210 Hardwick Street, Bri., Public way, from opposite 80 Bigelow Street to 70 Dunboy Street. 22 79 4 02135 Hardwick Terrace, Bri., Public way, from 44 Hardwick Street to approximately 110 feet northeasterly. 22 Peninsula Place to Peninsula Place. 13 33 02125 Harbor Point Boulevard, Dor., Private way, from Point Boulevard, Dor., Private way, from 270 Mt. Varron Street to South Point 10 10 11 11 12 12 12 13 14 15 16 17 18 18 18 18 18 19 19 19 10 11 11 11 11 11 12 12 12 13 14 14 15 16 17 16 17 18 18 18 18 18 18 18 18 18 18 18 18 18	38 Leonard Street to approximate	ely 100 feet 15 83			7	18
Avenue to Northern Avenue. Avenue to Northern Avenue. 6 12 02210 Hardwick Terrace, Bri., Public way, from 44 Hardwick Street to approximately 110 feet northeasterly. 22 Peninsula Place to Peninsula Place. 13 33 02125 Harbor Point Boulevard, Dor., Private way, from Point Boulevard, Dor., Private way, from 270 Mt. Varron Street to South Point 10 11 10 12 10 12 10 13 10 14 15 16 17 17 18 19 10 10 11 11 12 12 13 14 15 16 17 17 18 18 18 18 19 19 19 10 10 11 11 12 12 13 14 15 16 17 17 18 18 18 18 18 18 18 18	02122	3				
Harbor Crest Court, Dor., Private way, from Peninsula Place to Peninsula Place. 13 02125 Hardwick Terrace, Bri., Public way, from 44 Hardwick Street to approximately 110 feet northeasterly. 22 79 02135 Harbor Point Boulevard, Dor., Private way, from Opposite 724 East Eighth Street to 164 Marine Road. 7		6 12				79
02125 Harbor Point Boulevard, Dor., Private way, from 270 Mt. Varion Street to South Point 102135 Hardy Street, S.B., Public way, from opposite 724 East Eighth Street to 164 Marine Road. 7	Harbor Crest Court, Dor., Private	e way, from 13 33			Hardwick Terrace, Bri., Public wa Hardwick Street to approximatel northeasterly.	y 110 feet 22 79
from 270 Mt. Vernon Street to South Point 724 East Eighth Street to 164 Marine Road.	02125	J				
		•				e Road. 7

Wd

Prec Dist PWD Zip

Street	WdPrec	Dist PWD Zip	Street	Wd	Prec Dist PWD	Zip
2212	5			2 - 50	12	
02127					5 7	
Harlem Place, B.P., Private way, from Washington Street to northwesterly.	523				10	
washington street to northwesterry.	82			52 - 88	02119 12	
00111	1			32 - 66	2	
02111					7	
Harlem Street, Dor., Public way, from Glenway Street to 49 Greenwood Street.	106 14				10 02119	
Glenway Street to 49 Greenwood Street.	24			53 - 87	12	
02121	3				8 7	
02121					10	
Harleston Street, Rox., Public way, from Calumet Street to 220 Parker Hill Avenue.	163			00 164	02119	
Caramet Street to 220 I arket IIII Avenue.	58			90 - 164	12 2	
02120	10				7	
02120					10 02121	
Harley Street, Dor., Public way, from 58 R Street to 31 Welles Avenue.	oslin 17			166 - 208	12	
Substitution of Welles I Welles	94				8 7	
02124	7				10	
				210, 250	02121	
Harlow Street, Dor., Public way, from 15 For Street to approximately 220 feet northweeps.				210 - 250	12 9	
opposite 32 Howard Avenue.	13				7	
	27 3				10 02121	
02125	3			Hamist Street Dri Dublic ma		
Harmon Street, Dor., Public way, from	731			Harriet Street, Bri., Public wa Faneuil Street to 78 Parsons Street		
Cummins Highway to 117 Greenfield Road	. 18			1 - 65, 2 - 82	22	
5	21 8				12 9	
02126	Ü				4	
Harmony Street, E.B., Public way, from	near			69 - 81	02135 22	
519 Bennington Street to opposite 2 He	orace			07 - 61	11	
Street.	1 11				9	
1	9				4 02135	
02128				86 - 98, 87 - 99	22	
Harold Park, Rox., Public way, from 30 H					10 9	
Street to approximately 200 feet southeaster	1y. 12				4	
5	7				02135	
10 02119				*Harrington Avenue, Rox., Priva		
				between 47 and 59 Centre northwesterly.	e Street to	
				northwesterry.	17	
Handle Street Day from Harald Dark	noor			02110	10	
Harold Street, Rox., from Harold Park Martin Luther King Jr. Boulevard to between				02119		
and 56 Seaver Street.	4			Harris Avenue, W.R., Public w Alveston Street to 726 Centre Street	• -	
Public way, from Harold Park near Martin L King Jr. Boulevard to opposite 46 Holla				Aiveston Succe to 720 contro succ	66	
Street and after an interval, from 100 Waum				02120	2	
Street to between 32 and 56 Seaver Street. Private way, from 46 Hollander Street to	n 91			02130	C 41.7	
Waumbeck Street.				Harris Street, B.P., Public wa Hanover Street to 346 North Street		
1 - 49	12 3				11	
	7			02109	1	
_	10					
C	2119			Harris Way, B.P.		

	0
	2 1
	02111
262 - 400, 263 - 397	3
	3 8 2
	2
	1
	02118
403 - 561, 406 - 560	3 7 2
	7
	2
	1
	02118
570 - 710, 587 - 681	8
	1
	2
	1
	02118
697 - 853, 712 - 870	8
	8 2 2
	1/10
	02118
865 - 943, 874 - 960	8
	8 3 7
	10
	02118
962 - 996	8
	8 3 7
	10
	02119

02127 Hartford Court, Dor., Public way, from 62 Hartford Street to approximately 151 feet southeasterly. 13 47 3 02125

22 5

Hartford Street, Dor., Public way, from opposite 77 Howard Avenue to 23 Wayland Street.

northerly.

Street	WdPrec	Dist PWD Zip	Street	Wd	Prec Dist PWD	Zip
1 - 67, 30 - 72	13				24	
	4 7			02121	3	
2 - 16	3 02125 13 2 7 3 02125			Harvard Avenue, H.P., Public way, from Hyde Park Avenue to 1213 River Street. 1 - 29, 2 - 30	18 18 5 8	
*Hartford Terrace, Dor., Private wa				31 - 89, 32 - 96	02136 18	
Hartford Terrace, Dor., Private wa Hartford Street to northeasterly.	y, from 6 13 27 3			31 05,52 70	13 5 8 02136	
Hartland Street, Dor., Public way, Saxton Street to 98 Sydney Street. Odd	13 10 3 3 02125			Harvard Bridge, from James J. Memorial Drive (in the City of Bo Memorial Drive (in the City of Cambrid Note; this bridge, is under the care, cor custody of the D.C.R.	ston) to ge).	
Even	13 8 3 02125			Harvard Park, Dor., Public way, f Harvard Street to approximately 1 southeasterly.	50 feet 17 14	
Hartlawn Road, W.R., Public way,				02124	3	
Baker Street to opposite 6 Constance R 6 02132	16 6			Harvard Place, B.P., Private way, fr Washington Street to northwesterly.	rom 311 3 61	
Hartley Terrace, Bri., Public way, Ashford Street to opposite 24 Wadswo				02108	1	
4	21 94			*Harvard Place, Chsn., Private way, Harvard Street to southwesterly.	2	
02134					11 1	
Hartwell Street, Rox., Public way, Georgia Street to 13 Schuyler Street.	12 77			*Harvard Place, H.P., Private way,	from 15	
02121	10			Harvard Avenue to northeasterly.	18 18	
Harvard Avenue, Bri., Public way, Cambridge Street to the Boston and				5 02136	8	
Boundary Line. 1 - 91, 2 - 94	21 4 9 4			Harvard Square, Chsn., Public way, Harvard Street to approximately 80 feet and after an interval, from 25 Harvard S 47 Harvard Street.	easterly Square to 2 11	
101 - 243, 112 - 194	02134 21			02129	1	
	5 9 4 02134			Harvard Street, B.P., Public way, from 136 and 150 Harrison Avenue to near 71 Street.	Hudson 3	
202 - 230	21 3			02111	82 1	
	9 4 02134			02111 Harvard Street, Chsn., Public way, from Square to 92 Main Street.	m 1 City	
Harvard Avenue, Dor., Public way, Harvard Street to 285 Washington Stre					11	

Street	WdPrec	Dist PWD Zip	Street	Wd	Prec Dist PWD	Zip
02129	1			021	7 26	
Harvard Street, Dor., Public way, fro Cummins Highway to 345 Washington St 1 - 139	reet. 14			1	eet 21	
	2 4 3				49 4	
2 - 112	02124 17 1 4			Harvard Way, Bri., Private way, from No. Harvard Street near Soldiers Field Road		
114 - 190, 141 - 167	3 02124 14 2			02134	19 4	
	4 3 02124			Harvest Street, Dor., Public way, from 1 Boston Street to 825 Dorchester Avenue. Odd	7 8	
171 - 211, 192 - 248	14 7 4 3			021 Even	2 3	
215 - 337, 310 - 332	02124 14 9 4				9 2 3	
341 - 537, 342 - 538	3/7 02124 14 11 4				15 eet 7 82	
541 - 739, 556 - 654	7 02124 14 8 4			02125 Harvester Street, Bri., Public way, from Everett Street to 1 Sinclair Road.	22	
544 - 552	7 02126 14 14				59 4	
674 - 942	4 7 02126 18 3			opposite 95 Everett Street (lower section) approximately 72 feet northwesterly.		
759 - 1145	5 7 02126 18				od 14	
	7 5 7 02126			4 02124	12 7	
944 - 1060	18 21 5 7				20 22 19 4	
Austin Farm, Boston State Hospital.	02126				alf 20 25	
Prendergast Camp.	7 02124 18			02131	6	
	21 5			Hastings Street, W.R., Public way, from betwe 4 and 28 Corey Street to 26 Montview Street.	en	

Street	WdPrec	Dist PWD Zip	Street	Wd	Prec Dist PWD	Zip
Odd	20 18 6 6			Haven Street, B.P., Public way, from Street between Cumston Street and Was Street to 446 Shawmut Avenue.		
Even	02132 20			02118	1	
	12 6 6 02132			Haverford Street, W.R., Public way, f Cornwall Street to 2 Germania Street.	11 61	
Hatch Street, S.B., Public way, from (625 East			02130	2	
Eighth Street to 78 Marine Road. 02127	7 22 5			Haverhill Street, B.P., Public way, from A "Rip" Valenti Way between Beverly Str Canal Street to Causeway Street by	reet and	
Hathaway Street, W.R., Public way,	from 15			Beverly Street and Canal Street. Odd	3	
Bardwell Street to 790 Centre Street.	19 96 2				4 1 1	
02130	2				02114	
Hatherly Road, Bri., Public way, from 149 and 163 Chestnut Hill Avenue to				Even	3 6 1	
21 Portina Road.	22 99				1 02114	
02135	4			Havey Street, W.R., Public way, from on 11 Alder Street to 139 Durnell Avenue.	opposite 20	
*Hathon Square, Chsn., Private way, f Main Street to northeasterly.	2				25 6	
	11 1			02131	40	
02129	c 20			Haviland Street, Rox., Public way, fi Hemenway Street to 151 Massachusetts A		
*Hatton Footway, Dor., Private way, Frost Avenue to northeasterly.	16 10			10	8	
3 02122	7			02115	c	
Haul Road, S.B. Note; see South Boston Haul Road.				Haviland Terrace, Rox., Private way Haviland Street between Massachusetts and Public Alley No. 909. Note; Haviland Terrace, is a 5 foot pass	Avenue ageway,	
Hautevale Street, W.R., from 519 Popl to northwesterly.	ar Street			running parallel, with a portion of Publi No. 909.	4 68	
Public way, from 519 Poplar Stapproximately 209 feet northwest of 1.				02115	10	
Street. *Private way, from the end of the public northwesterly.	18			Havre Street, E.B., Public way, fro Bennington Street to 152 Sumner Street. 1 - 37, 2 - 38	m 123	
5 02131	11 6				3 1 9	
Havana Street, W.R., Public way, fr Beech Street to approximately 4 northeasterly.	46 feet 20 95			42 - 164, 51 - 165	02128 1 4 1 9	
02131	6			171 200	02128	
Havelock Street, Dor., Public way, from Blue Hill Avenue to 640 Morton Street.	om 1117 14			171 - 309	1 5 1	
4	11 7				9 02128	
02124	,			174 - 290	1 6	

Street	WdPrec	Dist PWD Zip	Street	Wd	Prec Dist PWD	Zip
	1 9			02120	10	
Hawes Street, B.P., Public way, fro Congress Street to opposite 44 Kilby Street				Haydn Street, W.R., from 4581 Washing Street to northwest of 31 Nikisch Avenue. Public way, from 4581 Washington Street opposite 31 Nikisch Avenue.		
02109	1			*Private way, from 31 Nikisch Avenue northwesterly.	to 20	
Hawkins Street, B.P., Public way, from E Street to 25 New Chardon Street.	Bowker 3 61			02131	95 6	
02114	1			Hayes Road, W.R., Public way, from 140 Bi Street to 4357 Washington Street.	20	
*Hawley Place, B.P., Private way, from Street between Franklin Street and Milk to Hawley Street.				02131	25 6	
02110	61 1			Hayes-Joyce Way, S.B. Note; see Joyce-Hayes Way.		
Hawley Street, B.P., Public way, from 2 Street to approximately 124 feet southw and after an interval, from a point approxi 143 feet northeast of 40 Franklin Street Summer Street.	esterly mately to 32			Haymarket Square, B.P., at the junction Blackstone Street, New Chardon Street, New Washington Street and Sudbury Street. 02111		
02110	68 1			Haynes Street, E.B., Public way, from Marginal Street to 11 Orleans Street.	106 1 31	
Hawthorne Place, B.P., Private way, William Cardinal O'Connell Way near B Street to northeasterly. Note; not for public use.	lossom 3			02128 Hayward Place, B.P., Public way, from Harri Avenue Extension to 600 Washington Street.	9 son	
02114	58 1			_	82 1	
Hawthorne Street, Rox., Public way, fr Cedar Street to 174 Highland Street.	om 46 11 27 10			02111 Hazelmere Road, W.R., from 95 Knoll Stree Selwyn Street. Public way, from 95 Knoll Street		
02119				approximately 330 feet east of Robken Road.Private way, from the end of the public way Selwyn Street.	/ to 20	
Hawthorne Street, W.R., from 37 Fl Street to approximately 287 feet souther opposite 28 Heathcote Street.	east of			02131	15 6	
Public way, from 37 Florence Street to op 28 Heathcote Street. *Private way, from opposite 28 Heathcote	Street			Hazelwood Court, Rox., Public way, fr opposite 42 Hazelwood Street to approximat 144 feet northwesterly.	tely	
to approximately 287 feet southeasterly. 5 02131	19 10 6			Odd	12 5 7 10	
*Hawthorne Terrace, W.R., Private way near 8 Ashland Terrace to 102 Hawthorne	Street.			Even 02	119 12 6	
10	19 56			02	7 10 119	
02131	12 <i>C</i>			Hazelwood Street, Rox., Public way, from n		
Hayden Street, Rox., Public way, from Fisher Avenue to 225 Heath Street.	m 136 10 66			228 Townsend Street to 401 Warren Street. 10 - 52, 43 - 45	12 6 7	

Street	WdPrec	Dist PWD Zip	Street	Wd	Prec Dist P	WD Zip
	10 02119			Public way, from 83 Mariposa Street to Yu Road at 201 Hebron Street.	ıletide	
All odd numbers, (except 43 - 45).	12			*Private way, from Yuletide Road at 201 H	lebron	
	5			Street to approximately 200 feet northe		
	7 10			Canaan Street and after an interval, from a		
	02119			approximately 180 feet southwest of Mes	singer	
Harlaton Street Dan Dublic way from	1222			Street to Currier Street. 1 - 79, 2 - 78	18	
Hazleton Street, Dor., Public way, from Blue Hill Avenue to 652 Harvard Street.	14			1 72,2 70	3	
Blue IIII Avenue to 632 Ilui vara Breet.	84				5	
	7				7	
02126					02126	
*Head Place, B.P., Private way, from o				82 - 184, 83 - 185	18 21	
40 Boylston Street to between 178 a					5	
Tremont Street.	3				7	
110111011101110111	82				02126	
	1			192 - 284, 193 - 285	18	
02116					6 5	
Heath Square, Rox.					7	
Note; see General Heath Square.					02126	
Heath Street, Rox., Public way, from Co	olumbus			Hecla Street, Dor., Public way, from 68 A	Adame	
Avenue between Centre Street and Nev				Street to 1283 Dorchester Avenue.	15	
Street to 100 South Huntington Avenue.				Street to 1203 Borenester Twente.	43	
1 - 11	11				3	
	1			02122		
	7 10			Heldun Street, W.R., Public way, fro	m 75	
	02130			Gardner Street to approximately 57		
2 - 12	11			northeast of Long Terrace.	20	
	4				56	
	6			02132	6	
	10 02130				_	
16 - 130, 17 - 65	10			Helen Street, Dor., Public way, from 59 Bo		
	7			Street to 130B Talbot Avenue.	14 24	
	6				3	
	10			02124		
69 - 105	02130 10			Helena Road, Dor., Public way, from 671 A	Adams	
0) 103	5			Street to opposite 26 Burgoyne Street.	16	
	8			PP - Stylen	87	
	10				7	
107 240 126 212	02130			02122		
107 - 249, 136 - 212	10 6			Hemenway Street, Rox., Public way, from	1130	
	6			Boylston Street to between 409 and	1 465	
	10			Huntington Avenue.	4	
	02130			1 - 149, 70 - 110	4 7	
214 - 288, 249A - 287	10				8	
	8 8				10	
	10				02115	
	02130			2 - 64	4 6	
Heathcote Street, W.R., from 220 Popla	r Street				8	
to northeast of 78 Hawthorne Street.					10	
Public way, from 220 Poplar Street	to 97				02115	
Hawthorne Street.				114 - 198	4	
Private way, from 78 Hawthorne Sonortheasterly.	treet to				8 7	
normeasterry.	10				10	
5	6				02115	
02131				151 - 253, 204 - 246	4	
Hebron Street, Dor., H.P., from Currier	Street to				9	
83 Mariposa Street.					7	

10	
10 02115	02127
*Hemenway Terrace, Rox., Private way, from 143 Hemenway Street to northwesterly. 4 78 10	Henshaw Street, Bri., Public way, from Cambridge Street between Elko Street and Washington Street to 386 Market Street. 22 39
02115	4
Hemlock Road, W.R., Public way, from opposite 51 Caledonian Avenue to 41 Gould Street. 20 16 6 6	*Henshaw Terrace, W.R., Private way, from 88 Corey Street to southwesterly. 20 18
02132	6
Hemman Street, W.R., Public way, from near 25 Highfield Road to 230 Kittredge Street. 18 10 5 02131	02132 Herald Street, B.P., Public way, from near 217 Albany Street to 400 Tremont Street. 36 - 69, 40 - 70 3 8
Henchman Street, B.P., Public way, from 35	2
Charter Street to 450 Commercial Street. 3 21 1	87 - 157, 88 - 156 87 - 157, 88 - 156
02113	2
*Henderson Avenue, S.B., Private way, from 496 East Sixth Street to northerly. 6 62	1 02118 Herbert Street, Dor., Public way, from 536 Park
02127	Street to 39 West Tremlett Street. 17 34
*Henderson Road, Dor., Private way, from 780	02124
Adams Street to northeast of Ross Rd. 16 93 7	Herbert P. Shaughnessy Square, Rox., at the junction of Walnut Avenue and Warren Street. 12
02122	10
Hendry Street, Dor., Public way, from 348 Bowdoin Street to approximately 114 feet northwest of 3 Clarkson Street. 15 43 3	02119 Herbertson Road, W.R., Public way, from 19 Eldridge Road to 30 Northbourne Road. 19 12
02122	6 02130
Henley Street, Chsn., Public way, from near 27 Harvard Square to the junction of 30 Park Street and 34 Warren Street. 2 11	Hereford Street, B.P., from Back Street to 941 Boylston Street. Public way, from 433 Beacon Street to 941 Boylston Street.
02129	*Private way, from 448 Beacon Street to Back
*Henrici Street, Dor., Private way, from 59 West Selden Street to approximately 109 feet	Street. 5 98
northwesterly. 18 24	*Herman Street, Rox., Private way, from 29
02126	Circuit Street to opposite 57 Regent Street. 12
Henry Street, E.B., Public way, from 16 Maverick Square to 11 Paris Street. 1 31	02119
02128	*Heron Street, W.R., Private way, from 2 Eagle Street to 4907 Washington Street. 20
*Henry Sterling Square, S.B., Private way, from General Lawrence J. Logan Way to Monsignor Denis F. O'Callaghan Way. 7	6 02132

 $\mathbf{W}\mathbf{d}$

Prec Dist PWD Zip

Herrick Street, Bri., Public way, from opposite 50 Hichborn Street to 97 North Beacon Street.

Wd	Pı
02134	4
Higginson Circle, Rox., at the junction Avenue Louis Pasteur, Fenway and Park Dri	
4/21 1/10 10 02215	8
*High Road, W.R., Private way, from 7 C Road to Fall Road opposite 19 Overlook Roa	ad.
15	20 66
02132	
High Street, B.P., Public way, from Atla Avenue opposite Rowe's Wharf to opposite Summer Street.	125 3 61
02110	1
High Street, Chsn., Public way, from Monument Square to between 21 and 27 Wa Street.	
17 - 53, 24 - 54	2
55 - 103A	1 2129 2 5 1
56 - 76	2129 2
	1 1 1 2129
80 - 142, 105 - 143	2
02	1 1 2129
High Street, Dor., Public way, from 40 Ch Street to 201 Hancock Street.	urch 15 43 3
02122	
Highcrest Road, W.R., Private way, from Ledge Drive to southeast of Blue Ledge Driv	
11	56
02131	
Highcrest Terrace, W.R., Private way, 1 Highcrest Road to southeasterly.	from 18

18 11

6

5 94
02135
Hesston Terrace, Dor., Public way, from 69 Pleasant Street to approximately 244 feet southwesterly. 13 93 3
02125
*Hester Street, Bri., Private way, from 38 Beechcroft Street to 47 Turner Street. 22 10
9 4
*Hestia Park, Rox., Private way, from 67 Walnut Avenue to northwesterly. 12 37 10
02119
Hewes Street, Rox., Public way, from 120 Regent Street to opposite 24 Wakullah Street. 12 37 10
02119
Hewins Street, Dor., Public way, from 47 Columbia Road to opposite 58 Erie Street. 14 64 3
02121
Hewlett Street, W.R., Public way, from 1468 Centre Street to 6 Walter Street. 20 15
02131
Hiawatha Road, Dor., Public way, from opposite 1372 Blue Hill Avenue to 50 Fottler Road. 18 35
02126
Hichborn Street, Bri., Public way, from 123 North Beacon Street to approximately 97 feet southeast of Arthur Street. 22 59 4
02135
*Hickory Avenue, Chsn., Private way, from 85 Ferrin Street to southeast of Ferrin Way. 2 21
02129
Higgins Street, Bri., from 23 Allston Street to 222 Brighton Avenue. Public way, from 23 Allston Street to 222 Brighton Avenue. Private way from the end of the public way (near

Private way, from the end of the public way (near

21

27 Higgins Street) to Griggs Place.

5

02131

Highfield Road, W.R., Public way, from 92 Hemman Street to 215 Metropolitan Avenue. 18

Street	WdPrec	Dist PWD Zip	Street	Wd	Prec Dist PWD	Zip
5	10 6			Public way, from 31 Fort Avenue to 38 High Park Avenue.	nland	
02131				*Private way, from 38 Highland Park Aven	ue to	
*Highfield Terrace, W.R., Private way,	from 7			14 Cedar Park.	11 17	
Highfield Road to approximately 1	56 feet				10	
northwesterly.	18 10			02119		
5	6			High Rock Way, Bri., Public way, from	n 44	
02131				Gordon Street to 42 Imrie Road.	21	
Highgate Street, Bri., Public way, from				Odd	21 6	
334 and 372 Cambridge Street to 14 Fa	rrington 21				9	
Avenue.	49				4 2134	
	4			Even	21	
02134					7	
Highland Avenue, Rox., Public way, Alvah Kittredge Park to 26 Centre Street					9 4	
Aivan Kittledge Park to 26 Centre Street	. 9 57			0	2134	
	10			High View Avenue, W.R., from 4995 Washin	igton	
02119				Street to northwest of Cowan Avenue.		
Highland Street, H.P., Public way, fr Metropolitan Avenue to 36 Williams Ave	enue.			Public way, from 4995 Washington Stre approximately 565 feet northwesterly.		
1 - 9	18 17 5			*Private way, from the end of the public was northwest of Cowan Avenue.		
	8			Odd	20 10	
	02136				6	
12 - 134, 15 - 131	18 16				6 2132	
	5			Even	20	
	8 02136				3	
Highland Canada Day Dublic way for					6 6	
Highland Street, Rox., Public way, from 162 Centre Street to 48 John Eliot Square					2132	
1 - 43, 2 - 70	9			*Hilary Street, Chsn., Private way, from		
	5 7			Cedar Street to 29 Cross Street.	2 31	
	10				1	
59 - 307, 260 - 308	02119 11			02129		
37 307, 200 300	1			*Hilburn Place, W.R., Private way, from	320	
	7 10			Poplar Street to northeasterly.	19	
	02119			5	10 6	
72 - 254	11			02131		
	2 7			Hilburn Street, W.R., Public way, from		
	10			Metropolitan Avenue to 309 Poplar Street.	18 95	
	02119				6	
*Highland Terrace, Rox., Private way,	from 24			02131		
Highland Avenue to southwesterly.	9 57			Hildreth Street, Dor., Public way, from		
	10			Wildwood Street to approximately 384 southeasterly.	teet 14	
02119				3044104001.j.	54	
Highland Park Avenue, Rox., Public wa				02124	7	
87 Fort Avenue to opposite 17 Highla Street.	nd Park 11				21	
Succi.	17			Hill Street, Chsn., Public way, from opposi Cook Street to 27 Sackville Street.	te 31	
02110	10			Note; this street, is a dead end street a		
02119				Sackville Street end.	2 51	
Highland Park Street, Rox., from 14 Certo 31 Fort Avenue.	aar Park					

Street	WdPrec	Dist PWD Zip	Street	Wd	Prec Dist PWD	Zip
02129	1			Hillsdale Street, Dor., Public way, from near 9 Adams Street to approximately 490 f	773 Geet	
Hillcrest Street, W.R., Public way, from 30	Elgin			northwest of 5 Richview Street.	16	
Street to 39 Temple Street.	20				11 7	
	56 6			02124		
02132	Ü			*Hillside Avenue, W.R., Private way, from	26	
Hillcroft Road, W.R., from 925 Centre Str	eet to			Crandall Street and 29 Hillview Avenue to 2		
approximately 784 feet northwesterly				Poplar Street.	18	
southwesterly.	.4 4-				95 6	
Public way, from 925 Centre Street approximately 706 feet northwesterly				02130	O	
southwesterly.				*Hillside Avenue, W.R., Private way, from	0.1	
*Private way, from the end of the public w				Wenham Street to southeasterly.	19	
approximately 78 feet southwesterly.	19 26				76	
	2			02130	2	
02130						
	n.			Hillside Street, Rox., Public way, from 7 Parker Street to 22 Parker Hill Avenue.	789	
Hillis Road, H.P., Public way, from 1503 Street to approximately 220 feet southwest				1 - 67, 2 - 140	10	
Church Street.	18				5	
_	19				8 10	
5 02136	8			021	20	
02130				69 - 151	10	
Hillock Street, W.R., Public way, from	n 347				8	
Cornell Street to 105 Walworth Street.	20				10	
2 - 34	20 9			021 144 - 210, 155 - 209	20 10	
	5			111 210, 133 207	4	
	6 02131				8	
11 - 35	20			021	10 20	
	2			Hill Top Street, Dor., Public way, from 1		
	5 6			Granite Avenue to Hallet Street at Hallet-Da		
	02131			Street at Hallet Square.	16	
38 - 68, 43 - 67	20 8				12 7	
	8 5			02124	,	
	6			Hillview Avenue, W.R., Public way, from	26	
•	02131			Crandall Street at Hillside Avenue to oppos	ite	
Hillsboro Road, Dor., Public way, from				49 Whitford Street.	18 95	
Hazleton Street to opposite 145 Ormond St 1 - 15, 2 - 16	14				6	
•	8			02131		
	4 7			Hilton Street, H.P., Public way, from 1		
1	02126			Arlington Street to 111 West Street.	18 14	
19 - 69, 20 - 70	14			5	8	
	14 4			02136		
	7			*Hilton Terrace, Rox., Private way, fro	om	
•	02126			Walnut Avenue to northwesterly.	11	
*Hillsboro Street, Dor., Private way,	from				37 10	
Beckwith Street at 9 Harrow Street				02119	10	
approximately 156 feet northwest of 19 C Street.	iroom 7			Hinckley Street, Dor., Public way, from oppos	site	
	10			11 Bakersfield Street to 19 Pleasant Street.	13	
7	7				63 3	
02125				02125	J	

Street

Wd

Prec Dist PWD Zip

*Hollis Place, Bri., Private way, from 3		*Holtzer Street, Rox., Private way, from
Street to southeasterly.	21 69	Alliance Way to Amory Street. 11 46
	4	2
02134		02119
Holly Road, W.R., Public way, from A Street to approximately 330 feet souther		Holworthy Street, Rox., Public way, from 25 Hollander Street to 165 Crawford Street and 286
7	52	Walnut Avenue. 1 - 55, 2 - 66
02131		$\frac{2}{7}$
Hollywood Road, W.R., Public was opposite 93 Willowdean Avenue to the and Brookline Boundary Line at 200 Street.	ne Boston 8 Church 20 19	65 - 85, 68 - 84 10 02121 65 - 85, 68 - 84 12 8
6 02132	6	10 02121
Holman Street, Bri., Public way, Coolidge Road to opposite 5 Hooker St		Holyoke Street, B.P., Public way, from Carleton Street to opposite 418 Columbus Avenue. 4
02134		02116
Holmes Alley, B.P., Private way, from Court to northerly.	7 Smith 3 61	Homer Street, E.B., Public way, from 169 Byron Street to 107 Moore Street. 1
02114	1	1 9
Holmes Street, Bri., Private way, Raymond Street to northeasterly.	from 76 22 29	Homes Avenue, Dor., Public way, from 105 Bowdoin Street to 87 Mt. Ida Road. 1 - 67, 2 - 68
02134	4	5 4
Holmfield Avenue, H.P., Public way, River Street to the Neponset River Rese		70 - 156, 73 - 147
5	18 58	70 1305, 73 147
02126		3 02122
*Holston Street, Chsn., Private w Cedar Street at the rear of 6 Bartlett opposite 34 Cross Street.		149 - 159 15 9 3
opposite 54 Cross Street.	31 1	3 02122
02129	•	Homestead Street, Rox., Public way, from 79
Holton Street, Bri., Public way, fr Franklin Street to 83 Litchfield Street.		Elm Hill Avenue to 360 Walnut Avenue. 1 - 39, 2 - 38 12 8
1 - 47, 2 - 48	22 2 9	7 10 02121
49 - 121, 50 - 122	4 02134 22 2	42 - 200, 43 - 99 12 9 7
125 - 145, 128 - 146	9 4 02135 22	02121 109 - 199 12 7
120 110, 120 170	5 9 4	7 10 02121
	02135	

opposite 19 Walden Street. 1 - 49 10 7 6 2 02130

2 - 60, 51 - 67 10 6 6 02130

*Horton Street, H.P., Private way, from 106 Gordon Avenue to the Stony Brook Reservation. 18

58

12

02136

Hosmer Street, Dor., Public way, from 1248 Blue Hill Avenue to 481 Norfolk St

e Hill Avenue to 481 Nortolk Street.	
Odd	14
	14
	4
	7
	02126
Even	14
	5
	4
	7
	02126

Houghton Street, Dor., Public way, from 4 Pope's Hill Street to opposite 50 Victory Road.

Homewood Road, W.R.,	Public way, from 60 St.
Theresa Avenue to ap	proximately 351 feet
northeasterly.	20
	14
6	6
02132	

*Hood Park Drive, Chsn., Private way, from 480 Rutherford Avenue to approximately 753 feet southwesterly. 2 71 1

02129

Hooker Street, Bri., Public way, from opposite 30 Royal Street to approximately 378 feet northeast of 40 North Harvard Street. 22 19 4

02134

Hooper Street, Dor., Public way, from 20 Melville Avenue to 25 Tremlett Street. 17 34

02124

*Hooten Court, E.B., Private way, from 171 Everett Street to southwesterly. 11 9

02128

Hopedale Street, Bri., Public way, from 326 North Harvard Street to approximately 120 feet northeast of Windom Street. 19 4

02134

Hopestill Street, Dor., Public way, from 24 Aspinwall Road to 17 Southern Avenue. 17 34

02124

Hopewell Road, H.P., Public way, from opposite 67 Belnel Road to 39 Osceola Street. 18 55 8

02126

*Hopkins Place, Dor., Private way, from 19 Faunce Road to southeasterly. 18 44 7

02126

Hopkins Road, W.R., Public way, from 456 Pond Street to the Boston and Brookline Boundary Line at St. Paul's Avenue (in the Town of Brookline). 19 26

02130

Hopkins Street, Dor., Public way, from 29 Corbet Street to 123 Evans Street. 17 10

Street	WdPrec	Dist PWD Zip	Street	Wd	Prec Dist PWD	Zip
5	16 37			Howell Street, Dor., Public way, from Boston Street to 749 Dorchester Avenue.	120	
02122					82 3	
Houston Street, W.R., Public way, from c 65 Grayfield Avenue to 57 Montview Str				02125	J	
-	12			Howes Street, Dor., Public way, from	969	
6 02132	6			Dorchester Avenue to 8 Pleasant Street. Odd	13	
Howard Avenue, Dor., Public way					7 3	
opposite 616 Dudley Street to oppos Quincy Street.	ite 185				3 02125	
1 - 49, 2 - 76	13 2			Even	13	
	7				8 3	
	3 02125				3 02125	
51 - 103	13 1			Howitt Road, W.R., Public way, from		
	7			Bellevue Street to 140 St. Theresa Avenue.		
	3 02125			1 - 79, 2 - 30	20 14	
78 - 130	13 4				6 6	
	7				02132	
	3 02125			32 - 64	20 10	
105 - 199, 140 - 174	13 1				6 6	
	7				02132	
	3 02125			64 - 80	20 5	
178 - 214	13 4				6 6	
	7				02132	
	3 02125			Howland Street, Rox., Public way, fron Harold Street to 615 Warren Street.		
*Howard Place, Chsn., Private way, f Elm Street to southeasterly.	rom 17 2			1 - 23, 2 - 24	12 2	
Emi succi to southeasterry.	51				7 10	
02129	1				02121	
Howard Place, Dor., Public way, from 5	Howard			25 - 99, 26 - 100	12 9	
Avenue to approximately 205 feet northw	esterly.				7 10	
2	73				02121	
02125				102 - 128, 103 - 129	12 8	
Howard Street, Rox., Public way, fro	m 148				7 10	
Gerard Street to 134 Hampden Street.	8 37				02121	
02119	10			Hoyt Street, Dor., from 1246 Dorchester A to approximately 327 feet southeasterly.		
Howe Street, Dor., Public way, fro Hancock Street to Howe Terrace.	15			Public way, from 1246 Dorchester Aven approximately 327 feet southeasterly. *Private way, from the rear of 1246 Dorc		
	43 3			Avenue to approximately 46 feet southeaste	erly.	
02125				6	15 33	
*Howe Terrace, Dor., Private way opposite 45 Howe Street to southeasterly.				02125		
11	43			Hubbard Street, W.R., Public way, from		
02125	-			Chestnut Avenue to 207 Lamartine Street.	19	

Street	WdPrec	Dist PWD Zip	Street	Wd	Prec	Dist PWD	Zip
	46				7		
02130	2				10)2119		
Hubbardston Road, Dor., Public way, from Savin Hill Avenue to approximately 396 southwesterly.				43 - 67	12 5 7 10 02119		
3 02125	3			69 - 79	12		
Huckins Street, Rox., Public way, from 30 Hill Avenue to opposite 14 Dennis Street. Odd	Blue 8				7 10 02119		
Odd	5 7 3			81 - 153A, 98 - 160	12 2 7		
0. Even	2119 8			155 - 209	10 02121 12		
	7 7 3			133 207	8 7 10		
Hudson Street, B.P., Public way, from 67 B Street to opposite 249 Harrison Avenue.	2119 each 3			162 - 224, 211 - 249)2121 12 9		
02111	82 1				7 10 02121		
Hulbert Street, Rox., Public way, from Regent Street to 113 Regent Street.	9 57			226 - 294, 257 - 293	12 7 7 10		
02119	10			()2121		
Hull Street, B.P., Public way, from Commercial Street to 178 Salem Street. 1 - 73, 2 - 54	600 3 2 1 1			Humboldt Court, Rox., Public way, opposite 65 Humboldt Avenue to approxim 215 feet southeasterly and northeasterly.			
58 - 80	2113 3 3 1 1 2113			Humboldt Place, S.B., Private way, opposite 542 Dorchester Avenue southwesterly.	from to 7 62 5		
Hull Street Court, B.P., Private way, from 4 Street to southwesterly.				02127 Humes Road, Dor., Public way, from Ashmont Street to 50 Nahant Avenue.	495 16		
02113	21 1			02122	93 7		
*Humarock Way, H.P., Private way, from Wood Avenue to northeasterly.	220 18 65 8			*Hummingbird Lane, W.R., Private way, West Main Street to northwest of Lark Driv			
02136				02124	•		
Humboldt Avenue, Rox., Public way, from Seaver Street to 132 Walnut Avenue. 1 - 41, 2 - 36	12 3			Humphreys Place, Dor., Public way, from Humphreys Street to approximately 350 northwesterly.	feet 7 10		
	7 10 2119			7 02125	3		
38 - 90	12 6			Humphreys Street, Dor., Public way, opposite 693 Dudley Street to 83 East Co Street.			

Street	WdPrec	Dist PWD Zip	Street	Wd	Prec Dist PWD	Zip
	10				10	
7	3				02115	
02125				690 - 782, 727 - 779	10	
Hunnewell Avenue, Bri., from 14 C					8	
Street to the Boston and Newton Bound Public way, from 14 Champney Street					10	
Burton Street.	01 10 27			783 - 929, 784 - 834	02115 10	
*Private way, from 32 Burton Stree	t to the			783 - 929, 784 - 834	4	
Boston and Newton Boundary Line.	22				8	
0	13				10 02115	
9 02135	4			836 - 926	10	
	. noor 15				8	
Hunter Street, Chsn., Public way, from Bunker Hill Street to Vine Street					8	
Decatur Street and Moulton Street.	2				10 02115	
	21					
02129	1			Huntington Avenue, H.P., Public way, fr Collins Street to between 961 and 977 Street.		
*Hunter Street, W.R., Private way,	from 36			216 - 396, 219 - 387	18	
Florian Street to 370 Hyde Park Avenue	. 19				8	
	12				5	
6 02131	2				10 02136	
	1:			404 - 500, 405 - 495	18	
Huntington Avenue, B.P., Rox., Pub from 230 Dartmouth Street to the Bo					15	
Brookline Boundary Line.	ston unu				5 10	
1 - 53, 2 - 144	4				02136	
	2 2			Huntington Road, Bri., Private way,	from	
	1			opposite 5 Glenley Terrace to the Bosto		
	02116			Newton Bounday Line.	22	
55 - 149	4				49 4	
	2 2			02135	4	
	1			Huntoon Street, Dor., from 18 Medway St	reet to	
150 242 151 245	02199			northeast of 40 Butler Street.	rect to	
150 - 242, 151 - 245	4 5 7			Public way, from 18 Medway Street to 43 Street.	Butler	
	1/10			*Private way, from 40 Butler Stre	eet to	
	02115			northeasterly.	17	
244 - 370, 247 - 369	4 8			3	13 7	
	7			02124	/	
	10			Hurd's Lane, Chsn., Public way, fro	m 20	
207 505 407 577	02115			Harvard Square to 58 Main Street.	2	
387 - 505, 406 - 576	4 9			1	11	
	7			02120	1	
	10			02129		
511 - 721, 584 - 634	02115 4			Hurlcroft Avenue, Dor., Public way, from Dorchester Avenue to approximately 28		
311 721, 304 034	10			northwesterly.	17	
	8				43	
	10 02115			02124	7	
636 - 672	10			02124		
	1			Huron Circle, Dor., Public way, from		
	8			Gallivan Boulevard to 372 Gallivan Boule	vard. 16	
	10 02115			11	37	
682	10					
	2			02124		
	8					

Street	WdPrec	Dist PWD Zip	Street	Wd	Prec Dist PWD Zip
Huron Path, Dor., Public way, from opp Huron Circle, running parallel w M.B.T.A. Railroad to 27 Beale Street.				2 - 36	11 8 6 2
3 02124	7			303 - 335, 306 - 336	02130 19 12
Hutchings Street, Rox., Public way, fron Hill Avenue to 250 Harold Street. 1 - 107, 2 - 10	199 Elm 12 7 7 10			337 - 439, 338 - 410	6 2 02130 19 12
109 - 137, 112 - 134	02121 12 9 7 10 02121			416 - 604, 441 - 593	6 2 02131 18 7 5
Hutchinson Street, Dor., from 329 Boulevard to approximately 139 feet s of 36 Brookvale Street. Public way, from 329 Gallivan Bouleva	Gallivan southeast			597 - 749, 610 - 748	2 02131 18 8 5
Brookvale Street. *Private way, from 36 Brookvale Sapproximately 139 feet southeasterly.	Street to 16 11 7			750 - 873, 752 - 872	8 02131 18 8 5
02124				875 - 1103, 878 - 1104	02136 18 14 5 8
				1110 - 1234, 1111 - 1265	02136 18 13 5 8
				1236 - 1772, 1269 - 1743	02136 18 18 5 8
Hyde Park Avenue, H.P., W.R., Public w 3724 Washington Street at Tower Sapproximately 290 feet southwest Millstone Road. Note; the portion of Hyde Park Aven Milton Street to Wolcott Square, is u care, control and custody of the D.C.R. 1 - 299, 38 - 300	Street to of 25 ue, from			1751 - 1939, 1784 - 1940	02136 18 20 5 8 02136
	02130				

Street

1 - 69, 2 - 102

101 - 149, 104 - 146

151 - 225, 154 - 212

81 - 95

Street.

Norton Street

access only.

Ringer Playground.

17 - 49

685 Veterans of Foreign Wars Parkway to the

1 - 7, 2 - 42

10 Norton Street to 15 Olney Street.

Street	WdPrec	Dist PWD Zip	Street	Wd	Prec Dist PWI) Zip
	24 3			02210	5	
02125	3			Iroquois Street, Rox., Public way, fro	om 149	
Iona Street, W.R., Public way, from 106 Street to 330 Belgrade Avenue.	Beech 20 85 6			Calumet Street at Judge Street to Sacher at Waymount Street opposite Wait between Hillside Street and Parker Hill A	m Street Street	
02131	Ü			1 - 79, 2 - 70	5	
Iowa Street, Dor., Public way, from 116 Street to 109 Westville Street.	15 54			80 - 88, 81 - 87	8 10 02120 10	
02124	3				4 8	
*Ipswich Place, E.B., Private way, fro Everett Street to southwesterly.	m 223				10 02120	
	11 9			Irving Street, B.P., Public way, fro Cambridge Street to 45 Myrtle Street.		
02128				Odd	5 4 8	
Ipswich Street, B.P., Rox., Public way	y from				02114	
1091 Boylston Street to 1249 Boylston St 2 - 30	reet.			Even	3 6 1	
	10 8 10				1 02114	
105 - 203, 134 - 160	02215 5 2 8 10			Irving W. Adams Park, W.R., boun Poplar Street, South Street and Was Street.		
	02215			02131		
Irena Road, Dor., Public way, from betwee and 1001 Adams Street to approximate feet northwesterly.	ely 160 16 11			*Irwin Avenue, H.P., Private way, f. Farrar Avenue to Ruskin Road.	75 18 85 8	
3 02124	7			02136	o .	
Irene Lowney Lane, H.P., Public way, from Hyde Park Avenue to approximately 1 northeasterly.				Irwin Avenue, Rox., Public way, from 10 Hill Avenue to approximately 31 northwesterly.	15 feet 12 47	
Ouu	13			02119	3	
Even	5 8 02136 18			Isabella Street, B.P., Public way, fro Arlington Street to 200 Columbus Avenu	ie. 5 12	
	18 5			02116	1	
	8 02136			Island Street, Rox., Public way, from Massachusetts Avenue to Reading Street.		
Irma Street, Dor., Public way, from Callender Street to 195 Woodrow Avenue.	n 186 14 12			1 - 63, 2 - 74	8 3 7	
4	7				10	
02124				65 - 155, 76 - 154	02119 8	
*Iron Street, S.B., Private way, from A between Mt. Washington Way and R					6 7	
Street to Medallion Avenue.	6				10 02119	

Street	WdPrec Dist PWD Zip Street	Wd Prec Dist PWD Zip
Island View Place, Dor., Private way, Point Drive to Peninsula Place.	From North 13 33 5	5 7 02126
02125 Islington Street, Bri., Public way, from 20 Armington Street to 254 Brighton 2	m opposite Avenue. 21 69	*Ivanhoe Street, B.P., Private way, from 46 Upton Street to 111 West Dedham Street. 9 14 02118
02134 Islington Terrace, Bri., Private v opposite 26 Armington Street to north	2 -	Ivory Street, W.R., Public way, from 20 Dent Street to opposite 92 Temple Street. 20 13 6 02132
02134 Itasca Street, Dor., Public way, Cummins Highway to 78 Mattapan St 1 - 173, 2 - 174	from 682	*Ivy Lane, Bri., Private way, from North Harvard Street to South Campus Drive. 22 19 4 02134

Wd

Arborway to 55 Jamaica Street.

Jamaica Place to southwesterly.

Note: there is a branch to Jamaica Place, from 1

96

3

6

2

V	17	a
	•	u

Street	wuitec	Dist I WD Zip	Street	YY U	1160
*Jamaicaway Court, W.R., Private way, between 434 and 476 Jamaicaway to oppos Lakeville Road.				James J. Storrow Memorial Drive, B.P., fi David G. Mugar Way to Soldiers Field Road r University Road. Note; this is a park road, under the care, con and custody of the D.C.R. 5/21	near
*James Street, W.R., Private way, from bet 427 and 495 Cummins Highway between Calvary Road and Pleasantview Street southwesterly.	n Mt.				
Note; this street, is an entrance to Oak				02127	
02131	18 8 5 2			southeasterly.	feet 18 1 4
				02126	7
				Enterprise Street to Frontage Road at Southeast Expressway.	the 7 8 2 3
				02125	_
					106 8 5 7 10
				02119	10
					7 3 2 5
				02127	3
					6 6 2 5
				02127	
				02121	3
				Jeffers Street, W.R., Public way, from 25 Alph Road to 2 Bateman Street.	neus 18 22
					8
					m 3 2 4 1 1
				02129	•
				Jefferson Street , B.P., Public way, from 8 Faye Street to opposite 350 Tremont Street at Cha Street South.	

Wd

*Jeffrey Street, B.P., Private way, from opposite 79 East Canton Street to near 75 East Dedham 1 2

02118

Jeffries Street, E.B., Public way, from 300 Marginal Street to 389 Maverick Street. 1

1 1 9

1

02128

02116

Jenkins Street, S.B., Public way, from 326 Dorchester Street to 287 Old Colony Avenue. 6 2 5

02127

Jennett Avenue, W.R., Public way, from 533 La Grange Street to opposite 76 Potomac Street. 20 12 6 02132

*Jenton Way, B.P., Private way, from 55 3 Batterymarch Street to 274 Franklin Street. 6 1

02110

Jerome Street, Dor., Public way, from opposite 26 Everett Avenue to 26 Hancock Street.

1 - 11, 2 - 2613 5 7 3 02125 13 - 27 13 6 3 3 02125

Jersey Street, B.P., Public way, from opposite 65 Brookline Avenue to 95 Park Drive. 5 28 1

02215

Jerusalem Place, B.P., Private way, from 112 Salem Street to southwesterly. 3 4 1 1

02113

Jeshurun Street, W.R., from opposite 321 Grove Street to southeasterly.

Public way, from opposite 321 Grove Street to approximately 646 feet northeasterly.

*Private way, from the end of the public way to southeasterly. 3 6 6

1.1

Street	WdP
Charlestown) to its connection with the Ger Casimir Pulaski Skyway in the vicinity Massachusetts Avenue and Southampton St also with a connection north of Causeway S to David G. Mugar Way and another connection the vicinity of City Square (in Charlesto to the Tobin Bridge. Note; portions of the John F. Fitzge Expressway are surface roads, from Chardon Street to High Street and from Sun Street to Kneeland Street. Note; this expressway, is under the care, co and custody of the MassDOT.	y of reet, treet ction own) erald New nmer
John F. Gilmore Bridge, from Austin Streethe City of Boston) to Monsignor McC Highway (in the City of Cambridge). Note; this bridge, is under the care, control	erath and
custody of the D.C.R.	2

02129

John F. Lindsay Square, B.P., at the junction of Causeway Street, Lomasney Way, Merrimac Street and Staniford Street 3 6 1 1 02114

John T. Marr Bridge, Dor., from 120 Savin Hill Avenue near Sydney Street to 126 Savin Hill Avenue near Hubbardston Road. Note; this bridge, is under the care, control and

custody of the MassDOT. 13 10 3 02125

Johnny Court, B.P., Public way, from 219 Harrison Avenue to Maple Place. 3 8 2 1

02111

Johnray Road, H.P., Private way, from 713 River Street to northwesterly. 5 5 8

02126

*Johnson Avenue, Rox., Private way, from opposite 8 Buckley Avenue to 306 Centre Street.

10 6 10 02130

Johnson Square, B.P.

Note; see Francis B. Johnson Square.

Johnson Street, W.R., Public way, from 67 Baker Street to 85 Baker Street.

Note; there is a branch to Johnson Street, from 20 56 Johnson Street to Miami Avenue. 16 6 02132

Johnson Terrace, Dor., Public way, from 40 Woodrow Avenue to approximately 186 feet

10	4
4 7 02124	
Johnston Road, Dor., Public way, from 1089 Blue Hill Avenue to 492 Harvard Street. 14	4
4 02124 7	
Johnswood Footway, W.R., Public way, from opposite 44 Johnswood Road at the rear of 144 Cummins Highway to 7 Sherwood Street.	4 9
5 02131	
Johnswood Road, W.R., Public way, from 1- Prospect Avenue to 14 Prospect Avenue.	9
5 02131	,
Joiner Street, Chsn., Public way, from opposite 75 Constitution Road to 23 Park Street.	2
02129	•
Jones Avenue, Dor., Public way, from 27 Ballon	u
Avenue to 16 Mascot Street. 1 - 31	
10	0
	4 7
02124	
2 - 54, 33 - 35	4 4
1:	4
	4 3 4 7
0212-	4 3 4 7 4
Jones Avenue Footway, Dor., Public way, from	4 3 4 7 4
0212-	4 3 4 7 4 n
Jones Avenue Footway, Dor., Public way, from 28 Ballou Avenue to 197 Norfolk Street. From Ballou Avenue to the M.B.T.A Railroad.	4 7 4 1 1 4
Jones Avenue Footway, Dor., Public way, from 28 Ballou Avenue to 197 Norfolk Street. From Ballou Avenue to the M.B.T.A Railroad. 12 From Norfolk Street to the M.B.T.A Railroad. 13	4 3 4 7 4 1 1 7 4 7 7 7
Jones Avenue Footway, Dor., Public way, from 28 Ballou Avenue to 197 Norfolk Street. From Ballou Avenue to the M.B.T.A Railroad. 1. 02122 From Norfolk Street to the M.B.T.A Railroad. 1. 1. 1. 1. 1. 1. 1. 1. 1. 1. 1. 1. 1. 1	4 3 4 7 4 4 7 4 7
Jones Avenue Footway, Dor., Public way, from 28 Ballou Avenue to 197 Norfolk Street. From Ballou Avenue to the M.B.T.A Railroad. 1. 02122 From Norfolk Street to the M.B.T.A Railroad. 1. 1. 1. 1. 1. 1. 1. 1. 1. 1. 1. 1. 1. 1	4 3 4 7 4 1 7 4 7 7 4 7
Jones Avenue Footway, Dor., Public way, from 28 Ballou Avenue to 197 Norfolk Street. From Ballou Avenue to the M.B.T.A Railroad. 11. 602124 From Norfolk Street to the M.B.T.A Railroad. 12. Jordan Road, Bri., Public way, from 249 Core. Road to the Boston and Brookline Boundary Line.	43474 n4347477474 yy1
Jones Avenue Footway, Dor., Public way, from 28 Ballou Avenue to 197 Norfolk Street. From Ballou Avenue to the M.B.T.A Railroad. 11. 602124 From Norfolk Street to the M.B.T.A Railroad. 12. Jordan Road, Bri., Public way, from 249 Core. Road to the Boston and Brookline Boundary Line.	43474 n4347477474 yy1
Jones Avenue Footway, Dor., Public way, from 28 Ballou Avenue to 197 Norfolk Street. From Ballou Avenue to the M.B.T.A Railroad. 11. 602124 From Norfolk Street to the M.B.T.A Railroad. 12. Jordan Road, Bri., Public way, from 249 Core; Road to the Boston and Brookline Boundary Line.	434774 4334774 774474 900 600

., -
3
8
1
02108
8 - 24, 9 - 25
3
8
1
02114
32 - 90, 33 - 91
6
8
1
02114
02114
Joyce Road, H.P., Public way, from near 48
George Street to opposite 247 Wood Avenue. 18
6 5

5.7

	Street	WdPrec	Dist PWD Zip	Street	Wd	Prec Dist PWD	Zip
9 02135		4					
*Justinian	Way, Bri., Private way, from	n 115					
	treet to Telford Street.						
1 - 10	1	22					
		2					
		9					
		4					
		02135					
11 - 2	0	22					
		5					
		9					
		4					
		02135					

```
WdPrec Dist PWD Zip Street
                   Street
K Street, S.B., Public way, from 1612
Columbia Road to Power House Street.
                                                                                     10
      1 - 247, 2 - 246
                                                                                     02121
                                          5
                                          2
                                          5
                                     02127
      258 - 308, 267 - 305
                                          6
                                                                                     20
                                          6
                                                                                     20
                                          2
                                                                                     6
                                          5
                                                                                     6
                                      02127
                                                                                     02132
     311 - 383, 312 - 384
                                          2
                                          2
                                          5
                                      02127
     389 - 417, 390 - 410
                                          7
                                                                                     3
                                                                                     2
                                          2
                                                                                     1
                                          5
                                     02127
                                                                                     02114
*K Street Place, S.B., Private way, from 210
 K Street to easterly.
                                                                                     12
 6
                                                                                     1
 5
                                                                                     7
 2
                                                                                     10
 5
                                                                                     02119
 02127
*Kalada Park, Rox., Private way, from 30
 Holborn Street to northeasterly.
 12
                                                                                     8
 6
                                                                                     3
 10
                                                                                     10
                                                                                     02119
Kane Street, Dor., Public way, from 51
 Bellevue Street to 52 Stanley Street.
 15
                                                                                     22
 1
                                                                                     12
 3
                                                                                     9
 3
                                                                                     4
                                                                                     02135
Kardon Road, H.P., Public way, from opposite
 5 Dietz Road to approximately 300 feet
 southeasterly.
                                                                                     20
 18
                                                                                     17
 19
                                                                                     6
 5
                                                                                     6
 8
                                                                                     02132
 02136
Karski Way, S.B.
 Note; see Jan Karski Way.
Kavanaugh Way, Rox., Public way, from 9
 Holborn Street to approximately 138 feet
 southwesterly.
```

```
Keane Road, W.R., Public way, from 335
Corey Street to opposite 670 Veterans of
Foreign Wars Parkway.
Keany Square, B.P., at the junction of
Causeway Street, Endicott Street and North
 Washington Street.
Kearsarge Avenue, Rox., Public way, from 90
 Warren Street to 20 Winthrop Street.
Keegan St. Rox., Public way, from 121
Hampden Street to approximately 590 feet
northwest of 10 Adams Street.
Keenan Road, Bri., Public way, from 265
Market Street to 32 Ryan Road.
Keith Street, W.R., Public way, from 447
Baker Street to 672 La Grange Street.
Kelly Square, E.B.
Note; see William C. Kelly Square.
Kelley Court, Bri., Public way, from 474
Western Avenue to approximately 270 feet
southeasterly.
22
 5
 9
```

Prec Dist PWD Zip

*Kelley Court, Chsn., Private way, from 10 Hill Street to 340 Medford Street.

Kelton Street, Bri., Public way, from 1426 Commonwealth Avenue to the Boston and Brookline Boundary Line.

141 - 165, 148 - 178

9

4

02134

184 - 264, 193 - 263

21

8

9

4

02134

*Kemble Place, S.B., Private way, from 11 P Street to westerly.

Kemble Street, Rox., Public way, from Gerard Street between Farnham Street and Norfolk Avenue to 100 Magazine Street.

66 - 110, 67 - 111 8 6 7 10 02119

Kemp Street, S.B., Public way, from 690 Dorchester Avenue to Monsignor Dennis F. O'Callaghan Way.

Odd 7
8
2
5
02127
Even 7
2
5
02127

Kempton Street, Rox., Private way, from 44 Fenwood Road to Mission Park Drive.

Kenberma Road, Dor., Public way, from 7 Elwyn Road to 443 Washington Street.

Kendall Street, B.P., Public way, from Shawmut Avenue between Hammond Street and Lenox Street to Lenox Street near Tremont Street.

Wd

Kenilworth Street, Rox., Public way, from 27 Dudley Street to 69 Dudley Street.

Kenmare Road, Dor., Public way, from 478 Gallivan Boulevard to 236 Minot Street.

Kenmore Square, B.P., at the junction of Beacon Street and Commonwealth Avenue.

Kenmore Street, B.P., Public way, from 496 Commonwealth Avenue to 545 Newbury Street

Kennebec Street, Dor., H.P., from near and opposite 59 Currier Street to 69 Mariposa Street.

Public way, from 69 Mariposa Street to 615 Cummins Highway.

*Private way, from 610 Cummins Highway to approximately 200 feet northeast of Canaan Street and after an interval, from a point approximately 548 feet southwest of Currier Street to near and opposite 59 Currier Street.

1 - 81, 2 - 80

6 6

10

8

8

2

12 3

7

10

Jr. Boulevard.

Note; this street, for vehicular traffic only,

does not pass through to Martin Luther King

Keswick Street, B.P., Public way, from 909

Beacon Street to opposite 18 Medfield Street.

Prec Dist PWD Zip

```
WdPrec Dist PWD Zip
                   Street
                                                                    Street
 21
 1
 8
 02215
Kevin Road, Dor., Public way, from 78
 Sumner Street to approximately 170 feet
 easterly.
 13
 6
 3
 3
 02125
Keyes Street Place, W.R., Private way, from
 near 26 Rossmore Road, running parallel with
 Meehan Street to northeasterly.
 11
 8
 6
 2
 02130
Keystone Street, W.R., Public way, from 43
 Fairlane Road to 36 Glenhaven Road.
      1 - 77, 2 - 78
                                          20
                                          16
                                           6
                                           6
                                      02132
      82 - 138, 83 - 137
                                          20
                                          15
                                           6
                                           6
                                      02132
Kiernan Road, W.R., from 25 Furbush Road
 to 785 Veterans of Foreign Wars Parkway.
Public way, from 785 Veterans of Foreign Wars
 Parkway to approximately 270 feet northwest
 of 81 Brook Farm Road.
*Private way, from the end of the public way
 to 25 Furbush Road.
 20
 17
 6
 6
Kilby Place, B.P., Public way, from 44 Kilby
 Street to approximately 63 feet northeasterly.
 6
 1
 1
```

Kilby Street, B.P., Public way, from near 100

Milk Street to 67 State Street.

6

1

1

02109

```
Wd
Kilmarnock Street, B.P., Public way, from
 148 Brookline Avenue to 151 Park Drive.
     Odd
                                          1
                                          8
                                         10
                                     02215
     Even
                                          5
                                          2
                                          8
                                         10
                                     02215
Kilmer Road, W.R.
 Note; see Joyce Kilmer Road.
Kilsyth Road, Bri., Public way, from 16
 Lanark Road to the Boston and Brookline
 Boundary Line.
     71 - 115, 74 - 158
                                         21
                                         12
                                          9
                                          4
                                     02146
     123 - 161
                                         21
                                         14
                                          9
                                          4
                                     02146
Kilsyth Terrace, Bri., Public way, from 143
 Kilsyth Road to approximately 269 feet
 southwesterly.
 21
 14
 9
 4
 02146
Kimball Street, Dor., Public way, from 1358
 Dorchester Avenue to 111 Freeport Street.
 6
 3
 3
 02122
Kineo Street, Dor., Private way, from 197
 Magnolia Street to 6 Mascoma Street.
 1
 4
 3
 02121
King Square, Dor., at the junction of Adams
 Street and Neponset Avenue.
 16
 1
 3
 7
 02122
King Street, Dor., Public way, from between
```

1688 and 1712 Dorchester Avenue to 119

Neponset Avenue.

1 - 67, 2 - 60	16
	4
	3
	7
	02122
62 - 134, 71 - 173	16
	5
	3
	7
	02122

King Street, Rox., Public way, from 1 Malcolm X Boulevard to 227 Roxbury Street.

*Kingbird Road, W.R., Private way, from American Legion Highway to Sandpiper Lane.

Kingsboro Park, W.R., Public way, from 488 Centre Street to approximately 528 feet southeasterly.

Kingsdale Street, Dor., Public way, from between 9 and 37 Standish Street to 92 Wales Street.

1 - 29, 2 - 24 14 2 4 3 30 - 86, 31 - 89 14 3 02124 3 02124

Kingsland Road, W.R., Public way, from 96 Lasell Street to 840 Veterans of Foreign Wars Parkway.

Kingsley Street, Bri., Public way, from 222 North Harvard Street to 25 Travis Street.

 Kingston Street, B.P., Public way, from opposite 27 Edinboro Street to 79 Summer Street.

Kinross Road, Bri., Public way, from 1762 Commonwealth Avenue to 96 Sutherland

Kinsale Lane, H.P., Public way, from opposite 143 Milton Avenue to approximately 318 feet northeasterly.

Kirk Street, W.R., Public way, from opposite 70 Crest Street to 25 Montview Street.

Kirkwood Road, Bri., Public way, from 225 Chestnut Hill Avenue to 272 Foster Street.

Kittredge Court, W.R., Public way, from 196 Kittredge Street to approximately 220 feet southeasterly.

 ${\bf Kittredge\ Park,\ Rox.}$

Note; see Alvah Kittredge Park.

Kittredge Street, W.R., Public way, from 444 Beech Street to 4278 Washington Street.

```
6
02131
```

*Kittredge Terrace, W.R., Private way, from 11 Kittredge Street to westerly.

18 10

Knapp Street, B.P., Public way, from 15 Beach Street to 18 Kneeland Street.

Note; there is a branch to Knapp Street, from 29 Knapp Street to 83 Harrison Avenue.

Kneeland Street, B.P., Public way, from 769 Atlantic Avenue to 702 Washington Street.

Knight Street, H.P., Private way, from opposite 37 Readville Street to near 1600 River Street.

Knoll Street, W.R., Public way, from 1420 Centre Street to 60 Walter Street.

20 4 5 6 02131 2 - 118, 57 - 95 20 1 5 6 02131

*Knowles Street, Bri., Private way, from 4 Lake Street to southwesterly.

Knowlton Street, S.B., Public way, from 260 East Eighth Street to 25 Telegraph Street.

```
5
2
5
02127
```

Knox Street, B.P., Public way, from 20 Church Street to approximately 133 feet southwesterly.

Wd

Kosciuszko Circle, Dor., at the junction of Columbia Road, William J. Day Boulevard and William T. Morrissey Boulevard.

Kovey Court, H.P., Public way, from opposite 11 Kovey Road to approximately 145 feet northeasterly.

Kovey Road, H.P., Public way, from 29 Raldne Road to approximately 940 feet northeasterly and southeasterly.

*Kreson Terrace, Chsn., Private way, from 18 Park Street to northwesterly.

Kristin Court, H.P., Public way, from 6 Dodge Road to approximately 155 feet southwesterly.

Street	WdPrec	Dist PWD Zip	Street	Wd	Prec Dist PWD 2	Zip
L Street, S.B., Public way, from 1662 Road to between 687 and 701 E				1 - 235, 2 - 198	20 10	
Street. 20 - 88	6				6 6	
20 00	7				02132	
	2			200 - 246	20	
	5 02127				5 6	
35 - 81	6				6	
	5				02132	
	2 5			237 - 397, 250 - 396	20 14	
	02127				6	
83 - 131, 92 - 170	6				6	
	6			400 420 410 442	02132	
	2 5			409 - 439, 410 - 442	20 5	
	02127				6	
139 - 233	7				6	
	2 2			453 - 481, 458 - 548	02132 20	
	5			433 - 401, 430 - 340	13	
	02127				6	
172 - 244, 237 - 251	7				6	
	1 2			487 - 643, 554 - 632	02132 20	
	5			107 013,331 032	12	
	02127				6	
Laban Pratt Road, Dor., Public wa	y, from 32				6 02132	
Boutwell Street to 76 Westglow Stree				640 - 776, 651 - 913	20	
	73 7			,	17	
02122	/				6 6	
La Fayette Avenue, B.P., Public way	from 185				02132	
Endicott Street to 138 Prince Street.	3			1100 - 1400	20	
	41				17	
02113	1				6 6	
	_				02167	
La Fayette Mall, B.P., on the Bostor running parallel with Tremont St				Lake Street, Bri., Public way,	from 2193	
Boylston Street to Park Street.	5			Commonwealth Avenue to 480		
3	38			Street.	22	
02111	1			1 - 219, 2 - 174	22 8	
					9	
Lafield Street, Dor., Public way, from					4	
Street to 41 Dix Street.	16 43			180 - 260, 223 - 261	02135 22	
	7			100 200, 223 201	10	
02122					9	
*La Grange Place, Rox., Private	way, from				4 02135	
opposite 30 Blue Hill Avenue to north				St. John's Seminary.	22	
	87				8	
	71				9	
02119					4 02135	
La Grange Street, B.P., Public way				*Lake Shore Court, Bri., Private w	ay from 204	
Tremont Street to 681 Washington Str				Lake Shore Road to approximate		
	82 1			northwesterly.	22	
02116	1				89	
La Grange Street, W.R., Public way	from near			02135	4	
4765 Washington Street to the B						

Newton Boundary Line.

Street	WdPrec	Dis
Lake Shore Road, Bri., from 150 Kenrick S to 138 Lake Street.	Street	
Public way, from 138 Lake Street approximately 1,245 feet southwesterly.		
*Private way, from the end of the public way	-	
150 Kenrick Street.	22 89	
	89 4	
02135		
*Lake Shore Terrace, Bri., Private way,		
144 Lake Shore Road to approximately 260		
southwesterly.	22 89	
	4	
02135		
*Lakeside Avenue, H.P., Private way, from	n 82	
Sprague Street to the Boston and Dec	lham	
Boundary Line.	18	
5	20 8	
02136	o	
Lakeville Road, W.R., Public way, from	n 30	
Beaufort Road to opposite 572 Centre Stree	t. 19	
	56	
02130	2	
Lamartine Place, W.R., Public way, from	266	
Lamartine Street to Lawndale Terrace.	19	
	66 2	
02130	2	
Lamartine Street, Rox., W.R., Public way,		
Heath Street opposite Bromley Stree		
approximately 700 feet southerly and then an intervale, from 270 Centre Street to 92 C		
Street.		
1 - 107, 2 - 206	10 7	
	7	
	2	
112 - 252, 113 - 291	2130 19	
112 - 232, 113 - 271	4	
	6	
^	2120	
252 - 340, 297 - 339	2130 19	
232 370, 271 - 337	6	
	6	
^	2120	
	2130	
*Lamartine Terrace, W.R., Private way,		
269 Lamartine Street to northwesterly.	19	

02130

46

```
Lambert Avenue, Rox., Public way, from 73
 Cedar Street to Kenilworth Street at 27 Dudley
 Street.
      1 - 45, 2 - 90
                                            5
                                            7
                                           10
                                        02119
     55 - 73
                                           11
                                            2
                                            7
                                           10
                                        02119
Lambert Street, Rox., Public way, from 36
 Highland Street to 27 Lambert Avenue.
                                           57
                                           10
 02119
Lamson Court, E.B., Public way, from 16
 Lamson Street to approximately 180 feet
 northwesterly.
                                           11
                                           9
 02128
Lamson Street, E.B., Public way, from 307
 Maverick Street to opposite 199 Webster Street.
     1 - 75, 2 - 26
                                            9
                                        02128
     32 - 80
                                            2
                                            1
                                            9
                                       02128
Lanark Road, Bri., Public way, from 30 Kinross
 Road to the Boston and Brookline Boundary
      1 - 15, 2 - 14, in the Town of Brookline.
      16 - 64, 19 - 85
                                           21
                                           12
                                            9
                                            4
                                       02146
     80 - 84
                                           21
                                           14
                                            9
                                            4
                                        02146
     86 - 128, 97 - 127
                                           21
                                           13
                                            9
                                            4
                                       02146
Lancaster Street, B.P., Public way, from 59
 Causeway Street to near 107 Merrimac Street. 3
                                           61
                                           1
 02114
Landing Street, E.B., Public way, from Border
 Street between Maverick Street and Sumner
 Street to Liverpool Street between Maverick
 Street and Sumner Street.
```

Street	WdPrec	Dist PWD Zip	Street	Wd	Prec Dist PWD	Zip
	41 9			02135	4	
02128				Lansdowne Street, B.P., Public way, from	62	
Landor Road, Dor., Public way, from 120	6 Blue			Brookline Avenue to 145 Ipswich Street.	5	
Hill Avenue to 15 Leston Street.	14			-	28	
	54 7			02215	10	
02126	,				•.	
Lands Court, B.P., Private way, from ne	ar 227			Lantern Lane, W.R., Public way, from oppose 234 Weld Street to approximately 275 f		
North Street to southeasterly.	3			northeasterly.	20	
	11				66	
02113	1			02131	6	
	110				1.	
Landseer Street, W.R., Public way, fro Bellevue Street to 2048 Centre Street.	m 119 20			Park Avenue to approximately 185		
Benevice Street to 20 to confire Street.	14			northwesterly at the M.B.T.A. Railroad.	19	
6	6				12	
02132				6 02131	2	
Landseer Terrace, W.R., Public way, fro					• 1	
Landseer Street to approximately 13 southwesterly.	3 feet 20			Larch Street, Bri., Public way, from 79 Kenr Street to 19 South Crescent Circuit.	пск	
southwesterry.	14			1 - 17	22	
6	6				10	
02132					9 4	
Lane Park, Bri., Public way, from 249				02	135	
Street to 257 Foster Street.	22 89			2 - 82, 19 - 75	22	
	4				4 9	
02135					4	
*Lanesville Terrace, W.R., Private way	from			02	135	
opposite 22 Arboretum Road to				Larchmont Street, Dor., Public way, from	90	
Washington Street.	19 76			Greenbrier Street to 62 Waldeck Street. Odd	17	
	2			Odd	2	
02131					4	
*Langdon Place, B.P., Private way,	from			02	3 124	
opposite 220 North Street to southeasterly				Even	17	
	11				3	
02112	1				4 3	
02113				02	124	
Langdon Street, Rox., Public way, from o 457 Dudley Street to 173 Norfolk Avenue				Laredo Street, Dor., Public way, from		
1 - 43, 2 - 68	. 8			Devon Street to 120 Stanwood Street.	14	
	5				14	
	7 3			02121	3	
	02119					
45 - 85, 70 - 86	8			, , ,	rom	
	6 7			Hummingbird Lane to approximately 156 i westerly.	feet 14	
	3			westerry.	94	
	02119			00104	7	
Langford Park, Rox., Public way, fro	om 45			02124		
Copeland Street to approximately 20	3 feet			Lark Street, S.B., Public way, from 210 (
southeasterly.	12 47			Colony Avenue to near 10 Frederick Street after an interval, from 179 West Eighth Stree		
	10			184 West Ninth Street.	7	
02119					52	
Langley Road, Bri., Public way, from 14	Breck			02127	5	
Avenue to 530 Washington Street.	22			02127		
	79					

WdPrec Dist PWD Zip Street

Street

Wd

Prec Dist PWD Zip

between 200 and 214 Market Street to

Southeasterly:	Street	WdPrec	Dist PWD Zip	Street	Wd	Prec Dist PWD	Zip
California Cal	southeasterly.					ar 31	
Lawrence Street to 87 Dartmouth Street	02135	4				eet to	
Bedeleely Street to 87 Dartmouth Street. 1 - 27, 2 - 26 5 7 7 1 1 1 1 1 1 1 1	Lawrence Street, B.P., Public way,	from 62					
Commonwealth Avenue to 21 Wallingford Road, Dor., Public way, from 25 River Street to approximately 220 feet northeasterly. 1	Berkeley Street to 87 Dartmouth Street						
Commonweith Avenue to 21 Wallingford Road, Bri., Public way, from 24 Ledge-Mark Road, Dor., Public way, from 24 Lawton Street to approximately 220 feet northessierly. Commonweith Avenue to 21 Wallingford Road, Bri., Public way, from 23 Meadowbank Avenue to 21 Wallingford Road, Bri., Public way, from 22 Ledgewood Road, Bri., Public way, from 24 Ledgewood Road, Bri., Public way, from 24 Ledgewood Road, Dor., Public way, from 24 Ledge Mark Venue to 200 Street to approximately 200 feet northessierly. 18	1 - 27, 2 - 26						
Carrier Carr							
28 - 50, 29 - 49		-			Even	-	
Collaboration Street, Chsn., Public way, from Phipps	28 50 20 40						
*Ledge Way, W.R., Private way, from Blue Ledge Road to East Boundary Road. 18 Lawrence Street, Chsn., Public way, from Phipps Street to West School Street and after an interval, from 26 Austin Street to 26 Union Street. 11 02129 *Lawson Place, E.B., Private way, from 305 Princeton Street to southeasterly. 10 1 9 02128 Lawton Street, I.P., Public way, from poposite 17 Colchester Street to approximately 212 feet southeasterly. 20 5 8 8 02136 Lawton Terrace, H.P., Public way, from 24 Lawton Street to upproximately 212 feet southeasterly. 20 5 8 8 02136 Lawton Terrace, H.P., Public way, from 24 Lawton Street to upproximately 218 feet anortheasterly. 28 8 8 02136 Leahaven Road, Dor., Public way, from 25 Meadowbank Avenue to Detween 260 and 280 feet 20 18 River Street. 19 Public way, from 25 Meadowbank Avenue to between 260 and 280 feet 20 18 Cepterwood Road, W.R., Public way, from 361 Corey Street to opposite 47 Cricket Lanen. 20 20 feet 30 fee	28 - 30, 29 - 49						
Lawrence Street, Chan, Public way, from Phipps Street to West School Street and after an interval, from 26 Austin Street to 26 Union Street.)2125	
Leavrence Street, Chsn., Public way, from Phipps Street to West School Street and after an interval, from 26 Austin Street to 26 Union Street. 11		_			*Ledge Way WR Private way from	Blue	
Street to West School Street and after an interval, from 26 Austin Street to 26 Union Street. 1							
Street							
Street						6	
Meadowbank Avenue to 296 River Street. 18 14 7 7		2					
*Lawson Place, E.B., Private way, from 305 Princeton Street to southeasterly. 1 1							
*Lawson Place, E.B., Private way, from 305 Princeton Street to southeasterly.	02129	1			ividado vodink rivende to 250 kiver street.		
Princeton Street to southeasterly.					22124	7	
1					02126		
Disciplinary Street 12	Princeton Street to southeasterly.						
Description Carrest Color Colo					Buchanan Road to 127 Weld Street.		
17 Colchester Street to approximately 612 feet southeasterly.	02128						
southeasterly. 18 20 5 02136 Lawton Terrace, H.P., Public way, from 24 Lawton Street to approximately 220 feet northeasterly. 18 02136 Leahaven Road, Dor., Public way, from 23 Meadowbank Avenue to between 260 and 280 River Street. 18 02126 Leahaven Road, Bri., Public way, from 1725 Commonwealth Avenue to 21 Wallingford Road. 1 - 9 21 Leamington Road, Bri., Public way, from 1725 Commonwealth Avenue to 21 Wallingford Road. 2 - 52, 11 - 67 21 3 9 02135 2 - 52, 11 - 67 21 4 02135 Lebanon Street, Dor., from 30 Magnolia Street 18 18 19 19 10 18 10 19 10 19 10 10 10 11 10 10 10 10 10 10 10 10 10					02131		
20					Ledge Hill Road, W.R., from 250 Spring S	Street	
South Street to approximately 20 feet northeasterly. 18	southeasterly.						
Lawton Terrace, H.P., Public way, from 24 Lawton Street to approximately 220 feet northeasterly.	5					ite 95	
Lawton Terrace, H.P., Public way, from 24	02136					/almut	
northeasterly.					-		
Delia Deli							
Ledgwood Road, W.R., Public way, from 361	normeasterry.					6	
Corey Street to opposite 47 Cricket Lanen. 20 20							
Leahaven Road, Dor., Public way, from 23 20 Meadowbank Avenue to between 260 and 280 6 River Street. 18 02126 14 Leamington Road, Bri., Public way, from 1725 2 Commonwealth Avenue to 21 Wallingford Road. 21 1 - 9 21 South Street at 4155 Washington Street to approximately 269 feet northwesterly. Odd 19 02135 11 2 - 52, 11 - 67 21 13 2 9 02131 Even 20 102135 5 Lebanon Street, Dor., from 30 Magnolia Street 2	02136						
River Street. 18 14 7 02126 Leamington Road, Bri., Public way, from 1725 Commonwealth Avenue to 21 Wallingford Road. 1 - 9 21 Lee Hill Road, W.R., Public way, from 675 South Street at 4155 Washington Street to approximately 269 feet northwesterly. Odd 19 02135 2 - 52, 11 - 67 2 1 3 9 02135 Lebanon Street, Dor., from 30 Magnolia Street	The state of the s				corey street to opposite 47 Cheket Lanen.		
14 7						6	
Avenue to 96 McBride Street. 11 96	River Street.				02132		
Commonwealth Avenue to 21 Wallingford Road, Bri., Public way, from 1725 Commonwealth Avenue to 21 Wallingford Road. 1 - 9							
Leamington Road, Bri., Public way, from 1725 2 Commonwealth Avenue to 21 Wallingford Road. 02130 1 - 9 21 Lee Hill Road, W.R., Public way, from 675 South Street at 4155 Washington Street to approximately 269 feet northwesterly. Odd 19 02135 11 2 - 52, 11 - 67 21 13 2 9 02131 4 Even 02131 Even 20 02135 5 Lebanon Street, Dor., from 30 Magnolia Street 2	02126				Avenue to 96 McBride Street.		
Road. 1 - 9 21 10 21 21 21 20 21 21 20 21 21 20 20 20 21 21 21 21 22 23 24 24 25 26 26 27 28 28 29 20 20 20 20 20 20 20 20 20 20 20 20 20							
Lee Hill Road, W.R., Public way, from 675 South Street at 4155 Washington Street to approximately 269 feet northwesterly. Odd 19 02135 11 2 - 52, 11 - 67 21 2		allingford			02130		
9 approximately 269 feet northwesterly. Odd 19 02135 11 2 - 52, 11 - 67 21 3 2 9 02131 4 Even 20 02135 Lebanon Street, Dor., from 30 Magnolia Street		21					
A						et to	
02135 11 2 - 52, 11 - 67 21 13 2 9 02131 4 Even 20 02135 2 Lebanon Street, Dor., from 30 Magnolia Street 2						19	
13 2 9 02131 4 Even 20 02135 2 5 Lebanon Street, Dor., from 30 Magnolia Street 2						11	
9 02131 4 Even 20 02135 2 Lebanon Street, Dor., from 30 Magnolia Street 2	2 - 52, 11 - 67						
4 Even 20 02135 2 Lebanon Street, Dor., from 30 Magnolia Street 2 Lebanon Street, Dor., from 30 Magnolia Street 2							
Lebanon Street, Dor., from 30 Magnolia Street						20	
Lebanon Street, Dor., from 30 Magnolia Street		02135					
4.370 77.40		olia Street					
	to the M.B.T.A. Railroad.						

Leeds Street, S.B., Public way, from 558 Dorchester Avenue to 51 Woodward Street. 7 62	*Lena Terrace, Dor., Private way, from a point approximately 155 feet southeast of 90 Lorna Road to northwest of 85 West Selden Street. 18
02127	14
Leedsville Street, Dor., Public way, from 124 Adams Street to 1331 Dorchester Avenue. 15 93	02126 Leniston Street, W.R., Public way, from 328 Beech Street to 165 Walworth Street at 266
02122	Cornell Street. 20 95
*Legends Way, B.P., Private way, from 80 Causeway Street to approximately 365 feet northwesterly.	02131 Lennoco Road, W.R., Public way, from 74
58 1 02114	Orchardhill Road to approximately 232 feet northeasterly.
	2
*Legion Place, W.R., Private way, from 907 Canterbury Street to approximately 228 feet	02130
northwest of 809 American Legion Highway. 18 75 2	*Lennon Court, S.B., Private way, from Columbia Road between Farragut Road and P Street to northerly.
02131	92
Leicester Street, Bri., Public way, from 385 Washington Street to approximately 613 feet	02127
northeast of 25 Arlington Street. 1 - 59, 2 - 80 22 3	Lenox Street, B.P., Public way, from near 892 Tremont Street to 1855 Washington Street. 9 37
9 4	02118
02135 63 - 125, 84 - 126 22 12 9	Lenoxdale Avenue, Dor., Public way, from 525 Gallivan Boulevard to Hill Top Street between Granite Avenue and Myrtlebank Avenue. 16
4 02135	3 7
Leighton Road, H.P., Public way, from 26 Alwin Street to 56 Dietz Road.	02124 Leo M. Birmingham Parkway, Bri., from North
5 02136	Beacon Street at 1850 Soldiers Field Road to near 530 Western Avenue. Note; this is a park road, under the care, control and custody of the D.C.R.
Leland Road, W.R., Public way, from a point approximately 86 feet southeast of 47 Crehore Road to the Boston and Brookline Boundary Line.	1 - 273, 130 - 274 22 12 9 4 02135
6	2 - 120 22
02167	5 9
*Leland Street, W.R., Private way, from 11 Wachusett Street to approximately 194 feet northwesterly and from 10 Wachusett Street to	4 02135
approximately 203 feet southeasterly. 19 76 2	*Leonard Court, Dor., Private way, from 45 Leonard Street to southeasterly. 15 83
02130	3
Leman Place, B.P., Private way, from 184 High Street to northwesterly. 3	02122 Leonard Place, S.B., Private way, from 799 East Fourth Street to southeasterly. 6
1	82
02110	02127

Street

Adams Street to 57 Clayton Street.

Street to 430 Geneva Avenue.

Street to 4011 Washington Street.

Walnut Avenue to northwesterly.

Street to 57 Dix Street. Odd

Centre Street to easterly.

15 Clifton Street to northeasterly.

Morton Street to 14 Woolson Street.

Even

Odd

Even

southwesterly.

Avenue to southeasterly.

Lewis Wharf, B.P., Private way, from 28 Atlantic

Street	WdPrec Di	ist PWD Zip	Street	Wd	Prec Dist PWD Zip
	11				9
02110	1			135 - 317, 198 - 306	02128 1
Lewiston Street, H.P., Public way, from 18 Frazer Street to 125 Safford Street.				·	9 1 9
1 - 39, 2 - 38	18 8				02128
	5 8 02136			Leyden Street, E.B., Public way, from Bennington Street to 115 Boardman Street	
42 - 108, 43 - 109	18 15			1 02128	9
	5 8 02136			Leyland Street, Dor., Public way, from Street to 11 East Cottage Street.	Burgess 8 57
*Lexington Avenue, Chsn., Private 126 Bunker Hill Street to 7 Concord A	venue. 2			02125	3
02129	41 1			Libbey Street, W.R., Public way, from 14 Keith Street to 261 Vermont Street.	opposite 20 17
*Lexington Avenue, E.B., Private way Lexington Street to southeasterly.	y, from 37			6 02132	6
Ç	71 9			*Liberty Drive, S.B., Private wa Courthouse Way to Marina Park Drive.	6
02128					12 5
Lexington Avenue, H.P., Public way, River Street to 89 Westminster Street.	18 15			02210	
5 02136	8			Liberty Mall, B.P., from opposite 24 Street (the Massachusetts State House Shaw Monument, passing thru the	e) at the Boston
*Lexington Place, E.B., Private way Lexington Street to southeasterly.	1			Common to the La Fayette Mall.	5 38 1
	71 9			02108	
02128	•			Liberty Place, S.B., Public way, from 7 Street to approximately 130 feet souther	asterly.
Lexington Square, E.B., at the juncti- Eagle Street, Lexington Street, Shelby					76 25
02128	9			02127	
Lexington Street, Chsn., Public v opposite 113 Bunker Hill Street Monument Square and 2 Tremont Street	et to 15			Liberty Square, B.P., at the jun- Batterymarch Street, Kilby Street an Street.	
	41 1			02109	1
02129	•				
Lexington Street, E.B., from 265 Botto 325 East Eagle Street. Public way, from 325 East Eagle Street.				*Lieutenant Pamela Donovan Roa Private way, from opposite 170 Wa Street to approximately 260 feet northe	shington
Meridian Street. *Private way, from 300 Meridian Street.	pat to 265			11	94
Border Street. 1 - 17	1			02135	
	6 1 9				
2 - 194, 19 - 131	02128 1 7 1			Life Street, Bri., from 155 North Beac to approximately 272 feet northeast of Street.	

	ĸ	y	•		
V	٧	ľ	u	l	

Public way, from 77 Guest Street to 155 North Beacon Street. *Private way, from 77 Guest Street to approximately 272 feet northeasterly. 22 59 4	Lincoln Street, Bri., Public way, from 259 Cambridge Street to opposite 83 Leo M. Birmingham Parkway. 1 - 203, 2 - 130 22 5
02135 Lila Road, W.R., Public way, from 19 Calvin Road to 73 Whitcomb Avenue. 19 26 2	140 - 360, 205 - 359 22 2 9 4
02130	02134
*Lilac Terrace, W.R., Private way, from 115 Kittredge Street to approximately 204 feet northwesterly. 18 10 5	Lincoln Street, Dor., Public way, from 265 Adams Street to 1492 Dorchester Avenue. 16 13 7
02131	Lincoln Street, H.P., Public way, from near 85
Lillian Street, E.B., Public way, from 144 Bayswater Street to 101 St. Andrew Road. 1 12 1	Harvard Street to 1093 River Street. 18 13 5 02136
02128	Lincoln Triangle, B.P., at the junction of
Lillie Way , W.R., Private way, from 307 Veterans of Foreign Wars Parkway to northwesterly. 20	Columbus Avenue and Eliot Street. 5 12 1 02116
6 02167	Linda Lane, Dor., Private way, from 366 Savin
*Lilly Street, S.B., Private way, from 191 Tudor	Hill Avenue to southwesterly. 13
Street to 182 West Seventh Street. 6 32 5	3 02125
02127	Lindall Court, B.P., Private way, from 83 Phillips Street to northerly.
Lime Street, B.P., Public way, from near 50 Brimmer Street to 44 River Street. 5 58	48 02114
02108	*Lindall Place, B.P., Private way, from 326
*Lincoln Place, Bri., Private way, from 74 Lincoln Street to northeasterly. 22	Cambridge Street to southerly. 5 48
59 4	02114
02135	Lindall Street, W.R., Public way, from 44 Cummins Highway to opposite 48 Murray Hill
Lincoln Place, Chsn., Private way, from 25 Elm Street to northeasterly. 2 51	Road. 19 13 5 02131
02129	
Lincoln Plaza, B.P., at the junction of Essex Street, Lincoln Street and Tufts Street. 3 82	*Linden Avenue, H.P., Private way, from opposite 19 Tileston Street to southwesterly. 18 55 8
02111	02126
Lincoln Street, B.P., Public way, from Kneeland Street between Albany Street and Utica Street to 125 Summer Street at Church Green. 3 82	*Linden Court, Dor., Private way, from 14 Linden Street to southwesterly. 15 63 02122
02111	

Wd

Street

Street

Centre Street to Dana Road near Walnut Road.

02132

Avenue.

1 - 61, 2 - 62

71 - 109, 72 - 110

Freeport Street to 48 Juliette Street.

From Adams Street to Juliette Street.

502 East Fourth Street to 9 Thomas Park.

Note; see John F. Lindsay Square.

Greenbrier Street to 70 Waldeck Street.

Hartford Street to opposite 52 Magnolia Street.

Bellevue Street to 287 La Grange Street.

1 - 19, 2 - 20

25 - 75, 26 - 74

02127

02124

02125

02127

Lindsay Square, B.P.

Prec Dist PWD Zip

Prec Dist PWD Zip

541000	warter bist was hip street	,,,,
Litchfield Street, Bri., Public way, from bete 106 and 130 Lincoln Street to 408 We Avenue.		*Lochdale Road, W.R., Private way, from 3933 Washington Street to approximately 421 feet northwesterly at the M.B.T.A. Railroad. Odd 19
02135	4	7
Lithgow Street, Dor., Public way, from Wainwright Street to 630 Washington Street 1 - 35, 2 - 64		Even 6 2 02131 Even 19 11 5 2
43 - 61	2124 16 3 3 7 2124	Lochland Road, H.P., Public way, from 136 Milton Avenue to 24 Summit Street. 18 5 02136
Littledale Street, W.R., Public way, from Dale Street to approximately 315 northeasterly.		Lochstead Avenue, W.R., Public way, from 515 Centre Street to 414 Jamaicaway. Odd 19 3 6
02131		2
Livermore Street, Dor., from 568 Cum Highway to Hebron Street between Cu Street and Messinger Street. Public way, from 568 Cummins Highwa approximately 100 feet northeast of Stonecrest Road.	urrier	Even 19 5 6 2 02130
*Private way, from the end of the public wa Hebron Street between Currier Street Messinger Street.		*Locke Place, S.B., Private way, from 592 East Fourth Street to northerly. 6
1 - 25, 2 - 38	18	02127
	5	02127
27 - 135, 42 - 124	7 2126 18 21 5 7	*Locksley Street, W.R., Private way, from 6 Parley Vale to 87 Robinwood Avenue. 19 56 2 02130
Liverpool Street, E.B., Public way, from Ce Square near 154 Meridian Street to 90 Sur		Lockwood Street, H.P., Public way, from 375 Huntington Avenue to 612 Metropolitan Avenue.
Street.	1 41	85 8
02128	9	02136
Livingstone Street, Dor., Public way, from Blue Hill Avenue to 125 Lucerne Street. Odd	1138 14 13 4 7 2124	Locust Street, Dor., Public way, from 808 Dorchester Avenue to approximately 200 feet east of 135 Buttonwood Street and after an interval, from Von Hillern Street to approximately 195 feet easterly at the M.B.T.A. Railroad. 7 82 3 02125
Even 0	14 12 4 7 2124	Locust Street, H.P., Private way, from 51 Blake Street to 48 Tileston Street. Odd 18 5 8 02126

Street	WdPrec	Dist PWD Zip	Street	Wd	Prec Dist PWD	Zip
Even	18				56	
	6 5			02132	6	
	8			Long Wharf, B.P., Private way, from	200	
	02126			Atlantic Avenue to southeasterly.	3 11	
Lodgehill Road, H.P., Public way, from Beechmont Street to 267 West Street.	18				1	
5	22 8			02110		
02136	O			Longfellow Bridge , from Charles Street (in City of Boston) to Main Street (in the Ci		
Logan Street, Rox., Public way, fro				Cambridge).		
Lambert Avenue to 33 Thornton Street.	9 57			Note; this bridge, is under the care, contro custody of the D.C.R.	and 3	
02119	10				58 1	
Logan Way, S.B.				02114	1	
Note; see General Lawrence J. Logan Way	' .			Longfellow Place, B.P., Private way, from	m 64	
Lomasney Way , B.P., Public way, Causeway Street at 150 Staniford Street t				Staniford Street to northwesterly. Note; this street, is not for public use.	3	
65 Martha Road.	3				58 1	
	58 1			02114	•	
02114	•			Longfellow Street, Dor., Public way, from		
Lombard Place, B.P., Private way, from Prince Street to 4 Thacher Street.				Draper Street to 74 Topliff Street.	15 73	
Prince Street to 4 Thacher Street.	3 41			02122	3	
02113	1			Longmeadow Street, Dor., Public way,	from	
Lombard Street, Dor., Public way, fro	m 22			near 28 Batchelder Street to 38 Clifton Street Odd		
Bushnell Street to 13 Carruth Street.	16 83			Ouu	5	
	7				7 3	
02124	100			Even 0	2119 8	
London Court, E.B., Private way, from London Street to southeasterly.	n 193 1			Even	6	
	61 9				7 3	
02128				0	2119	
London Street, E.B., Public way, fro	m 73			Longwood Avenue, Rox., Public way, opposite 46 St. Alphonsus Street to the Bo		
Bennington Street to 120 Sumner Street. 44 - 160, 45 - 161	1			and Brookline Boundary Line.		
	4 1			130 - 144, 135 - 139	10 1	
	9 02128				8 10	
165 - 235, 166 - 216	1				2115	
	6 1			153 - 349, 156 - 350	4 10	
	9 02128				8 10	
					2115	
Long Avenue, Bri., Public way, from no Allston Street to 1315 Commonwealth Avenue.	enue.			350 - 386, 351 - 385	4 10	
7	21 94				8 10	
02134				0	2115	
Long Island, Boston Harbor.	1			Lonsdale Street, Dor., Public way, from Adams Street to 1758 Dorchester Avenue.	531	
Long Island Head, Boston Harbor.	1			Odd Odd Dorchester Avenue.	16	
Long Terrace, W.R., Private way, fro					6 3	
Heldun Street to southeasterly.	20					

Street	WdPrec	Dist PWD Zip	Street	Wd	Prec Dist PWD Zip
Even	7 02124 16			Lorraine Terrace, Bri., Private way, opposite 162 Kelton Street to southwester	
	4			02124	4
	3 7			02134	146
	02124			Lothian Road, Bri., Public way, from Chiswick Road to 163 Strathmore Road.	m 146 21
Lorenzo Street, Dor., Public way,					15
Walnut Street to opposite 11 Woodwo	rth Street.			9 02135	4
10	37			Lothrop Street, Bri., Public way, from	46 Leo
02122				M. Birmingham Parkway to 15 Port	smouth
Lorette Street, W.R., from 2081 Cent	re Street to			Street.	22 59
the M.B.T.A. Railroad. Public way, from 2081 Centre Street t				02135	4
15 Hillcrest Street. *Private way, from 15 Hillcrest Str	east to the			Lotus Avenue, W.R., Private way, from 3.	
M.B.T.A. Railroad.	20			Street to northeasterly.	11 86
	56				2
02132	6			02130	
*Loring Place, H.P., Private way, Loring Street to northwesterly.	from 47 18			*Lotus Street, W.R., Private way, fro Forest Hills Street to northwest of Avenue.	
	18			Avenue.	86
5 02136	8			02130	2
Loring Street, H.P., Public way, from				Louder's Lane, W.R., from 1011 Centre S	treet to
47 Tyler Street to 55 Williams Avenue Odd	18 18 5			northwesterly. Public way, from 1011 Centre Str approximately 100 feet northwest of Road.	
_	8 02136			*Private way, from the end of the public northwesterly.	way to
Even	18 17			northwesterry.	26
	5			02130	2
	8 02136				
Loring Street, S.B., Public way, from Eighth Street to 173 West Seventh Str	174 West			*Louis Terrace, Dor., Private way, fro Ashmont Street to northwesterly.	om 382 16 63
_	22			02124	7
02127	5			02124	
Lorna Road, Dor., Public way, from 9 Street to approximately 750 feet so				Louisburg Square, B.P., Private way opposite 88 Mt. Vernon Street to oppo Pinckney Street.	
Lena Terrace.	18				38
	14 7			02108	1
02126				Louis D. Brown Way, Dor., Public way, f	rom 49
Lorne Street, W.R., Public way, Harvard Street to approximately	56 feet			Corona Street to 66 Westville Street.	15 54
northwest of Wilson Street.	14 94			02124	3
02124	7			Louis Prang Street, Rox., Public way, fre Fenway to 499 Huntington Avenue.	om 230
Lorraine Street, W.R., Public way,				Odd	4
Colberg Avenue to 30 Iona Street.	20 85				9 7
	6				10
02131					02115

Street	WdPrec	Dist PWD Zip	Street	Wd	Prec Dist PWD	Zip
Even	4 10			Lubec Street, E.B., Public way, from 128 Street to near 191 Porter Street.	8 Gove	
	8			3.000.00.000.000.0000.0000.0000.0000.0000	21	
	10 02115			02128	9	
Lourdes Avenue, W.R., Public way, fi Forest Hills Street to 159 Forest Hills Str				Lucerne Street, Dor., Public way, fro Morton Street to 53 Stratton Street.	m 740	
	76			1 - 127, 34 - 132	14	
02130	2				12 4	
	to 220				7	
Lovejoy Wharf, B.P., from opposition Causeway Street to the D.C.R. Lock				2 - 30	02124 14	
Charles River.				2 - 30	10	
Note; this Street, is under the care, cor custody of the D.C.R.	trol and				4	
customy of the B.E.T.	41				7 02124	
02114	1			133 - 191, 138 - 192	14	
					13 4	
Lovell Street, E.B., Public way, from approximately 300 feet southwest of					7	
Road to approximately 100 feet north	neast of				02124	
Neptune Road.	1 10			*Lucy Street, Dor., Private way, from	District	
1	9			Avenue to Enterprise Street.	7	
02128					82 3	
Lovell's Island, Boston Harbor.	1			02125	J	
Lovis Street, S.B., Public way, from oppo				Ludlow Street, Chsn., Public way, from 1		
Gold Street to opposite 197 West Fifth S	32			Street to near 25 Mead Street.	2 61	
	5				1	
02127				02129		
Lowell Court, B.P., Private way, from Ta Street to southeasterly.	mworth 3			Lyall Street, W.R., Public way, from 58 Farm Road to 47 Vermont Street.	Brook 20	
J.	82			Tarm Road to 47 Vermont Street.	17	
02116	1			6 02132	6	
	100					
*Lowland Place, E.B., Private way, fi Everett Street to southwesterly.	om 103			*Lyall Terrace, W.R., Private way, from 9	•	
Everett Street to southwesterry.	11			Street to southwesterly.	20 17	
02128	9			6	6	
				02132		
Lowney Lane, H.P., Note; see Irene Lowney Lane.				Lydon Way, Dor. Note; see Monsignor Patrick J. Lydon Wa	ıy.	
				Lyford Street, Dor., Public way, from o 180 Stratton Street to opposite 112 Wo		
Large of War Chan Dallis and Grant	D1			Avenue.	14	
Lowney Way, Chsn., Public way, from 1 Hill Street to 15 Chestnut Street.	Bunker			4	10 7	
Note; the portion of Lowney Way, f				02124	,	
junction of Adams Street and Mt. Verno to 15 Chestnut Street, is under the care	control			Lynde Street, B.P., Public way, from Cambridge Street to approximately 13		
and custody of the MassDOT.	2 21			northerly.	77 1001	
	1			Odd	3	
02129					6 1	
Loyola Circle, W.R., Public way, from					1	
Grange Street to approximately 5 southeasterly.	30 feet 20			Even	02114	
•	10			Dvon	5	
6	6				8	

Street WdPre	c Dist PWD Zip	Street	Wd	Prec Dist PWD	Zip
1			southwesterly.	21	
02114				13	
Lynde Street, Chsn., Public way, from Arrow Street to New Rutherford Avenue between			9 02135	4	
Austin Street and Rutherford Avenue. 2			Lynn Street, B.P., Public way, from	51 Cooper	
11			Street to 34 Thacher Street.	3	
1				41	
02129				1	
Lyndeboro Place, B.P., Private way, from			02113		
Charles Street South to northeasterly. 5			*Lynnville Terrace, Dor., Private v	way, from	
12			opposite 202 Washington Street to the	M.B.T.A.	
1			Railroad.	14	
02116				24	
Lyndeboro Street, Chsn., Public way, from				3	
opposite 14 Essex Street to opposite 11			02121		
Middlesex Street. 2			I Ctoot D. D. D.L Co	00 4 4	
61			Lyon Street, Dor., Public way, from Street to 1287 Dorchester Avenue.	80 Adams	
1			Odd	15	
02129				4	
Lyndhurst Street, Dor., Public way, from				3	
opposite 29 Allston Street to 554 Washington				3	
Street. 17				02122	
64			Even	15	
7				9	
02124				3	
02124				3	
Lyne Road, Bri., Public way, from opposite 95				02122	
Union Street to approximately 271 feet					

Madison Park Court, Rox., Private way, from Dewitt Drive to Shawmut Avenue between

Street	WdPrec	Dist PWD Zip	Street	Wd	Prec Dist PWD	Zip
30 - 188, 43 - 187	13 4			02	5 127	
190 - 270, 191 - 275	7 3 02125 14 1 4 3			Malbert Road, Bri., from 461 Washington Str to approximately 114 feet southwest of 11 Eq Way. Public way, from 461 Washington Street opposite 11 Egan Way. *Private way, from 11 Egan Way	reet gan	
Mahler Road, W.R., Public way, from Washington Street to approximately anorthwesterly at the M.B.T.A. Railroad 5 02131				approximately 114 feet southwesterly. 9 02135 Malcolm Road, W.R., Public way, from Whitcomb Avenue to 143 Whitcomb Avenue.		
Mahoney Square, B.P., at the junc Atlantic Avenue and Fleet Street.	tion of 3 11 1			02130 Malcolm X Boulevard, Rox., Public way, fr 1350 Tremont Street to 2387 Washington Stre	2 om	
02113 Maida Terrace, H.P., Public way, from 96 Street to approximately 200 feet southween	68 River			5 10 02120	12 7	
15 02136	18 58			Malden Street, B.P., Public way, from Street to 618 Harrison Avenue Wareham Street.	519 at 8 12	
Main Street, Chsn., Public way, from Square to the Boston and Somerville B Line. 1 - 229, 2 - 258				02118 Malia Terrace, Bri., Public way, from 3 Reservoir Road to the Boston and New Boundary Line.		
233 - 399, 264 - 398	02129 2 6 1 1 02129			02167 Mallard Avenue, Dor., Public way, from n 145 Millet Street near Talbot Avenue to 18 N England Avenue.		
401 - 663, 402 - 626	2 7 1 1 02129			02124 Mallet Street, Dor., Public way, from 555 Ada Street to 50 Florida Street.	nms 16 63	
Maitland Street, B.P., Public way, from a opposite 806 Beacon Street to Overland David Ortiz Drive.				02124 Mallon Road, Dor., Public way, from Bowdoin Avenue to 91 Rosseter Street.	7 32 14 44	
02215				02121	3	
Major Michael J. O'Connor Way, S.B. way, from 636 Dorchester Avenue to 610 Kemp Street. Odd				Malta Street, Dor., Public way, from between and 89 Edgewater Drive to 614 River Street. 02126		
Even	5 02127 7 7 2			Malvern Street, Bri., Public way, from oppor 74 Ashford Street to 1 Brighton Avenue Commonwealth Avenue. 1 - 53, 2 - 24		

Street	WdPrec	Dist PWD Zip	Street	Wd	Prec Dist PWD	Zip
30 - 54	9 4 02134 21			*Mann Street, W.R., Private way, from Running Brook Road to 5080 Washing Street.		
	4 9			02132	6	
Malverna Road, W.R., Public	4 02134 way from 18			Manning Street, W.R., Public way, from Gilman Street to 27 Mt. Calvary Road.	18	
Ethel Street to 149 Metropolitan A				02131	75 2	
5 02131	6			Manor Street, Dor., Public way, from	24	
Mamelon Circle, Dor., Public v River Street to 397 River Street.	18			Rosselerin Road to 42 Westglow Street.	16 73 7	
	44 7			02122		
02126 Manchester Street, Dor., Publ	ic way, from			Mansen Court, H.P., Public way, from 10 Kc Road to approximately 185 feet northwesterl	y.	
opposite 44 Standard Street to 71 1 - 233, 2 - 198	Temple Street.			19	18 58	
	14 3			02136		
	7 02126			Mansfield Street, Bri., Public way, from Easton Street to near 350 Lincoln Street.		
236 - 256, 237 - 257	18 1 4			1 - 41, 2 - 48	22	
	7				9 4	
	02126			45 - 57, 52 - 58	2134 22 1 9 4 2134	
Manila Avenue, H.P., from near 1 to opposite 70 Chesterfield Street Public way, from opposite 70 Che to 24 Norton Street.				*Mansur Street, H.P., W.R., Private way, f near 115 Grew Avenue to 340 Metropol Avenue.	litan 18 95	
Private way, from opposite 24 N near 11 Bunker Street.	orton Street to			02131	8	
Odd	18 20 5			Manthorne Road, W.R., Public way, from 1 Centre Street to 530 Veterans of Foreign V Parkway.	Wars	
Even	8 02136			1 - 83	20 7	
Even	18 19 5				6 6 2132	
	8 02136			2 - 112	20 18 6	
Manion Road, H.P., Public way, f Street to 140 Westminster Street.	rom 65 Safford 18 85 8			85 - 171	6 2132 20	
02136	O				19 6	
Manley Street, Dor., Public way, 10 Newkirk Street to 34 Victory F				116 - 260, 179 - 259	6 2132 20 20	
02122	,			02	6 6 2132	

Street	WdPrec	Dist PWD Zip	Street	Wd	Prec
Manton Terrace, Bri., Public way, from Brainerd Road to the Boston and Brook Boundary Line.				7	29 20 18 6
02134					6
Mapes Street, Dor., Public way, from oppos Park Street to approximately 410 southeasterly.	ite 51 feet 16 23 7			1	32 20 20 6 6
02122	/			021	32
Maple Court, Rox., Private way, from opp 77 Maple Street to southeasterly.	12 77 10			6	
Maple Lane, W.R., Private way, from 23 M	Manle			02132	
Street to northeasterly. 6 02132	20 18 6				
Maple Place, B.P., from 29 Oak Street to ne	ear 16			02132	U
Pine Street. Public way, from near 16 Pine Street to 9 Jo Court.				*Maple Leaf Drive, H.P., Private way, from Turtle Pond Parkway to approximately 700 for	eet
*Private way, from 9 Johnny Court to 29 Street.	3 82				18 19 8
02111	1				
*Maple Place, W.R., Private way, from Seaverns Avenue to southwesterly.	m 21 19 66 2				
*Maple Road, W.R., Private way, from Centre Street to 9 Dana Road.	2484 20 15				
6	6				
02132				02132	
Maple Street, H.P., Public way, from 1220 Street to Walnut Street below Fairr Avenue. 5 02136				northwesterly at the M.B.T.A. Railroad.	75 eet 11 46 2
02130				Marcella Street, Rox., Public way, from oppos	ita
Maple Street, Rox., Public way, from opp 59 Georgia Street to 236 Seaver Street. 1 - 21	posite 12 2			153 Centre Street to 2849 Washington Street.	11 2 7
2 - 120, 23 - 121	7 10 02121 12 7 7 10			75 - 147, 80 - 144 021	10 19 11 1 7 10
()2121			March Avenue, W.R., Public way, from	30 20

Bellevue Street to 143 Park Street.

Wd

Street

*March Terrace, W.R., Private way, from 30

*March Way, W.R., Private way, from 20 March

Marcy Road, Dor., Public way, from 565 River

Marden Avenue, Dor., Public way, from opposite

Margaret Street, B.P., Public way, from opposite

*Margaretta Drive, H.P., Private way, from

*Margin Street, H.P., Private way, from

Marginal Road, B.P., Public way, from 152

Marginal Street, E.B., from Lewis Street to

Public way, from Lewis Street to approximately

380 feet southeasterly and after an interval, from near 9 Orleans Street to approximately 137 feet

approximately 470 feet southeast of 56 Jeffries

Arlington Street to 249 Harrison Avenue.

opposite 24 Fulton Street to opposite 1391 Hyde

88 Prince Street to 8 Sheafe Street.

Georgetowne Drive to southeasterly.

50 Willowwood Street to approximately 271 feet

Street to approximately 335 feet northerly.

March Avenue to southeasterly.

Avenue to southeasterly.

02132

02132

02132

02126

4

02124

02113

02136

02136

02111

Street

Park Avenue.

southwesterly.

11

6

20

11 6

11

18

44

8

13

7

31

1

18

23 8

18

18 8

3 82 1

2	•	^

Wd

02128	
Marion Street, E.B., Public way, from bet 220 and 236 Bremen Street to 417 Me Street.	
1 - 25, 2 - 30	1 8 1
27 - 111, 34 - 114	6 02128 1 7 1
113 - 189, 116 - 188	6 02128 1 6 1
191 - 255, 192 - 258	6 02128 1 5 1 6
Marion Street, H.P., Private way, from 8 F Avenue to the Boston and Dedham Bou Line.	02128 Ernest
6 02136	8
*Marion Street, W.R., Private way, from Florence Street to near 19 Harrison Street.	19 13
5 02131	2
Mariposa Street, H.P., Public way, from Blake Street to 114 Wood Avenue.	m 94 18 65 8
02126	_
Mark Street, Rox., Public way, from 124 Street to approximately 204 feet southeaste	
9 10 02130	6
Market Square, Bri., at the junction of M. Street and Washington Street.	1arket 22 39 4
02135 Market Street, B.P., Public way, from 48	Canal
Street to near 155 Friend Street.	3 61

Market Street, Bri., Public way, from 100 Lo. M. Birmingham Parkway to 365 Washingto Street.	
	22 5 9
	4
190 - 274 2	•
,	22 3 9 4
2	
Marlborough Street, B.P., Rox., Public wa from 6 Arlington Street to 10 Charlesgate East 1 - 99, 2 - 100	1y, 5 6 8
021 101 - 199, 102 - 198	1 16 5 7 8
200 - 324, 201 - 325	5 8 8
	5 9 8 10
approximately 333 feet southwesterly. Private way, from the end of the public way Seymour Road.	to to
	on 15 63 3

Succi	vui icc	Dist I	WD Z
*Marlou Terrace, W.R., Private way, from			
Lamartine Street to northwesterly.	19		
	66 2		
02130	2		
Marlowe Street, Dor., Public way, from 239 P	ark		
Street to 12 Vinson Street.	16		
	13		
02124	7		
Marmion Street, W.R., Public way, from	33		
Cornwall Street to 8 Germania Street.	11		
	66		
02130	2		
Marotta Way, S.B. Note; see Orton-Marotta Way.			
Marr Bridge, Dor.			
Note; see John T. Marr Bridge.			
Marsh Lane, B.P., Public way, from Cr	eek		
Square to 35 Union Street.	3		
	61		
02100	1		
02108			
Marsh Street, Dor., Public way, from			
Gallivan Boulevard to Hallet-Davis Street.	16		
3	12 7		
02124	,		
*W LUDI CI D. (50		
*Marshall Block, Chsn., Private way, from			
Chappie Street to northwesterly.	2 71		
	1		
02129			
Marshall Place, Chsn., Private way, from	40		
Chappie Street to northwesterly.	2		
	71 1		
02129	1		
Marshall Street, B.P., Public way, from	140		
Hanover Street to 41 Union Street.	3		
	61		
00100	1		
02108			
Marshall Street, W.R., Private way, from			
Spring Street to northwesterly.	20		
	56 6		
02132	O		
Marshfield Street, Dor., Rox., Public way,	from		
28 Clifton Street to 279 Norfolk Avenue.	8 6		
2.2.2.2.2.2.2.2.2.2.2.2.2.2.2.2.2.2.2.	7 3		
02110			
02119			
*Marston Street, H.P., Private way, from	175		
Austin Street to the M.B.T.A. Railroad.	18		
	22		

8

02136

Grew Avenue to southwesterly.

Street	WdPrec	Dist PWD Zip	Street	Wd	Prec Dist PWD
	95 8			Mason Street, B.P., Public way, from Street near Tremont Street to 30 West Str	
02131	O			Street near Tremont Street to 30 West Str	82
Mary Boyle Way, S.B., Public way, f General Jozef Pilsudski Way to Joseph				02111	1
Street.	7			Mason Street, H.P., Public way, from 148	
	62 5			Park Avenue to the Neponset River Rese	rvation. 18
02127	3			18	58
Maryknoll Street, Dor., Public way, from Manchester Street to between 1061 and 1 Morton Street.				02136	
Odd	18				
	1 4				
	7				
Even	2126 17 14 3 7				
	2126				
Maryknoll Terrace, Dor., Public way, fron Maryknoll Street to approximately 180 northwesterly.				Massachusetts Avenue, B.P., Dor., Rox. way, from between 704 and 716 Columb at Edward Everett Square to Harvard B	ia Road
	7			the Charles River. Note; the portion of Massachusetts	Avenue
02126				from Boylston Street to Newbury St	treet, is
Maryland Street, Dor., Public way, from nea Bay Street to between 77 and 87 Savin Avenue.				under the care, control and custody MassDOT. 1 - 61, 2 - 128	5
Odd	15				9 8
	6				1/10
	3			02 127	02115
Even 02	2125 13			83 - 127	5 10
Even	10				8
	3				1/10 02115
00	3 2125			134 - 152, 135 - 199	4
Mascoma Street, Dor., Public way, from Lawrence Avenue to 209 Quincy Street.					6 8
2 - 20, 15 - 21	14				1/10 02115
,	1			156 - 284, 201 - 221	4
	4				5 7
	2121				1/10
5 - 9	13			227 227	02115
	1 7			225 - 295	4 7
	3				8
02	2121				1/10
Mascot Street, Dor., Public way, from oppu 15 Mountain Avenue to 339 Norfolk Street.	osite 14 13			290 - 378	02115 4 5
4	7				7
02124					1/10 02115
*Mason Court, Chsn., Private way, from	n 63			299 - 367	4
Sullivan Street to southeasterly.	2				8 7
	51 1				1/10
02129	1				02115

Zip

Street	WdPrec Dist PWD Z	ip Street	Wd	Prec Dist PWD	Zip
390 - 400	9			64	
	2 7		02124	7	
391 - 635	1/10 02115 9 3 7		Mather Street, Dor., Public way, from 29 A Street to 1635 Dorchester Avenue. 1 - 11, 2 - 36	16 3	
402 - 630	1/10 02115 9 2 7		15 - 59, 38 - 60	3 7 02124 17 6	
648 - 840, 649 - 841	1/10 02118 8 2		Matignon Road, Dor., Public way, fro	4 7 02124 om 47	
842 - 1086, 851 - 1085	2 1/10 02118 8 6		Manor Street to 131 Train Street. 02122	16 73 7	
1087 - 1097	7 1/3/10 02118 7 9		Mattakeeset Street, H.P., Public way, between 99 and 123 Edgewater Drive t River Street. Odd		
1088 - 1180	3 02118 7 8 2		Even	8 02126 18 4 4 8	
1101 - 1309, 1182 - 1310	3 02125 7 9 2 3 02125		Mattapan Square, Dor., at the junction o Hill Avenue, Cummins Highway and Street.	02126 f Blue	
Massachusetts Turnpike, B.P., Bri., 75 Kneeland Street to the Boston and Boundary Line and after an interval, Boston and Brookline Boundary Line. Boston and Newton Boundary Line. Note; this turnpike, is under the car and custody of the MassDOT.	From near Brookline from the ne to the		1/4/21 4/5 7/8 02126 Mattapan Street, Dor., Public way, from Almont Street to 1387 Blue Hill Avenue.	n 205 18 35 7	
Massasoit Street, H.P., Public way, River Street to the Neponset River Res			02126		
5	18 58		*Matthew Street, Dor., Private way, opposite 278 Norfolk Street to northeasterl		
02126			00104	7	
Matchett Street, Bri., from 20 Bellamy 687 Washington Street. Public way, from 687 Washington Str Perthshire Road.			02124 Matthews Street, B.P., Public way, from Congress Street to between 100 and 150 F Street.	ederal 3	
*Private way, from 95 Perthshire Ro Bellamy Street.	22 13 4		02110	61 1	
*Mather Court, Dor., Private way, Mather Street to opposite 42 Sharp Street			Maurice J. Tobin Bridge, Chsn., Chelsea Chelsea Street near Henley Street (in the C Boston) over the Mystic River to Fourth (in the City of Chelsea).	City of	

Street	warrec	Dist PWD Zip	Street	wa	Pre
	21 1			02119	10
02129	1				40
Maverick Square, E.B., Public way, between 127 and 147 Maverick Strubetween 190 and 202 Sumner Street.	eet to 1 31			Mayfield Street, Dor., Public way, fro Bakersfield Street to 1011 Dorchester Aver 1 - 41, 2 - 40	13 8 3
02128	9				3 02125
Maverick Street, E.B., Public way, opposite 40 New Street to approximate feet southeast of 2 Jeffries Street. 1 - 25, 2 - 118				64 - 80, 65 - 81	13 6 3 3
1 - 23, 2 - 110	4				02125
	1 9 02128			Mayhew Street, Dor., Public way, fron Boston Street to 70 Roseclair Street.	1 230 7 92
41 - 177, 140 - 180	1			02125	3
	3			02125	
181 - 305, 184 - 306	9 02128 1			Maynard Street, W.R., Public way, from 40 Street to 402 Poplar Street.	Dale 18 95
101 303, 104 300	2			02121	8
	1 9			02131	
307 - 409, 312 - 410	02128 1 1			*Maywood Park, Rox., Private way, from Maywood Street to northeasterly.	12 47
	1 9			02119	10
	02128			Maywood Street, Rox., Public way, from	n 240
Maxfield Street, W.R., Public way, from Bellevue Street to 333 La Grange Street.	om 97 20 14			Blue Hill Avenue to 368 Warren Street. Odd	12 6
6 02132	6				7 10 02119
Maxwell Street, Dor., Public way, fro Milton Avenue to 60 Nelson Street.	om 93 17 10			Even	12 4 7
7 02124	7				10 02119
May Street, W.R., Public way, from 917 Street to opposite 257 Pond Street.	Centre 19 26 2			*Maywood Terrace, Rox., Private way, for Maywood Street to southwesterly.	12 67
02130	2			02119	10
Maybrook Street, Dor., Public way, fro Glenway Street to 83 Greenwood Street.	14			McArdle Bridge, E.B., Chelsea. Note; see Andrew P. McArdle Bridge.	
02121	24 3			McBride Street, W.R., Public way, from	
				South Street to opposite 3520 Washin Street.	ngton
Maybury Street, Rox., Public way, from Holborn Street to 35 Quincy Street.	om 22 12 67 3			1 - 129	11 10 6
02121	5				2 02130
Mayfair Street, Rox., Public way, from op 45 Elmore Street to near 165 Martin King Jr. Boulevard. Note; the portion of Mayfair Street at Luther King Jr. Boulevard, is a set of stairs	Luther Martin s. 12			2 - 128	11 9 6 2 02130
	37				

WdPrec Dist PWD Zip Street

 $\mathbf{W}\mathbf{d}$

Prec Dist PWD Zip

Street

Street	WdPrec	Dist PWD Zip	Street	Wd	Prec Dist PWD	Zip
130 - 174, 130 - 175	11 8 6			*McKenna Terrace, W.R., Private way, 1 1940 Centre Street to the M.B.T.A. Railroad.		
	2 02130			6 02132	6	
McClellan Highway, E.B. Note; see William F. McClellan Highway	ay.			McKinley Square, B.P., Public square, the c space around the Custom House between	open n 74	
McCormick Square, E.B., at the jurn Jeffries Street, Sumner Street and Street.				Central Street and 175 State Street.	3 61 1	
	11 9			02109 McKone Street, Dor., Public way, from	280	
02128 McCraw Street, W.R., Public way, f Belgrade Avenue to approximately	125 feet			Neponset Avenue to 961 William T. Morri Boulevard.		
northerly at the M.B.T.A. Railroad.	20 85			02122	/	
02131	6			McLellan Street, Dor., Public way, from Blue Hill Avenue to 27 Bradshaw Street.		
McCraw Street Footway, W.R., Pub from opposite 87 Guernsey Street to 2 Street.	McCraw 20			Odd	14 7 4 3	
22121	85 6			Even 02	2121 14	
02131				Even	6	
*McDonald Avenue, Bri., Private way, Everett Street to opposite 15 Speedway				02	4 3 2121	
1	94			McManus Court, Chsn., Private way, from		
02134				St. Martin Street to northwesterly.	2 71 1	
*McDonough Court, H.P., Private way Readville Street to northwesterly.	18			02129	I	
5 02136	20 8			*McNulty Court, Chsn., Private way, from Medford Street to O'Reilly Way betw Monument Street and Tufts Street.	veen 2	
McDonough Way, S.B. Note; see Colonel Michael J. McDonou	ıgh Way.			02129	21 1	
McGovern Footbridge, Dor. Note; see Reverend James L. M Footbridge.	IcGovern			*Meacham Street, H.P., Private way, f American Legion Highway near Clare Avo		
McGreevey Way, Rox., Public way, 1 Parker Street to approximately 2 northwest of 21A Cornelia Street.				to southeast of 130 Bradlee Street.	18 85 8	
Odd	10 1			02136		
	8 10 02120			*Mead Street, Bri., Private way, from Raymond Street to northeasterly.	22 29	
Even	10 2			02134	4	
McKay Place, E.B., Public way, fi	8 10 02120			Mead Street, Chsn., Public way, from Bunker Hill Street to opposite 364 Main Stre Note; there is a portion of Mead Street, between Bunker Hill Street and Russell Street, that	eet. weet	
Maverick Street to approximately northeasterly.	126 feet 1			stairway. 1 - 39, 2 - 58	2	
02128	21 9				6 1 1	

Street	WdPrec	Dist PWD Zip	Street	Wd	Prec Dist PWD Zip
41 - 61	2				1
	5 1			152 - 266	02129 2
	1 02129				4 1
Mead Street Court, Chsn., Private w					1
opposite 25 Mead Street to northwesterl	y. 2			270 - 420	02129 2
	61 1				5 1
02129	277				1 02129
Meadow Road, H.P., Public way, fi Neponset Valley Parkway to appro				283 - 565, 424 - 566	2
1,800 feet southwesterly.	18 20				7 1
5 02136	8				1 02129
Meadowbank Avenue, Dor., from 24	10 River			Medway Street, Dor., Public way, fr	
Street to southwesterly.				Adams Street to 6 Ventura Street.	17 13
Public way, from 240 River Stapproximately 27 feet southwest				3	7
Ledgebrook Road. *Private way, from the end of the publi	a way ta			02124	
southwesterly.	18			*Meehan Place, W.R., Private way, Green Street to southwesterly.	from 173 11
	14 7				76 2
02126				02130	2
Meadowview Road, H.P., Public way, Stanbro Street to approximately 2				Meehan Street, W.R., Public way,	
southwest of 75 Millstone Road.	18			Rossmore Road to Williams Street at t 3492 Washington Street.	the rear of 11
5	20 8				86 2
02136	221			02130	
Mechanic Street, B.P., Private way, f Hanover Street to southeasterly.	3			Melba Way, H.P., Public way, from 9 Street to 52 Tacoma Street.	8 Safford 18
	31 1			Street to 32 Tacoma Street.	85
02113				02136	8
Medallion Avenue, S.B., Public way, f Street to West First Street between A S				Melbourne Street, Dor., Public way,	
B Street.	6			Centre Street to 112 Welles Avenue.	33
	12 5			02124	7
02210	452 D 1			Melcher Street, S.B., Public way, from	ı opposite
Medfield Street, B.P., Public way, from Drive to 134 St. Mary's Street.	452 Park 21			319 A Street to 253 Summer Street.	6 12
	18 10			02210	5
02215				02210 Mellen Street, Dor., Public way, from	onnogita
Medford Street, B.P., Public way, fi Causeway Street to 92 North Washington				11 Montague Street to 32 Ocean Street.	. 17
easoway savov to >2 Horai Wasiinigio	34 11				94 7
	11			02124	
02114	£			*Mellish Road, Dor., Private way, fr Adams Street to southeasterly.	rom 1044
Medford Street, Chsn., Public was Chelsea Street between Thirteenth St	reet and			North side.	16
Vine Street to 525 Main Street and Bunker Hill Street.	near 443				11 3
1 - 281, 2 - 146	2 2				7 02124
	1			South side.	17
					13

S	tı	re	e

WdPrec	Dist PWD	Zip	Street

	3 7
	02124
Ielnea Cass Boulevard, B.P., Rox., Pu from Columbus Avenue near St. Cypria	
to 811 Massachusetts Avenue. At Massachusette Avenue.	8
	2
	7 10
	02119
From Albany Street to Mass Avenue.	achusetts 8
AVCHUC.	3
	7
	10 02120
From Albany Street to Washington	
	4
	7 10
	02120
From Columbus Avenue to Wa Street.	ashington 9
Succi.	4
	7
	10 02120
Ielrose Street, B.P., Public way, fi	rom 138
Arlington Street to 99 Broadway.	5
	12 1
02116	1
Ielton Road, Bri., Public way, from op Blenford Road and 4 Nottinghill Ro	ad to 57
Wallingford Road.	21 13
9	4
02135	
Ielville Avenue, Dor., Public way, fr	
Dorchester Avenue to 510 Washington 5 1 - 107	Street. 17
	6
	4 7
	02124
2 - 114	17
	3 4
	7
115 - 131	02124 16
110 101	3
	3
	7 02124
118 - 128	16
	1 3
	7
	02124

Melville Lane, Dor., Public way, from 1 Melville

Avenue to approximately 167 feet southeasterly.

47

and State Street.

Street	WdPrec	Dist PWD Zip	Street	Wd	Prec	Dist PWD	Zip
	11				9		
02110	1			230 - 300, 235 - 271	02128 1		
*Mercedes View Street, W.R., Private wa Beechland Circle to Beram Avenue.	y, from 18				6 1 9		
5 02131	11 6			273 - 375, 306 - 408	02128 1 7		
Mercer Street, H.P., Public way, fr Tileston Street to approximately 21 northeasterly.				379 - 501, 412 - 480	1 9 02128 1 8		
02126	8				1		
Mercer Street, S.B., Public way, from Co Road between James O'Neill Street a Harbor Street to 172 Dorchester Street. 1 - 85	nd Old			Merlin Street, Dor., Public way, Athelwold Street to 537 Park Street.	17 14		
	5 2			02124	3		
2 - 52	5 02127 7 4			Merola Park, Dor., Public way, from op Cookson Terrace to 31 Crossman Street			
	2				7		
	5 02127			02126			
68 - 134, 89 - 133	7 6 2 5 02127			Merriam Street, W.R., Public way, Brookside Avenue to 5 Minton Street. Note; there is a branch to Merriam Str 16 Merriam Street to approximately northwesterly.	eet, from		
M I (D DD DIII)	1 4			02130			
Merchants Row, B.P., Public way, from C Street to between 84 and 92 State Street. 1 - 35, 2 - 54	3 6 1 1 02109			Merrill Street, Dor., Public way, from Street to 22 Glenarm Street. Odd	14 4 4 3		
37 - 45	3 1 1 1 02109			Even	02121 14 6 4 3 02121		
Mercier Avenue, Dor., Public way, fr Alicia Road to 1989 Dorchester Avenue. 02124	rom 76 17 43 7			Merrimac Street, B.P., Public wa opposite 150 Staniford Street to 50 Street.	y, from		
	C			02114	1		
Meredith Street, W.R., Public way, opposite 93 Clement Avenue to 55 K Street.				02114 Merritt Street, W.R., Private way, Custer Street to southeasterly.	11 96		
02132				02130	2		
Meridian Street, E.B., Public way, fr Andrew P. McArdle Bridge to between 144 Maverick Street near 46 Maverick Sc 1 - 167, 2 - 156	127 and			*Merton Place, Rox., Private way, f Centre Street to northwesterly.	From 137 11 17 10		
	1			02119			

Meshaka	Street	, W.R.,	fron	n 5316 V	Vashington
Street to	the E	Boston	and	Dedham	Boundary
Line.					

Public way, from 5316 Washington Street to approximately 322 feet southeasterly, northeasterly and southwesterly.

*Private way, from the end of the public way to the Boston and Dedham Boundary Line. 20 15 6 02132

Messinger Street, Dor., from 41 Livermore Street to 67 Woodhaven Street.

Public way, from 38 Brockton Street to 158 Colorado Street.

*Private way, from 67 Woodhaven Street to 37 Brockton Street and after an interval, from 159 Colorado Street to 146 Alabama Street and after an interval, from 83 Hebron Street to 41 Livermore Street.

Odd	18
	3
	5
	7
	02126
Even	18
	21
	5
	7
	02126

Metcalf Street, W.R., Public way, from 94
Durnell Avenue to 66 Penfield Street. 20
25
6

02131

Metropolitan Avenue, H.P., W.R., from a point approximately 425 feet northwest of 4407 Washington Street to 121 Pierce Street and after an interval, from 490 Truman Parkway to the Boston and Milton Boundary Line.

Public Way, from a point approximately 425 feet northwest of 4407 Washington Street to 121 Pierce Street and after an interval, from a point approximately 138 feet southeast of 490 Truman Parkway to 3 Edith Street and after an interval, from opposite 110 Beacon Street to the Boston and Milton Boundary Line.

*Private way, from 490 Truman Parkway to approximately 138 feet southeasterly and after an interval, from 4 Edith Street to 110 Beacon Street.

Ct.	
1 - 23, 2 - 26	20
	9
	5
	6
	02131
34 - 112, 39 - 265	18
	10
	5

vv u	110
116 - 434, 273 - 431	6/8 02131 18 9
439 - 631	5 6/8 02131 18 14
442 - 640	5 8 02136 18 8
641 - 769, 646 - 768	5 8 02136 18 15
840 - 982, 841 - 983	5 8 02136 18 16 5
Metropolitan Circle, H.P., Public way, from Metropolitan Avenue to approximately 1 northeasterly.	8 02136 om 230
02131 Meyer Court, W.R., Public way, from 43 Street to approximately 140 feet southwes	
12 02131	66
Meyer Street, W.R., Public way, from 6 Park Street to approximately 220 feet not of opposite 34 Catherine Street.	
Miami Avenue, W.R., from 43 Cass Stree	et to 64
Johnson Street. Public way, from 43 Cass Street to approxi 95 feet southwest of Earnshaw Street.	imately
*Private way, from the end of the public 64 Johnson Street.	way to 20 16
6 02132	6
*Miami Terrace, W.R., Private way, fr Miami Avenue to Powell Street.	rom 15 20 16 6
02132	U
Michael Road, Bri., Public way, from on the rear of 21 Rushmore Street to approximate 210 feet northwesterly.	pposite imately 22 99

	Street WdPr	ec Dist PWD Zip	Street	Wd	Prec Dist PWD	Zip
02135	4			02126	7	
Michaelangelo Sti	reet, B.P., Public way, from 48 to approximately 124 feet 3 21			Miles Street, Rox., Public way, from betwee and 92 Bragdon Street to 89 West Walnut Pa		
02113	1			10 02119		
	e, Dor., Public way, from 21 o opposite 102 Erie Street.			Milford Street, B.P., Public way, from Shawmut Avenue to 532 Tremont Street. 02118	3 72 1	
Even	02121 14 6 4 3 02121			Milk Street, B.P., Public way, from 70 East I Row to 310 Washington Street. 1 - 23	3 6 1	
	S.B., Public way, from 480 to 339 Dorchester Street. 7 52 5			2 - 22	2109 3 6 1 1	
02127				02	2108	
	Chsn., Public way, from 25 to 398 Main Street.			Mill Street, Dor., Public way, from 317 Free Street to 96 Victory Road.	port 16 23 7	
	1			02122	,	
Even	1 02129 2 6 1 1			*Millburn Place, B.P., Private way, from F Street between East Lenox Street and Newc Street to northwesterly.		
Middleton Street, Norfolk Street to 4 Odd	02129 Dor., Public way, from 393 4 Theodore Street.			*Miller Park, Rox., Private way, from Dudley Street to southwesterly.	473 8 57 3	
	4 7			02119	3	
Even	02124 14 5 4 7 02124			Millet Street, Dor., Public way, from 96 Har Street to 79 Southern Avenue. 1 - 55, 2 - 54	17 1 4 3	
	Oor., Public way, from opposite 5 Savin Hill Avenue. 13 10 3			64 - 100, 65 - 99	2124 17 3 4 7	
Midvale Road, V Corey Street to 11 6 02132	W.R., Public way, from 177 6 Maple Street. 20 18 6			104 - 152, 107 - 153	17 5 4 7 2124	
Mildred Avenue,	Dor., Public way, from 26 666 Norfolk Street. 18 24			Millicent Way, B.P., Public way, from Berkeley Street between Castle Court Village Court to opposite 136 Shawmut Aver	and	

Street	WdPrec	Dist PWD Zip	Street	Wd	Prec 1
Note; this way, is a public footway only.	5				61
	12 1			02110	1
02118					
Millmont Street, Rox., Public way, from Highland Street to opposite 46 Lambert Av					
	7			Milton Street, Dor., Public way, from	
10 02119				Hallet-Davis Street to approximately southwest of 4 Rangeley Street at the M	
Mills Street, Rox., Public way, from 25	Dale			Railroad near Fellsway Street. 1 - 111, 2 - 110	16
Street to 14 Rockland Street.	12			1 - 111, 2 - 110	11
	37 10				3
02119					7 02124
Millstone Road, H.P., from opposite	e 42			113 - 209, 114 - 192	16
Meadowview Road to 66 Prescott Street. Public way, from opposite 42 Meadowview to 1916 Hyde Park Avenue.	Road				12 3 7
*Private way, from 1916 Hyde Park Aver	ue to				02124
66 Prescott Street.	18 20			Milton Street, H.P., Public way, from 172 Park Avenue to Sprague Street at West	
5 02136	8			Street. Note; the portion of Milton Street, fro	
	70			Hyde Park Avenue to the Neponset	
Milton Avenue, Dor., Public way, from Gallivan Boulevard to near 8 Woodrow Avenue.				Parkway, is under the care, control and of the D.C.R.	custody
1 - 83, 2 - 50	17 7			55-59	18
	3				20 3
	7				8
64 - 86	02124 17				02136
	8				18 19
	3 7				3
(02124				8 02136
85 - 125, 90 - 118	17 10				18
	4				18 3
	7				8
120 - 196	02124 17				02136
120 130	4			*Milton Terrace, H.P., Private way, f	rom 44
	3 7			Milton Avenue to approximately 3	45 feet
(02124			southeasterly.	18 16
127 - 187	17 12			3	8
	4			02136	
(7 02124			Milwood Street, Dor., Public way, from Gallivan Boulevard to between 42	
Milton Avenue, H.P., from the Neponset Ri				Milton Street.	16
southeast of Prospect Street.				3	11 7
Public way, from 53 Beacon Street to n Prospect Street.	ear 8			02124	
Private way, from the Neponset River				*Milwood Terrace, Dor., Private way,	from 64
Pleasant Street and from near 8 Prospect to southeasterly.	Street 18			Milton Street to 36 Milwood Street.	16
•	16			3	11 7
5 02136	8			02124	,
	, .			Mina Way, Bri., Public way, from oppor	
*Milton Place, B.P., Private way, from Fo Court to opposite 160 Federal Street.	ederal 3			Washington Street to approximately 2 southwesterly.	222 feet 22

Dist PWD Zip

Street	WdPrec	Dist PWD Zip	Street	Wd	Prec Dist PWD	Zip
	49 4			Street to opposite 243 Lamartine Street.	11 66	
02135					2	
Minden Street, Rox., Public way, from	34 Day			02130		
Street to near 33 Walden Street.	10 66 2			Mishawum Street, Chsn., Public way, fr opposite 525 Main Street to between 547 a 572 Rutherford Avenue.		
02130					71	
Mindoro Street, Rox., Public way, from I				02129	1	
Street between Halleck Street and the M Railroad to Station Street between Street and the M.B.T.A. Railroad.				Mission Street, Rox., Public way, from Huntington Avenue to 16 Stockwell Street.	782	
Street and the M.B.1.21. Ramoud.	47			Odd Odd	10	
02120	10				3	
	Б				10	
Miner Street, B.P., Public way, from 843 Street to approximately 311 feet southeas the M.B.T.A. Railroad.				Even 02	10	
Odd	21				4 8	
	1 8				10	
	1			02	115	
Even	02215 21 2			Mission Park Drive, Rox., Private way, fropposite 830 Huntington Avenue to opposite St. Albans Road.		
	8			St. Albalis Roau.	48	
	1			02115	10	
	02215			02115		
*Minnie Court, S.B., Private way, from				Mitchell Street, S.B., Public way, from 232 (Colony Avenue to 217 West Ninth Street.	Old 7	
Street to easterly.	6 62			Colony Tronde to 217 West Times bucch	52	
	5			02127	5	
02127						
*Minot Park, Dor., Private way, from 245 Street to northwesterly.	5 Minot 16			Mitchell Bridge, Dor. Note; see Francis J. Mitchell Bridge.		
·	83 7			Mohawk Street, S.B., Public way, from General William H. Devine Way to opposite	32 26	
02124				Preble Street.	62	
Minot Street, Dor., Public way, from 40 of Street to 397 Neponset Avenue.				02127	5	
1 - 45, 2 - 42	16 10 3			*Moloney Street, W.R., Private way, from Moville Street to Webster Street between		
	7			Moville Street and Spring Street.	20	
49 - 207, 50 - 206	02122 16				56	
17 201, 30 200	9			02132	6	
	3 7			Monadnock Street, Dor., Public way, fr	om	
209 - 303	02122 16			opposite 52 Bird Street to 725 Dudley Street.	13 57	
	8			02125	3	
	3 7				55	
220 204	02124			Monastery Path, Bri., Public way, from Warren Street to approximately 874 f		
220 - 304	16 11			southwesterly.	21 99	
	3				4	
	7 02124			02135		
Minton Street, W.R., Public way, fr Brookside Avenue to 324 Amory Stre	om 53			Monastery Road, Bri., Public way, from Colborne Road to 160 Washington Street.	21	
after an interval, from opposite 288					11	

Street Wd	Prec Dist PWD Zip	Street	Wd	Prec Dist PWD	Zip
9 02135			Monsignor Reynolds Court, B.P., Private of from Monsignor Reynolds Way	vay, to	
Monks Street, S.B., Public way, from 686 Eas Seventh Street to 695 East Sixth Street.	5		southwesterly. Note; this way, is under the care, control custody of the B.H.A.	and 8	
82	2			12 1	
02127			02118		
Monmouth Square, E.B., at the junction of Brooks Street, Monmouth Street and White Street.			Monsignor Reynolds Way, B.P., Public v from 595 Harrison Avenue to opposite 1 Washington Street.	421 8 12	
02128			02118	1	
) 		Monsignor William J. Casey Highway, W from Arborway to the Forest Hills Rotary at Morton Street. Note; this highway, is under the care, cor and custody of the D.C.R. 11/19 8/10	113	
Even	[5/6 02130	2	
	l)		Monson Street, Dor., Public way, from Sturbridge Street to 20 Temple Street.	29 17 14	
Monponset Street, H.P., Public way, from 670 River Street to the Neponset River Reservation.)		3 02126	7	
5 58			Montague Street, Dor., Public way, from Ashmont Street to 19 Roslin Street.	10 17 94	
02126			02124	7	
Monsignor Albert A. Jacobbe Road, E.B., from a point approximately 175 feet northwest of Clipper Ship Lane to approximately 173 feet southeast of Clipper Ship Lane. Public way, from Clipper Ship Lane to approximately 173 feet southeasterly.	f t		Montana Street, Rox., Public way, from Cheney Street to 76 Georgia Street.	71 12 27 10	
*Private way, from Clipper Ship Lane to approximately 175 feet northwesterly.	[Montcalm Avenue, Bri., Public way, from Dustin Street to 62 Glencoe Street.		
02128			02135	4	
Monsignor Dennis F. O'Callaghan Way, S.B.			Montclair Avenue, W.R., Public way, from 1	569	
Public way, from near 28 General Lawrence J Logan Way to near 391 Old Colony Avenue.	7		Centre Street to 20 Colby Road. 1 - 81, 2 - 152	20 6	
02127				6 6	
Monsignor John J. O'Donnell Square, Dor., a the junction of Freeport Street and Neponse Avenue.	t 6		02 83 - 151	131 20 1 5	
3 02122	J		02	6 131	
Monsignor Patrick J. Lydon Way, Dor., Public way, from 581 Adams Street to 1848 Dorcheste Avenue.	r 6		Montebello Road, W.R., Public way, from Brookside Avenue to 475 Walnut Avenue. 1 - 31, 2 - 30	46 11 6 6	
02124			02	2 130	

Street	WdPrec	Dist PWD Zip	Street	Wd	Prec Dist PWI) Zip
32 - 112, 35 - 113	11 5			Montview Street, W.R., Public way, fro Corey Street to 137 Mt. Vernon Street.	om 152	
	7			1 - 89, 30 - 94	20	
	2 02130				12 6	
					6	
Montello Street, Dor., Public way, Arcadia Street to between 3 and 32					02132	
Street.	15			2 - 26	20 18	
	93				6	
02122	3				6 02132	
Monterey Avenue, Dor., from opp Almont Street to southwest of 119	oosite 45 Alabama			Monument Avenue, Chsn., Public way, f		
Street.				Main Street to 43 Monument Square. 1 - 11, 2 - 13	2	
Public way, from 5 Orlando Street to op Savannah Avenue.	oposite 67			,	1	
*Private way, from opposite 45 Almon	t Street to				1 1	
10 Orlando Street and after an interva-	l, from 67				02129	
Savannah Avenue to southwest of 119 Street.	Alabama 18			15 - 67, 18 - 60	2 3	
Street.	35				1	
00106	7				1	
02126					02129	
Montfern Avenue, Bri., Public way, Faneuil Street to 569 Washington Stree				Monument Court, Chsn., Public way, f Winthrop Street to approximately 25		
raneun Street to 309 washington Street	t. 22 79			southwesterly.	2	
02125	4			,	31	
02135				02129	1	
Montgomery Park, B.P., bounded by E Street, Montgomery Street, Tremont S				Monument Court, S.B., Private way, fron	160 H	
West Canton Street.	4			Street to easterly.	7	
	12				27 5	
02116	1			02127	3	
Montgomery Square, B.P., at the ju	nction of			Monument Square, Chsn., Public way,	at and	
Clarendon Street, Montgomery St	reet and			around the Bunker Hill Monument Groun	ıds.	
Tremont Street.	4 12			1 - 14, 31 - 50	2 3	
	1				1	
02116					1 02129	
Montgomery Street, B.P., Public way,				15 - 29, 16 - 28	2	
Tremont Street to 155 West Canton Street	eet. 4 12				4	
	1				1 1	
02116					02129	
Montmorenci Avenue, E.B., Public v Beachview Road at Drumlin Road to 2				Monument Square, W.R., at the junc		
Avenue.	1			Centre Street and South Street.	19	
	14			8/9	62	
1 02128	9			02120		
Montrose Street, Rox., Public way,	from 67			02130		
Moreland Street to 216 Warren Street.	12			Monument Street, Chsn., Public way, fr Medford Street to 21 Monument Square.	om 170 2	
	17			medicia cuest to 21 Monument Square.	41	
02119	10			02120	1	
Montvale Street, W.R., Public way,	from 85			02129	D 1	
Colberg Avenue to approximately	210 feet			Moody Street, Dor., Public way, from 9 Avenue to 14 Torrey Street.	Dunbar 17	
northwest of 11 Iona Street.	20			The state of the s	84	
	85 6			02124	7	
02131	-			02124		

Street	warrec Distr w D Zip	Silect Wu lifet
Moon Street, B.P., Public way, from 2 Street to 1 North Square.	29 Fleet	Morrell Street, W.R., from 23 Belle Avenue to 226 Spring Street.
Succe to 1 North Square.	11 1	Public way, from 23 Belle Avenue to 111 Laurie Avenue.
02113		*Private way, from 116 Laurie Avenue to 226
Moore Street, E.B., Public way, from 94 Street to near 119 William F. Mo		Spring Street. 20
Highway.	1 11	6 02132
1 02128	9	Morrill Street, Dor., Public way, from opposite 45 Bakersfield Street to 35 Pleasant Street. 13
*Moore Street, Rox., Private way, from 6 70 South Bay Avenue to opposi		63
Southampton Street.	8 22	02125 Morris Street, E.B., Public way, from 218
02110	1	Marion Street to 167 Putnam Street. 1
02118		51
Mora Street, Dor., Public way, from 110 Avenue to 839 Washington Street.	Milton 17	02128
4	10 7	*Morrison Street, W.R., Private way, from 35
02124		Coniston Road to 10 Weld Street. 20
Moraine Street, W.R., Public way, fr Centre Street at 435 South Huntington		02131
to 350 Jamaicaway.	19 36	Morrissey Boulevard, Dor. Note; see William T. Morrissey Boulevard.
02130	2	Morrow Road, Bri., Public way, from opposite
Moreland Street, Dor., Rox., Public wa 25 Brook Avenue to 136 Warren Street.	y, from	60 Glencoe Street to 256 Market Street. 22 69 4
1 - 73, 2 - 64	12 1	02135
	7 10	Morse Street, Dor., Public way, from Ronald Street between Brinsley Street and the M.B.T.A.
75 - 103	02119 12	Railroad to 156 Washington Street. 14
73 103	4 7	02121
	10	
68 - 128, 107 - 133	02119 8	Morton Place, E.B., Private way, from 24 Saratoga Street to northeasterly.
	7 7	61
	3/10 02119	02128
130 - 146, 135 - 145	8	*Morton Place, Rox., Private way, from 1430
	5 7	Tremont Street to southwesterly. 10 58
	10 02119	02120
Manage Band WB Bullians Grant 52		Morton Street, B.P., Public way, from 59
Morey Road, W.R., Public way, from 53 Road to 183 Weld Street.	20 66	Endicott Street to 54 Salem Street. 3
02131	6	02113
Morley Street, Rox., Public way, fi Highland Street to approximately 2 northwesterly.		Morton Street, Dor., W.R., Public way, from 445 Arborway to 1085 Washington Street. Note; the portion of Morton Street, from Forest
	57	Hills Street to Gallivan Boulevard, is under the care, control and custody of the MassDOT.
02119	10	1 - 141, 2 - 156 11 8
		6

Street	WdPrec Dist PWD Zip	Street	Wd	Prec Dist PWD	Zip
149 - 421	7 02130 19 7		From Canterbury Street to Cemetery Roswesterly side only.	19 11 5	
164 - 454	6 7 02130 12 7 7		*Morton Village Drive, Dor., Private way, fro opposite 900 Morton Street to the M.B.T. Railroad	om	
429 - 593	7 02130 14 8 4 7				
462 - 652, 595 - 619	02124 14 11 4 7		southeast of Sydney Street at the State Highwa	13 33	
623 - 705, 660 - 704	02126 14 14 4			94 19 11 6	
709 - 855, 760 - 864	7 02126 14 5 4		02131 Mossbank Footway, W.R., Public way, from Louder's Lane to opposite 169 Moss Hill Road		
712 - 864	7 02126 14 13 4		02130 Mossdale Road, W.R., Public way, from oppos	62	
869 - 915	7 02126 18 2		02130	26 2	
870 - 970	4 7 02126 17 10				
939 - 1069	4 7 02126 18 1 4			ter 17 13	
972 - 1184	7 02126 17 12 3		3 02124 Moulton Street, Chsn., Public way, from Bunl Hill Street between Hunter Street and Vi Street to Moulton Way.		
1071 - 1229	7 02126 17 14 3		02129	21	
1188 - 1232	7 02126 17 13 3				
	02126		Moultrie Street, Dor., Public way, from Allston Street to 592 Washington Street.	12 17	

102124 7	Street	WdPrec	Dist PWD Zip	Street	Wd	Prec Dist PWD	Zip
Multiply Avenue, Dor., Public vary, from 20 Elion Street, Dor., Public vary, from 20 Hollon Street, Dor., Public vary, from 30 Hollon Street, Dor., Public vary, from 30 Hollon Street to 27 Quancy Street. 112-120 21 Hollon Street, Dor., Public vary, from 30 Hollon Street, Dor., Public vary, from 44 Hollon Street, Dor., Public vary, from 44 Hollon Street, Dor., Public vary, from 44 Hollon Street, Dor., Public vary, from 45 Hollon Street, Dor., Public vary, from 20 Hollon Street, Dor., Public vary, from 21 Hollon Street, Dor., Public vary, from 22 Hollon Street, Dor., Pub					02121	2	
Eklon Street to 19 Mallon Road	02124	1					
Accessing 156 Fallou Avenue to 160 Woodrow 14	Mountain Avenue Dor Public way	from					
Avenue.	opposite 156 Ballou Avenue to 160 Wood	drow			Eldon Succe to 19 Manon Road.		
Mil. Calvary Road, W.R. Public way, from \$46		14				3	
Mic Calvary Road, W.R., Public way, from 846 Mountfair Perrace, H.P., Public way, from 746 Traman Parkway to approximately 280 feed southwesterery. 18	4				02121		
Mountfair Terrace, H.P., Public way, from 746 Truman Parkway to approximately 280 Feet southeasterty 18		/					
Truman Parkway to approximately 280 feet southeasterly. 18		746			Canterbury Street to 366 Cummins Highway.		
Southeasterly.							
Mic. Cushing Avenue to 40 Upham Avenue. 13					02131	_	
Cushing Avenue to 40 Upham Avenue. 13 3 3 3 3 3 3 3 3	_				Mt Cushing Terrace. Dor Public way from	20	
Mountfort Street, B.P. Public way, from 806		8					
Beacon Street to opposite 37 St. Mary's Street at the Boston and Brookline Boundary Line. 1 - 121, 2 - 100							
the Boston and Brookline Boundary Line 1 - 121, 2 - 100					02125	3	
1 - 121, 2 - 100		ci ai					
1							
112 - 120					Hammon Street to 327 Quincy Street.		
112 - 120							
1	0:				02125		
Solution Street Solution Solution Street Solution Solution Street Solution Solutio	112 - 120				Mt. Hood Road, Bri., Public way, from 10	642	
1					Commonwealth Avenue to 96 Corey Road.		
Moville Street, W.R., Public way, from 203 Mt. Hope Street, W.R., Public way, from 454 Hyde Park Avenue to approximately 550 feet southwest of 836 Canterbury Street at Mt. Hope Cemetery. 18					0		
Moville Street, W.R., Public way, from 203 Spring Street to Webster Street.	0.	-				4	
Spring Street to Webster Street. 20 56 6 6 6 6 6 6 6 6	Moville Street, WR Public way from	203				151	
Southwest of \$36 Canterbury Street at Mt. Hope Cemetery.							
Mozart Street, Rox., Public way, from 322							
Mozart Street, Rox., Public way, from 322 Centre Street to 109 Lamartine Street. 1 - 81	02132	6			Cemetery.		
Centre Street to 109 Lamartine Street. 1 - 81							
1-81		322			02131	2	
Bowdoin Street to 43 Robinson Street. 1 - 79		10			Mt Ida Paad Dar Public way from	281	
1-79		9				201	
Cleveland Street to approximately 455 feet northeasterly.						15	
2 - 96	0						
15							
State Stat		7			02		
85 - 95					2 - 34		
85 - 95	0.						
6 2 02130 Mt. Ash Road, H.P., Public way, from 61 Cleveland Street to approximately 455 feet northeasterly. 18 12 5 8 02136 Mt. Bowdoin Green, Dor., Public way, from opposite 8 Bowdoin Avenue to opposite 19 Bowdoin Avenue. Note; the green space, within the Laying Out of Bowdoin Avenue. 16 2 9 36 - 42, 83 - 115 15 9 9 4 4 4 4 5 7 4 4 5 15 15 15 15 15 15 15 15 15 15 15 15 1							
2 02130 Mt. Ash Road, H.P., Public way, from 61 Cleveland Street to approximately 455 feet northeasterly. 18 5 12 5 8 02136 Mt. Bowdoin Green, Dor., Public way, from opposite 8 Bowdoin Avenue to opposite 19 Bowdoin Avenue. Note; the green space, within the Laying Out of Bowdoin Avenue. 14 10 15 16 17 18 18 18 19 2122 At Ronan Park. 15 15 20 3 3 02122 Mt. Pleasant Avenue, Rox., Public way, from 251 Dudley Street to 409 Dudley Street. 1 - 89 8 4 4 10							
Mt. Ash Road, H.P., Public way, from 61 Cleveland Street to approximately 455 feet northeasterly. 18 12 5 02136 Mt. Bowdoin Green, Dor., Public way, from opposite 8 Bowdoin Avenue to opposite 19 Bowdoin Avenue. Note; the green space, within the Laying Out of Bowdoin Avenue. 14 44 Mt. Ash Road, H.P., Public way, from 61 02122 At Ronan Park. 15 4 44 Mt. Pleasant Avenue, Rox., Public way, from 251 Dudley Street to 409 Dudley Street. 1 - 89 8 4 7					36 - 42, 83 - 115		
Mt. Ash Road, H.P., Public way, from 61 Cleveland Street to approximately 455 feet northeasterly. 18 12 5 12 5 18 02136 Mt. Bowdoin Green, Dor., Public way, from opposite 8 Bowdoin Avenue to opposite 19 Bowdoin Avenue. Note; the green space, within the Laying Out of Bowdoin Avenue. 14 10 Mt. Pleasant Avenue, Rox., Public way, from 251 Dudley Street to 409 Dudley Street. 1 - 89 8	0:						
Cleveland Street to approximately 455 feet northeasterly. 18 12 5 8 02136 Mt. Bowdoin Green, Dor., Public way, from opposite 8 Bowdoin Avenue to opposite 19 Bowdoin Avenue. Note; the green space, within the Laying Out of Bowdoin Avenue. 14 15 15 41 41 41 41 41 41 41 41 41 41 41 41 41	Mt Ash Road HP Public way from	61					
northeasterly. 18 12 5 8 02136 Mt. Bowdoin Green, Dor., Public way, from opposite 8 Bowdoin Avenue to opposite 19 Bowdoin Avenue. Note; the green space, within the Laying Out of Bowdoin Avenue. 14 15 9 12 9 13 02122 Mt. Pleasant Avenue, Rox., Public way, from 251 Dudley Street to 409 Dudley Street. 1 - 89 8 1 - 89 8 1 - 80 1 - 89 1 - 89 1 - 89 1 - 89 1 - 89							
5 8 8 3 3 02136 Mt. Bowdoin Green, Dor., Public way, from opposite 8 Bowdoin Avenue to opposite 19 Bowdoin Avenue. Note; the green space, within the Laying Out of Bowdoin Avenue. 14 4 4 4 4 4 4 4 10		18			At Ronan Park.		
Mt. Bowdoin Green, Dor., Public way, from opposite 8 Bowdoin Avenue to opposite 19 Bowdoin Avenue. Note; the green space, within the Laying Out of Bowdoin Avenue. 14 4 4 4 4 4 4 4 4 4 4 4 4 4 4 4 4 4 4	5						
Mt. Bowdoin Green, Dor., Public way, from opposite 8 Bowdoin Avenue to opposite 19 Bowdoin Avenue. Note; the green space, within the Laying Out of Bowdoin Avenue. 14 4 10 10 Mt. Pleasant Avenue, Rox., Public way, from 251 Dudley Street to 409 Dudley Street. 1 - 89 8 4 7 10		8					
opposite 8 Bowdoin Avenue to opposite 19 Bowdoin Avenue. Note; the green space, within the Laying Out of Bowdoin Avenue. 14 4 10 Mt. Pleasant Avenue, Rox., Public way, from 251 Dudley Street to 409 Dudley Street. 1 - 89 8 4 7 10		c			02	122	
Bowdoin Avenue. 14 4 7 10	opposite 8 Bowdoin Avenue to opposite				251 Dudley Street to 409 Dudley Street.		
7 10 To	Note; the green space, within the Laying O	ut of			1 - 89		
10	Bowdoin Avenue.						
02119		44				10	
					02	119	

Street	WdPrec	Dist PWD Zip	Street	Wd	Prec	Dist PWD	Zip
2 - 76	8 3 7			Mt. Vernon Street, Chsn., Public v Adams Street and Lowney approximately 115 feet north of M	Way to It. Vernon		
	10 02119			Avenue.	2 31		
80 - 146, 95 - 149	8				1		
	7 7			02129			
	10 02119			Mt. Vernon Street, Dor., Public way, Boston Street to Columbia Road at the Expressway (General Casimir Pulask	Southeast		
*Mt. Pleasant Place, Rox., Private 291 Dudley Street to southwesterly.	way, from 8 37			section) and after an interval, from O Avenue under Columbia Road to appr 3,700 feet southeasterly at the Ca	roximately		
02119	10			Pumping Station. Note; the portion of Mt. Vernon Street Colony Avenue under Columbia			
Mt. Pleasant Street, H.P., Public wa Pond Street to 119 Summit Street.	18			William T. Morrissey Boulevard, is care, control and custody of the D.C.R	under the		
5	16 2			1 - 39, 2 -38	7 9		
02136	2				2		
*Mt. Pleasant Terrace, Rox., Private	way from				3 02125		
39 Mt. Pleasant Avenue to approximate				44 - 122, 51 - 59	02123 7		
feet southwesterly.	8				8		
	47 10				2 3		
02119	10				02125		
Mt. Vernon Avenue, Chsn., Public wa	ry, from 63			260 - 400, 263 - 385	13 3		
Chestnut Street to 1 Mt. Vernon Street	i. 2 31				3 3		
02129	1				02125		
*Mt. Vernon Place, B.P., Private	way, from			Mt. Vernon Street, W.R., Public way, Centre Street to 100 Vermont Street.	from 1977		
opposite 5 Joy Street to approximate northeasterly.	5			1 - 211, 48 - 210	20 12		
	38 1				6 6		
02108				2 0	02132		
*Mt. Vernon Square, B.P., Private	• .			2 - 8	20 5		
Public Alley No. 301 at the rear of 1 Street to Public Alley No. 301 at					6 6		
Street.	5 58			16 - 42	02132 20		
	1			10 42	13		
02108					6 6		
Mt. Vernon Street, B.P., Public way, f					02132		
G. Mugar Way to near 75 Hancock St. 16 - 104, 31 - 95	5 3			Mt. Washington Place, S.B., Private 413 East Eighth Street to southerly.	7		
	8 1				32 5		
	02108			02127			
97 - 167, 106 - 168	5 5 8			*Mt. Washington Way, S.B., Private A Street between Binford Street and			
	1 02108			to Channel Center Street.	6 12		
Mt. Vernon Street, Bri., Public way Academy Hill Road to 98 Foster Street				02210	5		
•	99 4			Mugar Way, B.P. Note; see David G. Mugar Way.			
02135				Mullins Way, B.P.			

Note; see William E. Mullins Way.		Murphy Footway, Bri. Note; see Reverend James J. Murphy Footway.
Mulvey Street, Dor., Public way, from 90 Mattapan Street to 641 Walk Hill S		*Murray Avenue, Rox., Private way, from 95 Blue Hill Avenue to northwesterly. 12
02126	,	47
Mulvey Terrace, Rox., Private way		02119
Marcella Street to northeasterly.	11 17 10	Murray Court, E.B., from 31 Orleans Street to southeasterly. Public way, from 31 Orleans Street to
02119		approximately 232 feet southeasterly.
Munroe Street, Rox., Public way, Humboldt Avenue to opposite 21 Avenue.	5 Walnut	Private way, from the end of the public way to southeasterly.
1 - 90	12 2	02128
	7 10 02119	Murray Way, S.B. Note; see Francis J. Murray Way.
65 - 97	12 5	Murray Hill Road, W.R., Public way, from 98 Florence Street to 4174 Washington Street. 19
	7 10 02119	5 02131
92 - 116	12 8 7	Museum Road, Rox., Public way, from 230 Fenway to 465 Huntington Avenue. 4
	10 02119	97 10
99 - 115	12	02115
	3 7 10 02119	Museum Square, Rox., at the junction of Forsyth Way, Hemenway Street, Huntington Avenue and Parker Street. 4 97
*Munson Street, B.P., Private way, Beacon to approximately 147 feet sou		02115
2	21 81	Music Hall Place, B.P., Private way, from 15 Winter Street to northeasterly. 3 61
02215		1
Murdock Street, Bri., Public way,		02108
Cambridge Street to opposite 145 Nor Street. 1 - 15, 2 - 68	rth Beacon 22	Myles Standish Road, W.R., Public way, from 222 La Grange Street to St. Theresa Avenue between Brier Road and John Alden Road. 20
	3 9	56
	4	02132
17 - 157, 72 - 156	02135 22 6	Myopia Road, H.P., Public way, from 102 Austin Street to 252 West Street. 18
	9 4 02135	5 02136
*Murdock Terrace, Bri., Private opposite 68 Murdock Street to souther	way, from asterly. 22 69	Myrick Street, Bri., Public way, from 53 Coolidge Road to 121 Franklin Street. 22 19 4
02135	4	02134
Murphy Court, B.P., Private way, Commercial Street to 351 North Street		Myrtle Street, B.P., Public way, from 57 Hancock Street to 86 Revere Street. 1 - 45 3 6
02112		T. Control of the con

Street WdPre	e Dist PWD Zip	Street	Wd	Prec Dist PWD	Zip
1			Somerville Boundary Line.	2	
1				71	
02114				1	
2 - 92 5			02129		
3			36		
8			*Mystic Place, Chsn., Private way, 1	from 36	
1			Cook Street to northwesterly.	2	
02114				51	
49 3			00100	1	
5			02129		
8			Mystic Street, B.P., Public way, from	m 1478	
02114			Washington Street to 1514 Washington S		
57 - 135, 98 - 136				12	
37 - 133, 98 - 130 3				1	
8			02118		
1			Mystic Street Chan Dublic way fr	om 222	
02114			Mystic Street, Chsn., Public way, fr Bunker Hill Street to opposite 281		
			Street.	viculoiu	
Myrtle Street, W.R., Public way, from 655			Odd	2	
Centre Street to 28 Pond Street. 19			- Cuu	4	
56 2				1	
02130				1	
02130				02129	
Myrtlebank Avenue, Dor., Public way, from 539			Even	2	
Gallivan Boulevard to Hill Top Street between				5	
Lenoxdale Avenue and Rockne Avenue. 16				1	
12				1	
3 7				02129	
02124			Mystic River Bridge, Chsn., Chelsea.		
Mystic Avenue, Chsn., Public way, from Main Street at Dorrance Street to the Boston and			Note; see Maurice J. Tobin Bridge.		

Wd

Prec Dist PWD Zip

N Street, S.B., Public way, from 1764 Columbia Road to near 815 East Second Street. 39 - 75, 40 - 76 6 7 2 5	Nashua Street, B.P., from Charles Street at Leverett Circle to Lomasney Way. Note; this street, is under the care, control and custody of the D.C.R. 3 58
02127	02114
80 - 160, 85 - 163 6 8 2 5 02127	Nason Place, Chsn., Private way, from 66 Tremont Street to northeasterly and southeasterly. 2 21
168 - 226, 179 - 225 7 1	02129
2 5 02127	Nassau Street, B.P., Public way, from Ash Street to opposite 200 Harrison Avenue. 3 82
Nahant Avenue, Dor., Public way, from 656 Adams Street to 27 Newhall Street. 16 93	02111 No. 1
93 7 02122	National Street, S.B., Public way, from 469 East Fourth Street opposite 124 Dorchester Street to 26 Thomas Park.
Nancia Street, E.B., Public way, from 127 St.	42
Andrew Road to 174 Bayswater Street. 1	02127
1 02128	*Navarre Place, H.P., Private way, from 83 Navarre Street to northwesterly. 18
*Nantasket Avenue, Bri., Private way, from between 27 and 39 Union Street to 198 Washington Street.	02136 85 8
Odd 22 3 9 4 02135 Even 21	Navarre Street, H.P., W.R., from opposite 965 Canterbury Street at 2 Clare Avenue to Meacham Street. Public way, from opposite 965 Canterbury Street at 2 Clare Avenue to approximately 580 feet southwest of 39 Ramsdell Avenue.
11 9 4 02135	*Private way, from the end of the public way to Meacham. 1 - 82 18
Napier Park, Dor., Public way, from 422 Savin Hill Avenue to approximately 200 feet southeasterly. 13	83 - 150 83 - 83 - 83 - 83 - 83 - 83 - 83 - 83 -
02125	5
Naples Road, Bri., Public way, from 1066 Commonwealth Avenue to the Boston and Brookline Boundary Line. 21 39 4 02146	Navillus Terrace, Dor., Public way, from 411 Bowdoin Street and 6 Winter Street to approximately 241 feet southeasterly. 15
Narragansett Street, Dor., Public way, from 30	02122
Chickatawbut Street to 45 Minot Street. Odd 16 9 3 7 02122 Even 16	*Nay Street, E.B., Private way, from 477 Meridian Street to approximately 528 feet southeasterly. 1 81
10 10 3 7 02122	Nazing Court, Rox., Private way, from opposite 106 Maple Street to northwesterly.

Street	WdPrec	Dist PWD Zip	Street	Wd	Prec Dist PWD
	77				7
02121	3			53 - 161, 64 - 172	02122 16
Nazing Street, Rox., Public way, from 54	9 Blue			05 101, 01 112	5
Hill Avenue to 108 Maple Street.	12				3 7
	77 3				02122
02121	3			163 - 263, 174 - 262	16 7
Neal Court, Chsn., Private way, from	Short				3
Street to southeasterly.	2 71				7 02122
	1			264 - 500, 265 - 429	16
02129					10
Nearen Row, Chsn., Public way, from o	-				7
85 Ferrin Street to 12 Tremont Street.	2 41			457 - 499	02122 16
00100	1			,	12
02129					3 7
*Necco Court, S.B., Private way, from					02122
Street to approximately 280 feet northy Necco Street.	vest of 6			Neponset Avenue, H.P., from 28 B	rush Hill
	12			Terrace to opposite 763 Truman Parkw	
02210	5			Public way, from opposite 763 Truman to approximately 589 feet southeas	
*Necco Street, S.B., Private way, fro				Summit Street and 6 Washington Street Private way, from the end of the public	
Melcher Street to approximately 34 southwest of Necco Court.	0 feet 6			Brush Hill Terrace. 3 - 47, 4 - 42	18
southwest of Neeco Court.	12			,	18
02210	5				5 8
	C			54 120 55 110	02136
Needham Road, H.P., Public way, Wakefield Avenue and 168 Washington S				54 - 128, 55 - 119	18 17
Cranmore Road and Garfield Avenue					5
Boston and Milton Boundary Line.	18 17				8 02136
5	8			Neponset Avenue, W.R., Public w	
02136 Neillian Crescent, W.R., Public way, fro	om 331			Bourne Street opposite 628 Canterbury 410 Hyde Park Avenue.	
Pond Street to 411 Pond Street.	19 26			Odd	18 7
	2				5
02131					2 02131
Nelson Street, Dor., Public way, from Norfolk Street at 2 Corbet Street to oppose				Even	19
Selden Street.	17				12 6
4	10 7				2
4 02124	/				02131
Neponset Avenue, Dor., Public way, fro	m 354			*Neponset Court, W.R., Private way,	from 76
Adams Street at Parkman Street to the and Quincy Boundary Line (within the No.				Neponset Avenue to northeasterly.	19 12
River).	-			6 02131	2
Note: the portion of Neponset Avenue Gallivan Boulevard at Neponset Circle	to the				2
Boston and Quincy Boundary Line (wit	hin the			Neponset Field Lane, H.P., Public v Poydras Street between Belnel R	
Neponset River), is under the care, cont custody of the D.C.R.	ioi and			Tchapitoulas Street to approximately	593 feet
1 - 45, 2 - 58	16			southeasterly.	18 55
	2 3			00107	8
	-			02126	

Zip

	Street	WdI
River Street to interval, from 182 Boston and Milton	ay, is under the car	after an nue to the
1 - 301, 54 - 9		18 20 5 8
2 - 50		02136 18 19 5
94 - 190		8 02136 18 19 5
		02136
Neptune Circle, Horace Street to 1	E.B., Public way, 7 Horace Street.	from 11 1 11
1 02128		9
	B., Public way, from to approximately	100 feet 1
1 02128		10 9
Saratoga Street t Frankfort Street ar	E.B., Public way, o the M.B.T.A. Rand from the M.B.T.A eet to Logan Int	ailroad at Railroad ernational 1
1 02128		10 9
	Private way, from ngwood Avenue to	
8 02215		10 10
Riverway and 110 and Brookline Box	-	he Boston
custody of the D.C	is under the care, co C.R.	ontrol and 4 10
8 02146		10
	Oor., Public way, o 130 Gallivan Bould	
02124		,
	Public way, from 2 ately 428 feet south	

```
*Nevins Hill Way, Bri., Private way, from 25
 Fidelis Way to approximately 639 feet
 northeasterly.
                                          21
                                          99
                                          4
 02135
New Street, E.B., Public way, from 1 Maverick
 Street to 20 Sumner Street.
                                          41
                                           9
 02128
Newacre Road, H.P., Public way, from 112
Garfield Avenue to 48 Washington Street.
                                           17
 5
                                           8
 02136
New Bedford Street, H.P., from 131 Beacon
Street to the Boston and Milton Boundary Line
 and after an interval, from the Boston and
 Milton Boundary Line to opposite 975
 Metropolitan Avenue.
Public way, from 131 Beacon Street to
approximately 550 feet southeasterly.
*Private way, from end of public way to the
 Boston and Milton Boundary Line and after an
 interval, from the Boston and Milton Boundary
 Line to opposite 975 Metropolitan Avenue. 18
                                           16
 5
                                          8
 02136
Newbern Street, W.R., Public way, from 140
 Carolina Avenue to 36 Elm Street.
                                           19
                                          46
                                          2
 02130
Newburg Street, W.R., Public way, from 172
Belgrade Avenue to 724 West Roxbury Parkway.
     1 - 49, 2 - 52
                                           20
                                            2
                                            6
                                       02131
     60 - 168, 61 - 171
                                           20
                                            8
                                            5
                                            6
                                       02131
Newbury Street, B.P., Rox., Public way, from 15
 Arlington Street to Charlesgate East and after an
 interval, from 20 Charlesgate West to opposite 1
 Brookline Avenue.
     1 - 107, 2 - 106
                                            5
                                            6
                                            8
                                       02116
     108 - 198, 109 - 199
                                            5
                                            7
                                            8
                                            1
                                       02116
```

21

Street	WdPrec	Dist PWD Zip	Street	Wd	Prec Dist PWD	Zip
200 - 282, 201 - 279	5 8 8 1			Public way, from 14 Addington Road Furbush Road and after an interval, from a approximately 260 feet northeast of 91 Grange Street to 911 La Grange Street.	point	
281 - 361, 284 - 370	02116 5 9 8			*Private way, from 10 Furbush Road to a approximately 260 feet northeast of 91 Grange Street.		
371 - 649, 374 - 560	1 02115 5 10			6 02132 *Newhall Place, Dor., Private way, from	6 n 64	
	8 1/10 02115			Nahant Avenue to northwesterly.	16 93 7	
Newcastle Court, B.P., Private way, Columbus Avenue to northwesterly.	9			02122 Newhall Street, Dor., Public way, from	549	
02118	37 1			Ashmont Street to 80 Pierce Avenue. Odd	16 9	
Newcastle Road, Bri., Public way, f Faneuil Street to 35 Hobson Street.	From 221 22				3 7	
9 02135	10 4			Even 0	2122 16 10	
Newcastle Street, Dor., Private way, Hallowell Street to 160 Savannah Aven				0	3 7 2122	
5 02126	7			New Haven Street, W.R., Public way, from Northdale Road to 215 Stimson Street.	m 70 20 15	
New Chardon Street, B.P., Public way, Cambridge Street to North Washingtor the John F. Fitzgerald Expressway	Street at			6 02132	6	
Road. 02114	3 61 1			New Heath Street, Rox., Public way, from Centre Street to Columbus Avenue bet Cedar Street and Heath Street and afte interval, from 166 Terrace Street to Parker S	ween er an	
Newcomb Street, B.P., Public was Harrison Avenue between East Lenox S Thorndike Street to 1904 Washington S	Street and street. 8			at General Heath Square. 1 - 29, 2 - 28	11 1 7	
02118	37 1			31 - 65	10 2130 10	
Newcroft Circle, Dor., Public way, from 296 River Street to opposite 308 River	Street. 18			31 03	5 8 10	
02126	44 7			32 - 66	2130 10	
New Cypher Street, S.B., Public way Street between Summer Street and V Street to the South Boston Haul Road.	Vest First 6			0	7 6 10 2130	
02127	12 5			Newhill Place, S.B., Public way, from 603 Third Street to approximately 150 feet south	nerly.	
New England Avenue, Dor., Public v 129 Norfolk Street at Woodrow Aven Talbot Avenue.				02127	65 25	
	54 7			Newkirk Street, Dor., Public way, from		
02124				Neponset Avenue to approximately 64 northeast of 21 Manley Street.	16	
Newfield Street, W.R., from 14 Adding to 911 La Grange Street.	gion Koad				23	

Wd

Prec Dist PWD Zip

02122

Newland Place, B.P., Private way, from Newland Street between 32 Rutland Street and opposite 104 West Concord Street to Private Alley No. 707 between 80 Rutland Street and 157 West Concord Street. 9

27 1

02118

Newland Street, B.P., from 1 San Juan Street to 105 West Springfield Street.

Public way, from 1 San Juan Street to 27 Rutland Street and after an interval, from 104 West Concord Street to 105 West Springfield Street.

Private way, from 32 Rutland Street to opposite

104 West Concord Street.

1 - 77, 2 - 80	9
	1
	2
	1
	02118
79 - 115, 82 - 116	9
	2
	7
	1
	02118

*Newman Place, Rox., Private way, from 349 Dudley Street to southwesterly. 8 77

10

02119

Newmarket Square, Rox., Public way, from Massachusetts Avenue to Southampton Street.

Note; there is a branch to Newmarket Square, from a point approximately 800 feet northeast of 1024 Massachusetts Avenue and from a point approximately 416 feet southwest of 225 Southampton Street to Theodore A. Glynn Way.

> 86 71

02118

New Park Avenue, W.R., Public way, from 163 Beech Street to 674 West Roxbury Parkway. 20 85 6

02131

Newport Street, Dor., Public way, from 53 Crescent Avenue to opposite 47 Harbor View Street. 13 73

3

02125

New Rutherford Avenue, Chsn., Public way, from North Washington Street near City Square to Rutherford Avenue near West School Street.

2 1/6 11

Nizon Street, Dur., Public way, from opposite 80 - 278, 127 - 279 8 181 185 Centre Street to 36 Mülher Street. 17	Street	WdPrec	Dist PWD Zip	Street	Wd	P	rec Dist PWD	Zip
Nixon Street, Dor., Public way, from opposite 185 Centre Street to 56 Mather Street. Odd	02120	2						
185 Centle Street to 36 Mather Street.		unnagita			80 - 278, 127 - 279			
Odd 17								
A	Odd					3	3	
Even 02124 6 6 7 3 3 3 02125 7 7 9 16 16 16 17 3 3 3 1 02125 7 7 9 16 16 16 17 7 9 16 16 16 16 17 7 9 16 16 16 16 16 17 9 16 16 16 16 16 16 16 16 16 16 16 16 16		4			280 - 284 281 - 283			
Even						(6	
Norther Street in Street	Even	16						
*Noah Street, H.P., Private way, from opposite 86 Roanoke Road to 83 Wood Avenue. 18 65 8 02126 *Noble Court, E.B., Private way, from 369 Summer Street to southwesterly. 11 02128 *Norfolk Court, E.B., Private way, from 369 Summer Street to southwesterly. 11 02128 *Norfolk Street to northwesterly. 124 02128 *Norfolk Street to northwesterly. 130 02128 *Norfolk Street to northwesterly. 140 02128 *Norfolk Street to northwesterly. 151 02126 *Norfolk Street to northwesterly. 162 02126 *Norfolk Street to northwesterly. 17 02126 *Norfolk Street, Dor., Public way, from 1410 Blue Hill Avenue to 605 Washington Street. 1 - 137 17 17 17 17 17 18 02125 *Nonautur Street, Bri., Public way, from 2 17 18 02124 *Nonautur Street, Bri., Public way, from 71 *Nonquit Street, Dor., Public way, from 713 Dudley Street to approximately 369 feet southwesterly. 13 02125 *Norrows Place, S.B., Public way, from 616 Fast Eighth Street to approximately 125 feet northerly. 22 33 34 02127 *Norfolk Street to approximately 125 feet northerly. 25 02127 *Norrows Place, S.B., Public way, from 98 East Cottage Street to opposite 121 Hampden Street. 3 4 02126 *Norfolk Street to opposite 121 Hampden Street. 3 4 02126 *Norrows Place, S.B., Public way, from 98 East Cottage Street to opposite 121 Hampden Street. 3 4 02126 *Norfolk Street to opposite 121 Hampden Street. 4 02126 *Norfolk Street to opposite 121 Hampden Street. 4 02126 *Norfolk Street to opposite 121 Hampden Street. 4 02126 *Norfolk Street to opposite 121 Hampden Street. 4 02126 *Norfolk Street to opposite 121 Hampden Street. 4 02126 *Norfolk Street to opposite 121 Hampden Street. 5 7 4 8 9 02126 *Norfolk Street to opposite 121 Hampden Street. 1 - 173, 2 - 76 8 9 02126 *Norfolk Street to opposite 121 Hampden Street. 1 - 123 8 9 02126 *Norfolk Street to opposite 121 Hampden Street. 1 - 173, 2 - 76 8 9 02126 *Norfolk Street to opposite 121 Hampden Street. 1 - 123 8 02126 *Norfolk Street to opposite 121 Hampden Street. 1 - 123 8 02126 *Norfolk Street to opposite 121 Hamp					205 251			
*Noah Street, H.P., Private way, from opposite 86 Roanoke Road to 83 Wood Avenue. 18		7			283 - 351			
*Noah Street, H.P., Private way, from opposite 86 Roanoke Road to 83 Wood Avenue. 18 6 286 - 352 7 7 9 9 9 9 9 9 9 9 9 9 9 9 9 9 9 9 9								
Collaboration Collaboratio								
Norfolk Court, E.B., Private way, from 369 Summer Street to southwesterly.	86 Roanoke Road to 83 Wood Avenue.				286 - 352			
*Noble Court, E.B., Private way, from 369 Sumner Street to southwesterly.	02126	8				2	2	
*Norloik Court, E.B., Private way, from 369 Summer Street to southwesterly. 1 1 9 02128 *Norloik Street to northwesterly. 1 1 9 02126 *Norloik Street to northwesterly. 1 8 24 7 *Nonantum Road, Bri., from Brooks Stree near North Beacon Street to the Boston and Newton Boundary Line. Note: this is a park road, is under the care, control and custody of the D.C.R. 2 2 4 4 02135 *Norloik Street, Dor., Public way, from 1410 Blue Hill Avenue to 605 Washington Street. 1 - 137 1 7 02124 *Nonantum Street, Bri., Public way, from 2 1 Tremont Street and 618 Washington Street to the Boston and Newton Boundary Line. 49 02124 02135 *Norloik Street, Dor., Public way, from 2 1 Tremont Street and 618 Washington Street to the Boston and Newton Boundary Line. 49 02124 02135 *Norloik Street, Dor., Public way, from 71 Nonquit Street, Dor., Public way, from 713 Dudley Street to approximately 369 feet southwesterly. 13 02125 *Norrons Place, S.B., Public way, from 616 East Eighth. Street to approximately 125 feet northerly. 2 7 02127 *Norrons Place, S.B., Public way, from 98 East Cottage Street to opposite 121 Hampden Street. 1 - 73, 2 - 76 8 02124 *Norrons Place, S.B., Public way, from 98 East Cottage Street to opposite 121 Hampden Street. 1 - 77 4 480 - 612, 529 - 601 18 02124 77 - 123 8 02119 77 - 123 8 02119 77 - 123 8 02119 77 - 123 8 02119 77 - 123 8 02119 77 - 123 8 02126 487 - 523 14								
11 9 Norfolk Street to northwesterly. 18 24 7 7 1 1 1 2 2 7 7 1 2 2 2 1 2 2 2 2 3 2 2 3 2 2					4			
O2128	Summer Street to Southwesterry.	11						
Nonantum Road, Bri., from Brooks Street near North Beacon Street to the Boston and Newton Boundary Line. Note; this is a park road, is under the care, control and custody of the D.C.R. 22 79 4 7	02128	9			Troffolk Succession Install Westerry.	24	4	
North Beacon Street to the Boston and Newton Boundary Line. Note: this is a park road, is under the care, control and custody of the D.C.R. 22		oat naar			02126	7		
Hill Avenue to 605 Washington Street. 1-137 17 17 17 17 17 17 17	North Beacon Street to the Boston and I					1410 Blu	e	
control and custody of the D.C.R. 22	Boundary Line. Note: this is a park road is under the	ne care			Hill Avenue to 605 Washington Street.			
Nonatum Street, Bri., Public way, from 2 2-144 17 17 17 17 18 18 18 18	control and custody of the D.C.R.	22			1 - 137			
Nonantum Street, Bri., Public way, from 2 2-144 17 17 17 18 18 18 18 18						4	4	
Tremont Street and 618 Washington Street to the Boston and Newton Boundary Line. 22	02135	·					•	
Boston and Newton Boundary Line. 22 49 49 77 49 139 - 317, 146 - 250 17 7					2 - 144			
49 4 02124 02135 139 - 317, 146 - 250 17 Nonquit Street, Dor., Public way, from 713 4 Dudley Street to approximately 369 feet southwesterly.								
139 - 317, 146 - 250 17 7 7 7 7 7 7 7 7								
Nonquit Street Dor., Public way, from 713 4 4 57 7 57 57 57 57	02135	4			139 - 317, 146 - 250	17	7	
Dudley Street to approximately 369 feet southwesterly.	Nonquit Street, Dor., Public way, fro	om 713						
Street to approximately 125 Feet northerly. Street to approximately 125 Feet northerly. Street to approximately 125	Dudley Street to approximately 36	9 feet				7	7	
02125 Norcross Place, S.B., Public way, from 616 East Eighth Street to approximately 125 feet northerly. 7 02127 Norfolk Avenue, Dor., Rox., Public way, from 98 East Cottage Street to opposite 121 Hampden Street. 1 - 73, 2 - 76 8 02124 7 480 - 612, 529 - 601 18 7 7 7 7 7 7 7 7 7 7 7 7 7	southwesterly.				260 - 320			
Norcross Place, S.B., Public way, from 616 East Eighth Street to approximately 125 feet northerly. 7 02127	02125	3				10	0	
Eighth Street to approximately 125 feet northerly. 7 1337 - 393 14 13 22 5 02127 Norfolk Avenue, Dor., Rox., Public way, from 98 East Cottage Street to opposite 121 Hampden Street. 1 - 73, 2 - 76 8 7 02124 13 322 44 45 47 480 - 612, 529 - 601 18 77 77 78 79 79 79 79 79 79 7		16 East						
13 22 4 4 5 5 6 2127 02127 Norfolk Avenue, Dor., Rox., Public way, from 98 East Cottage Street to opposite 121 Hampden 5 5 Street. 1 - 73, 2 - 76 8 7 7 480 - 612, 529 - 601 18					337 303			
5 02127 Norfolk Avenue, Dor., Rox., Public way, from 98 East Cottage Street to opposite 121 Hampden Street. 1 - 73, 2 - 76 8 7 7 8 7 92124 480 - 612, 529 - 601 18 77 - 123 8 7 5 02126 7 02126 7 487 - 523	northerly.				337 - 373			
02127 Norfolk Avenue, Dor., Rox., Public way, from 98 East Cottage Street to opposite 121 Hampden 342 - 472, 401 - 481 14 Street. 4 1 - 73, 2 - 76 8 7 3 02124 7 480 - 612, 529 - 601 18 3 2 02119 4 77 - 123 8 7 5 02126 7 487 - 523 14								
East Cottage Street to opposite 121 Hampden Street. 1 - 73, 2 - 76 8 7 3 02124 7 480 - 612, 529 - 601 18 77 - 123 8 77 - 123 8 7 02126 7 487 - 523						02124	4	
1 - 73, 2 - 76	East Cottage Street to opposite 121 Ha				342 - 472, 401 - 481	4	5	
7 480 - 612, 529 - 601 18 3 2 02119 4 77 - 123 8 7 5 02126 7 487 - 523 14						7	7	
3 2 02119 4 77 - 123 8 7 5 02126 7 487 - 523 14					480 - 612, 529 - 601			
77 - 123 8 7 5 02126 7 487 - 523 14		3				2	2	
5 02126 7 487 - 523 14	77 - 123					7	7	
		5			187 523			
		,			TO 1 - 323			

Street WdP	rec Dist PWD Zip	Street	Wd	Prec Dist PWD	Zip
4			1 - 27, 2 - 56	3	
7			1 27,2 30	6	
02126 620 - 628 18				1 1	
620 - 628 18 3				02109	
5			31 - 173	3	
7 02126				1 1	
				1	
Norfolk Street, Rox., Public way, from opposite 25 Highland Street to 19 Lambert Avenue. 9				02109	
23 Highland Street to 19 Lambert Avenue. 9			60 - 174	3 3	
3				1	
02119				1	
*Norfolk Terrace, Rox., Private way, from 207			175 - 369, 200 - 382	02109 3	
Norfolk Street to approximately 200 feet			173 - 309, 200 - 382	1	
northwesterly at the M.B.T.A. Railroad. 17				1	
7				1 02113	
02124			176 - 192	3	
Normandy Street, Dor., from 26 Columbia Road				3	
to 35 Washington Street and after an interval,				1 1	
from opposite 41 Geneva Avenue to 45 Lawrence Avenue.				02113	
1 - 187, 2 - 184			*Northam Park, Dor., Private way,	f 1021	
1			Dorchester Avenue to approximate		
4 3			northwesterly.	16	
02121				33	
190 - 280, 191 - 279 14 3			02124	7	
4				ublia way	
3			Northampton Street, B.P., Rox., P from near 817 Albany Street to app		
02121			275 feet northwest of 599 Columbus	Avenue.	
Norris Road, H.P., Public way, from 921			1 - 27	8 2	
Metropolitan Avenue to approximately 391 feet southwesterly. 18				2	
16				10	
5 8			2 - 28	02119 8	
02136			2 20	3	
North Avenue, Dor., Public way, from 32 Brook Ave to 527 Dudley Street. 8				7	
Ave to 327 Dudley Street. 6				10 02119	
3			29 - 125	8	
02119				2	
North Square, B.P., at the junction of Garden				2 10	
Court, Moon Street, North Street, Prince Street and Sun Court Street.				02118	
1 - 3, 2 - 26			30 - 124	8 3	
11				<i>7</i>	
02113				10	
3A - 37			130 - 400, 133 - 399	02118 9	
31 1			150 400, 155 - 577	3	
02113				7	
				10 02118	
			North Pages Chart D. D. I.		
			North Beacon Street, Bri., Public wa Cambridge Street to the Charles Rive		
			Note; the portion of North Beacon S	Street, from	
North Street, B.P., Public way, from 350			the Massachusetts Turnpike to the River, is under the care, control and		

North Street, B.P., Public way, from 350 Commercial Street to Congress Street and Union Street at Dock Square.

the D.C.R.


River, is under the care, control and custody of

Street	WdPrec	Dist PWD Zip	Street	Wd	Prec Dist PWD	Zip
1 - 31	22 2 9			North Charlame Court, Rox., Public way, from Charlame Street to approximately 120 frontherly.	eet 12	
2 - 116	4 02134 21				57 10	
	6 9 4			North Charlame Terrace, Rox., Public w from Charlame Street to approximately 120 f	eet	
37 - 215	02134 22 5				12 57 10	
120 - 212	9 4 02134 22			North Crescent Circuit, Bri., Public way, fr 26 Breck Avenue to approximately 340 f		
120 - 212	6 9 4			southeast of Regal Street. Odd	22 4	
218 - 290, 219 - 431	02135 22 12			021 Even	9 4 35 22	
	9 4 02135			Even	7 9	
296 - 460	22 11 9			021 Northdale Road, W.R., Public way, from 24		
	4 02135			Centre Street to 75 Gould Street. 1 - 135, 84 - 130	20 16	
North Bennet Court, B.P., Private way North Bennet Street to southwesterly.	, from 34 3 31			021	6	
02113	1			2 - 80	20 15	
North Bennet Place, B.P., Private way North Bennet Street to southwesterly.	y, from 8 3 31			021	6 6 32	
02113 North Bennet Street, B.P., Public way,	1 from 332			Northdale Terrace, W.R., Public way, from Northdale Road to approximately 170 f southwesterly.	80 eet 20	
Hanover Street to 167 Salem Street. 1 - 27, 2 - 48	3 3 1			6 02132	16 6	
31 - 39	1 02113 3 2 1			Northern Avenue, B.P., S.B., from 408 Atlar Avenue to Pier 4 Boulevard and after interval, from D Street to Tide Street. Public way, from 408 Atlantic Avenue to Pie	an	
	1 02113			Boulevard and after an interval, from D Street approximately 875 feet southeasterly.	to	
Northbourne Road, W.R., Public way, Bourne Street to 300 Hyde Park Avenue 1 - 67, 22 - 78				Private way, from a point approximately 875 f southeast of D Street to Tide Street. Note; the portion of Northern Avenue, from Street to approximately 875 feet southeasterly under the care, control and custody of M.P.A. 1 - 17, 2 - 16	D , is	
2 - 20	19 7 6 2			022	6 1 5	
	02130			24 - 370, 25 - 371	6 1 2	

Street	WdPrec	Dist PWD Zip	Street	Wd	Prec Dist PW	D Zip
	5 02210			02129	1	
North Grove Street, B.P., Public way, Cambridge Street to Fruit Street.	from 275			North Munroe Terrace, Dor., P 161 Neponset Avenue to 104 Tra	nin Street.	
	58 1			Odd	16 5	
02114	•				3	
*North Hanover Court, B.P., Private 226 Hanover Street to northwesterly.	3			Even	7 02122 16	
	31 1				7 3	
02113	1				7	
North Harvard Street, Bri., Public 219 Cambridge Street to the Bo Cambridge Boundary Line within the River.	oston and			North Point Drive, Dor., Priv Harbor Point Boulevard to South		
1 - 205, 2 - 372	22			22125	3	
	1 9			02125		
209 - 225	4 02134 22			North Washington Street, B.P. way, from New Chardon Strutherford Avenue near City Sq. 1 - 181, 2 - 146	Street to New	
	2 9			1 101, 2 140	4	
	4				1	
231 - 371	02134 22				02114	
231 - 371	1			150 - 180	3	
	9 4 02134				5 8 1	
Nouth Hudgon Stuggt D.D. Dublic ma				201 - 221	02114 3	
North Hudson Street, B.P., Public wa Hull Street to 54 Snow Hill Street.	y, from 39 3 21			201 - 221	2 1	
02113	1				1 02114	
North Margin Street, B.P., Public wa	y from Lo			Northwood Street, E.B., Public		
Fayette Avenue and from near 175 Street to 19 Stillman Street.	Endicott 3 41			Gladstone Street to 196 Leyden		
02113	1			02128	6	
North Margin Street Court, B.P., Pr from 95 North Margin Street to northe				Norton Street, Dor., Public Richfield Street to 34 Speedwell 1 - 67, 2 - 68		
	41				2	
02113	1				4 3	
	. fram 225				02125	
North Mead Street, Chsn., Public way Bunker Hill Street to 426 Medford Str				69 - 89, 70 - 90	15 2	
Odd	2				4	
	5 1				3	
	1			92 - 120, 99 - 119	02122 15	
Evan	02129 2			32 120, 33 113	7	
Even	7				3 3	
	1				02122	
	1 02129			Norton Street, H.P., Public		
Nouth Mood Street Court Chair Di				Readville Street to 1756 River S		
North Mead Street Court, Chsn., Pr from 6 North Mead Street to northwes				1 - 21, 2 - 26	18	
	71				20 5	

Street	WdPrec	Dist PWD Zip	Street	Wd	Prec Dist PWD	Zip
23 - 47, 28 - 46	8 02136 18			Nott Street, H.P., Private way, from opposite Fairmount Avenue to northeasterly.	18 13	
	19 5			5 02136	8	
	8 02136			Nottingham Path, Bri., Public way, from Learnington Road to 57 Nottinghill Road.	n 7	
Norway Park, H.P., Public way, from Street to 70 Warren Avenue.	18			Easterly side.	21 11	
5 02136	16 8			02	9 4 2135	
Norway Street, Rox., Public way, fropposite 36 Edgerly Road to 38				Westerly side.	21 13	
Street.	4 68			00	9 4 2135	
02115	10			Nottingham Street, Dor., Public way, from		
Norwell Street, Dor., Public way, fr 215 Talbot Avenue to 219 Washingto 1 - 153, 2 - 154				Bowdoin Avenue near Rosseter Street opposite 37 Bullard Street.	to 14 44 3	
	2 4			02121	3	
167 - 227, 168 - 224	3 02121 17 1 4			Nottinghill Road, Bri., Public way, from junction of opposite 52 Blenford Road, Colborne Road and 17 Melton Road to junction of opposite 52 Blenford Road, Colborne Road and 17 Melton Road.	120 the 120	
233 - 275, 236 - 274	3 02124 17 3			1 - 59	21 13 9 4	
	4 7			63 - 145, 2 - 104	2135 21	
289 - 309, 294 - 310	02124 17 5 4			00	11 9 4 2135	
	7 02124			*Noyes Place, B.P., Private way, from 130 Sa		
Norwood Street, Dor., from Conle	ey Street to			Street to northwesterly.	3 41	
1022 William T. Morrissey Boulevar Public way, from Conley Street to Tolman Street.				02113	1	
Private way, from opposite 64 Tolm 1022 William T. Morrissey Boulevar				Nubian Square, Rox., at the junction of Du Street, Guild Row and Washington Street.	dley	
3 02122	7			9/12 1/5 10	7	
Notre Dame Street, Rox., Public w Bragdon Street to 30 Dimock Street.	ay, from 15 11 46			02119		
02119	10					
02117						

 $\mathbf{W}\mathbf{d}$



Wd

*O Street Place, S.B., Private way, from 151 O Street to westerly. 5

Street

1 - 73, 2 - 74

75 - 167

76 - 168

169 - 175, 170 - 176

02127

*O'Brien Court, Chsn., Private way, from Medford Street between Corey Street and Decatur Street to southwesterly. 2 21 1

02129

O'Callaghan Way, S.B.

Note; see Monsignor Dennis F. O'Callaghan

O'Connell Road, Dor., Public way, from 15 Valley Road to 992 Washington Street. 17 43 7

02124

O'Connell Way, B.P.

Note; see William Cardinal O'Connell Way.

O'Connor Way, S.B.

Note; see Major Michael J. O'Connor Way.

O'Donnell Square, Dor.

Note; see Monsignor John J. O'Donnell Square.

O'Donnell Terrace, Dor., Public way, from opposite 321 Centre Street to approximately 230 feet northwesterly. 16 43 7

02122

O'Higgins Circle, Bri.

Note; see Bernardo O'Higgins Circle.

*O'Leary Way, W.R., Private way, from Morton Street between Arborway and Forest Hills Street to northeasterly. 11 86 *O'Reilly Way, Chsn., Private way, from 17 Polk Street to 10 Tufts Street.

Note; there is a branch to O'Reilly Way, from O'reilly Way Courts to 153 Bunker Hill Street.

2
2
1
1
02129
2
4
1
1
02129

*Oak Place, H.P., Private way, from 57 Business Street to northwesterly. 18 19 8 02136

*Oak Road, W.R., Private way, from near and opposite 50 Birch Road to 145 Cottage Road. 20 15 6

02132

Oak Square, Bri., at the junction of Bigelow Street, Faneuil Street and Washington Street. 22

94 4/7/13

02135

Oak Square Avenue, Bri., Public way, from 324 Faneuil Street to 555 Washington Street. 79 4

02135

Oak Street, B.P., Public way, from Tyler Street to 860 Washington Street. 82

Oak Street, Chan. Public way, from 383 Main Street to opposite 107 Ressell Street. 2 2 2 1 2 2 2 1 2 2	Street	WdPrec	Dist PWD Zip	Street	Wd	Prec Dist PWD	Zip
Street to opposite 107 Russell Street. 2	02111	1				4	
Oak Street, H.P., Public way, from 1280 Hyde Park Avenue to near 74 Maple Street. 18 5 Collain Street (No., Public way, from poposite Park Avenue to near 74 Maple Street. 18 5 Collain Street (No., Public way, from poposite Park Avenue to near 74 Maple Street. 18 5 Collain Street (No., Public way, from poposite Park Avenue to near 74 Maple Street. 18 5 Collain Street (No., Public way, from 100 Mashington Street. 19 Collain Street (No., Public way, from 100 Mashington Street. 19 Collain Street (No., Public way, from 60 Mashington Street. 18 Collain Street (No., Public way, from 60 Mashington Street. 18 Collain Street at 4 Thieston Street. 18 Collain Street at 4 Thieston Street. 18 Collain Street (No., Public way, from 60 Mashington Street. 18 Collain Street (No., Public way, from 60 Mashington Street. 18 Collain Street (No., Public way, from 60 Mashington Street. 18 Collain Street (No., Public way, from 60 Mashington Street (No., Public way, from 42 Marcel No., Public way, from		2 61			251 Faneuil Street to 445 Washington Street.	22 10	
Park Avenue to near 74 Maple Street.	02129	1				4	
Oak Street West, B.P., Public way, from Termont Street at Shawmat Avenue to opposite 860 Washington Street. 82 92 92116 Oakerst Road, H.P., Public way, from 60 Alaston Road at 126 Taunton Avenue to near 797 River Street at 4 Tileston Street. 57 021126 Oaklads Street, W.R., Public way, from 88 02126 Oaklads Street, W.R., Public way, from 88 02126 Oakdale Street, W.R., Public way, from 89 10 Oakman Street, Dor., Public way, from near and opposite 21 Taylor Street at 41 Walnut Street. 16 10 Oakdale Street, W.R., Private way, from 19 Oakdale Street, W.R., Private way, from 19 Oakdale Street to approximately 11f feet northwesterly. 66 02 02130 *Oakdale Street, W.R., Private way, from 197 West Solden Street to approximately 11f feet northwesterly. 18 Oakhurst Street, Dor., Public way, from 81 Oakhurst Street, Dor., Private way, from 18 Boyden Street to approximately 11f feet northwesterly. 18 Oakhurst Street, Dor., Public way, from 18 Boyden Street, Dor., Public way, from 81 Callivan Boulevard to 1130 Morton Street. 16 Oakhurst Street, Dor., Public way, from 18 Boyden Street, Dor., Public way, from 18 Boyden Street, Dor., Public way, from 50 Oakhurst Street, Dor., Public way, from 18 Boyden Street to approximately 11f feet Oakhurst Street. 10 Oakhurst Street, Dor., Public way, from 18 Boyden Street to proposite 61 syford Street. 10 Oakhurst Street, Dor., Public way, from 67 Oakhand Park, Rox., Private way, from 16 Oakland Street to opposite 91 Plain Street. 10 Oakland Street to southwesterly. 11 Oakland Park, Rox., Private way, from 16 Oakland Place, Bii., Private way, from 424 Centre Street to approximately 488 feet southeasterly. 20 Oakland Place, Bii., Private way, from 47 Oakland Place, Bii., Private way, fro	Park Avenue to near 74 Maple Street.	18 18			91 Thornton Street to 2691 Washington Street	et. 9	
Oak Street West, B.P., Bublic way, from Termont Street at Shawmat Avenue to opposite 860		8				7	
Oakerst Road, H.P., Public way, from 60 Ralston Road at 126 Taunton Avenue to near 797 River Street at 4 Tileston Street. 18 57 8 02126 Oakdale Street, W.R., Public way, from 282	Street at Shawmut Avenue to opposit	te 860 3 82				2119 11 2	
Ralsion Road at 126 Taunton Avenue to near 797 River Street at 47 Tileston Street. 18 57 57 8 8 02126	02116	i			02		
O2126	Ralston Road at 126 Taunton Avenue t	o near 18				15 54	
Oakdale Street, W.R., Public way, from 282 2 2 2 2 2 2 2 2 2	02126	8			02124	J	
Oakdale Terrace, W.R., Private way, from 19 Oakdale Street to northwesterly. 19 Public way, from 320 Spring Street at 1436 Veterans of Foreign Wars Parkway. Oakdale Street to northwesterly. 19 Public way, from 320 Spring Street at 1436 Veterans of Foreign Wars Parkway to opposite 95 Eastwood Circuit. *Private way, from 95 Eastwood Circuit to 84 Northdale Road. 20 Oakdand Street to approximately 111 feet 6 6 6 6 6 6 Oakdand Place, Bri., Private way, from 16 Oakland Street to southwesterly. 11 Oakland Street to opposite 95 Eastwood Circuit to 84 Northdale Road. 20 Oakridge Street, Dor., Public way, from 81 Oakland Place, Bri., Private way, from 197 Oakland Street to opposite 6 Lyford Street. 14 Oakland Street to opposite 6 Lyford Street. 16 Oakland Place, Bri., Private way, from 16 Oakland Street to southwesterly. 11 Oakland Street to southwesterly. 11 Oakland Street to southwesterly. 11 Oakland Street to oppositie Oakland Oakland Street to southwesterly. 11 Oakland O	Lamartine Street to approximately 58	7 feet 19			opposite 21 Taylor Street to 41 Walnut Street 3	i. 16 10	
*Oakdale Terrace, W.R., Private way, from 19 Oakdale Street to northwesterly. Oakdale Street to northwesterly. Oakdale Street to northwesterly. Oakland Place, Bri., Private way, from 19 Oakland Place, Bri., Private way, from 19 *Oakland Place, Bri., Private way, from 19 Oakland Street to northeasterly. 10 Oakland Place, Bri., Private way, from 47 Oakland Street to northeasterly. 10 Oakland Street to northeasterly. 11 Oakland Street to northeasterly. 12 Oakland Street to northeasterly. 13 Oakland Street to southwesterly. 14 Oakland Street to southwesterly. 15 Oakland Place, Bri., Private way, from 47 Oakland Street to northeasterly. 22 Oakland Street to northeasterly. 23 Oakland Street to northeasterly. 24 Oakland Street to northeasterly. 25 Oakland Street to northeasterly. 26 Oakland Street to northeasterly. Oakland Street to northeaster	02130	2				Load	
*Oak Hill Avenue, Dor., Private way, from 197 West Selden Street to approximately 111 feet northwesterly. 18	*Oakdale Terrace, W.R., Private way, fr	19 66			to 320 Spring Street at 1436 Veterans of Fore Wars Parkway. Public way, from 320 Spring Street at 1 Veterans of Foreign Wars Parkway to opport	eign 436	
West Selden Street to approximately 11 feet northwesterly.	02130						
Oakhurst Street, Dor., Public way, from 81 Gallivan Boulevard to 1130 Morton Street. 17 Boyden Street to opposite 6 Lyford Street. 14 Boyden Street to opposite 6 Lyford Street. 14 O2126 Coakton Avenue, Dor., Public way, from 676 Adams Street to opposite 29 Plain Street. 16 Oakland Court, Dor., Private way, from 926 Cummins Highway to northwesterly. 18 O2126 *Oakland Park, Rox., Private way, from 16 Oakland Park, Rox., Private way, from 16 Oakland Street to southwesterly. 11 Oakland Park, Rox., Private way, from 16 Oakland Park, Rox., Private way, from 16 Oakland Park, Rox., Private way, from 424 Centre Street to approximately 488 feet southeast of 11 Belmore Terrace. 19 *Oakland Place, Bri., Private way, from 47 Oakland Street to northeasterly. 22	West Selden Street to approximately 11	1 feet 18			6	16	
Boyden Street to opposite 6 Lyford Street. 4 7 02124 *Oakland Court, Dor., Private way, from 926 Cummins Highway to northwesterly. 5 8 02126 *Oakland Park, Rox., Private way, from 16 Oakland Street to southwesterly. 11 02119 *Oakland Place, Bri., Private way, from 47 Oakland Street to northeasterly. 18 02120 3 02126 Oakton Avenue, Dor., Public way, from 676 Adams Street to opposite 29 Plain Street. 16 02122 *Oakview Avenue, Rox., Private way, from 127 Marcella Street to northeasterly. 11 02119 Oakview Terrace, W.R., Public way, from 424 Centre Street to approximately 488 feet southeast of 11 Belmore Terrace. 19 02130	02126					17	
Adams Street to opposite 29 Plain Street. 16 93 *Oakland Court, Dor., Private way, from 926 Cummins Highway to northwesterly. 18 02122 *Oakview Avenue, Rox., Private way, from 127 Marcella Street to northeasterly. 11 17 *Oakland Park, Rox., Private way, from 16 Oakland Street to southwesterly. 11 02119 *Oakland Place, Bri., Private way, from 47 Oakland Street to northeasterly. 22 *Oakland Street to northeasterly. 19 *Oakland Street to northeasterly. 29 *Oakland Street to northeasterly. 19 *Oakland Street to northeasterly. 20		14			=		
Cummins Highway to northwesterly. 18 21 5 8 *Oakview Avenue, Rox., Private way, from 127 Marcella Street to northeasterly. 11 *Oakland Park, Rox., Private way, from 16 Oakland Street to southwesterly. 11 27 10 Oakview Terrace, W.R., Public way, from 424 Centre Street to approximately 488 feet southeast of 11 Belmore Terrace. 19 *Oakland Place, Bri., Private way, from 47 Oakland Street to northeasterly. 22 O2130	02124	7				16	
*Oakland Park, Rox., Private way, from 16 Oakland Street to southwesterly. 02119 *Oakland Place, Bri., Private way, from 47 Oakland Street to northeasterly. 8 *Oakland Park, Rox., Private way, from 16 02119 Oakview Terrace, W.R., Public way, from 424 Centre Street to approximately 488 feet southeast of 11 Belmore Terrace. 19 *Oakland Street to northeasterly. 22 02130		18			02122	7	
Oakland Street to southwesterly. 11 27 10 Oakview Terrace, W.R., Public way, from 424 Centre Street to approximately 488 feet southeast of 11 Belmore Terrace. *Oakland Place, Bri., Private way, from 47 Oakland Street to northeasterly. 22 O2130						11	
O2119 *Oakland Place, Bri., Private way, from 47 Oakland Street to northeasterly. O2130		11			02119	10	
Oakland Street to northeasterly. 22	02119				Centre Street to approximately 488	feet 19	
		22			02130		

Street	WdPrec	Dist PWD Zip	Street	Wd	Prec Dist PWD	Zip
Oakville Avenue, Rox., Private way, from James Street to northeasterly.	12 17			54 - 90	5 02127 6	
02119	10				2 2	
Oakwood Street, Dor., Public way, fro Norfolk Street to 43 Torrey Street.	m 60 17 84 7			242 - 290, 279 - 289	5 02127 7 6	
02124	/				2 5	
*Oakwood Street, H.P., Private way, fro Pinewood Street to 140 Wood Avenue.	om 15 18 65 8			291 - 515	02127 7 7 2	
02126	Ü				5 02127	
Ocean Street, Dor., Public way, from op 121 Ashmont Street to 55 Welles Avenue.	posite 17 94 7			Old Colony Terrace, Dor., Public way, Savin Hill Avenue to near 285 W Morrissey Boulevard.		
02124				02125	3	
Ocean View Drive, Dor., Private way, Harbor Point Boulevard to South Point Dri	ve. 13 33			Oldfields Road, Dor., Public way, f Columbia Road to Normandy Street		
02125	5			Geneva Avenue and Stanwood Street. Note; the portion of Oldfields Road,	from No	
Ogden Street, Dor., Public way, from Fairmount Street and opposite 882 Washing Street to approximately 18 feet southeast of Wilmington Avenue.	ngton			33 to No. 41 is impassable. This Street pass through Street.		
02124	7			Old Harbor Street, S.B., Public way, for Columbia Road to 142 Dorchester Street		
Old Road, Dor., Public way, from 4 Gle Street to near 21 Columbia Road at Mic Avenue.				02127 Old Ironsides Way, Chsn., Public w	42 5 vay, from	
02121	J			opposite 110 Medford Street to oppo Medford Street.	osite 170 2	
Old Atlantic Avenue, B.P., Public way, Milk Street to 237 State Street. Note; this is a remaining portion of Avenue, at its original location, before Avenue was relocated, in "1971".	lantic			02129 Old Landing Way, Chsn., Public w opposite 74 Medford Street to 87 Street.		
02100	1			Street.	21	
Old Colony Avenue, Dor., S.B., Public from opposite 285 Dorchester Avenue t Vernon Street under Columbia Road.				02129 Old Morton Street, Dor., Public way, f	1 from 1193	
Note: the portion of Old Colony Avenue, it point approximately 175 feet north of Street to Mt. Vernon Street under Col Road, is under the care, control and custo	Preble umbia			Morton Street to 31 River Street. 3 02126	17 14 7	
the D.C.R. 1 - 267, 96 - 240	7 5 2 5			Old Sleeper Street, S.B., Public w Northern Avenue to below Seaport Bou Note; this is a remaining portion of Street, at its original location, before Street was relocated in "2012".	ilevard. of Sleeper	
2 - 48	6 1 2			02210	5	

Wd

Old Trail Road, W.R., from Playstead Road to the Seaver Street entrance to Franklin Park. Note; this is a park road, within Franklin Park, this road, is under the care, control and custody of the City of Boston Parks and Recreation Department.	Onslow Terrace, S.B., Private way, from 705 East Fifth Street to southerly. 6 82
77 2	02127
02125	Opera Place, Rox., Public way, from 337 Huntington Avenue to 122 St. Stephen Street. 4
Oleander Street, Dor., Public way, from 77 Alexander Street to 72 Magnolia Street. 13 47	87 10
3	02115
02125	Ophir Street, W.R., Public way, from 98 Brookside Avenue to 3283 Washington Street. 11
Oliva Road, Bri., Public way, from 28 Brooks Street to 18 Ranelegh Road. 22	66
9 02135	02130 Orange Street, W.R., Public way, from 59
*Olive Street, Bri., Private way, from 23 Brock Street to approximately 263 feet northeasterly.	20
10 22 94	6
02135	72 - 196, 75 - 191 20
Oliver Street, B.P., Public way, from opposite 440 Atlantic Avenue to Milk Street between Batterymarch Street and Pearl Street at Liberty Square.	5
1 - 49 3 6 1	between 1 Lennoco Road and 75 Orchardhill Road to approximately 178 feet southeasterly. 11
02110 2 - 10	j
6	02130
1 1 02109	Road to the Boston and Brookline Boundary
12 - 131 3 6 1	9
02110 02110	*Orchard Street, H.P., Private way, from 49
Olmstead Street, W.R., Public way, from 14 Forest Hills Street to 44 Peter Parley Road. 11 57	65 8
02130	02126
Olney Street, Dor., Public way, from 200 Bowdoin Street to 42 Rosseter Street. 1 - 63, 2 - 100	Odd 19 8
2 1 3	02130 10
02121 67 - 109 14 1 4	9 6 2
3 02121 111 - 133, 112 - 128 14 4	*Orchardale Street, Dor., Private way, from 58 Westville Street to northwesterly. 15

Street	WdPrec	Dist PWD Zip	Street	Wd	Prec Dist PWD	Zip
6 - 55, 66 - 90	6 1 2 5			Otis Street, B.P., Public way, from 64 Sur Street to 20 Winthrop Square at Winthrop opposite 220 Devonshire Street.		
114 - 139, 162 - 187	02127 6			02110	1	
	2 2 5 02127			Otisfield Street, Rox., Public way, from opp 360 Blue Hill Avenue to 29 Gaston Street. Odd	12	
Oscar Street, Rox., Public way, from 7 Street to Terrace Street between Street and Gore Street.				Even 0	2 7 10 2121 12 6	
02120	10				7	
Osceola Street, H.P., Public way, from Street to approximately 80 feet southe Belnel Road at the Neponset River Res	east of 137			Outlook Road, Dor., Public way, from 1	10 2121 Duke	
5	18 58			Street and 52 Ormond Street to opposit Hillsboro Road.		
02126				4 02126	7	
*Osgood Court, Rox., Private way, f Washington Street to northwesterly.	from 2641 9 57 10			Overland Street, B.P., Public way, from Brookline Avenue to Maitland Street at E Ortiz Drive.		
02119				00015	1	
*Osprey Way, W.R., Private way, from Road to approximately 146 feet so Sandpiper Lane.	utheast of 14 94			*Overlook Road, W.R., Private way, from Cottage Road to 47 Stimson Street.	180 20 15	
02124	7			6	6	
Oswald Street, Rox., from 91 Calume 152 Parker Hill Avenue. Public way, from 91 Calumet Street to 9 Street.				Owen Street, Dor., Public way, from 969 Mo Street to opposite 29 Tiverton Road.	orton 18 14	
Private way, from 108 Hillside Stre Parker Hill Avenue.	et to 152			02126	7	
1 - 13, 2 - 14	10 3 8 10			Owencroft Road, Dor., Public way, from Croftland Avenue to 252 Gallivan Boulevar		
17 H. 10 H.	02120			02124	/	
17 - Up, 18 - Up.	10 5 8 10			Oxford Place, B.P., Private way, from Harrison Avenue to opposite 24 Oxford Stre		
	02120				21	
*Otis Place, B.P., Private way, from 49				02111		
Street to opposite 165 Mt. Vernon Stre 02108	et. 5 58 1			Oxford Street, B.P., Public way, from 58 B Street to 73 Essex Street.	3 82	
	c 1-			02111	1	
*Otis Place, W.R., Private way, Rosecliff Street to southwesterly.	18 10			Oyster Bay Road, Dor., Private way, from C View Drive to Ocean View Drive.	13	
5 02131	6			02125	33	

Wd

Street between Adams Street, East Street and

P Street, S.B., Public way, from near 1836 Columbia Road to near 891 East First Street. 1 - 69 6	*Palermo Street, E.B., Private way, from Austin Avenue at the rear of 1181 Bennington Street to 2 Lawn Avenue.
2 5 02127	1 02128
2 - 142, 73 - 157 6 9 2 5	*Palfrey Street, W.R., Private way, from 165 Brown Avenue to 6 Rowe Street. 19 10
02127	5 02131
Pacific Street, S.B., Public way, from 491 East Fourth Street to 14 Thomas Park. Odd 7 4	Palmer Street, Rox., Public way, from 1127 Harrison Avenue to opposite 2235 Washington Street at 2 Warren Street. 8
2 5 02127	02119 02119
Even 7 3 2 5 02127	*Pama Gardens, Bri., Private way, from 224 Foster Street to approximately 225 feet southeasterly. 22 99
Packard Avenue, Dor., Public way, from near	02135
and opposite 81 Pleasant Hill Avenue to 70 St. Gregory Street. 17 43	Pappas Way, S.B., from 426 East First Street to 655 Summer Street. Note; this way, is under the care, control and
02124	custody of the M.P.A. 6
Page Street, Dor., Public way, from 105 Glenway Street to 80 McLellan Street. 14 64 3	02127 Paragon Road, W.R., Public way, from 18 Glenhaven Road to 39 Northdale Road. 20
02121	16 6
*Page Terrace, Dor., Private way, from between 2 and 18 Page Street to approximately 180 feet southeasterly. 14 64	02132 *Paris Place, E.B., Private way, from 137 Paris Street to southeasterly
02121	41
Page's Court, S.B., Private way, from 255 Athens Street to southwesterly. 6	02128 Paris Street, E.B., Public way, from 187
32 5 02127	Bennington Street near 150 Putnam Street to George R. Visconti Road and after an interval, from near 97 Porter Street to 176 Sumner Street.
Paine Street, W.R., Public way, from near 688 Canterbury Street to 347 Walk Hill Street. 18 75 2	1 - 39, 2 - 40 1 3 1
02131	02128 41 - 153, 42 - 150
Paisley Park, Dor., Public way, from near 27 Bourneside Street to 17 Upland Avenue. 16 13	4 1 9
02124	02128 161 - 337, 166 - 322 1
Palace Road, Rox., Public way, from 280Fenway to 177 Longwood Avenue.4	5 1 9
8 10 02115	02128 Parish Street, Dor., Public way, from Winter Street between Adams Street East Street and

Park Lane, S.B., from D Street to Harborview Lane. 98 - 198, 103 - 199 16 Note; this lane, is under the care, control and custody of the M.P.A. 6 7 02210 5 200 - 258, 201 - 265 16 02210 1 3 Park Lane, W.R., Public way, from Park Lane 7 7 Footway to 489 Walnut Avenue. 11 02124 57 293 - 297 17 02130 3 Park Lane Drive, W.R., Private way, from 502 7 Baker Street to southwesterly. 20 02132 272 - 428, 331 - 411 17 6 2 3 02132 3 Park Lane Footway, W.R., Public way, from 18 02124 Park Lane to 28 Olmstead Street. 11 413 - 615 17 57 1 2 3 3 413 - 615 17 15 1 2 3 3 3 413 - 615 17 1 3 1 3 2 3 3 3 413 - 615 1 3 3 413 - 615 1 413 - 615 1 <t< th=""><th>Street</th><th>WdPrec</th><th>Dist PWD Zip</th><th>Street</th><th>Wd</th><th>Prec Dist PWD</th><th>Zip</th></t<>	Street	WdPrec	Dist PWD Zip	Street	Wd	Prec Dist PWD	Zip
021122					02120	6	
10 201 Stuart Street 5 12 12 12 12 13 12 13 13	southeasterry.						
Park Drive, B.P., Public way, from opposite 1209 Boystom Street to 1 Charles Street South Street. 5 Park Drive, B.P., Public way, from 50 Arlington Street to 1 Charles Street South Street. 5 Boystom Street to between 100 and 120 Mountful Street. 5 Note; the portion of Park Drive, from 879 Beacon Street to opposite 1209 belystom Street, is under the care, control and custody of the D.C.R. 6 1 - 51		3					
Park Drive, B.P., Public way, from opposite 1209 Boylston Street to between 100 and 120 Mountforf Street. Note: the portion of Park Drive, from 879 Beacon Street to opposite 1209 Boylston Street, is called the care, control and castedly of the D.C.R. 1 - 51	02122				to 201 Studit Street.		
Park Drive, B.P., Public way, from opposite 1209 Boystano Street to between 100 and 120 Moutanfort Street. Note: the portion of Park Drive, from 879 Box					02116	1	
Street to Charles Street 5							
12							
Boylston Street to between 100 and 120 Mountfort Street. Street portion of Park Drive, from 879 Beacon Street to opposite 1209 Boylston Street, is under the care, control and custody of the D.C.R. 1 - 51	Park Drive, B.P. Public way from opposite	1209			Street to 1 Charles Street South Street.		
Beacon Street to opposite 1209 Boykston Street, is under the care, control and custody of the D.C.R. 1 - 51	Boylston Street to between 100 and Mountfort Street.	120			02116	1	
is under the care, control and custody of the D.C.R. 1 - 51 2 1 1 2 - 8 3 1 2 1 1 1 3 1 1 4 5 2 1 6 6 1 7 1 7 1 8 1 1 7 1 8 1 1 7 1 8 1 1 1 8 1 1 1 8 1 9 1 1 1 1 1 1 1 1 1 1 1 1 1 1 1 1 1 1 1 1 1 1 1 1 1 1 1 1 1 2 1 2 1 3 1 4 1 7 1 7 1 8 1 9 1 9 1 9 1 9 1 9 1 9 1 1 1 1 1 1 1 1 1 1 1 1 1 1 1 0	Note; the portion of Park Drive, from	879				22	
D.C.R. 1 - 51						2	
The Boston Common.	D.C.R.				1 - 11, 2 - 6		
S	1 - 51					1	
1					02	1 108	
161 - 169, 440 - 522							
1							
Solution Common Street C	101 - 109, 440 - 322						
1					02	•	
Square to 12 Common Street. 2 11 1 1 1 1 1 1 1	0	-			Park Street, Chan Public way from 10 0	City	
Comparison of						2	
O2129							
Park Front Road, W.R., Private way, from Peak Hill Road at 392 West Roxbury Parkway to Weld Street at 368 West Roxbury Parkway to Weld Street to Harborview Lane, S.B., from D Street to Harborview Lane, W.R., Public way, from Park Lane Park Lane, W.R., Public way, from Park Lane Park Lane Drive, W.R., Private way, from 502 Weld Street to Southwesterly. 20 Weld Street to Southwesterly. 20 Weld Street to Southwesterly. 20 Weld Street Weld Street Str		8 1			02129	1	
Park Front Road, W.R., Private way, from Peak Hill Road at 392 West Roxbury Parkway to Weld Street at 368 West Roxbury Parkway. 20	0	2215			Park Street Dor Public way from 255 Free	nort	
Peak Hill Road at 392 West Roxbury Parkway to Weld Street at 368 West Roxbury Parkway. 20 66 6 7 0 2	*Dauly Fuent Bood W.D. Drivete way	from					
Weld Street at 368 West Roxbury Parkway. 20 66 3 02132 02122 Park Lane, S.B., from D Street to Harborview Lane. 98 - 198, 103 - 199 16 Note; this lane, is under the care, control and custody of the M.P.A. 6 7 02120 5 200 - 258, 201 - 265 16 02210 5 200 - 258, 201 - 265 16 0210 1 3 Park Lane, W.R., Public way, from Park Lane 7 7 Footway to 489 Walnut Avenue. 11 202124 02130 3 2 Park Lane Drive, W.R., Private way, from 502 2 02124 Baker Street to southwesterly. 20 02124 Baker Street to southwesterly. 20 02124 Park Lane Footway, W.R., Public way, from 18 2 02124 Park Lane to 28 Olmstead Street. 11 413 - 615 17 02130 7 1 1 02130 7 1 1 02124 1 1 1 02124 1 1 1 02124 1						17	
02132 Park Lane, S.B., from D Street to Harborview Lane. Note; this lane, is under the care, control and custody of the M.P.A. 12 02122 Park Lane, S.B., from D Street to Harborview Lane. Note; this lane, is under the care, control and custody of the M.P.A. 12 02122 200 - 258, 201 - 265 16 02210 Park Lane, W.R., Public way, from Park Lane Pootway to 489 Walnut Avenue. 11 57 22 02130 Park Lane Drive, W.R., Private way, from 502 Baker Street to southwesterly. 20 272 - 428, 331 - 411 17 6 27 Park Lane Footway, W.R., Public way, from 18 Park Lane Footway, W.R., Public way, from 18 Park Lane Tootway, W.R., Public way, from 18 Park Lane Tootway, W.R., Public way, from 18 Park Lane Tootway, W.R., Public way, from 18 Park Lane to 28 Olmstead Street. 11 57 02130 Park Lane Footway, W.R., Private way, from 8 Myrtle Park Lane to 80 Unstead Street. 11 413 - 615 17 57 02124 494 - 616 17 Street to southwesterly. 19		20			1 - 101, 2 - 96		
O2132							
Park Lane, S.B., from D Street to Harborview Lane. Note; this lane, is under the care, control and custody of the M.P.A. 12 12 200 - 258, 201 - 265 16 02210 Park Lane, W.R., Public way, from Park Lane Footway to 489 Walnut Avenue. 11 57 21 02130 Park Lane Drive, W.R., Private way, from 502 Baker Street to southwesterly. 17 6 22 272 - 428, 331 - 411 17 6 273 - 413 - 615 17 293 - 297 Park Lane to 28 Olmstead Street. 11 413 - 615 17 57 57 57 58 68 68 68 68 69 68 68 68 68 6	02132	U			02		
Lane. Note; this lane, is under the care, control and custody of the M.P.A. 12	Park Lane, S.B. from D. Street to Harbor	view					
custody of the M.P.A. 12		, 10 , ,				-	
12 200 - 258, 201 - 265 16 02210 200 - 258, 201 - 265 16 02210 3 Park Lane, W.R., Public way, from Park Lane 7 Footway to 489 Walnut Avenue.						-	
5 200 - 258, 201 - 265 16 02210 Park Lane, W.R., Public way, from Park Lane Footway to 489 Walnut Avenue. 11 57 02130 Park Lane Drive, W.R., Private way, from 502 Baker Street to southwesterly. 20 02132 Park Lane Footway, W.R., Public way, from 18 Park Lane Footway, W.R., Public way, from 18 Park Lane to 28 Olmstead Street. 11 57 02130 Park Lane Footway, W.R., Public way, from 18 Park Lane to 28 Olmstead Street. 11 57 02130 Park Lane Footway, W.R., Public way, from 18 Park Lane to 28 Olmstead Street. 11 57 02130 413 - 615 17 57 02124 413 - 615 17 57 02124 413 - 615 17 57 02124 413 - 616 17 Street to southwesterly. 19	custody of the M.P.A.				02		
Park Lane, W.R., Public way, from Park Lane Footway to 489 Walnut Avenue. 11 02124 57 20 02130 Park Lane Drive, W.R., Private way, from 502 Baker Street to southwesterly. 20 17 6 02132 Park Lane Footway, W.R., Public way, from 18 Park Lane to 28 Olmstead Street. 11 57 20 2124 272 - 428, 331 - 411 17 413 - 615 17 293 - 297 02124 413 - 615 17 57 02124 413 - 615 17 57 02130 6 Park Place, W.R., Private way, from 8 Myrtle Street to southwesterly. 19					200 - 258, 201 - 265		
Park Lane, W.R., Public way, from Park Lane Footway to 489 Walnut Avenue. 11 57 02130 Park Lane Drive, W.R., Private way, from 502 Baker Street to southwesterly. 20 17 6 20 2124 272 - 428, 331 - 411 17 6 20 272 - 428, 331 - 411 17 8 Park Lane Footway, W.R., Public way, from 18 Park Lane to 28 Olmstead Street. 11 57 02124 413 - 615 17 57 02124 413 - 615 17 57 02124 413 - 615 17 57 02124 414 - 616 17 Street to southwesterly. 494 - 616 17 58 Treet to southwesterly. 19	02210						
57 202130 Park Lane Drive, W.R., Private way, from 502 Baker Street to southwesterly. 20 272 - 428, 331 - 411 272 - 428, 331 - 411 272 - 428, 331 - 411 272 - 428, 331 - 411 272 - 428, 331 - 411 273 - 428, 331 - 411 274 - 428, 331 - 411 275 - 428, 331 - 411 276 - 428, 331 - 411 277 - 428, 331 - 411 277 - 428, 331 - 411 278 - 428, 331 - 411 279 - 428, 331 - 411 279 - 428, 331 - 411 279 - 428, 331 - 411 279 - 428, 331 - 411 279 - 428, 331 - 411 279 - 428, 331 - 411 270 - 428, 331 - 41						7	
02130 Park Lane Drive, W.R., Private way, from 502 Baker Street to southwesterly. 20 272 - 428, 331 - 411 17 6 29 272 - 428, 331 - 411 17 7 272 - 428, 331 - 411 17 7 272 - 428, 331 - 411 17 7 272 - 428, 331 - 411 17 17 18 19 19 272 - 428, 331 - 411 272 - 428, 331 - 411 272 - 428, 331 - 411 272 - 428, 331 - 411 272 - 428, 331 - 411 272 - 428, 331 - 411 272 - 428, 331 - 411 272 - 428, 331 - 411 272 - 428, 331 - 411 272 - 428, 331 - 411 272 - 428, 331 - 411 272 - 428, 331 - 411 272 - 428, 331 - 411 272 - 428, 331 - 411 273 - 428, 331 - 411 272 - 428, 331 - 411 273 - 428, 331 - 411 273 - 428, 331 - 411 272 - 428, 331 - 411 273 - 428, 331 - 411 273 - 428, 331 - 411 273 - 428, 331 - 411 273 - 428, 331 - 411 273 - 428, 331 - 411 274 - 428, 331 - 411 275 - 4	Footway to 489 Walnut Avenue.						
Park Lane Drive, W.R., Private way, from 502 Baker Street to southwesterly. 20 2124 272 - 428, 331 - 411 272 - 428, 331 - 411 272 - 428, 331 - 411 273 - 428, 331 - 411 274 - 428, 331 - 411 275 - 42					293 - 291		
Baker Street to southwesterly. 20 Baker Street to southwesterly. 20 272 - 428, 331 - 411 17 6	02130						
272 - 428, 331 - 411 17 6 272 - 428, 331 - 411 17 6 3 2 3 02132 Park Lane Footway, W.R., Public way, from 18 Park Lane to 28 Olmstead Street. 11 57 1 2 02130 Park Place, W.R., Private way, from 8 Myrtle Street to southwesterly. 19 272 - 428, 331 - 411 17 413 - 615 17 413 - 615 17 6 2 3 02124 494 - 616 17					02		
6 2 3 3 7 7 Park Lane Footway, W.R., Public way, from 18 02124 Park Lane to 28 Olmstead Street. 11 413 - 615 17 57 1 2 3 3 92130 7 92130 7 92124 Park Place, W.R., Private way, from 8 Myrtle Street to southwesterly. 19 494 - 616 17 3 3	Baker Street to southwesterly.						
Park Lane Footway, W.R., Public way, from 18 Park Lane to 28 Olmstead Street. 11 57 1 2 02130 Park Place, W.R., Private way, from 8 Myrtle Street to southwesterly. 19 7 413 - 615 17 413 - 615 7 02124 494 - 616 17 3	6						
Park Lane to 28 Olmstead Street. 11	02132						
57 1 2 3 3 02130 7 02124		m 18					
2 3 7 7 92130 7 92124 924 94 - 616 17 Street to southwesterly. 19 3 3	Park Lane to 28 Olmstead Street.				413 - 615		
02130 7 02124 *Park Place, W.R., Private way, from 8 Myrtle 494 - 616 17 Street to southwesterly. 19 3							
Park Place, W.R., Private way, from 8 Myrtle Street to southwesterly. 19 494 - 616 17 3	02130					7	
Street to southwesterly. 19 3	*Park Place. WR Private way from 8 M	vrtle					
		-					
		56				3	

Street	WdPrec	Dist PWD Zip	Street	Wd	Prec Dist PWD Zip
	7			601 - 619	10
	02124				1
Park Street, H.P., Public way, fr					8 10
Arlington Street to 41 Westminster Street	et. 18 14				02120
5	8			631 - 765	10 2
02136					8
Park Street, W.R., Public way, 1	from 60				10
Montview Street to 70 Robin Street. 1 - 125, 2 - 120	20			698 - 890, 767 - 841	02120 10
1 123, 2 120	12				5
	6 6				8 10
	02132				02120
133 - 259, 140 - 334	20			892 - 964, 921 - 925	10 7
	11 6				6
	6				10
267 - 329	02132 20				02130
207 - 329	14			Parker Hill Avenue, Rox., Public way, Huntington Avenue to 813 Parker Stree	
	6			1 - 81	10
	6 02132				8
340 - 396, 349 - 397	20				8 10
	10 6				02120
	6			2 - 126	10 4
	02132				8
Park Street Place, B.P., Private way, fro					10 02120
Street to northeasterly.	3 61			85 - 279, 130 - 280	10
	1				5
02108					8 10
Park Terrace, W.R., Public way, from Street to approximately 195 feet northea	asterly.			Parker Hill Terrace, Rox., Public way	02120
11	20 66			Parker Hill Avenue to approximately	
				northwesterly.	10
02132					56 10
Parker Street, Chsn., Public way, fi				02120	
Cambridge Street to near 64 Perkins Str	71			Parklawn Road, W.R., Public wa	
02129	1			between 123 and 137 Church Street Veterans of Foreign Wars Parkway.	20 19
*Parker Street, H.P., Private way, from	opposite			6	6
46 Oakwood Street to 186 Wood Avenu	e. 18			02132	
22126	65 8			Parkman Drive, W.R. Note; see Francis W. Parkman Drive.	
02136				*Parkman Place, Dor., Private way,	from 24
Parker Street, Rox., Public way, 1 Bickford Street to 450 Huntington Aven 419 - 579, 420 - 580				Parkman Street to northwesterly.	16 13
	9 7			02122	7
	10			Parkman Street, B.P., Public way,	from 18
506 602	02115			Blossom Street to North Grove Street.	3 3
586 - 692	9 4				58
	7			02114	1
	10 02120			Parkman Street, Dor., Public way, fi	rom 1590
	02120			Dorchester Avenue to 44 Sturtevant Str	

Street	WdPrec	Dist PWD Zip	Street	Wd	Prec Dist PWD	Zip
1 - 51, 2 - 54	16 1 3			*Parley Vale, W.R., Private way, from oppo	19	
65 - 81, 70 - 84	7 02122 16			02130	56 2	
	2 3 7 02122			Parmelee Street, B.P., Public way, from Massachusetts Avenue to 115 Northam Street.		
*Parkside Drive, W.R., Private way,				02118	1	
Avon Street to approximately 180 feet of 11 Furnival Road.	19 26			Parmenter Street, B.P., Public way, from Hanover Street to 105 Salem Street.	266 3 31	
02130	6			02113	1	
Parkson Street, H.P., Public way, Clifford Street to opposite 1881 H				*Parrott Street, H.P., Private way, from	41	
Avenue.	18 20			Austin Street to 52 Summer Street.	18 12	
5 02136	8			5 02136	8	
Parkton Road, W.R., Public way, Perkins Street to 89 Perkins Street.	from 79 10			Parsons Street, Bri., Public way, from 372 N Beacon Street to 419 Washington Street.	orth	
	96 2			1 - 65, 2 - 30	22 3	
02130					9 4	
Park Vale Avenue, Bri., Public way, Brighton Avenue to 15 Glenville Avenu	ie. 21 59			36 - 52	2135 22 10	
02134	4				9 4	
Park View Street, Rox., Public way, Hutchings Street to 84 Seaver Street. Odd	from 112			56 - 146, 73 - 159	2135 22 12	
out.	9 7 10			02	9 4 2135	
Even	02121 12			154 - 278, 175 - 277	22 11 9	
	7 7 10			02	4 135	
	02121			*Partridge Place, Rox., Private way, from	433	
*Parkway, W.R., Private way, American Legion Highway to southeas				Dudley Street to southwesterly.	8 57	
	94 7			02119	3	
02124	c 244			Partridge Street, W.R., Public way, from 64 Grange Street to opposite 38 Maplewood Str		
Parkwood Terrace, W.R., Public way, Jamaicaway to 55 Parkton Road.	10 96			19	20 66	
02130	2			02132		
*Parley Avenue, W.R., Private way, Centre Street to opposite 68 Rockview				Pasadena Road, Dor., Public way, from 534 I Hill Avenue to 72 Columbia Road.	14 34	
02130	2			02121	3	
22.50				Patten Street, W.R., Public way, from 15 Box Street to 176 Hyde Park Avenue.	urne	

1-71, 2-80	Street	WdPrec	Dist PWD Zip	Street	Wd	Prec Dist PWD	Zip
102132 102130 1	1 - 71, 2 - 80				northeasterly.		
2 1913 19 19 19 19 19 19							
Paul Rever Mall, B.P., bounded by Charler Street, Hanover Street, Hanover Street, Tileston Street and Unity Street. 3		2			02132		
## Paul Rod. Dor., Public way, from near 300 Gallivan Boulevard to approximately 214 feet southeast of 10 Brookvale Street. 16	75 - 81	19 12 6 2			Street, Hanover Street, Tileston Street and U	Jnity 3 11	
Paul Sullivan Boulevard to approximately 214 (ret southeast of 10 Brookvale Street. 16					02113	1	
20118 1	309 Gallivan Boulevard to approxima	ately 214 16				3 72	
Patterson Way, S.B., Public way, from opposite 287 Old Colony Avenue. 52					02118	1	
### Fayon Avenue to near 332 Harvard Street. Odd						Rlue	
S2	244 East Eighth Street to opposite	287 Old			Hill Avenue to near 332 Harvard Street.		
Paul Place, B.P., Public way, from 120 Herald Even 14	Colony Avenue.	52					
Paul Place, B.P., Public way, from 120 Herald Street to Millicent Way and to opposite 112 Shawmut Avenue.	02127	5					
Street to Millicent Way and to opposite 112 12 12 7 7 12 12 12		O Hamald					
Shammut Avenue. 5 12 7 7 12 12 7 7 7 12 12					Even		
Description		5					
Paula Road, Dor., from 45 Clearwater Drive to approximately 370 feet northeasterly. Public way, from 45 Clearwater Drive to approximately 200 feet northeasterly. 4 Houghton Street to easterly. 54 Houghton Street to easterly. 57 Payson Public way, from 54 Payson Avenue, Dor., Public way, from 25 Glendale Street to 33 Hancock Street. 55 Glendale Street to 33 Hancock Street. 15 Glendale Street to 35 Hancock Street. 15 Glendale Street to 35 Hancock Street. 15 Glendale Street to Street. 16 Payson Place, Chsn., Private way, from 9 Elm. 16 Payson Place, Chsn., Private way, from 9 Elm. 16 Payson Place, Chsn., Private way, from 9 Elm. 16 Payson Road, W.R., Public way, from 9 Elm. 16 Payson Road, W.R., Public way, from 61 Hackensack Road to the Boston and Brookline Boundary Line. 2 2 Paul Gore Street, W.R., Public way, from 416 Centre Street to 155 Lamartine Street. 16 Ge O2167 Peabody Circle, W.R. Note; see Robert S. Peabody Circle. Peabody Circle, W.R. Note; see Robert S. Peabody Circle. *Peabody Place, W.R., Private way, from 217 Lamartine Street to northwesterly. 19 Ger Payson Place, Chsn., Private way, from 217 Lamartine Street to northwesterly. 19 Ger Payson Roa					0.		
Paul Road, Dor., from 45 Clearwater Drive to approximately 370 feet northeasterly. *Private way, from 45 Clearwater Drive to approximately 200 feet northeasterly. *Private way, from the end of the public way to approximately 170 feet northeasterly. 17 3 7 02126 *Paulding Street, Rox., Public way, from 74 Dale Street to approximately 189 feet southwesterly. 12 3 7 10 02125 *Payson Avenue, Dor., Public way, from 25 Glendale Street to 33 Hancock Street. 15 13 02125 *Payson Place, Chsn., Private way, from 9 Elm. Street to southwesterly. 2 **Payson Place, Chsn., Private way, from 9 Elm. Street to southwesterly. 2 **Payson Place, Chsn., Private way, from 9 Elm. Street to southwesterly. 2 **Payson Road, W.R., Public way, from 61 Hackensack Road to the Boston and Brookline Boundary Line. 2 **Dayson Road, W.R., Public way, from 61 Hackensack Road to the Boston and Brookline Boundary Line. 2 **Dayson Road, W.R., Public way, from 61 Hackensack Road to the Boston and Brookline Boundary Line. 3 **Payson Road, W.R., Public way, from 61 Hackensack Road to the Boston and Brookline Boundary Line. 4 **Dayson Road, W.R., Public way, from 61 Hackensack Road to the Boston and Brookline Boundary Line. 5 **Payson Place, W.R., Private way, from 61 Hackensack Road to the Boston and Brookline Boundary Line. 6 **Dayson Road, W.R., Public way, from 61 Hackensack Road to the Boston and Brookline Boundary Line. 6 **Dayson Road, W.R., Public way, from 61 Hackensack Road to the Boston and Brookline Boundary Line. 6 **Dayson Road, W.R., Public way, from 61 Hackensack Road to the Boston and Brookline Boundary Line. 6 **Dayson Road, W.R., Public way, from 61 Hackensack Road to the Boston and Brookline Boundary Line. 6 **Dayson Road, W.R., Public way, from 61 Hackensack Road to the Boston and Brookline Boundary Line. 6 **Dayson Road, W.R., Public way, from 61 Hackensack Road to the Boston and Brookline Boundary Line. 6 **Dayson Road, W.R., Public way, from 61 Hackensack Road to the Boston and Brookline Boundary Line. 6 **Da	02118				*n	5.4	
#Private way, from the end of the public way to approximately 200 feet northeasterly. #Private way, from the end of the public way to approximately 170 feet northeasterly. #Payson Avenue, Dor., Public way, from 25 Glendale Street to 33 Hancock Street. #Payson Avenue, Dor., Public way, from 25 Glendale Street to 33 Hancock Street. #Payson Place, Chsn., Private way, from 9 Elm. #Payson Place, Chsn., Private	approximately 370 feet northeasterly. Public way, from 45 Clearwater I					16 53	
## Paul Gore Street, W.R., Public way, from 416 Centre Street to 155 Lamartine Street. 1					02122	,	
O2126 O2125 O2125		17				15	
Paulding Street, Rox., Public way, from 74 Dale Street to approximately 189 feet southwesterly. 12		7					
Street to approximately 189 feet southwesterly. 12 2 3 7 51 10 10 11 10					02125		
10 02119 Paul Gore Street, W.R., Public way, from 416 Centre Street to 155 Lamartine Street. 1 - 117, 2 - 114 1 9 1 19 1 1 1 1 1 1 1 1 1 1 1 1 1 1	Street to approximately 189 feet southw	resterly. 12				2	
Paul Gore Street, W.R., Public way, from 416 Centre Street to 155 Lamartine Street. 1 - 117, 2 - 114 19 11 10 10 11 10 10 10 10 10 10 10 10 10	10	,					
Hackensack Road to the Boston and Brookline Boundary Line. 20	02119				02129		
6 2 02167 120 - 152, 127 - 153 19 120 - 152, 127 - 153 19 Peabody Circle, W.R. Note; see Robert S. Peabody Circle. *Peabody Place, W.R., Private way, from 217 Lamartine Street to northwesterly. 19 *Paul Gore Terrace, W.R., Private way, from 80 Paul Gore Street to northeasterly. 19 02130 Peabody Square, Dor., at the junction of Ashmont Street, Dorchester Avenue and Talbot Avenue. 17 Paulman Circle, W.R., Public way, from 35	Centre Street to 155 Lamartine Street.	19			Hackensack Road to the Boston and Brook	kline 20	
120 - 152, 127 - 153 19 Peabody Circle, W.R. Note; see Robert S. Peabody Circle. *Peabody Place, W.R., Private way, from 217 Lamartine Street to northwesterly. 19 *Paul Gore Terrace, W.R., Private way, from 80 Paul Gore Street to northeasterly. 19 02130 Peabody Place, W.R., Private way, from 217 Lamartine Street to northwesterly. 19 02130 Peabody Square, Dor., at the junction of Ashmont Street, Dorchester Avenue and Talbot Avenue. 17 Paulman Circle, W.R., Public way, from 35		6			02167		
Note; see Robert S. Peabody Circle. *Peabody Place, W.R., Private way, from 217 19 *Paul Gore Terrace, W.R., Private way, from 80 Paul Gore Street to northeasterly. 19 16 16 17 Paulman Circle, W.R., Public way, from 35 Note; see Robert S. Peabody Circle. *Peabody Place, W.R., Private way, from 217 Lamartine Street to northwesterly. 2 02130 Peabody Square, Dor., at the junction of Ashmont Street, Dorchester Avenue and Talbot Avenue. 17 Paulman Circle, W.R., Public way, from 35		02130					
*Peabody Place, W.R., Private way, from 217 Lamartine Street to northwesterly. 19 *Paul Gore Terrace, W.R., Private way, from 80 Paul Gore Street to northeasterly. 19 Paul Gore Street to northeasterly. 19 Peabody Square, Dor., at the junction of Ashmont Street, Dorchester Avenue and Talbot Avenue. 17 Paulman Circle, W.R., Public way, from 35	120 - 152, 127 - 153	4			-		
Paul Gore Terrace, W.R., Private way, from 80 Paul Gore Street to northeasterly. 19 16 2 Peabody Square, Dor., at the junction of Ashmont Street, Dorchester Avenue and Talbot Avenue. 17 Paulman Circle, W.R., Public way, from 35		2				19	
Peabody Square, Dor., at the junction of Ashmont Street, Dorchester Avenue and Talbot Avenue. Paulman Circle, W.R., Public way, from 35 Peabody Square, Dor., at the junction of Ashmont Street, Dorchester Avenue and Talbot Avenue. 17 Paulman Circle, W.R., Public way, from 35		19			02130		
Paulman Circle, W.R., Public way, from 35	02130				Ashmont Street, Dorchester Avenue and Ta	albot	
					Avenue.		

Street	WdPrec	Dist PWD Zip	Street	Wd	Prec Dist PWD Zip
	7			Odd	3
02124					7 2
Peaceable Street, Bri., Public way, from Academy Hill Road to 29 Winship Street.	om 24 22 39			Even	1 02118 9
02135	4			Even	1
	m 116				2
Peacevale Road, Dor., Public way, from Norfolk Street to approximately 79: southeasterly.					02118
	84 7			*Pelham Terrace, B.P., Private wa Pelham Street to northeasterly.	y, from 3
02124	/			Tomam succe to normoustorry.	72 1
Peak Hill Road, W.R., Public way, from of	posite			02118	
58 Cerdan Avenue to 392 West Ro Parkway at Park Front Road.	20 66			Pelton Street, W.R., Public way, from Street to 651 West Roxbury Parkway.	258 Park
00101	6			1 - 17, 2 - 44	20 11
02131					6
Pearl Street, B.P., Public way, from oppos Atlantic Avenue to opposite 100 Milk Stre					6 02132
Thumber Tyende to opposite 100 min suc	61			21 - 43	20
02110	1				10 6
Pearl Street, Chsn., Public way, from 10.	5 High				6
Street to 296 Medford Street. 1 - 105, 22 - 104	2			Bouchards Court D.B. Dallis areas	02132
1 - 105, 22 - 104	5 1			Pembroke Street, B.P., Public way, Columbus Square at Warren Avenue Tremont Street.	
	1 02129			82 -130, 85 - 133	4 3
2 - 18	2				2
	6 1				1 02118
	1			135 - 141	4
	02129				4 2
Pearl Street, Dor., Public way, from Dorchester Avenue to 48 Pleasant Street. Odd	1051				1 02118
Odd	8			Pender Street, W.R., Public way, from	opposite
	3			110 Dent Street to 548 La Grange Street Odd	
_	02125			Odd	12
Even	13 9				6 6
	3				02132
	3 02125			Even	20 13
Pearl Street Place, Chsn., Private way, fr					6
Pearl Street to northwesterly.	2				6 02132
	51 1			Penfield Street, W.R., Public way, from	
02129				119 Belgrade Avenue to 75 Birch Street	
Peirson Street, Rox., Public way, from A Street between Pompeii Street and R Street to 953 Massachusetts Avenue.	usfield 8 67			02131	6
02119	10			D. I. II. G	C 11
	. 242			Penhallow Street, Dor., Public way, Mather Street to 115 Melville Avenue.	trom 11
Pelham Street, B.P., Public way, from Shawmut Avenue to 1421 Washington Str				Odd	17
3					6

Street	WdPrec	Dist PWD Zip	Street	Wd	Prec	Dist PWD
Even	7 02124 16			1 - 199, 2 - 198	20 13 6	
Even	3 3 7			200 - 320, 201 - 325	6 02132 20	
Peninsula Place, Dor., Private way, fro	02124 m Harbor				17 6	
Point Boulevard to North Point Drive.	13 33				6 02132	
02125	3			Perkins Avenue, H.P., Public way, from 6 87 Child Street to 1369 River Street.	opposite 18 12	
Penniman Street, Bri., Public way, Braintree Street to 100 Hano Street.	22 29			5 02136	8	
02146	4			*Perkins Square, W.R., Private way, fi Perkins Street to approximately 24	46 feet	
Peoples Baptist Place, B.P., Public v 830 Tremont Street to approximately southeasterly.				northwesterly.	10 96 2	
2233	37			02130		
02118	1			Perkins Street, Chsn., Public way, from Place at the M.B.T.A. Railroad to the and Somerville Boundary Line.		
Pequot Street, Rox., Public way, Calumet Street to opposite 19 Wait Stree Odd				and Somervine Boundary Line.	71 1	
	4 8			02129		
Even	10 02120 10 3			Perkins Street, Rox., W.R., Public wa between 397 and 401 Centre Street Boston and Brookline Boundary Line. Note; the portion of Perkins Street, from Parkman Drive to the Jamaicaway, is un	to the Francis	
	8 10 02120			care, control and custody of the D.C.R.	10	
*Perabo Terrace, W.R., Private way, Park Street to southwesterly.	from 205 20 11				6 2 02130	
6 02132	6			2 - 320, 205 - 399	19 3 6	
Percival Place, E.B., Private way, for Orleans Street to northwesterly.	1 31			330 - 400	2 02130 19 2	
02128	9				6	
Percival Street, Dor., Public way, from Bowdoin Street to approximately southeast of 14 Marie Street at Ronan F	251 feet			Perrin Street, Rox., Public way, fi		
1 - 39, 2 - 44	15 3 3 3 02122			Moreland Street to opposite 37 Waverly 3 4 10 02119	Street. 12 7	
41 - 49, 46 - 68	15 9 3 3 02122			Perry Street, B.P., Public way, from oppo Harrison Avenue to 1226 Washington Str 02118		
Perham Street, W.R., Public way, to Veterans of Foreign Wars Parl approximately 323 feet southeast of Street at the M.B.T.A. Railroad.	cway to			Pershing Road, W.R., Public way, fro Centre Street to opposite 35 Pond View A		

Zip

Perth Street, Dor., Public way, from 6	0 Fayston
Street to 173 Quincy Street.	13
	17
	3

02121

Perthshire Road, Bri., Public way, from 52 Dunboy Street to 53 Matchett Street.

ice y street to es materioti street.	
1 - 47, 2 - 48	22
	7
	9
	4
	02135
51 - 95, 54 - 96	22
	13
	9
	4
	02135

Peterborough Street, B.P., Public way, from opposite 15 Park Drive to 235 Park Drive.

OSITE IS THIN DITTE TO 255 I U	IK DIIVC.
1 - 99, 2 - 100	5
	2
	8
	1
	02215
105 - 137, 106 - 134	21
	1
	9
	1
	02215

Peter Parley Road, W.R., Public way, from 495 Walnut Avenue to 3252 Washington Street.

Odd	11
	7
	6
	2
	02130
Even	11
	5
	7
	2
	02130

Peters Street, S.B., Public way, from 712 East Seventh Street to 713 East Sixth Street. 6 82

02127

5

7

*Petrel Street, W.R., Private way, from 100
Maplewood Street to approximately 261 feet southwesterly. 20
36

.

02132

*Pevear Place, Rox., Private way, from 195 Dudley Street to southwest of 23 Warren Place.

```
1
10
02119
```

Street	WdPrec	Dist PWD Zip	Street	Wd	Prec Dist PWD	Zip
Piedmont Street, B.P., Public way, from Arlington Street to 79 Broadway.	100			1 - 89, 2 - 26	20 19	
	12 1				6	
02116				32 - 80	132 20	
Pierce Avenue, Dor., from 664 Adams Strapproximately 260 feet northeast of 45 Street.	Plain			32 - 60	7 6 6	
Public way, from 664 Adams Street to 44 Street.	Plain			02	132	
*Private way, from 45 Plain Stree approximately 260 feet northeasterly. 1 - 105, 2 - 70	t to			Piers Park Lane, E.B., Private way, from I Pier Drive to Lewis Street. Note; this lane, is under the care, control	and	
,	9			custody of the M.P.A.	1 31	
(7)2122			02128	9	
80 - 120, 109 - 119	16 10 3			*Pilgrim Place, Dor., Private way, from Richfield Street to northeasterly.	15	
(7)2122			20105	13	
Pierce Square, Dor., at the junction of A	dams			02125	250	
Street, Dorchester Avenue and Washi Street.	17			Pilgrim Road, Rox., Public way, from Brookline Avenue at the rear of 100 Riverwa Short Street and after an interval, from Longwood Avenue to 1 Deaconess Road.	y to	
13/14	37			_	10	
02124				8 02215	10	
Pierce Street, H.P., Public way, from Arlington Street to 60 Fairmount Avenue.				Pilsudski Way, S.B. Note; see General Jozef Pilsudski Way.		
1 - 49, 2 - 96	18 13 5 8			Pinckney Street, B.P., Public way, ff Embankment Road between Mt. Vernon St and Revere Street to 10 Joy Street.	reet	
)2136			1 - 65, 2 - 86	5 3	
61 - 127, 100 - 130	18 15				8 1	
	5 8				114	
)2136			67 - 109	5 4	
Pier 4 Boulevard, S.B., from 390 Con Street to approximately 250 feet northea	gress ast of			00	8 1	
Northern Avenue. Public way, from 390 Congress Street to Northern	thern			88 - 120, 111 - 145	114 5 5	
Avenue. *Private way, from Northern Avenue	e to				8	
approximately 250 feet northeasterly.	6 12			02	1 114	
02210	5			*Pine Avenue, H.P., Private way, from 34 Co	omo 18	
Pier Pont Road, W.R., from Playstead Ro	ad to				20	
the Walnut entrance to Franklin Park. Note; this is a park road, within Franklin this road, is under the care, control and cu	Park,			5 02136	8	
of the City of Boston Parks and Recre Department.				*Pine Road, W.R., Private way, from 19 Co Road to opposite 141 Dana Road.	20	
	77 6			6	15 6	
02132	J			02167		
Pierpont Road, W.R., Public way, from Church Street to opposite 78 Manthorne Ro				Pine Street, B.P., Public way, from 237 Harri Avenue to 900 Washington Street.	son 3	

Street	wurtet bist i wb zip street	wa	TIEC DISCI WD
	82 1	3 02126	7
02111			
*Pine Street, Chsn., Private way, from M. Way to opposite 20 Vine Street.	Ioulton 2 21 1	*Pine Tree Lane, H.P., Private way, fr Maple Leaf Drive to approximately 180 northeasterly.	
02129		02136	
Pine Street, H.P., Public way, from 1286 Park Avenue to 53 Maple Street.	6 Hyde 18 18 8	Pinewood Street, H.P., Public way, from Birchcroft Road to 43 Taunton Avenue.	m 79 18 65 8
*Pinecliff Road, W.R., Private way, from Washington Street to approximately 5' northwesterly.	78 feet 20 36	*Ping On Street, B.P., Private way, from Beach Street to 83 Essex Street.	m 68 3 82 1
02122	6	02111	
O2132 Pinedale Road, W.R., from 1048 Can Street to 46 Grew Avenue. Public way, from 1048 Canterbury Strapproximately 650 feet southwesterly.	-	Pingree Street, H.P., Public way, from 6 Avenue to 1283 Hyde Park Avenue. 5 02136	Dana 18 18 8
*Private way, from the end of the public 46 Grew Avenue.	way to 18 85 8	Pitsmoor Road, W.R., Public way, from Wyvern Street to approximately 212 northeasterly at the Stony Brook.	
	14	02131	2
Pinefield Lane, H.P., Public way, from Pinefield Road to 64 West Milton Street. 5 02136	om 14 18 20 8	Plain Street, Dor., Public way, from Chickatawbut Street to opposite 106 F Avenue. Odd	Pierce 16
Pinefield Road, H.P., Public way, from a Pine Avenue to approximately 190 northwest of Pinefield Lane. 5 02136		Even	10 3 7 02122 16 9
Pinehurst Street, W.R., Public way, fr	com 82		3
Belgrade Avenue to 132 Durnell Avenue.	011 62)2122
Odd	20 3 6 6 02131 20	Plainfield Street, W.R., Public way, from Williams Street to approximately 207 southwest of 55 Brookley Road.	
	2	02130	
	5 6 02131	Planet Street, W.R., Private way, from 11 Avenue to southwesterly.	18 95
Pine Lodge Road, W.R., Public way, from Theresa Avenue to approximately 38 northeasterly.		02130	8
6 02132	14 6	*Plant Court, Rox., Private way, from Bic Street to Horan Way.	kford 10 66 10
Pine Ridge Road, Dor., Public way, fr Gallivan Boulevard to 1060 Morton Stree		02130	
	12	*Platt Road, Bri., Private way, from oppos Mt. Vernon Street to approximately 181	

WdPrec Dist PWD Zip Street

 $\mathbf{W}\mathbf{d}$

Prec Dist PWD Zip

Street

Street	WdPrec	Dist PWD Zip	Street	Wd	Prec Dist PWI) Zip
southwesterly.	22 99			86 - 166	13 4	
02135	4				3 3	
	C 155				02125	
Playstead Road, Dor., Public way Savin Hill Avenue to near 44 Spring				137 - 161	13	
10	33				3 3	
02125					02125	
Playstead Road, W.R., from Pierpont Walnut entrance to Franklin Park. Note; this is a park road, within Fr this road, is under the care, control of the City of Boston Parks and Department.	ranklin Park, and custody			Pleasant Street, H.P., Public way, Beacon Street to 855 Metropolitan Ave 5 02136 *Pleasant Street Court, Chsn., Pri	enue. 18 16 3	
02130	77 3			from opposite 42 Pleasant S southeasterly.	Street to 2	
					31 1	
*Pleasant Avenue, W.R., Private w Westmount Avenue to southeasterly.				02129	1	
6 02132	13 6			Pleasantdale Road, W.R., Public way, a Centre Street to 116 Stimson Street.	from 2664 20 15	
				6	6	
Pleasant Street, Chsn., Public way, fr Street and 37 Monument Square to				02132		
and 102 Main Street. 1 - 17, 2 - 14	2			Pleasant Hill Avenue, Dor., Public v 119 Gallivan Boulevard to 1184 Morto		
1 - 17, 2 - 17	1			Odd Odd	17	
	1 1				12 3	
	02129				7	
18 - 60, 21 - 53	2 3			Even	02126 17	
	1			Even	4	
	1				3	
	02129				7 02126	
Pleasant Street, Dor., Public way, fr				Pleasant Hill Terrace, Dor., Public was Pleasant Hill Avenue to approximatel northeasterly.	y 100 feet 17 43	
252 East Cottage Street to 218 Hance 1 - 57	ock Street.			02126	7	
1 5/	6				from 152	
	3 3			Pleasanton Street, Rox., Public way, Homestead Street to 173 Ruthven Street		
	02125				97	
2 - 8	13 7			02121	10	
	3 3 02125			Pleasant Valley Circle, W.R., Public 434 West Roxbury Parkway to appr 450 feet southeasterly.		
10 - 50	13 8			_	66	
	3			02132	6	
52 - 82, 65 - 129	02125 13 9			Pleasantview Street, H.P., W.R., Cummins Highway to southwest Roanoke Road.	of 104	
	3 3			Public way, from 499 Cummins Hi opposite 104 Roanoke Road.	ghway to	
	02125			Private way, from 104 Roanoke southwesterly.	Road to	

Street	WdPrec	Dist PWD Zip	Street	Wd	Prec Dist PWD Zip
1 - 131, 124 - 130	18			Odd	20
1 131, 121 130	8			June	13
	5				6
	8				6
2 120	02131				02132
2 - 120	18			Even	20
	6 5				5 6
	8				6
	02131				02132
*Plover Street, W.R., Private way, from	193 St.			Pompeii Street, Rox., Public way, f Allerton Street to 931 Massachusetts Av	
Theresa Avenue to approximately 3	325 feet			Allerton Street to 951 Wassachusetts Av	67
southwesterly.	20				10
Odd	20 5			02119	
	6			Ponce Way, Rox., Public way, fr	rom 39
	6			McGreevey Way to 126 Ward Street.	10
	02132				18
Even	20				10
	10			02120	
	6 6			Pond Circle, W.R., Public way, from	opposite
	02132			230 Pond Street to 233 Pond Street.	19
	02102				26
*Plummer Place, S.B., Private wa					2
opposite 30 Middle Street to northwester				02130	
	52			*Pond Road, W.R., Private way, from	n Cedar
02127	5			Road at the rear of 51 Chestnut Road to	
				26 Oak Road.	20
Plympton Street, B.P., Public way, from					15
535 Albany Street to 650 Harrison Aven				6	2
	12 1			02132	
02118	1			Pond Street, Dor., Public way, fro	om 755
				Columbia Road to 252 East Cottage Stre	
Polk Street, Chsn., Public way, from 191				1 - 21, 2 - 10	7
Hill Street to 240 Medford Street.	2 41				9
	1				2 3
02129					02125
Pomeroy Street, Bri., from 15 Gordon	Stroot to			24 - 34	13
northwest of 44 Saunders Street.	Silect to				7
Public way, from 15 Gordon Street	to 45				3
Saunders Street.					3
*Private way, from 44 Saunders S	treet to				02125
northwesterly.	21 69			Pond Street , H.P., Public way, from 17 H Street to 66 Williams Avenue.	
02124	4			Odd	18 17
02134					4
Pomfret Street, W.R., Public way, fr	om 199				8
Corey Street to 142 Maple Street.					02136
Odd	20			Even	18
	20 6				16
	6				5 8
	02132				02136
Even	20			Devil Charact W.D. D. 111	
	18			Pond Street, W.R., Public way, from 60	
	6			Street to the Boston and Brookline B Line.	oundary
	6 02132			1 - 61, 2 - 100	19
				,	5
Pomona Avenue, W.R., Public way,					6
Chesbrough Road to 60 Sanborn Avenue) .				2
					02130

Street	WdPrec	Dist PWD Zip	Street	Wd	Prec Dist PWD	Zip
110 - 122	19				6	
	8				02131	
	6 2			181 - 423, 370 - 478	18 9	
	02130				5	
150 - 200	19				6	
	9				02131	
	6			480 - 660	18	
	2 02130				22 5	
215 - 479, 230 - 500	19				6	
210 1,7, 250 000	2				02131	
	6			505 - 659	18	
	2				11	
	02130				5 6	
Pond Street Place, B.P., Private way					02131	
Endicott Street to northeasterly.	3 41			Port Lane, S.B., from Congress Street	to Cilvor	
	1			Lane Way.	io silvei	
02113				Note ; this lane, is under the care, con	ntrol and	
Pond View Avenue, W.R., Public wa	y from 116			custody of the M.P.A.	6	
Perkins Street to 66 Pershing Road.	19				12	
3	36			02210	5	
	2			02210		
02130						
Pontiac Street, Rox., Public way Hillside Street to 1542 Tremont Stree						
1 - 75, 2 - 32	10					
	3 8					
	10					
	02120					
36 - 58	10					
	5 8					
	10					
	02120					
Pope's Hill Street, Dor., Public way Neponset Avenue to opposite 855				Porter Street, E.B., from opposite 6 Be Street at Central Square to the		
Morrissey Boulevard.				International Airport.	C4	
Odd	16			Public way, from opposite 6 Bennington Central Square to approximately 2	10 feet	
	7 3			southeast of 167 Cottage Street.	10 1000	
	7			Private way, from a point approximately		
	02122			southeast of 167 Cottage Street to the	Logan	
Even	16			International Airport. Note; the portion of Porter Street, from	m Havre	
	5 3			Street to London Street, is under t		
	7			control and custody of the MassDOT.		
	02122			1 - 119	1	
Poplar Street, W.R., Public way, from	n 732 South				4 1	
Street to 411 West Street. 1 - 43, 2 - 28	20				9	
1 - 73, 2 - 20	20			2 - 64	02128 1	
	5			2 01	6	
	6				1	
63 177 425 502	02131 18				9	
63 - 177, 425 - 503	18			70 - 244	02128	
	5			10 - 244	5	
	6				1	
76 260	02131				9	
76 - 360	19 10				02128	
	5					

Street	WdPrec	Dist PWD Zip	Street	Wd	Prec Dist PWD	Zip
151 - 243	1 2 1 9			Powell Street, W.R., from 34 Miami Terrace Summer Street. Public way, from 3 Summer Street to opposite Cass Street.		
From Orleans Street to Logan Inter Airport.	02128 mational 1			*Private way, from 29 Cass Street to 34 Mis Terrace.	20 56	
	1			02132	6	
Porter Street, W.R., Public way, fr Amory Street to 13 Bismarck Street.	02128			Powellton Road, Dor., Public way, from Columbia Road to opposite 14 Glenarm Stree		
02130	2			02121		
*Porter Terrace, W.R., Private wa opposite 108 Mt. Vernon Street to appro 267 feet northeasterly.				*Power House Street, S.B., Private way, from K Street to 779 Summer Street.	m 1 6 52 5	
6 02132	6			Power's Court, B.P., Public way, from betw	een	
Portina Road, Bri., Public way, from 1 C Terrace to opposite 37 Wiltshire Road.	Chiswick 22 99			14 and 20 Hanover Avenue to 378 North Stre Note; this street, is a public footway only.		
02135	4			02109	1	
Portland Street, B.P., Public way, a Causeway Street to Merrimac Street opposed New Chardon Street.				Poydras Street, H.P., from near 750 River St at 2 Belnel Road to southwesterly. Public way, from near 750 River Street a Belnel Road to approximately 114 southwest of Neponset Field Lane.	at 2 feet	
02114	1			Private way, from the end of the public way southwesterly.	y to 18	
Port Norfolk Street, Dor., Public way, Ericsson Street to 66 Redfield Street.	from 17 16 10			02126	55 8	
3 02122 Portsmouth Street, Bri., Public way,	7 from 58			Prairie Street, Dor., from 234 Almont Stree Elene Street. Public way, from 234 Almont Street to		
Lincoln Street to 27 Waverly Street.	22 59 4			Wabash Street. *Private way, from 18 Wabash Street to El Street.	ene 18	
Post Office Square, B.P., at the jun	ction of				35 7	
Congress Street, Milk Street, Pearl St Water Street.				02126 Prang Street, Rox.		
02100	1			Note; see Louis Prang Street. Pratt Street, Bri., Public way, from 40 Ashf	ord	
O2109 Potomac Street, W.R., Public way, fi Vermont Street to approximately 2 southeast of 11 Jennett Avenue.				Street to 24 Linden Street.	21 49 4	
6 02132 Potosi Street, Dor., Public way, from 18	6			Preble Street, S.B., Public way, from a Dorchester Avenue and near 390 Dorche Street at Andrew Square to 313 Old Cole Avenue at Vinton Street.	ster	
Road to 25 Percival Street.	15 33 3			02127	62 5	
02122				Prentiss Street, Rox., Public way, from oppo 619 Parker Street to near 1199 Tremont Stree		

Street	WdPrec	Dist PWD Zip	Street	Wd	Prec Dist PWD	Zip
	94				13	
10	7			9 02135	4	
02120				President Road, W.R., Public way, from	84	
*Presby Place, Rox., Private way, fro	m 120			Buchanan Road to 141 Weld Street.	20 66	
Winthrop Street to northeasterly.	8				6	
	77 10			02131		
02119				*President Terrace, Bri., Private way, fr	rom	
*Prescott Court, E.B., Private way, f	rom 93			between 41 and 47 Gardner Street		
Prescott Street to southwesterly.	1			approximately 80 feet southeasterly.	21	
	10				49 4	
1 02128	9			02134	T	
				Preston Road, W.R., Public way, from 20 Cha	pin	
*Prescott Place, Bri., Private way,				Avenue to 26 Westmount Avenue.	20	
Appian Way to northwesterly.	22 29			6	13	
	4			02132	O	
02134				Price Road, Bri., Public way, from 83 Glenv	rille	
Prescott Street, Chsn., Public way, fr				Avenue to 27 Long Avenue.	21	
junction of Devens Street and Harvard S 5 Washington Street.	Street to 2				79 4	
o washington survey.	11			02134	4	
02129	1			Priesing Street, Rox., Public way, from	17	
				Chestnut Avenue to 30 Mozart Street.	10	
Prescott Street, E.B., Public way, from by 350 and 364 Bremen Street to opposite 2					76 2	
Eagle Street.				02130	2	
1 - 37, 2 - 38	1 9			Primrose Street, W.R., Public way, from	38	
	1			Fairview Street to 95 Walter Street.	20	
	9				45 6	
39 - 279, 40 - 284	02128			02131	O	
,	10			Primus Avenue, B.P., Private way, from	82	
	1			Phillips Street to southeasterly.	5	
	02128				48 1	
Prescott Street, H.P., from near 175	Wolcott			02114	1	
Square to southwest of 17 Millstone Road	1.			Prince Street, B.P., Public way, from 2	289	
Public way, from near 175 Wolcott Sq opposite 17 Millstone Road.	uare to			Causeway Street and 600 Commercial Stree		
*Private way, from opposite 17 Millston	e Road			1 Garden Court Street and 5 North Square. 1 - 167, 2 - 68	3	
to southwesterly.	18			1 107, 2 00	3	
5	20 8				1	
02136	0			02	113	
Prescott Street, Rox., Public way, fi	om 11			72 - 166	3	
Dubois Street to 198 Eustis Street.	8				4 1	
	37 10				1	
02119	10			02	113	
Prescott Street Avenue, Chsn., Private wa	y, from			Prince Street, W.R., Public way, from 891 Cer		
21 Prescott Street to 67 Rutherford Avenu	ie. 2			Street at Arborway to opposite 333 Perk Street.	KIIIS	
	11 1			1 - 99, 2 - 100	19	
02129	1				9 6	
Presentation Road, Bri., Public way, fro	om 703				2	
Washington Street to approximately 1	63 feet			02 114 - 270, 115 - 265	130 19	
northeast of Bellamy Street.	22			114 - 270, 113 - 203	2	

Street	waPrec	Dist PWD Zip	Street	wa	Pre
	6 2			5 02136	8
Princeton Place, E.B., Private way, fro	02130 om 233			Prospect Street, Chsn., Public was Lowney Way between Mt. Vernon St	
Princeton Street to southeasterly.	1 10			Tremont Street to 19 Tremont Street. 1 - 21	2
1 02128	9				2 1 1
Princeton Street, E.B., Public way, from Square between near 434 Chelsea Street East Eagle Street to 269 Meridian Street. 1 - 189	and 370			2 - 42	02129 2 3 1 1 02129
2 - 132	02128			23 - 31	2 4
2 132	7 1 9				1 1 02129
142 - 376	02128 1 9			Prospect Street, H.P., Public way, fr Milton Avenue to opposite 133 N Avenue.	
201 277	9 02128			5 02136	8
201 - 375	1 10 1 9			*Prospect Terrace, Chsn., Private way, Prospect Street to northeasterly.	from 11 2 21
Priscilla Road, Bri., from 76 Chestr	02128			02129	1
Avenue to 33 Blenford Road and 75 Wal Road. Public way, from 76 Chestnut Hill Avapproximately 487 feet southeasterly.	lingford			Providence Street, B.P., Public was Arlington Street between Boylston Street James Avenue to 211 Berkeley Street.	
*Private way, from 33 Blenford Road Wallingford Road.	1 to 75 21			02116	1
9 02135	13 4			Providence Street, H.P., from 1249 Hy Avenue to 445 Metropolitan Avenue. Public way, from 5 Westminster S	treet to
Proctor Street, Rox., Public way, from Massachusetts Avenue to opposite 155 Avenue.				approximately 410 feet southwest Arlington Street. *Private way, from 1249 Hyde Park Avo	
02119	67 3			point approximately 410 feet southwes Arlington Street and after an interval, Westminster Street to 445 Metropolitan	st of 158 , from 2
Prospect Avenue, W.R., Public way, fr Brown Avenue to 131 Sycamore Street.	om 138 19 10			1 - 49, 2 - 48	18 13 5 8
5 02131	2			56 - 350, 57 - 249	02136 18
Prospect Circle, H.P., Public way, fi Prospect Street to approximately 1 southeasterly.					14 5 8 02136
5 02136	8			Province Court, B.P., Public way, from Place near 347 Washington Street to 26 l	Ordway
*Prospect Park, H.P., Private way, frow Warren Avenue to approximately 3:				Street.	3 61 1
northeasterly.	18 16			02108	1

WdPrec Dist PWD Zip Street

 $\mathbf{W}\mathbf{d}$

Prec Dist PWD Zip

Street

Street	WdPrec	Dist PWD Zip	Street	Wd	Prec Dist PWD	Zip
Province Street, B.P., Public way, Bromfield Street to 30 School Street.	3			02115	1	
02108	61 1			Public Alley No. 415, B.P., Public way, fi Gloucester Street to 14 Hereford Street.	5	
Public Alley No. 101, B.P., Public w Cross Street between Commercial S				02115	98 1	
Fulton Street to Richmond Street Commercial Street and Fulton Street.				Public Alley No. 416, B.P., Public way, fi Fairfield Street to 3 Gloucester Street.	rom 1 5 88	
02113	1			02115	1	
Public Alley No. 102, B.P., Public w Creek Square at the rear of 88 Blacksto to Marshall Street.				02115 Public Alley No. 417, B.P., Public way, fi Exeter Street to 8 Fairfield Street.	5 88	
02108	1			02116	1	
Public Alley No. 301, B.P., Public way, Pinckney Street to 70 River Street.	5 58			Public Alley No. 418, B.P., Public way, from Dartmouth Street to opposite 5 Exeter Street		
02114	1			02116		
Public Alley No. 303, B.P., Public way, Pinckney Street to approximately southeasterly, 72 feet northeasterly an	65 feet d 74 feet			Public Alley No. 419, B.P., Public way, fror Clarendon Street to 321 Dartmouth Street.	m 274 5 78 1	
southwesterly.	5 38			02116	_	
02114	1			Public Alley No. 420, B.P., Public way, from Berkeley Street to 279 Clarendon Street.	5	
Public Alley No. 401, B.P., Public wa Garrison Street to St. Botolph Street at Street.				02116	68 1	
02116	22 1			Public Alley No. 421, B.P., Public way, fi Arlington Street to 301 Berkeley Street.	rom 3 5 68	
Public Alley No. 402, B.P., Public way, Garrison Street to 261 West Newton Str	eet. 4			02116	1	
02116	22 1			Public Alley No. 422, B.P., Public way, fro Arlington Street to 299 Berkeley Street.	om 11 5 68	
Public Alley No. 403, B.P., Public way, Cumberland Street to 258 West Newton	Street.			02116	1	
	45 71			Public Alley No. 423, B.P., Public way, fror Berkeley Street to 263 Clarendon Street.	n 282 5 68	
02116				02116	1	
Public Alley No. 404, B.P., Public wa Cumberland Street to Public Alley No.	405. 4 57			02116 Public Alley No. 424, B.P., Public way, fror Clarendon Street to 303 Dartmouth Street.	5	
02116	1				68 1	
Public Alley No. 405, B.P., Public way, Huntington Avenue to 203 St. Botolph S	Street. 4 57			02116 Public Alley No. 425, B.P., Public way, from Dartmouth Street to 18 Exeter Street.	n 312 5	
02115	1				78 1	
Public Alley No. 414, B.P., Public way, Hereford Street to opposite 27 Mass Avenue.				02116 Public Alley No. 426, B.P., Public way, fro Exeter Street to 20 Fairfield Street.		

Street	WdPrec	Dist PWD Zip	Street	Wd	Prec Dist PWD	Zip
02116	1			02116	1	
Public Alley No. 427, B.P., Public way, fr Fairfield Street to 15 Gloucester Street.	5 88			Public Alley No. 439, B.P., Public way, from Clarendon Street to 265 Dartmouth Street.	5 78	
02115	1			02116	1	
Public Alley No. 428, B.P., Public way, fro Gloucester Street to 32 Hereford Street.	m 14 5 98 1			Public Alley No. 440, B.P., Public way, from 2 Dartmouth Street to 28 Exeter Street.	270 5 78 1	
02115	1			02116	1	
Public Alley No. 429, B.P., Public way, fro Hereford Street to 60 Massachusetts Avenue				Public Alley No. 441, B.P., Public way, from Exeter Street to opposite 41 Fairfield Street.	33 5 88 1	
02115				02116		
Public Alley No. 430, B.P., Public way, fro Hereford Street to 90 Massachusetts Avenue				Public Alley No. 442, B.P., Public way, from Fairfield Street to 49 Gloucester Street.	5 88 1	
02115				02116		
Public Alley No. 431, B.P., Public way, fro Gloucester Street to 46 Hereford Street.	5 98			Public Alley No. 443, B.P., Public way, from Gloucester Street to 66 Hereford Street.	5 98	
02115	1			02115	1	
Public Alley No. 432, B.P., Public way, fro Fairfield Street to 29 Gloucester Street.	m 29 5 88 1			Public Alley No. 444, B.P., Public way, fr Hereford Street between Boylston Street Newbury Street to approximately 370 southwesterly.	and	
02115					98	
Public Alley No. 433, B.P., Public way, fro Exeter Street to 30 Fairfield Street.	m 25 5 88			02115 Public Alley No. 502, B.P., Public way, fr	om 1	
02116	1			Private Alley No. 501 to Public Alley No. 50. Note; this alley, runs parallel with and between Concord Square and Rutland Square.	3.	
Public Alley No. 434, B.P., Public way, from Dartmouth Street to 26 Exeter Street.	5 78			02118	47 1	
02116 Public Alley No. 435, B.P., Public way, from	1 n 236			Public Alley No. 503, B.P., Public way, from Concord Square to 52 Rutland Square.	43 4 47	
Clarendon Street to 283 Dartmouth Street.	5 78 1			02118	1	
02116 Public Alley No. 436, B.P., Public way, from				Public Alley No. 539, B.P., Public way, from Braddock Park to 195 West Newton Street	. 4 . 32	
Berkeley Street to 233 Clarendon Street.	5 68			02116	1	
02116	1			Public Alley No. 542, B.P., Public way, from		
Public Alley No. 437, B.P., Public way, fro Arlington Street to 255 Berkeley Street.	m 15 5 68			Braddock Park to 10 Holyoke Street.	4 32 1	
	1			02116		
O2116 Public Alley No. 438, B.P., Public way, fro				Public Alley No. 543, B.P., Public way, from Holyoke Street to 208 West Canton Street.	n 5 4 22	
Arlington Street to 229 Berkeley Street.	5 68			02116	1	

Street	WdPrec	Dist PWD Zip	Street	Wd	Prec Dist PWD	Zip
Public Alley No. 701, B.P., Public way, fro Shawmut Avenue to 584 Tremont Street.	om 327 3			237 Northampton Street.	9 37	
Shawmat Avenue to 304 Hemont Street.	72				10	
02118	1			02118	00	
Public Alley No. 705, B.P., Public way, fro Shawmut Avenue to 512 Tremont Street.	3 72					
02118	1			02118		
Public Alley No. 706, B.P., Public way Newland Street between West Concord and Worcester Street to approximately 5 northwesterly. Note; this alley, runs parallel with and b West Concord Street and Worcester Street	Street 56 feet etween					
	27			Public Alley No. 809, Rox., Public way, from	69	
02118	1			Gainsborough Street to 4 Symphony Road.	4 87	
Public Alley No. 710, B.P., Public way opposite 28 East Brookline Street to 3				02115	10	
Newton Street.	8 22 1			Public Alley No. 810, Rox., Public way, fro Public Alley No. 809 to Public Alley No. 811.	4	
02118					87 10	
Public Alley No. 714, B.P., Public way, fi East Springfield Street to Public Alley No.				02115		
Last Springheid Street to Fubile Timey 110	82 21			Public Alley No. 811, Rox., Public way, from 1 Gainsborough Street to 74 Symphony Road.	11 4 87	
02118					10	
Public Alley No. 715, B.P., Public way, fro Massachusetts Avenue to Public Alley No.				Public Alley No. 818, Rox., Public way, from Public Alley No. 819 to 23 St. Stephen Street.		
02118				02115	10	
Public Alley No. 716, B.P., Public way Harrison Avenue between East Spri Street and Massachusetts Avenue to Alley No. 715.	ngfield				71 4 78 10	
02118	1			Public Alley No. 820, Rox., Public way, fro 250 Huntington Avenue to 241 St. Botol		
Public Alley No. 718, B.P., Public way, fi East Springfield Street to 1 Worcester Squ	are. 8 22				4 87 10	
02118	1			Public Alley No. 821, Rox., Public way, fro	om	
Public Alley No. 719, B.P., Public way, frr Harrison Avenue to Public Alley No. 718.	8 22			Public Alley No. 820 to Public Alley No. 822.		
02118	1			Public Alley No. 822, Rox., Public way, fro	nm	
Public Alley No. 801, Rox., Public way, fi Gainsborough Street to opposite 23 St. S Street.				Public Alley No. 821 to 241 St. Botolph Street		
	87 10			10 02115		
02115 Public Alley No. 802, Rox., Public way opposite 112 Camden Street to opposite o	, from			Public Alley No. 823, Rox., Public way, fro 238 St. Botolph Street to approximately 222 for southeasterly.		
opposite 112 Camuch Sirect to opposite 0	pposite			1		

Street	WdPrec	Dist PWD Zip	Street	Wd	Prec Dist PWD	Zip
	87				12	
02115	10			02210	5	
Public Alley No. 901, Rox., Public way, 1 Hemenway Street to 65 Hemenway Stree	t. 4 78			Purchase Street, B.P., Public way, from 1 Federal Street at Summer Street to opposite 2 High Street at the John F. Fitzgerald Expressw	00 ay	
02115	10				3 61	
Public Alley No. 903, Rox., Public way, a Edgerly Road to Haviland Street by	etween			02110	1	
Edgerly Road and Massachusetts Avenue	. 4 68 10			Puritan Avenue, Dor., Public way, from oppos 30 Richfield Street to approximately 255 f southwest of Wilrose Street.	eet	
02115 Public Alley No. 905, B.P., Public way, fr	om 428			1 - 17	15	
Marlborough Street to 51 Massac Avenue.				021	3 3	
Note; there is a branch to Public Alley N from its bend to approximately 13					15	
southwesterly.	5 98				4 3	
02115	10			19 - 29, 20 - 30	21 14	
Public Alley No. 908, B.P., Public way, fr	om 459			19 - 29, 20 - 30	1	
Marlborough Street to 29 Massac Avenue.	chusetts 5				4 3	
	98 1			021		
02115	•			Putnam Avenue, B.P., Private way, from 1 Charles Street to 78 West Cedar Street.	5	
Public Alley No. 909, Rox., Public way, Hemenway Street to 141 Massachusetts A Note; there is a branch to Public Alley N	Avenue. Io. 909,				58 1	
from Haviland Terrace to Haviland Street 02115	68 1			*Putnam Place, Rox., Private way, from Malcolm X Boulevard at Roxbury Street to Putnam Street.		
Public Alley No. 1001 , Rox., Public wa 68 Louis Prang Street to approximately 2 southwesterly.					57 10	
8 02115	10 10				1 81	
Public Alley No. 2001, E.B., Public wa				02128	9	
132 Marginal Street to 137 Webster Stree 02128	t. 1 11 9			Putnam Street, Chsn., Public way, from Common Street to the MassDOT Highway.	14 2 11	
*Pulaski, Avenue, S.B., Private way, fr	om 356			0212	1	
Athens Street to 317 West Third Street.	6 42 5			Putnam Street, E.B., Public way, from betwee 312 and 322 Bremen Street to 187 Cond		
02127	3			Street. 1 - 75	1	
Pulaski Skyway, S.B., Dor. Note; see General Casimir Pulaski Skywa	ay.				8 1 9	
Pulaski Square, S.B. Note; see General Casimir Pulaski Square	e.			021 2 - 114, 105 - 113		
Pump Station Road, S.B., from the M.P Road to 494 Summer Street. Note; this road, is under the care, cont					9 1 9	
custody of the M.P.A.	6			021	28	

	Street WdPre	c Dist PWD Zip	Street	Wd	Prec Dist PWD	Zip
83 - 95	1					
	7					
	1					
	9					
	02128					
117 - 155	1					
	6					
	1					
	9					
	02128					
126 - 198	1					
	10					
	1					
	9					
	02128					
161 - 199	1					
	5					
	1					
	9					
	02128					
D-4 C44	D 20					
	Rox., Public way, from 30					
Dudley Street to	opposite 149 Roxbury Street. 9					
	57					
	10					

Q-R

Street	WdPrec	Dist PWD Zip	Street	Wd	Prec Dist PWD	Zip
*Quail Street, W.R., Private way, from opp 140 St. Theresa Avenue to southwesterly.	osite 20 56			91 200 96 170	7 10 02121	
02132	6			81 - 209, 86 - 170	13 1 7	
Quaker Lane, B.P., Public way, from Congress Street to opposite 45 Devon Street and from 21 Congress Street to 29 Street.	Shire State 3 61			174 - 264	3 02121 13 4 7	
02109	1				3 02121	
Quarley Road, W.R., Public way, from Wyvern Street to approximately 303 northeasterly at the Stony Brook.				211 - 291 266 - 372, 303 - 401	14 1 4 3 02121 15	
02131				200 - 372, 303 - 401	1	
Queen Street, Dor., Public way, from nea Claymont Terrace to 155 King Street.	r 18 16 53 7			374 - 500	3 3 02125 15	
02122					4 3	
Queensberry Street, B.P., Public way, from Park Drive to 211 Park Drive. 1 - 85, 2 - 88	5 2 8 10			403 - 497	3 02125 15 3 3 3	
92 - 114, 93 - 111	2215 21 1 8 10 2215			Quinn Way, W.R., Public way, from 199 Street to approximately 550 feet south and northeasterly.		
*Quincefield Place, Dor., Private way, fro Quincefield Street to southwesterly.	om 5 7			02132		
7 02125	10			Quint Avenue, Bri., Public way, fr Brighton Avenue to 39 Glenville Avenue 1 - 61		
Quincefield Street, Dor., Public way, from Humphreys Street to opposite 15 Wend Street.				2 - 78	9 4 02134 21 5 9	
*Quincy Court, B.P., Private way, from North Street to southeasterly.	185 3 11 1			63 - 75	02134 21 7 9	
02113					4 02134	
*Quincy Place, Rox., Private way, from Quincy Street to southwesterly.	1 23 12 67 10			*Radcliffe Road, Bri., Private way, Quint Avenue to northwesterly. Odd		
02121	10				6 9	
Quincy Street, Rox., Dor., Public way, from Bowdoin Street to 434 Warren Street. 1 - 75, 2 - 76	12 6			Even	4 02134 21 7	

Street	WdPrec	Dist PWD Zip	Street	Wd	Prec Dist PWD	Zip
	9 4 02134			Raldne Road, H.P., Public way, from opposite Stonehill Road to West Boundary Road.	24 18 19	
Radcliffe Road, Dor., H.P., Public way, Greenfield Road to 43 Tileston Street.	from 112			5 02136	8	
1 - 101, 2 - 72	18 6 5 8			Raleigh Street, B.P., Public way, from Ba Street between Charlesgate West and Deerfi Street to 632 Beacon Street.	eld 5 10	
76 - 100	02126 18 5			8 02215	1	
	5 8 02126			Ralston Road, Dor., H.P., Public way, from Greenfield Road to 67 Oakcrest Road oppos 126 Taunton Avenue.	18 55	
Radcliffe Street, Dor., Public way, Carmen Street to 95 Harvard Street.	14			02126	8	
02121	24			Ralwood Road, H.P., Public way, from oppose 24 Ralston Road to 27 Ranley Road.	site 18 55	
Radford Lane, Dor., from 29 Carruth the M.B.T.A. Railroad.	Street to			02126	8	
Public way, from 29 Carruth Street to op Bushnell Street. *Private way, from 69 Bushnell Stre M.B.T.A. Railroad.				Rambler Road, W.R., Public way, from 10 Centre Street to approximately 581 f northwesterly.		
	8 3			02130	6	
	7 02124			Ramsdell Avenue, H.P., W.R., Public way, fr opposite 687 Hyde Park Avenue to opposite		
*Radford Place, H.P., Private way, fi River Street to approximately southeasterly.	233 feet 18			Navarre Street.	18 85 8	
5 02136	18 8			Ramsey Street, Dor., Public way, from Dudley Street to opposite 7 Hamlet Street.	780 7	
Radnor Road, Bri., Public way, from 2 Street to opposite 64 Kirkwood Street.	84 Foster 22 99 4			7 02125	10	
02135				*Rand Place, Rox., Private way, from 38 Ra Street to northeasterly.	13	
*Railroad Avenue, H.P., Private way, Pierce Street and 1 Riverside Square Arlington Street and Metropolitan A	opposite			02125	17	
southeasterly. 5 02136	18 15 8			Rand Street, Rox., Public way, from betwee and 18 Brookford Street to 21 Julian Street.	n 9 13 17 3	
Railroad Street, W.R., Public way, from 28 Corey Street to approximately northeasterly.	489 feet 20			*Randlett Place, Rox., Private way, from Brookford Street to southeasterly.		
6 02132	18 6				47	
Rainier Road, Dor., H.P., Public way Greenfield Road to opposite 27 Ralwoo	od Road.			02125 Randolph Street, B.P., Public way, from 4		
5	18 58			Albany Street to 518 Harrison Avenue.	3 72 1	
02126				02118	•	

Rainsford Island, Boston Harbor.

Street	WdPrec	Dist PWD Zip	Street	Wd	Prec Dist PWD	Zip
Ranelegh Road, Bri., Public way, fi	rom 73				47	
Hobart Street to 29 Riverview Road.	22 19			02120	10	
02135	4			*Readfield Place, Dor., Private way, from	47	
Range Road, Dor., Public way, from o	opposite			West Cottage Street to northeasterly.	8	
2020 Dorchester Avenue to 40 Mercier A					57 3	
4	17 37			02125		
	37			Reading Street, Rox., Public way, from	100	
02124				Hampden Street to 39 Island Street.	8 37	
Rangeley Street, Dor., Public way, fr					10	
Gallivan Boulevard to 10 Milton Street.	16 11			02119		
3	7			Readville Street, H.P., Public way, from 1		
02124				River Street at Neponset Valley Parkway to West Milton Street.	100	
Ranley Road, Dor., H.P., Public way, 1 Greenfield Road to 11 Ralwood Road.	from 78 18			1 - 59, 2 - 51	18	
Greenfield Road to 11 Raiwood Road.	55				19 5	
02126	8				8	
	10			58 - 170, 69 - 173	136 18	
Ransom Road, Bri., Public way, fi Claymoss Road to 15 Colborne Road.	rom 18 21			38 - 170, 09 - 173	20	
-	11				5	
9 02135	4			02	8 136	
Raven Street, Dor., Public way, from 39 (Transant			Realton Road, W.R., Public way, from 366 W	<i>l</i> eld	
Avenue to approximately 449 feet south				Street to Willowdean Avenue at 8 Parkla		
7	13			Road.	20 19	
7	33			6	6	
02125				02132		
Ravenna Road, W.R., Public way, fr				Rector Road, Dor., from 633 River Street to	the	
Cerdan Avenue to 224 Weld Street.	20 66			M.B.T.A. Railroad. Public way, from 633 River Street to	119	
	6			Hollingsworth Street.		
02131				*Private way, from 119 Hollingsworth Stree	et to	
Rawson Street, S.B., Public way, from 96				the M.B.T.A. Railroad. Note; the private portion of Rector Road, r	runs	
Street to approximately 300 feet southeas	78			parallel, with Greenfield Road Footway to		
	25			M.B.T.A. Railroad. Odd	18	
02125					4	
Rawston Road, W.R., Public way, from o	opposite				4 8	
31 Ethel Street to 165 Metropolitan Aver	iue. 18				126	
5	10 6			Even	18 5	
02131	O				5	
Raymond Street, Bri., Public way, fr	om 269			02	8 126	
Everett Street to 144 Franklin Street.	22 29			Reddy Avenue, H.P., Public way, from 917 R		
	4			Street to approximately 192 feet northwes		
02134				Frazer Street at the Wesley G. Ross Playgrou	nd.	
Raynes Road, H.P., Public way, from 8 I				1 - 89, 2 - 90	18 15	
Street to approximately 220 feet southeas	sterly. 18				5	
16	58			02	8 136	
02136				97 - 149, 98 - 150	18	
	rom Q1				8 5	
Raynor Circle, Rox., Public way, fi Ruggles Street to 159 Ruggles Street.	9				-	

3
02136

Redfield Street, Dor., Public way, from William T. Morrissey Boulevard at 410 Neponset Avenue at Neponset Circle to opposite 118 Walnut Street at Water Street. 16 10 3 7 02122

*Redford Street, Bri., Private way, from 75 Brainerd Road to 1322 Commonwealth Avenue.

icia itoua to	1322 Commonweath Twente.
Odd	21
	8
	9
	4
	02134
Even	21
	5
	9
	4
	02134

RedgateRoad,W.R.,Publicway,from15EmmonsdaleRoad to near 132 St.TheresaAvenue.201466

02132

Redlands Road, W.R., Public way, from 3 Alameda Road to 1765 Centre Street.

nead reducte in the control street.	
1 - 111, 2 - 108	20
	18
	6
	6
	02132
114 - 142, 115 - 141	20
	20
	6
	6
	02132

Red Pine Road,H.P.,Public way,from 85Milton Avenue to approximately260 feetsouthwesterly.185802136

Redwood Street, Dor., Public way, from 271
Centre Street to 12 Whitten Street. 16
43
7

02122

Reed Street, B.P., Rox., Public way, from Melnea Cass Boulevard between Harrison Avenue and Washington Street to 70 Northampton Street. Note; the portion of Reed Street, at Melnea Cass

Boulevard, is not accessible.

8
37
10

02118

85 - 125

9

5

Reverend Anthony Ciao Footway, E.B., Public way, from between and opposite 86 and 102 Bremen Street to Gove Street at the rear of 120 Orleans Street. 31

02114 Revere Street, W.R., Public way, from 8 Alveston Street to Roanoke Avenue opposite 36

96 - 142, 97 - 141

Prec Dist PWD Zip

33

22 49

4

13

33 3

6/

5

5

2

5

6

2

16

10

5

4 8

5 5

8

02114

7

Street	WdPrec	Dist PWD Zip	Street	Wd	Prec Dist PWD	Zip
Elm Street.	19 66 2			*Richard B. Ross Way, B.P., Private way, fro 1325 Boylston Street to 70 Van Ness Street.	om 5 28	
02130					10	
Rexford Street, Dor., Public way, from Blue Hill Avenue to 876 Cummins Highw Odd	7ay. 18 21 5 7					
Even	02126 18			02210		
2701	4 4 7 02126				ern 22 59	
Rexhame Street, W.R., Public way, fro				02135	4	
Belgrade Avenue to 41 Colberg Avenue. 02131	20 85 6			Richfield Park, Dor., Public way, from Richfield Street to approximately 185 for		
	(0			_	24	
Reynold Road, H.P., Public way, from Chesterfield Street to 35 Como Road.	18			02125	3	
5 02136	20 8			Richfield Street, Dor., Public way, from 3 Columbia Road at Columbia Terrace to		
Reynolds Court, B.P. Note; see Monsignor Reynolds Court.				Olney Street. 1 - 29, 2 - 32	15 1	
Reynolds Way, B.P. Note; see Monsignor Reynolds Way.					3 3	
Rhoades Street, Dor., Public way, from Blue Hill Avenue to between 668 ar Morton Street.				021 31 - 81, 44 - 83	15 2 4 3	
02124				*		
*Rhoda Street, W.R., Private way, from Centre Street at the West Roxbury Park 11 Colbert Street.	way to				om 18 16 8	
02132	U			Richmere Road, Dor., Public way, from 7		
Rice Street, Dor., Public way, from n Taylor Street to 59 Walnut Street.	ear 34 16 10 7				18 21 8	
02122	,			Richmond Place, B.P., Private way, from		
Rich Street , Dor., Public way, from oppos Delhi Street to 169 West Selden Street.	18 24				3 3 1 1	
02126	7			Richmond Street, B.P., Public way, from 1	01	
*Richard Terrace, Dor., Private way, fi Wentworth Street to approximately 16 northwesterly.				Atlantic Avenue to 275 Hanover Street. 1 - 125, 2 - 118	3 1 1 1 109	
02124				130 - 154, 135 - 155	3 3 1	

Street	WdPrec	Dist PWD Zip	Street	Wd	Prec Dist PWD 7	Zip
	1 02109			Street.	20 36	
Richmond Street, Dor., Public way, fro Adams Street to 1100 Washington Street				02132	6	
3 02124	13			*Ridgecrest Terrace, W.R., Private near 33 Ridgecrest Drive to approximate feet southeasterly.		
Richmond Street Entrance, Dor., from a 2171 Dorchester Avenue to 90 Richmond					36 6	
Note; this is a pathway, passing Dorchester Park.				02132	- Grana 47	
3 02124	13 7			Ridgemont Street, Bri., Public way Gordon Street to approximately southwest of 9 Eleanor Street.	136 feet	
Richview Street, Dor., Public way, f	rom 75			1 - 47	21 6	
Hillsdale Street to 87 Hillsdale Street.	16 11				9 4	
3 02124	7			2 - 64, 63	02134 21	
Richwood Street, W.R., Public way, fro	m 1012			2 04,03	9	
Centre Street to 66 Montview Street.	20				9 4	
6	12 6				02134	
02132				Ridgeview Avenue, Dor., Public way River Street to approximately 83 fee		
Ricker Terrace, Bri., Public way, f Cufflin Street to the Boston and	Newton			of 18 Donwood Terrace.	18 44	
Boundary Line.	22 49			02126	7	
02135	4			Ridgeway Lane, B.P., Public way,	from 138	
Rickerhill Road, W.R., Public way, fr Manthorne Road to approximately				Cambridge Street to Derne Street Hancock Street and Temple Street.	t between 3	
northeast of Brucewood Street.					61 1	
1 - 9, 2 - 36	20 20			02114		
	6 6			Ridgewood Street, Dor., Public way Draper Street to 90 Topliff Street.	y, from 36	
15 - 37	02132 20			Odd	15 5	
13 - 3/	19				4	
	6 6				3 02122	
	02132			Even	15 7	
Ridge Road, Bri., Private way, from 116					3	
Street to 139 Murdock Street.	22 69				3 02122	
02135	4			Ridlon Road, Dor., H.P., Public way	, from 118	
Ridge Street, W.R., Public way, from 172 Avenue to 171 Sycamore Street.	2 Brown			Blake Street to 645 Cummins Highwa 1 - 65, 2 - 70	18 6	
1 - 37, 2 - 50	19 10				5 8	
	5				02126	
	2 02131			71 - 79	18 21	
47 - 51	19 13				5	
	5				8 02126	
	2 02131			*Riley Road, H.P., Private way, Neponset Valley Parkway to 45 Sierra		
*Ridgecrest Drive, W.R., Private wa opposite 10 Mann Street to 5114 Was				Section 1997	20	

Gillespie's Lane to 430 River Street.

Street	urrec D	ist i w D Zip	Street	wu	1160
1 7	14 7			02125	3
02126	,				1.6
Riverdale Road, Dor., Private way, from southeast of 23 Desmond Road, running parallel with the Neponset River Reservation of	lel			Roanoke Avenue, W.R., Public way, from Alveston Street to opposite 36 Elm Street opposite 3 Revere Street.	
	lel 18 14			02130	2
	7			*Roanoke Road, H.P., Private way, from ne Wood Avenue to northwest of 121 Pleasant	ar 97 view
2	52 22 29 4			Street. 50 - 116, 111 - 115	18 8 5 8
02134				0	2126
Rivermoor Street, W.R., from Gardner Street 59 Charles Park Road to approximately 1,49 feet southwesterly. Public way, from Gardner Street at 59 Charles Park Road to approximately 734 feet	93 es			59 - 107 0	18 6 5 8 2126
	20 56			Robbart Lane, H.P., Private way, from opp 69 Prospect Street to southeasterly. 5 02136	osite 18 16 8
02132	3				
Riverside Square, H.P., from 760 Metropolita Avenue to 976 River Street. Public way, from 760 Metropolitan Avenue to approximately 525 feet northeasterly and after an interval, from a point approximately 150 fees outheast 976 River Street to 976 River Street.	to			Robert Street, W.R., Public way, from opp 22 Belgrade Avenue to 902 South Street. 1 - 9, 2 - 8	20 2 5 6 2131
	a			14 - 104, 15 - 97 0	20 4 5 6 2131
5 02136				Robert S. Peabody Circle, W.R., from Fra Park Road to Glen Lane near and opposite	
1	14 22 11 4			Blue Hill Avenue. Note; this circle, is within Franklin Park, under the care, control and custody of Boston Parks and Recreation Department.	
Riverway, Rox., from near 259 Brooklin	ne			02130	2
Avenue at Pilgrim Road opposite Fenway opposite 914 Huntington Avenue. Note; this is a park road, under the care, control and custody of the D.C.R.				*Roberts Place, H.P., Private way, from 39 Milton Street to southwesterly.	West 18 20
100 - 314 1	4 10 8			5 02136	8
0221	10			Robeson Street, W.R., Public way, from Forest Hills Street to 32 Sigourney Street.	1 70 11 76 2
1 0221	8 10			02130 Robey Street, Dor., Public way, from Marshfield Street to approximately 263	
Roach Street, Dor., Public way, from 117 Dorchester Avenue to 142 Pleasant Street.				southwest of opposite 52 East Cottage Stree 1 - 71, 2 - 72	

WdPrec Dist PWD Zip Street

Wd

Prec Dist PWD Zip

Street

Street	VdPrec	Dist PWD Zip	Street	Wd	Prec Dist PWI	Z ip
	7 3			02126	8	
77 - 105, 78 - 104	119 8 5			*Rock Terrace, Dor., Private way, fro Olney Street to Rockmount Street.	m 63	
	7			Odd	15 2	
02	119				4 3	
Robin Street, W.R., Public way, from 105 Grange Street to approximately 133 northeast of 392 Park Street.	feet 20			Even	02121 14 1	
6 02132	10 6				4 3 02121	
Robin Hood Street, Dor., Public way, from				Rockdale Street, Dor., Public way, fron		
Hartford Street to opposite 40 Magnolia Stree Odd	13 2			Cummins Highway to 11 Rector Road.	18 44 8	
	7 3			02126	O	
Even 02	125 13			Rockford Street, Dor., Public way, fro Clifton Street to 504 Dudley Street.		
	4 7			Odd	8 6	
02	3 125				7 3	
Robinson Street, Dor., Public way, from				Even	02119 8	
Adams Street to 31 Draper Street.	15 93				5 7	
02122	3				3	
Robinwood Avenue, W.R., Public way, from Centre Street to opposite 40 Rockview Street 1 - 107, 40, 40A, 42, 48				*Rock Hill Road, W.R., Private way, fro Paul Gore Street to 38 Paul Gore Street.	02119 m 12 19	
, , , ,	5 6 2			02130	16 2	
2 - 108, Except for above and be addresses.	130			*Rockingham Avenue, W.R., Private way, 5095 Washington Street to approximately feet northwesterly.		
	6 2				36 6	
	130			02132		
66, 72	19 5 6			Rockingham Road, Dor., Public way, from Cummins Highway to 125 Greenfield Road		
	2 130			5 02126	8	
Robken Road, W.R., Public way, from Hazelmere Road to opposite 44 Selwyn Stree				Rockland Avenue, Rox., Public way, fro Dale Street to 20 Rockland Street.	m 43 12 37	
1	56				10	
02131				02119		
*Rock Avenue, Dor., Private way, from Norfolk Street to northwesterly.	229 17 74			Rockland Street, Rox., Public way, from 95 Street to Kensington Park near 3 She Street.		
02124	7			1 - 27, 2 - 8	12 1	
*Rock Road, Dor., H.P., Private way, from Greenfield Road to southwesterly.	158 18 65				7 10 02119	

Street	WdPrec	Dist PWD Zip	Street	Wd	Prec Dist PWD	Zip
10 - 124, 29 - 91	12 3 7 10 02119			188 Warren Street to approximately 350 southeasterly to approximately 38 northeasterly. Public way, from 162 Warren Street approximately 225 feet northeasterly and 188 Warren Street to approximately 350	feet to from	
Rockland Street, W.R., Public way, fro Washington Street to the Boston and Boundary Line.				southeasterly. *Private way, from a point approximately		
6 02132	15 6			feet northeast of 162 Warren Stree approximately 38 feet northeasterly.	et to 12 17	
Rockledge Street, Rox., Public way, Lambert Avenue to 9 Thornton Street.	9			02119	10	
02119	57 10			*Rockway Street, Dor., Private way, fro Regis Road to 19 Rexford Street.	om 61 18 21	
Rockmere Street, Dor., Public way, Caspian Way to 15 Grampian Way.	from 26 13			5 02126	7	
3 02125	10 3			Rockwell Street, Dor., Public way, fro Milton Avenue to 801 Washington Street. Odd	m 90 17	
*Rockmount Street, Dor., Private way, Puritan Avenue to 10 Rock Terrace.	15				8 4 7	
02121	24			Even	02124 17 10	
Rockne Avenue, Dor., Public way, fr Gallivan Boulevard to 61 Hill Top Stree					4 7 02124	
3 02124	7			Rockwood Street, W.R., Public way, from Pond Street to the Boston and Brod	okline	
Rockvale Circle, W.R., Public way, fro Washington Street to approximately southeasterly.				Boundary Line. 02130	19 26 2	
02130	6			Rockwood Terrace, W.R., Public way, fro Rockwood Street to approximately 480 easterly and southerly.		
*Rockview Place, W.R., Private way, Rockview Street to southeasterly.	from 10 19 46			02130	26 2	
02130	2			Rocky Nook Terrace, W.R., Public way, fro Glen Road to approximately 260	om 46 feet	
Rockview Street , W.R., Public way, Green Street to 57 Spring Park Avenue. 1 - 25, 2 - 70	19			northeasterly.	11 76 2	
	4 6 2			Rodman Street, W.R., Public way, from		
49 - 91	02130 19 5			Patten Street to 170 Wachusett Street.	19 76 2	
	6 2 02130			*Rodney Street, Bri., Private way, fron	n 667	
78 - 118, 93 - 115	19 6 6			Cambridge Street to northeasterly.	21 69 4	
	02 02 130			02135 Rogers Street, S.B., Public way, from	374	
Rockville Park, Rox., from 162 Warren approximately 225 feet northeasterly a				Dorchester Street to 32 General Willia Devine Way.	m H. 7	

Street	WdPrec	Dist PWD Zip	Street	Wd	Prec Dist PWD Zip
	62 5			*Private way, from the end of the public	•
02127				the M.B.T.A. Railroad.	14 44
Rogers-Crowley Way, S.B. Note; see Crowley-Rogers Way.				02121	3
Rogers Park Avenue, Bri., Public opposite 120 Foster Street to 217 Lake 1 - 17				Ronan Street, Dor., Public way, f Bellevue Street to approximately 3 southeasterly.	
	4			02125	
2 - 66	02135 22 10 9			Rosa Street, H.P., Public way, from 94 Street to approximately 580 feet north at the Wesley G. Ross Playground. 1 - 91, 2 - 110	
	4 02135				15
21 - 65	22 9				5 8 02136
	9 4 02135			99 - 151, 118 - 166	18 8
Roland Street, Chsn., Public way,					5 8
M.B.T.A. Railroad to the Boston and S	Somerville				02136
Boundary Line.	2 71 1			Rosaria Street, Dor., Public way, f Chickatawbut Street to 89 Oakton Avenu	
02129					7
Rollins Place, B.P., Private way, from Street to northwesterly.	25 Revere 5 48			02122 Rosebery Road, Dor., H.P., Public way,	from 86
02114	1			Greenfield Road to 98 Taunton Avenue. Odd	18 6
*Rollins Street, B.P., Private way, from 519 and 535 Harrison Avenue Washington Street.				Even	5 8 02126 18 5 5
*Romar Terrace, Rox., Private way,	from 140				02126
Cedar Street to southwesterly. 02119	11 17 10			Roseclair Street, Dor., Public way, fr Boston Street to 857 Dorchester Avenu Mt. Vernon Street.	
*Romsey Circle, Dor., Private way,	from 20			02125	3
Romsey Street to southwesterly.	13 83 3			02125 Rosecliff Street, W.R., Public way, from 130 Kittredge Street to 4374 Washington	1 Street.
02125				10	18 56
Romsey Street, Dor., Public way, f Dorchester Avenue to opposite 11.	5 Sydney			02131	
Street.	13 83 3			Rosecliff Terrace, W.R., Public way, Rosecliff Street to approximately 2	35 feet
02125				southwesterly.	18 10
Ronald Street, Dor., from 9 Brinsley St. M.B.T.A. Railroad.				5 02131	6
Public way, from 9 Brinsley approximately 88 feet southeast of Street.				Rosedale Street, Dor., Public way, fr Washington Street to 73 Whitfield Street	

02124	Roslin Street, Dor., Public way, from 60 Ocean Street to between 726 and 740 Washington
Rose Garden Circle, Bri., Public way, from 242 Foster Street to approximately 233 feet	Street. 17 94 7
southeasterly. 22	02124
02135	Roslindale Avenue, W.R., Public way, from 784 West Roxbury Parkway between Nikisch
Roseglen Road, H.P., Public way, from 59 Birchcroft Road to approximately 210 feet northeasterly. 18 65	Avenue and Orange Street to approximately 90 feet northeast of 107 Albano Street. 68 - 128, 73 - 151 20 5
02126	6 02131
Roseland Street, Dor., Public way, from 1735 Dorchester Avenue to opposite 43 Samoset Street. 16 33 7	132 - 288, 155 - 289 20 9 5 6 02131
02124	*Roslyn Place, W.R., Private way, from 151
Rosemary Street, W.R., Public way, from 158 South Street to approximately 510 feet southeasterly at the M.B.T.A. Railroad.	Chestnut Avenue to northwesterly. 19
6 2	02130
02130	*Ross Place, S.B., Private way, from 130 O Street to easterly.
*Rosemere Court, W.R., Private way, from between 12 and 24 Florence Street to approximately 125 feet northeasterly.	92 02127
10 5 02131	*Ross Road, Dor., Private way, from 546 Gallivan Boulevard to 176 Minot Street. 16
Rosemont Street, Dor., Public way, from 496	93
Adams Street to opposite 74 Train Street. Odd 16	02124
7 3 7	*Ross Way, B.P. Note; see Richard B. Ross Way.
Even 02122 5 3	Rosselerin Road, Dor., Public way, from 40 Daly Street to opposite 112 Train Street. 16 73
7	02122
Rosemont Street, H.P., Public way, from 107 Taunton Avenue to 19 Tileston Street. 18 55	Rosseter Street, Dor., Public way, from 96 Bowdoin Avenue to 39 Eldon Street. 14 44 3
02126	02121
Roseway, W.R., Public way, from 470 Centre Street to approximately 506 feet southeasterly.	Rossmore Road, W.R., Public way, from 281 Forest Hills Street to 3520 Washington Street. 11 86
19 3 62	02130
02130	Roswell Street, Rox., Public way, from 63
Rosewood Street, Dor., Public way, from 837 Cummins Highway to 27 Rector Road. 18 44	Langdon Street between George Street and Norfolk Avenue opposite Cedric Street to opposite 89 Shirley Street. 8
02126	02119

	•
*Rougemont Place, Rox., Private way, from opposite 1926 Columbus Avenue near 22 West Walnut Park to southwesterly. 11 47	Roxbury Court, Rox., Public way, from 55 Malcolm X Boulevard and Roxbury Street to approximately 238 feet northeasterly. 9 57
02119	02120
Round Hill Street, Rox., Public way, from 60 Day Street to 81 Walden Street. 10 66 10	Roxbury Street, Rox., Public way, from Anita Terrace to Malcolm X Boulevard and after an interval, from near 55 Malcolm X Boulevard to 2343 Washington Street.
02130	1 - 321, 2 - 286 9 5
*Rowe Court, W.R., Private way, from 134 Rowe Street to 148 Rowe Street. 19 10 5 02131	292 - 316 292 - 316 297 - 316
Rowe Street, W.R., Public way, from 161 Brown Avenue to opposite 71 Seymour Street. 19	10 02119
5 02131	Roxton Street, Dor., Public way, from 150 Glenway Street to 99 Greenwood Street. 14 24
Rowell Street, Dor., Public way, from 65 Cushing Avenue to 90 Hancock Street.	02121
Odd 13 6 3 3 3	Royal Street, Bri., Public way, from opposite 53 Coolidge Road to near 500 Lincoln Street. Odd 22
Even 02125 5 7	9 4 4 02134 Even 22
3 02125	2 9
*Rowen Court, W.R., Private way, from 13 Union Avenue to northwesterly. 11 76	4 02134 Royce Road, Bri., Public way, from 29 Brainerd
02130	Road to 1246 Commonwealth Avenue. 21 59
Rowena Street, Dor., Public way, from opposite 35 Bushnell Street to 21 Carruth Street. 16	02134
83 7 02124	Roys Street, Rox., Public way, from 18 Chestnut Avenue to 39 Lamartine Street. 10 76
*Rowe's Wharf, B.P., Private way, from	02130
Atlantic Avenue between East India Row and Seaport Boulevard opposite High Street. 3 61	Roy Smith Bridge, Dor., that portion of the Southeast Expressway, over the Neponset River, connecting with the Sargent William G. Walsh
02110	Memorial Expressway. Note; this bridge, is under the care, control and
Rowley Street, Dor., Public way, from 94 Houghton Street to Worrell Street near Pope's Hill Street. 16 53 7	custody of the MassDOT. Rozella Street, Dor., Public way, from 440 Adams Street to opposite 15 Elmdale Street. 16 53
02122	7
Roxana Street, H.P., Public way, from 1467 River Street to opposite 27 Sunnyside Street. 18	02122 Ruffing Street , H.P., Public way, from 25 Lodgehill Road to 161 Sherrin Street. 18
5 02136	5 02136

Wd

	•
Rugby Road, Dor., Public way, from 677	*Private way, from 89 Chesbrough Road to 106
Cummins Highway to 149 Greenfield Road.	Sanborn Avenue.
1 - 23, 2 - 46	1 - 19 20
21	5
5	n
8	D
02126	021.32
25 - 41 18 6	20
5	17
8	6
02126	6
02120	02132
Rugdale Road, Dor., Public way, from 14 Valley	23 - 37, 24 - 32
Road to 1020 Washington Street.	13
Odd 17	
13	00100
3	
7	Rundel Park Dor from 797 Ashmont Street to
02124	near 40 Elmer Road.
Even 17	Public way from 297 Ashmont Street to
4	approximately 253 feet southeasterly
3	*D : ((1 1 (1 11:
7	40 El - B - 1
02124	83
Rugg Road, Bri., Public way, from 84 Braintree	
Street to 441 Cambridge Street. 22	· ·
29	
4	*Running Brook Road, W.R., Private way, from
02134	69 Woodley Avenue to opposite 136 Woodley
Buggles Count Boy Dublic way from amonito	Avenue. 20
Ruggles Court, Rox., Public way, from opposite	26
13 Ruggles Street to approximately 259 feet southwesterly.	
southwesterly. 9 57	02122
10	
02119	Rusherd Street, Rox., I done way, from hear 52
0211)	Allerton Street to 953 Massachusetts Avenue. 8
Ruggles Street, Rox., Public way, from opposite	67
499 Huntington Avenue to 1175 Tremont Street	02119
opposite Whittier Street and after an interval,	02119
from opposite 1155 Tremont Street at Columbus	Rushmore Street, Bri., from 97 Academy Hill
Avenue to 2193 Washington Street.	Road to 28 Mt. Vernon Street.
1 - 237, 148 - 238	1 uone way, nom 97 Academy nim Road to
4	approximately 420 feet northwesterly.
7	*Private way, from the end of the public way to
10	28 Mt. Varnan Street 22
02119 2 - 40	0.0
2 - 40 9 5	4
5 7	02125
10	
02119	Kuskii Koau, 11.1., 111vate way, 110111 1 Talifat
42 - 144	Avenue at 125 wood Avenue to 55 Tarrar
42 - 144	Avenue.
7	Note, the portion of Ruskin Road, from 99
10	Tarrai Avenue to approximately 125 rect
02120	normerly, is open to public travel.
245 - 379, 250 - 380 4	03
9	O Company of the Comp
7	02130
10	Ruskin Street, W.R., Public way, from 225
02115	Corey Street to between 608 and 634 Weld
Dumford Dood WD from 207 D 1 Ct	Street. 20
Rumford Road, W.R., from 367 Baker Street to	20
106 Sanborn Avenue.	6
Public way, from 367 Baker Street to 96	02122
Chesbrough Road.	02132

Ruskindale Road, H.P., Public way, opposite 40 Ralston Road to 122 Wood Av 1 - 165, 2 - 164	enue. 18 6 5 8 02126 18	Rutherford Avenue, Chsn., Public way, from New Rutherford Avenue near City Square to 31 Union Street and after an interval, from New Rutherford Avenue near West School Street to 24 Cambridge Street at Sullivan Square. 1 - 269, 2 - 330 2 1
	5 5 8 02126	277 - 419 277 - 419 2 6
Russell Street, Chsn., Public way, fro Auburn Street to 36 Pearl Street.		02129
1 - 15, 2 - 16	2 5 1 1	350 - 628, 425 - 627 2 7 1
15B - 49	02129 2	02129
	6 1 1	*Ruthven Park, Rox., Private way, from 71 Ruthven Street to southwesterly. 12 97
18 - 120, 93 - 119	02129 2 6 1	02121
51 - 91 1/2	1 02129 2 5 1	Ruthven Street, Rox., Public way, from 55 Elm Hill Avenue to 346 Walnut Avenue. 1 - 25, 2 - 106 12 8 7
Russett Road, W.R., Public way, from 10 Road to the Boston and Brookline Bou Line. 1 - 75, 2 - 76		10 02121 53 - 187, 122 - 198 12 9 7 10
	20 7 6 6 02132 20 19	Rutland Square, B.P., Public way, from 488 Columbus Avenue to 705 Tremont Street. 4 47 02118
	6 6 02132	Rutland Street, B.P., Public way, from 692 Tremont Street to near 1601 Washington Street. Odd 9
Rustic Road, W.R., Public way, from Bellevue Street to 52 Emmonsdale Road.	205 20 14	1 2 1
6 02132	6	02118 Even 9
Rustlewood Road, W.R., Public way, from Corey Street to approximately 390 southwesterly.	feet 20	2 7 1 02118
6 02132	18 6	Rutledge Street, W.R., Public way, from 56 Bellevue Street to 167 Park Street.
Ruth Street, E.B., Public way, from Br Street to 210 Marginal Street and 195 W Street.	ebster 1	1 - 29, 2 - 12 20 11 9 6
02128	11 9	02132 16 - 30 20 14

Street	WdPrec	Dist PWD Zip	Street	Wd	Prec Dist PWD	Zip
Ruxton Road, Dor., Public way, from Road to 21 Rugby Road.				Ryan Road, Bri., Public way, from near Keenan Road to approximately 96 northeasterly and approximately 150 southwesterly.		
Odd	18 21 5 8 02126			02135 Ryder Hill Road, Bri., Public way, from Brayton Road to approximately 176 southwesterly.		
Even	18 6 5 8 02126			02135	49	

S

Street	WdPrec	Dist PWD Zip	Street	Wd Prec	Dist PWD Zip
Sachem Street, Rox., Public way, from Calumet Street to 80 Parker Hill Avenue.	om 61 10			Salem Street, B.P., Public way, from Street to near 46 Cross Street betwee Street and Hanover Street.	
1 - 19, 2 - 12	3			1 - 169, 2 - 76	3
	8				3
	10 02120				1 1
16 - 42, 35 - 41	10				02113
	5 8			78 - 134	3 4
	10				1
46 - 80, 47 - 81	02120				1 02113
40 - 80, 47 - 81	10 4			136 - 160	3
	8				3
	10 02120				1 1
Sackville Street, Chsn., Public way, fro					02113
Bunker Hill Street to 354 Medford Street.	2			162 - 202, 171 - 211	$\frac{3}{2}$
	51				1
02129	1				1
Saco Street, Dor., Public way, from 12 Ne	nonset				02113
Avenue to approximately 297 feet northea				Salem Street, Chsn., Public way, from Street to 271 Main Street.	n 102 High 2
2	16			Street to 271 Main Street.	61
2	37			02129	1
02122					0
Safford Street, H.P., Public way, from				Salem Street Avenue, Chsn., Public 108 High Street to 8 Salem Street.	way, from 2
Metropolitan Avenue to 175 Wood Avenu	e. 18 85			Too Ingh Successes a success Success	61
	8			02129	1
02136					
Sagamore Street, Dor., Public way, fr Savin Hill Avenue to opposite 52 Sudan S 1 - 31, 2 - 50				*Salem Hill Court, Chsn., Private opposite 7 Holden Row to 8 Pearl Stre	
1 31,2 30	9			02120	1
	3			02129	
	02125			*Salerno Place, S.B., Private way, from	
35 - 49	13			Seventh Street to northerly.	7 22
	10 3				5
	3			02127	
51 - 75, 54 - 74	02125 13			Salina Road, Dor., Public way, from	_
70,017.	8			Hill Street to 12 Southwick Street.	16 73
	3				7
	02125			02122	
Salcombe Street, Dor., Public way, fro	m 108			*Salisbury Park, Dor., Private way	, from 111
Cushing Avenue to 125 Stoughton Street.				Park Street to northwesterly.	16
Odd	13 6				13 7
	3			02122	
	3 02125			Salman Street, W.R., Public way,	
Even	13			Crosstown Avenue to opposite 4	
	9			Road.	20 15
	3			6	10
	02125			02132	
				Salt Lane, B.P., Public way, from Creat Scott Alley to 25 Union Street.	eek Square 3

Street	WdPrec	Dist PWD Zip	Street	Wd Prec	Dist PWD Zip
	61			02124	7
02108	1			02124	40 Codon
Salutation Street, B.P., Public way, from Commercial Street to 439 Hanover Street.	m 372 3 11			Sanford Street, Dor., Public way, from Street to 1221 Washington Street.	17 14 7
02109	1			02126	
Sammett Avenue, W.R., Public way, Toppan Avenue to approximately 29 northerly and approximately 260 feet sout) feet			*Sanford Street, H.P., Private way Vallaro Road to the Boston and Boundary Line. Odd	d Dedham
7	52				19 5
02131					8 02136
Samoset Street, Dor., Public way, from Centre Street to 144 Welles Avenue.	167 16 33 7			Even	18 20 5 8
02124				Sanger Street, S.B., Public way, from	02136
*Samuel Morse Way, Chsn., Private way 25 Corey Street to 66 Decatur Street.	2 21			Eighth Street to 447 East Seventh Street	
02129	1			02127	
				San Juan Street, B.P., Public way, Shawmut Avenue to 419 Shawmut Av	
Sanborn Avenue, W.R., Public way, opposite 18 Tarleton Road to 366 Ve				02118	
Street. 1 - 139, 64 - 140	20 13			Santuit Street, Dor., Public way Roseland Street to 156 Welles Avenue	e. 16 33
	6 6			02124	7
2 - 60	02132 20 5 6			Saranac Street, Dor., Public way, Adams Street to 155 Minot Street.	16 93
	6 02132			02122	7
143 - 153, 144 - 154	20 17 6 6			Saratoga Place, E.B., Private way, fro 13 Saratoga Street to northwesterly.	1 61
	02132			02128	9
Sanderson Place, Bri., Public way, from Faneuil Street to approximately 34 southwesterly.				Saratoga Street, E.B., Public way, fro Square at 219 Border Street to the I Winthrop Boundary Line. 1 - 259, 2 - 258	
9 02135	4			1 - 239, 2 - 236	6 1
Sandgrav Road, Chsn., Public way, from Rutherford Avenue opposite 46 Ruth Avenue to approximately 365 feet southwe	erford			301 - 601, 302 - 586	9 02128 1 10 1 9
02129				588 - 864, 603 - 863	02128 1
*Sandpiper Lane, W.R., Private way, Kingbird Road to Osprey Way.	from 14 94			300 301, 003 003	11 1

Street	WdPrec	Dist PWD Zip	Street	Wd Prec	Dist PWD Zip
865 - 979, 866 - 986	9 02128 1 13 1			136 - 250, 139 - 249	7 02126 18 21 5 7
992 - 1276, 993 - 1275	02128 1 12 1 9			Saville Street, W.R., Public wa Street and 45 Woodard Road Street.	
*Sargent Crossway, W.R., Private 329 Perkins Street to the Boston and Boundary Line.				Even	11 6 6 02132 20 10 6
O2146 Sargent Square, Rox., at the junct entrance to Franklin Park, Seaver Walnut Avenue.				Savin Street, Rox., Public wa 270 Blue Hill Avenue to 390 W	6 02132 y, from opposite arren Street. 12 67
02130 Sargent Street, Dor., Public way, Hartford Street to 94 Howard Avenue.				O2119 Savin Hill Avenue, Dor., Publ Pleasant Street to and then aro	
O2125 Sargent's Wharf, B.P., Private v opposite 266 Commercial Street at Eastern Avenue.				432 Savin Hill Avenue. Note; the bridge, crossing ov Expressway and the M.B.T.A. I as the John T. Marr Bridge, thi the care, control and custody of 1 - 37	Railroad, is know is bridge, is under
O2109 Sargent William G. Walsh Expressway, Dor., the portion of the Expressway, from its connection General Casimir Pulaski Skyway to	with the			2 - 82	3 3 02125 13 9 3
Smith Bridge. Note; this expressway, is under the ca and custody of the MassDOT. Saunders Street, Bri., Public way,	from 587			39 - 81	02125 15 6 3 3
Cambridge Street to 78 North Beacon 02134	69 4			83 - 389, 84 - 432	02125 13 10 3 3 02125
Savannah Avenue, Dor., from 118 Alr to 700 Cummins Highway. Public way, from 118 Almont Str Monterey Avenue and after an interv point approximately 124 feet no between 57 and 75 Messinger Stre Cummins Highway.	eet to 25 val, from a rtheast of eet to 700			Savin Hill Court, Dor., Public Savin Hill Avenue to approximate northeasterly. 3 02125	e way, from 371
*Private way, from near 20 Monterey a point approximately 124 feet no between 57 and 75 Messinger Street. 1 - 137, 2 - 132				Savin Hill Lane, Dor., Private Savin Hill Avenue to southeaste 3 02125	

Street	WdPrec	Dist PWD Zip	Street	Wd Prec	Dist PWD Zip
*Savin Hill Terrace, Dor., Private way, 225 Savin Hill Avenue to southeasterly.	from 13 10			*Sayward Place, S.B., Private way, opposite 19 Woodward Street to northeaste	
3 02125	3			02127	5
Savoy Street, B.P., Public way, from Harrison Avenue to 1284 Washington Street				Sayward Street, Dor., Public way, from op 61 Bird Street to 468 Columbia Road.	oposite 15 13 3
02118	1			02125	3
Sawyer Avenue, Dor., Public way, from Cushing Avenue to 85 Pleasant Street. 1 - 113, 20 - 78	13 9			Schiller Road, W.R., Public way, fro Rockland Street to the Boston and De Boundary Line.	edham 20 15
	3 3			6 02132	6
80 - 114	02125 13 6 3 3 02125			Schiller Street, Rox., Public way, from Heath Street to 91 Minden Street. 02130	n 188 10 66 10
*Sawyer Terrace, Bri., Private way, fro Ashford Street to approximately 258 northeasterly.	m 66			Schirmer Road, W.R., Public way, from Church Street to 121 Willow Street. 1 - 89, 2 - 88	n 128 20 19
1 - 15, 16 - 20	21 3 9				6 6 02132
2 - 12	4 02134 21 4			92 - 126	20 18 6 6
	9 4 02134			93 - 125	02132 20 20
Saxton Street, Dor., Public way, from 67 Ro Street to 84 Savin Hill Avenue.	-				6 6 02132
1 - 83, 58 - 76	13 10 3 3 02125			School Street, B.P., Public way, from 58 Tr Street to 283 Washington Street. Note; there is a branch to School Street, fr School Street to 315 Washington Street.	remont
2 - 56	13 9 3 3			02108	61 1
87 - 115, 90 - 120	02125 13 8 3			School Street, Bri., Private way, from 46 Waverly Street to southwesterly.	22 59 4
	3)2125			02135 School Street, Chsn., Public way, from be 220 and 230 Bunker Hill Street to 231	
Saybrook Street, Bri., Public way, from Dustin Street to 218 Market Street.	22 69			Street. 1 - 21	2
02135	4				1 1
*Saybrook Terrace, Bri., Private way, fro Saybrook Street to northeasterly.	22 69			2 - 22	02129 2 6
02135	4				1 02129

Street	WdPrec	Dist PWD Zip	Street	Wd Prec	Dist PWD Zip
26 - 90, 27 - 91	2 5 1			Schuyler Street, Rox., Public way, from Blue Hill Avenue to 90 Elm Hill Avenue.	12 77
	1 02129			02121	10
School Street, Dor., Public way, from 7 Street at Thane Street to 427 Washingt				*Science Drive, Bri., Private way, Academic Way to Stadium Road.	from 22 19
1	43			02134	4
O2124 School Street, Rox., W.R., Public v. between 170 and 186 Amory Street Walnut Avenue. 1 - 91, 2 - 90				Scollay Square, B.P., Public way, from Street and Tremont Street to Somerset Str Sudbury Street.	reet and 3 61
- /-, - /-	5 7			02114	1
94 - 188, 95 - 179	02119 11 4			Scotia Street, Rox., Public way, from 40 Street to St. Cecilia Street.	Dalton 4 68
	6 2			02115	
*School Street Place, W.R., Private	02119			Scott Alley, B.P., Public way, from Creek at Salt Lane to 24 North Street.	Square 3 61
16 Cleaves Street to 37 School Street.	11 57			02108	1
02119	2			*Scott Place, S.B., Private way, from 7 Fifth Street to northerly.	6
*School House Court, Chsn., Private Charles Street Place to approximately southeasterly.				02127	82 5
02129	1			Scottfield Road, Bri., Public way, fror Commonwealth Avenue to 208 Kelton St	reet. 21 89
*Schortmann's Terrace, W.R., Prifrom opposite 27 Goethe Street to 65 Street. 6 02132				02134 Scribner Road, H.P., Public way, fr Sunnyside Street to approximately 19 northwesterly.	
*Schrepel Place, S.B., Private way, East Third Street to northerly.	from 550			5 02136 Seaborn Street, Dor., Public way, from 74	8 Contro
02127	52 5			Street to 45 Kenwood Street.	17 64 7
Schroeder Plaza, Rox., near 1199 Trem				02124	1
between Prentiss Street and Ruggles Sinote; this is the location of the City Police Headquarters.				*Seafood Way, S.B., Private way, fro Kennedy Avenue to northeasterly.	om Fid 6 12 5
02120	10			02210	3
*Schubert Street, W.R., Private way, Washington Street to approximately northwesterly at the West Roxbury Par	256 feet kway. 20 95			Seager Court, Bri., Private way, from 16 Street to southwesterly.	Faneuil 22 12 4
02131	6			Seaport Boulevard, B.P., S.B., Public wa 440 Atlantic Avenue to D Street at 212 N	

Avenue.

Street	WdPrec	Dist PWD Zip	Street	Wd Prec	Dist PWD Zip
Note; the portion of Seaport Boulevard Street to D Street at 212 Northern Av					3 02121
under the care, control and custody				Conver Chront E.D. Dublic way	
M.P.A.	3			Seaver Street, E.B., Public way, Sumner Street to 188 Webster Street.	1
	61 5				11
02210				02128	9
Seaport Lane, S.B., Private way, from C					from 672
Street between D Street and World Trad Avenue to 200 Seaport Boulevard.	e Center			Seaverns Avenue, W.R., Public way, Centre Street to between 1 and 30 Elm	
Note; this lane, is under the care, cor	trol and				66
custody of the M.P.A.	6			02130	2
	12				_
02210	5			Sea View Avenue, E.B., Public v opposite 20 Drumlin Road to 99 Orien	t Avenue.
Searle Road, W.R., Public way, from Grange Street to opposite 78 Maplewood				14	1 19
Grange street to opposite 70 Maple wood	20			02128	
10	66				
02132				*Sea View Terrace, Dor., Private way Savin Hill Avenue to northeasterly.	y, from 349 13
Seattle Street, Bri., Public way, fro				-	10
Cambridge Street to approximately 3 northwest of 46 Hopedale Street.	398 feet 22			3 02125	3
northwest of 40 fropedate street.	19				S 0: 4
02124	4			Second Avenue, Chsn., Private way, 1 Street between First Avenue and Thi	
02134				to Sixteenth Street between First A	
*Seaver Place, B.P., Private way, fr				Third Avenue.	2 21
Tremont Street to opposite 80 Warrenton					1
	51 21			02129	
02116				Second New Way, H.P., Public way, fr	
	£ C-14			Street opposite 87 Fairmount Avenue Street.	18
Seaver Square, Rox., at the junction of Street and Ruggles Street.	9 Cabot				13
	47			5 02136	8
02120	10				6 00
	c 25			Sedalia Road, Dor., Public way, Beaumont Street to opposite 90 Elmer	
Seaver Street, Dor., Rox., Public way, Erie Street to 366 Walnut Avenue.	from 3/				83
2 - 44	12			02124	7
	8			02124	
	7 10/2			Sedgwick Street, W.R., Public way, fro A. Andrew Street to 34 South Street.	m 25 John
	02121			1 - 119, 100 - 120	19
52 - 88	12			.,	6
	9 7				6 2
	10/2				02130
	02121			2 - 88	19
94 - 304 and Franklin Park.	12 7				9
	7				6 2
	10/2				02130
315 - 365, 324 - 364	02121 14			*Seeanar Road, W.R., Private way,	from 164
310 300, 321 301	3			Florence Street to approximately	
	4			northeasterly.	19
	3 02121			5	13
380 - 432, 381 - 431	14			02131	2
	6			Sefton Street, Dor., H.P., Public way,	from 196
	4			Greenfield Road to 33 Mariposa Stree	

	Street	WdPrec	Dist PWD Zip	Street	Wd Prec	Dist PWD Zip
		65			Avenue.	18
02126		8				65 8
	.R., Public way, from	267			02126	
	to approximately 230				Semont Road, Dor., Public way, Dorchester Avenue to opposite 3 Road.	
		2			02124	,
Even		02130 19 6 6 2			*Senator Bolling Circle, W.R., from 367 Harvard Street to 401 Har	
		02130			02124	
	r., Public way, from 105 N n 920 and 952 Morton Str				Senders Court, H.P., Public way, fi Road to approximately 450 feet	
10		47			and southwesterly.	18 19
02124	a :	60			5 02136	8
	Bri., Public way, fron 143 Kilsyth Road.	21			Sentry Hill Place, B.P., Private w Revere Street to northeasterly.	5
		14 9 4			02114	48 1
44 - 58, 45 -	63	02146 21 13 9 4 02146			Service Place, Rox., Public way, fr A. Glynn Way at the rear of 133 Street to approximately 146 feet no	Southampton
*Selma Street	E.B., Private way, from	n 93			02118	
	o 98 Orient Avenue.	1 13 9			Service Road, E.B., from Love Neptune Road. Note; this road, is under the care custody of the MassDOT	
Selwyn Street, W. Street to Morrison Street.	R., from opposite 50 Far n Street at the rear of 16	quhar Weld			1 02128	10 9
Public way, from o Robken Road.	pposite 50 Farquhar Stree				Seventh Street, Chsn., Public way Avenue between Ninth Street and	Sixthe Street
*Private way, from Street at the rear of 1 - 131, 66 -		rrison 20			to 38 Third Avenue.	2 21 1
2 - 64	(1 5 6 02131			02129 Sewall Street, Rox., Public way, fi Avenue to 1466 Tremont Street.	rom 19 Delle 10 28
2 - 04		20 4 5			02120	10
Comits Co.		6)2131			*Sexton Court, Dor., Private wa Boston Street to northwesterly.	y, from 227 7 92
	Chsn., Public way, fro pposite 16 Lawrence Stree	et. 2 11			02125	3
02129	Dog HD Baldie	1			Seymour Road, W.R., Private opposite 6 Banks Street to 354 Core	
	Dor., H.P., Public way, ighway to opposite 99					1/

Street	WdPrec	Dist PWD Zip	Street	Wd Prec	Dist PWD Zip
6 02132	6			6	10 6
Seymour Street, W.R., Public way, fro				02132	
Brown Avenue to near 1017 Canterbury St	19			Shawmut Avenue, B.P., Rox., Publi 51 Roxbury Street at Malcolm X I	
10	58			330 Tremont Street. 1 - 209	5
02131 Shehazz Way Poy Public way from on	nosito				1 2
Shabazz Way , Rox., Public way, from op 15 Bethune Way to 1130 Harrison Avenue.					1 02118
02119	10			2 - 208	3 8
Shafter Street, Dor., Public way, from op	posite				2 1
25 Vassar Street to 5 Waterlow Street.	14 24			211 - 333, 212 - 346	02118 3
02121	3				7 2
Shandon Road, W.R., Public way, fro.	m 15				1 02118
Franklin Hill Avenue to 45 Franklin Avenue.	Hill 14			335 - 453, 348 - 452	9 1
	94 7				2 1
02124	_			454 - 534, 457 - 533	02118 9
 Shanley Street, Bri., from 446 Washington to southwesterly at Rogers Park. Public way, from 446 Washington Streapproximately 283 feet southwesterly. 				434 334, 137 333	2 7 1
*Private way, from the end of the public v	ay to			535 - 675, 540 - 676	02118 9
southwesterly at Rogers Park.	22 10				3 7
9 02135	4				10 02118
Shannon Street, Bri., Public way, from 63	Union 22			677 - 753, 686 - 750	9 4
Street to 230 Washington Street.	39 4				7 10
02135	4			757 - 839, 762 - 840	02119 9
Sharon Court, E.B., Private way, from Havre Street to northwesterly.	n 186 1			,	5 7
·	61 9				10 02119
02128				Shawmut Street, B.P., Public wa	
Sharp Street, Dor., Public way, from 13 A Street to approximately 324 feet northeast				Church Street to Coconut Grove Lar	12
the M.B.T.A. Railroad.	17 64			02116	1
02124	7			Shawsheen Road, E.B., from 124 Street to the M.B.T.A. Railroad.	Bayswater
*Shattuck Street, Rox., Private way, Binney Street between Children's Way Francis Street to southeasterly.				Public way, from 124 Bayswater St Saratoga Street and after an interval Barnes Avenue to approximately northeasterly at the M.B.T.A. Railro	al, from 127 y 147 feet ad.
8 02115	10			*Private way, from 1132 Saratoga S Barnes Avenue.	1
Shaughnessy Square, Rox. Note; see Herbert P. Shaughnessy Square.				1 02128	12 9
Shaw Street, W.R., Public way, from 18 Grange Street at 4 Brier Road to 14 Sp Street.				Sheafe Street, B.P., Public way, from Street to between 19 and 31 Snow H	

Street	WdPrec	Dist PWD Zip	Street	Wd Prec	Dist PWD Zip
Odd	3			02125	4
Even	2 1 1 02113 3 3			O2135 Shepherd Avenue, Rox., Public way, fre Huntington Avenue to approximately 1 southerly.	60 feet 10 48
	1 1			02115	10
*Sheafe Street, Chsn., Private way, Cook Street to opposite 7 Cook Street C	02113 from 12 court. 2 51			Shepton Street, Dor., Public way, from Dorchester Avenue to 51 Florida Street.	n 1782 16 63 7
02129	1			*Shepton Terrace, S.B., Private way, fr	om 679
Sheffield Road, W.R., Public way, Selwyn Street to 22 Walter Street.	20 15			East Eighth Street to southerly. 02127	7 12 5
02131	6			Sherbrook Street, W.R., Public way, fr	om 560
Shelby Street, E.B., Public way, fr Lexington Street to 472 Saratoga Street. 1 - 19, 2 - 20				La Grange Street to 189 Temple Street. 7 - 23, 8 - 24	20 12 6 6
21 - 41, 22 - 38	9 02128 1 10 1			37 - 59, 58	02132 20 13 6 6 02132
Sheldon Street, W.R., Public way, fi Cummins Highway to opposite 53 Avenue.	02128 rom 100			*Sheridan Place, Rox., W.R., Private wa 97 Forbes Street to 100 Sheridan Street. 02130	19 16 2
5 02131	2			Sheridan Square, B.P., Rox., at the jun	
Shenandoah Street, Dor., Public wa opposite 76 Carruth Street to Wessex St				Albany Street and Northampton Street. 2/3 2/7 02119	8
02124				Sheridan Street, Rox., W.R., Public wa	
*Shepard Court, H.P., Private way, f Reservation Road to northeasterly.	211 18 12 8			376 Centre Street to 115 Chestnut Avenu 02130	e. 19 16 2
O2136 Shepard Place, Bri., Private way, Shepard Street to northwesterly.	from 41 22 38 4			*Sherman Court, S.B., Private way, fr Athens Street to 338 West Broadway.	om 273 6 32 5
02135				*Sherman Road, W.R., Private way	y from
Shepard Street, Bri., Public way, from 8 Street to 256 Washington Street.	39 Union 22 38 4			Independence Drive at the Boston and Br Boundary Line to the Boston and Br Boundary Line. 107 - 135, and all of the even number	rookline rookline ers. 20
Shepard Way, Bri., Private way, Shepard Street to southeasterly.	from 36 22 38				20 6 6 02167

Street

*Sherman Square, Chsn., Private way, from near 3 Mystic Avenue between Dorrance Street	Shirley Square, Rox. Note; see Governor Shirley Square.
and Sherman Street. 2 71	Shirley Street, Rox., Public way, from 490 Dudley Street to near 1033 Massachusetts Avenue.
02129	1 - 51, 2 - 50 8
*Sherman Street, Chsn., Private way, from near 3 Mystic Avenue at Sherman Square to the Boston and Somerville Boundary Line. 2 71 1	5 7 3 02119 55 - 171, 72 - 172
02129	6 7
Sherman Street, Rox., Public way, from 17 Dale Street to 10 Rockland Street at Kensington Park	3 02119
3 10 02119	*Short Road, W.R., Private way, from 179 Grove Street to opposite and near 19 Overlook Road. 20 15
*Sherman Street, W.R., Private way, from 61 Hawthorne Street to 182 Poplar Street. 19	6 02132
5 02131	Short Street, Chsn., Public way, from 417 Bunker Hill Street to 526 Medford Street. 2 71
Sherrin Street, H.P., from 95 Dale Street to opposite 18 Magee Street.	02129
Public way, from opposite 18 Magee Street to 779 Beechmont Street and after an interval, from a point approximately 68 feet southwest of 127 Windham Road to a point approximately 111 feet northeast of 120 Windham Road.	Short Street, E.B., Private way, from opposite 109 Coleridge Street to northwesterly at the M.B.T.A. Railroad. 1 1 1 9
*Private way, from opposite 779 Beechmont Street to a point approximately 68 feet southwest of 127 Windham Road and after an interval, from a point approximately 111 feet northeast of 120 Windham Road to 95 Dale Street. 18 22 5	*Short Street, Rox., Private way, from 331 Brookline Avenue to opposite and near 103 Pilgrim Road. 4 10 8 10 02215
*Sherwood Court, Rox., Private way, from 8 Shetland Street to 121 Shirley Street. 8 67	Short Street Place, Chsn., Private way, from opposite 9 Short Street to northwesterly. 2 71 1 02129
02119	*Shrewsbury Road, W.R., Private way, from
Sherwood Street, W.R., Public way, from 140 Cummins Highway to between 205 and 213 Florence Street. 19	near 1305 Centre Street to 2 Veterans of Foreign Wars Parkway. 20 66 6
5 02131	02131
Shetland Street, Rox., Public way, from 176 Norfolk Avenue to 145 Shirley Street. 8 67	Shurland Street, W.R., Public way, from 24 Gartland Street to 23 Kenton Road. 11 76 2
3	02130
O2119 Shipway Place, Chsn., Private way, from 104 First Avenue between Ninth Street and Thirteenth Street to Boston Harbor. 2 21	Sidlaw Road, Bri., Public way, from opposite 125 Chiswick Road to 1847 Commonwealth Avenue. 21
02129	02135

,	2301 W2 24p States W4 11ce
Sidley Road, W.R., Public way, from 84 Church Street to approximately 219 feet southwest of Ardmore Rd.	Silver Street, S.B., Public way, from 150 Dorchester Avenue to the northwesterly side of the South Boston Haul Road, then from the southeasterly side of the South Boston Haul
19 6 6	Road to 88 B Street and after an interval, from 233 D Street to 29 G Street. 1 - 79, 2 - 72
02132 17 - 25 20 7	1 2 5
6 6 02132	183 - 275, 186 - 276 6 3 2 5
Sierra Road, H.P., from 284 Neponset Valley Parkway to 20 Riley Road. Public way, from 284 Neponset Valley Parkway	277 - 383, 278 - 376 6 4 2
to approximately 200 feet northeasterly.	5 02127
*Private way, from the end of the public way to 20 Riley Road. 18 20	Silver Lane Way, S.B., from D Street to Northern Avenue. Note; this way, is under the care, control and
5 02136 Signapora Street W.B. Bublic way from	custody of the M.P.A. 6 12
Sigourney Street, W.R., Public way, from opposite 79 Glen Road to 495 Walnut Ave at Peter Parley Road.	02210
1 - 25, 2 - 66 11 7 6	Silvia Court, H.P., Public way, from 42 Raldne Road to approximately 490 feet southwesterly and southeasterly. 18
2 02130 From 27 Sigourney Street to Walnut Avenue, on the southeasterly side of	5 02136
Sigourney Street only. 12 7 7 7 2	*Simbroco Street, W.R., Private way, from 83 Gardner Street to approximately 413 feet northeasterly. 20 56
02130 Silber Way, B.P., Public way, from Back Street	02132
between Deerfield Street and Granby Street to 595 Commonwealth Avenue. 5	*Sinclair Road, Bri., Private way, from 45 North Beacon Street to northeasterly. 22 59
8 02215	02134
Silloway Street, Dor., Public way, from 7 Mather Street to between 115 and 125 Melville Avenue. 16	Sixteenth Street, Chsn., Public way, from Chelsea Street to First Avenue. 2
3	02129
02124	Sixth Street, Chsn., Public way, from 34 First
*Silva Place, Rox., Private way, from 30 Hazelwood Street to southwesterly. 12 67	Avenue to Third Avenue. 2 21 02129
02119	Skyline Road, H.P., Public way, from 69
*Silver Place, B.P., Private way, from 151 Charles Street to easterly.	Prospect Street to approximately 472 feet northwesterly. 18
58 1	5 02136
02114	

Street

Slayton Way, Rox., Public way, from Ritchie Street at Columbus Avenue to approximately 455 feet southerly, easterly and southerly. 11 27 10 Snow Place, B.P., Private way, from 85 Arch Street to 82 Hawley Street. 3 61 02110 Snow Street, Bri., Public way, from 39 Union Street to 212 Washington Street. 22 39 4 02135	
27 10 Snow Place, B.P., Private way, from 85 Arch Street to 82 Hawley Street. 3 61 02110 Snow Street, Bri., Public way, from 39 Union Street to 212 Washington Street. 22 39 4	
02119 Snow Street, Bri., Public way, from 39 Union Street to 212 Washington Street. 22 39 4	
Snow Street, Bri., Public way, from 39 Union Street to 212 Washington Street. 22 39 4	
Street to 212 Washington Street. 22 39 4	
Sleeper Street, S.B., Public way, from 308 Congress Street to opposite 12 Northern Avenue. Note: there is still a portion of the original	
Note; there is still a portion of the original Sleeper Street (before it was relocated in	
"2012"), that runs parallel with the current location of Sleeper Street, (from Northern 02124	
Avenue to below Seaport Boulevard), that is still a public way. Note; see Old Sleeper Street. 6 12 Snow Hill Street, B.P., Public way, from opposite 109 Charter Street to 101 Prince Street. 1 - 23, 2 - 38 3	
5 02210	
Slocum Road, W.R., Public way, from 173 Moss Hill Road to approximately 750 feet northeast and northwest of Surreyhill Lane. 19 27 - 59, 42 - 60 3 26	
02130 02130 1 02113	
*Smith Court, B.P., Private way, from 46 Joy Sojourner Truth Court, Rox., Public way, from	
Street to westerly. 3 Melnea Cass Boulevard between Shawmut Avenue and 63 Ruggles Street. 9 1 47	
02114	
Smith Street, Rox., Public way, from 662 Huntington Avenue to 34 Worthington Street and after an interval, from 22A St. Alphonsus Street to 673A Parker Street. 1 - 35, 2 - 148 10 02120 Solaris Road, H.P., Public way, from 1903 River Street to the Boston and Dedham Boundary Line. 18 14	
2 8 02136	
Soldiers Field Place, Bri., Public way, from 1550 Soldiers Field Place, Bri., Public way, from 1550 Soldiers Field Road to approximately 720 feet southeasterly. 22 8	
$ \begin{array}{c cccc} 10 & & & & 4 \\ 02120 & & & & 02134 \end{array} $	
Smith Way, Dor. Note; see Bishop Joe L. Smith Way. Soldiers Field Road, Bri., from the Boston University Bridge thru the Charles River	
Reservation to Western Avenue. Note; this is a park road, under the care, control and custody of the D.C.R. Reservation to Western Avenue. Note; this is a park road, under the care, control and custody of the D.C.R. From north of Babcock Street to the Boston University Bridge. 21	
12/19 58 2	
02136 4 02134	
Snelling Place, B.P., Private way, from 7 Hull Street to northeasterly. 3 21 From north of Babcock Street to Everette Street. 22 1	

Street	WdPrec	Dist PWD Zip	Street	Wd Prec	Dist PWD Zip
	9			1 - 61, 2 - 30	19
	4 02163				9 6
From Everett Street to Western Ave	enue. 22				2
	5 9			32 - 58	02130 19
	4			32 30	6
	02134				6 2
					02130
Soldiers Field Road Extension, Bri., fi	rom Leo			60 - 90, 67 - 97	11 9
M. Birmingham Parkway and Western to North Beacon Street.	Avenue				9
Note ; this is a park road, under the care	, control				2 02130
and custody of the D.C.R.	22 12			92 - 260, 101 - 249	11
9	4				10 9
02135					2
Soley Street, Chsn., Public way, f				251 - 399, 264 - 400	02130 19
Monument Square to 55 Warren Street.	2 31			231 - 399, 204 - 400	7
	1				6 2
02129					02130
Somerset Street, B.P., Public way, Beacon Street to 98 Cambridge Street.	from 1			401- 503, 402 - 500	19 7
Bedeon Sheet to 70 Cambridge Sheet.	61				6
02108	1				2
				502 - 534, 505 - 541	02131 19
Songin Way, S.B. Note; see Father Anthony Songin Way.					2
Sonoma Street, Rox., Public way, from	108 Elm				6 2
Hill Avenue to 83 Maple Street.	12			555 (70.5(2.600	02131
	77 10			555 - 679, 562 - 680	19 11
02121					5 2
Sorrento Street, Bri., Public way, fr					02131
Cambridge Street to approximately 2 northwesterly.	240 feet 22			702 - 760, 703 - 785	20
norm westerly.	19				2 5
02134	4				2
South Street, B.P., Public way, fro	om 178			805 - 873, 810 - 990	02131 20
Kneeland Street to Essex Street					4
Atlantic Avenue and Lincoln Street.	3 82				5 6
	1			001 021	02131
02111				881 - 931	20 1
South Street, Bri., Public way, from Chestnut Hill Avenue to 1987 Commo					5
Avenue.	niweaini				6 02131
Odd	22 9			992 - 1102, 941 - 1101	20
	9				7 6
	4 02135				6
Even	21				02131
16				South Street Footway, W.R., P. Conway Street to southeasterly	
	9 4			of the M.B.T.A. Railroad to	the southeasterly
	02135			line of the M.B.T.A. Railroad.	20 45
South Street, W.R., Public way, from	opposite			02121	6
789 Centre Street to 1638 Centre Street.				02131	

Street	wuitec	Dist I WD Zip	Street	wu liet	Di	
Southampton Street, Rox., S.B., Pub				95, 98	19	
from near 573 Dorchester Avenue at Square to near 875 Massachusetts Avenue					7 6	
Note; the portion of Southampton Stro					2	
the M.B.T.A. Railroad near Ellery Stre					02130	
M.B.T.A. Railroad near Newmarket S				Carth Barrer Chart F.D. Ballin	C	
under the care, control and custody				South Bremen Street, E.B., Public		
MassDOT.				Marginal Street to between 209 and 2 Street.	39 Summer	
1 - 55	8			Succi.	31	
	3 7				9	
	1			02128		
	02118			4	_	
2 - 270	8			*South Campus Drive, Bri., Private		
	2			North Harvard Street to Western Aven		
	2				19 4	
	1			02134	7	
63 - 271	02118 8					
03 - 271	6			*South Cedar Place, B.P., Private wa	ay, from 18	
	7			Winchester Street to southeasterly.		
	1				12	
	02118			02116	1	
289 - 399	7			02116		
	8			South Charlame Court, Rox., Public		
	2			Charlame Street to approximately		
	02118			southwesterly.	12 57	
290 - 398	7				10	
	5			02119	10	
	2			Carath Charless Tassas Des D	1.1:	
	02110			South Charlame Terrace, Rox., Profession Charlame Street to approximate		
400 - 436	02118 7			southwesterly.	12	
-100 -130	5				57	
	2				10	
	1			02119		
	02127			South Conway Street, W.R., Public	way from	
401 - 425	7			opposite 814 Robert Street and or		
	8 2			South Fairview Street to 814 South St	reet. 20	
	1				45	
	02127			02121	6	
438 - 508, 457 - 509	7			02131		
	6			South Crescent Circuit, Bri., Public	way, from	
	2			66 Breck Avenue to approximately		
	1 02127			southeast of Regal Street.	22	
					49 4	
South Bay Avenue, Rox., Public way,				02135		
Atkinson Street to near 17 Moore Street	. 8 22					
	1			Southeast Expressway, Dor., Rox.	kynyay and	
02118	•			Note; see General Casimir Pulaski S Sargent William G. Walsh	Memorial	
	г ,			Expressway.	111011101141	
South Boston Haul Road, S.B., from Road to Northern Avenue.	Frontage				C+ ++	
Note; this haul road, is under the care	control			Souther Road, Dor., from 683 Adam southwesterly.	is Street to	
and custody of the MassDOT.	, control			,	Street to	
3				approximately 230 feet southwesterly.		
Southbourne Road, W.R., Public way,	from 13			Private way, from the end of the pub		
Eastland Road to opposite 335 Hy				southwesterly.	16	
Avenue.					83	
7 - 85, 6 - 84	19			02122	7	
	12					
	6			Southern Avenue, Dor., Public way,		
	2 02130			and opposite 161 New England Ave Washington Street.	nue to 583	
	02130			washington succt.		

WdPrec Dist PWD Zip

 $\mathbf{W}\mathbf{d}$

Street

Prec

Dist PWD Zip

Street

Street	WdPrec	Dist PWD Zip	Street	Wd Prec	Dist PWD Zip
1 - 39	17			Drive.	13
	3 4				33
	7			02125	
2 - 138, 55 - 137	02124 17			South Quincy Place, Chsn., Private way, from	
	5			St. Martin Street to northwesterly.	2 71
	4 7			02120	1
	02124			02129	206
South Fairview Street, W.R., Public w 814 South Street to near 30 South Wal				South Russell Street, B.P., Public way, from Cambridge Street to 35 Myrtle Street.	206
at Fallon Field.	20			Odd	3 5
	45 6				8
02131	Ü			Oc	1 2114
South Hobart Street, Bri., Public way,	from 188			Even	3
Faneuil Street to 53 Oakland Street. 1 - 29, 35 - 79, 50 - 80	22				6 1
	10			or	1 2114
	9 4				
2 - 16	02135 22			South Sydney Street, Dor., Public way, f opposite 65 Bay Street to 109 Savin	
2 - 10	11			Avenue.	13 10
	9 4			3	3
20.46	02135			02125	
20 - 46	22 12			Southview Street, Dor., Public way, from Savin Hill Avenue to approximately 380	
	9 4			southwesterly and southeasterly.	13
	02135			3	10
South Huntington Avenue, Rox., W.R.				02125	
way, from 451 Centre Street to 914 Hu Avenue.	ıntington			South Walter Street, W.R., Public way, from South Street to 55 South Fairview Street.	
1 - 321, 2 - 246	10			South Street to 33 South Fairview Street.	20 45
	8 8			02131	6
	10 02130			South Waverly Street, Bri., Public way, 1	rom
252 - 390, 335 - 389	10			opposite 31 Duval Street and opposite	56
	9 6			Waverly Street to 94 Lincoln Street.	22 59
	2			02125	4
393 - 433, 394 - 432	02130 19			02135	·
	3			South Whitney Street, Rox., Public way, 1 1568 Tremont Street to approximately 162	
	6 2			southwesterly.	10 38
	02130				10
Southmere Road, Dor., Public way, Ledgebrook Road to opposite 295 River				02120	
Leagebrook Road to opposite 293 Kivei	18			Southwick Street, Dor., Public way, from Freeport Street to 218 Neponset Avenue.	571 16
1	47			Treeport sheet to 210 repenset rivenue.	73
02126				02122	7
South Munroe Terrace, Dor., Public way, from				Southwood Street, Rox., Public way, from	203
151 Neponset Avenue to 104 Train Stree	et. 16 73			Blue Hill Avenue to 48 Edgewood Street.	12
02122	7				47 10
	ov from			02119	
South Point Drive, Dor., Private we opposite 401 Mt. Vernon Street to No				Spalding Street, W.R., Public way, from South Street to approximately 326	

Street	WdPrec	Dist PWD Zip	Street	Wd Prec	Dist PWD Zip
southeasterly.	11			127 - 151, 128 - 156	17
6	10 6				5 4
02130	0				7
Sparhawk Street, Bri., Public wa	av from				02124
between 715 and 731 Cambridge Stre				Spice Street, Chsn., Public wa	ry, from 44
Market Street.				Cambridge Street to approximat	
1 - 3	22 6			southeasterly at the M.B.T.A. Railr	oad. 2 71
	9				1
	4			02129	
2 - 50, 5 - 51	02135 22			Spinney Street, W.R., Public w	
2 00,0 01	3			Cowing Street to 26 Sparrow Stree	
	9			6	10 6
	4 02135			02132	
Snamery Street WD from 222 St					
Sparrow Street, W.R., from 222 St. Avenue to southeasterly. Public way, from 222 St. Theresa Ave Partridge Street.				Spofford Road, Bri., Public way Commonwealth Avenue to opposite Avenue.	
*Private way, from 70 Partridge	Street to			Odd	21
southeasterly.	20				5 9
	10				4
6 02132	6			Even	02134 21
	ov from			Even	7
Spaulding Street, Dor., Public w opposite 37 Daly Street to 93 Train Street.					9
11	73				4 02134
02122	7				
	0 F			*Sprague Place, H.P., Private w	
Speare Place, Rox., Private way, from 1 Street to 121 St. Stephen Street at Oper				Sprague Street to northeasterly.	18 20
Succession 121 St. Stephen Succession Gpc.	48			5	8
10	7			02136	
10 02115				Sprague Street, H.P., Public way, i	
Spectacle Island, Boston Harbor.	1			West Milton Street to the Boston Boundary Line.	and Dedham 18
•	1			Boundary Eme.	20
*Speedway Avenue, Bri., Private w				5	8
McDonald Avenue to 273 Western Aven	ue 22 19			02136	
	4			Spring Lane, B.P., Public way, fi	
02134				Devonshire Street to 278 Washington	on Street. 3
Speedwell Street, Dor., Public way,	from 205				1
Hamilton Street to 30 Topliff Street.	15			02109	
	73 3			Spring Lane, H.P., Private	way, from
02122	3			Reservation Avenue to southwester	
Spencer Street, Dor., Public way, from	opposite				85 8
85 Harvard Street to 270 Talbot Ave Aspinwall Road.				02136	
1 - 59, 2 - 58	17			*Spring Road, W.R., Private	
	1 4			Overlook Road at the rear of 522' Street to northwest of 251 Cottage	
	3				15
77 100 79 110	02124			6 02132	6
77 - 109, 78 - 110	17 3				
	4			Spring Street, W.R., Public way Centre Street at Temple Street to the	
	7			Dedham Boundary Line.	IC DUSTOII AIIU
	02124				

Street	warree	Dist PWD Zip	Street	Wd	Prec	Dist PWD Zip
1 - 355, 2 - 94	20			*Spruce Place.	B.P., Private way, from 3 S	nruce.
	5			Street to northe		5
	6 6				-	38
	02132			02108		1
102 - 354	20				D.D. D1.1: 6 40 D.	
	16 6				B.P., Public way, from 49 Be ite 31 Chestnut Street.	eacon 5
	6			Succession opposi	no or enoginal direct.	38
	02132			02100		1
*Springdale Street, Dor., Private way.	from			02108		
opposite 28 Denny Street to the souther					ri., Public way, from opposit	
side of the State Highway.	13			Western Avenu	Street to between 216 and	1 224
3	10 3			Odd		22
02125	5					2 9
Springer Street, S.B., Public way, from 51	4 East					4
Eighth Street to 489 East Seventh Street.	7				0	2134
	22			Even		22
02127	5					1 9
	fuo 62					4
Spring Garden Street, Dor., Public way, Crescent Avenue to 66 Harbor View Stree					C	2134
Crescent Tivenue to 00 Turbor View Buce	3 3			St. Albans Ro	ad, Rox., Public way, from	n 22
00105					to 779 Huntington Avenue.	10
02125				1 - 9, 2 - 3	36	10
Spring Hill Road, H.P., Public way, fro						8
Highland Street to 92 Milton Avenue.	18 16					10
5	8			11 - 55	(02115 10
02136				11 - 33		4
Spring Park Avenue, W.R., Public way	, from					8
512 Centre Street to 183 Chestnut Avenue					(10 02115
1 - 81, 42 - 80	19 4				(2113
	6					
	2			St. Alphonsus	Street, Rox., Public way,	from
2 - 38	02130 19			122 Calumet	Street to between 620 and	
2 - 36	3			Huntington Av		10
	6			1 - 67, 2 -	02	10 1
	2 02130					8
						10
Springvale Avenue, W.R., Public way, fr Spring Street to approximately 200				73 - 123, 8		02120 10
northwesterly.	20			, , , , ,		2
	56					8
02122	6				(10 02120
02132				129 - 181,	, 130 - 182	10
Spring Valley Road, W.R., Public way						3
opposite 188 Spring Street to approximate feet northwesterly.	20					8 10
Tool Horalin esterily.	56				C	2120
02122	6			St Andrew E	Road, E.B., Public way,	
02132					Annavoy Street to 22 Bays	
Spruce Court, B.P., Private way, from 3				Street.	,	1
Street to northeasterly.	5 38			1		12 9
	1			1 02128		9
02108					and D.D. Davi Building	- France
				near 7 Harcour	eet, B.P., Rox., Public way, rt Street to approximately 23: 0 Gainsborough Street.	

Street	WdPrec	Dist PWD Zip	Street	Wd Prec	Dist PWD Zip
1 - 99, 2 - 84	4			Newton Street.	8
	2 2				22 1
	1			02118	•
86 - 214, 101 - 213	02116 4 5 7			St. Germain Street, Rox., Public v Dalton Street between Belvidere S Clearway Street to 168 Massachusetts	treet and
229 - 295, 230 - 296	1 02115 4				81
	8			02115	
	7 10 02115			St. Gregory Street, Dor., Public way, 1 Dorchester Avenue to opposite 77 Ple Avenue.	
St. Brendan Road, Dor., Public way, a Gallivan Boulevard to opposite 40 Street.	Hill Top 16			1 - 59, 2 - 104	17 13 3 7
3	12 7				02124
02124	,			61 - 103	17 4
St. Casimir Street, S.B., from 10B Flah to 201West Broadway. Public way, from 201 West Broadway					3 7 02124
Crowley-Rogers Way.				St. James Avenue, B.P., Public w	
*Private way, from 73 Crowley-Rogers 10B Flaherty Way.	6 12			opposite 50 Arlington Street to 205 I Street at Copley Square. 1 - 59, 2 - 60	
02127	5				1 2
St. Cecilia Street, Rox., Public way, Belvidere Street to Boylston Street Cambria Street and Dalton Street.				85 - 107, 116 - 152	1 02116 4 2
02115	1				2 1
	from 62				02116
St. Charles Street , B.P., Public way, Chandler Street to approximately 2 northwesterly at the M.B.T.A. Railroad.	220 feet 5 12			St. James Place, Rox., Private way, fr James Street to southwesterly.	om 62 St. 12 17
02116	1			02119	1
St. Clare Road, Dor., Public way, from 27 and 39 Boutwell Street to approximate feet northwesterly.				St. James Street, Rox., Public w opposite 138 Warren Street to between 2570 Washington Street.	
02122	,			02119	
St. Cyprian's Place, Rox., Public way, Columbus Avenue to 1065 Tremont Stre				St. John Street, W.R., Public way, Centre Street to opposite 96 Rockview Odd	
02120					2
St. Edward Road, E.B., Public way, Bayswater Street to approximately northeast of 90 Barnes Avenue at the Nailroad.	101 feet M.B.T.A. 1			Even	02130 19 5 6
1	12 9				2 02130
02128				St. Joseph Street, W.R., Public way,	
St. George Street , B.P., Public wa opposite 20 East Brookline Street to				Arborway to opposite 84 South Street.	11 96

Street	WdPrec	Dist PWD Zip	Street	Wd	Prec	Dist PWD Zip
	2					17
02130				02119		10
*St. Jude Terrace, Dor., Private way, from King Street to southeasterly.	16 53				t, W.R., Public way 5 Jamaica Street an	
02122	7			1 - 41, 2 - 1	106	11
St. Lukes Road, Bri., Public way, from Brighton Avenue to 1139 Commonw Avenue.				45 - 131		10 6 2 02130 11 9
02134						6 2
St. Margaret Street, Dor., Public way, from Boston Street to 74 Roseclair Street.	1 226 7 92 3				eet, Rox., Public wa Avenue at 2 Westlan	02130 ay, from 301
02125				Speare Place at 1 - 29	Opera Place.	4
*St. Mark Street, W.R., Private way, from South Street to southeasterly at the M.E. Railroad.				35 - 121, 2	- 122	7 8 10 02115 4 8
St. Marks Road, Dor., Public way, from Adams Street to 1722 Dorchester Avenue.	505 16 43					7 10 02115
02124	7				venue, W.R., from Maplewood Street a	
St. Martin Street, Chsn., Public way, opposite 370 Bunker Hill Street to 460 Me Street. Note; the portion of St. Martin Street, bet 24 St. Martin Street and 36 St. Martin Street	dford ween t, is a			Public way, for approximately Road and after	from 2092 Centre 50 feet southeast of an interval, from a Maplewood Street at	f 78 Howitt 31 Crocker's
public stairway. 02129	2 71 1				om a point approxim 8 Howitt Road to 3	
St. Mary's Street, B.P., Brookline, Public from 728 Commonwealth Avenue to the B and Brookline Boundary Line.	oston 21			1 - 195, 15	0 - 186	20 5 6 6
02215	18 10			2 - 146		02132 20 14
St. Paul's Avenue, Brookline, W.R., Private from 35 Hopkins Road to near 464 Pond St Note; St. Paul's Avenue runs parallel wit Boston and Brookline Boundary Line. The numbered addresses are on the City of B side.	reet. th the even			190 - 222,	205 - 225	6 6 02132 20 10 6 6 02132
02130	-				re Road, Bri., from C	
St. Peter Street, W.R., Public way, from Boylston Street to 79 Paul Gore Street.	n 42 19 16 2				50 Commonwealth A park road, under the the D.C.R.	
02130				02167		4
St. Richard Street, Rox., Public way, from and opposite 39 Walnut Avenue approximately 350 feet southeasterly.					treet, Dor., Public ckland Street to 1050	

Street	WdPrec	Dist PWD Zip	Street	Wd Prec	Dist PWD Zip
Avenue.	13			1 - 137, 72 - 134	3
	93				5
02125	3				8 1
	250 14 :				02114
Stacey Street, Chsn., Public way, from Street to approximately 128 feet southy				7 - 52	3
Odd	2				6 1
	6				1
	1				02114
	02129			Stanley Street, Dor., from ne	ar 17 Bellevue
Even	2			Street to southwesterly.	
	1			Public way, from near 17 Be approximately 120 feet sout	
	1			Street.	iiwest of fame
	02129			*Private way, from the end of the	ne public way to
*Stack Street, Chsn., Private way, fr	om Hood			southwesterly.	15
Park Drive to Supertest Street.	2				13 3
	71			02125	3
02129	1			Stanton Street, Dor., Public wa	y from opposite
	NI d			32 Evans Street to 234 Norfolk	
Stadium Road, Bri., Private way, from Harvard Street to Soldiers Field Road.	om North 22				74
That your street to solution I have reduce	19			02124	7
02124	4				11' C
02134				Stanwood Street, Dor., Rox., P 424 Blue Hill Avenue to 200 Co	
*Stadium Road, Bri., Private way, from	n Science			.2 : 2 : 2 : 2 : 2 : 2 : 2 : 2 : 2 : 2 :	14
Drive to Western Avenue.	22			02121	3
	19 4			02121	
02134				*Stanwood Terrace, Dor., Ro	
Stafford Street, Rox., Public way, from	n 82 Blue			from 20 Stanwood Street to nort	-
Hill Avenue to opposite 50 Dennis Stre	et. 8				14 3
	77 3			02121	
02119	3			Star Street, W.R., Private w	ay, from Grew
Stanbro Street, H.P., Public way,	from 40			Avenue opposite Cliffmon	nt Street to
Prescott Street to approximately				southwesterly.	18 95
southeast of Meadowview Road at the					8
River Reservation.	18 20			02131	
5	8			*Starbird Avenue, W.R., Priva	ate way from a
02136				point approximately 275 feet	northeast of 28
Standard Street, Dor., Public way, from				Byrd Avenue at the Stony B	rook to a point
164 River Street to 16 Woodbole Avenu	ue. 18 14			approximately 213 feet southwo	est of 59 Charme 18
	7				75
02126				02121	2
Standish Street, Dor., Public way,	from 124			02131	
Harvard Street to 623 West Park Street					
	24 3			Starboard Lane, S.B., from Co	ongress Street to
02124	3			Silver Lane Way.	_
Stanhope Street, B.P., Public way,	from 144			Note; this lane, is under the custody of the M.P.A.	care, control and 6
Berkeley Street to 127 Clarendon Stree	t. 4			custody of the M.F.A.	12
	22			00010	5
02116	1			02210	
	from 115			Stark Street, Chsn., Public	
Staniford Street, B.P., Public way, Cambridge Street to 53 Causeway Street				Cambridge Street to opposite 52	Roland Street. 27
<i>y</i>					2 /

Street	WdPrec	Dist PWD Zip	Street	Wd Prec	Dist PWD Zip
	11			Stellman Road, W.R., Public way, from Fawndale Road to 4100 Washington Street.	n 84 19
02129				5	13 2
*Starling Street, W.R., Private way, Toucan Road to Willet Street.	from 20			02131	
6	10 6			Sterling Square, S.B. Note; see Henry Sterling Square.	
02132	O			*Stillings Street, S.B., Private way, from	
Starr Lane, W.R., Public way, from 652 6 Street to 38 Seaverns Avenue.	Centre 19			Congress Street to approximately 100 northeast of Calvin Place.	feet 6
	66 2				12 5
02130				02210	
*Starr King Court, Chsn., Private way, fr Medford Street to Moulton Street.	om 74 2			*Stillman Place, B.P., Private way, from Cooper Street to Cross Street between Co	
model of the model of the model.	21 1			Street and Stillman Street.	3 41
02129	1			02113	1
State Street, B.P., Public way, from Old A Avenue at Long Wharf to 208 Wash:				Stillman Street, B.P., Public way, from O	Cross
Street. Note; State Street goes around the	e Old			Street between Endicott Street and Stil Place to 76 Salem Street.	lman
Massachusetts State House to Wash: Street.				1 - 59, 38 - 56	3 4
	61 1				1 1
02109				2 - 34	2113
Station Street, Rox., Public way, from Mi Street between Halleck Street and the M.I				2 31	3
Railroad to opposite 663B Parker Street.	9 47				1 2113
02120	10			*Stimson Road, W.R., Private way,	
Stearns Road, W.R., from 5031 Wash				opposite 227 Cottage Road to 71 Stimson S	treet.
Street to approximately 955 feet northwest Public way, from 5031 Washington Str approximately 590 feet northwesterly.	_			15	20 66
*Private way, from the end of the public v	vay to			02132	
approximately 365 feet northwesterly.	20 36			Stimson Street, W.R., Public way, Crosstown Avenue to between 285 and	
02132	6			Grove Street.	20 15
Stedman Street, W.R., from 91 Williams				6 02132	6
to approximately 230 feet southwest Brookley Road.				Stock Street, Dor., Public way, from 86 M	
Public way, from 91 Williams Street to be 34 and 46 Rossmore Road.				Street to approximately 502 feet southeaster	16
*Private way, from 37 Rossmore Ro approximately 230 feet southwest of				9	37
Brookley Road.	11 86			02122	. 06
02130	2			Stockton Street, Dor., Public way, from Milton Avenue to 825 Washington Street.	17 10
Steel Road, Bri. Note; see Harvey Steel Road.				4 02124	7
*Stella Road, W.R., Private way, from	n 875			Stockwell Street, Rox., Public way,	
Canterbury Street to 562 Hyde Park Avenu	e. 18 75			opposite 15 Frawley Street to 35 Wait Street From Frawley Street to Mission S Odd.	
02131	2				4 8

Street	WdPrec	Dist PWD Zip	Street	Wd	Prec	Dist PWD Zip
From Mission Street to Wait Street	10 02120 et, Odd. 10 3 8 10			Street and West Note; the Story care, control an 18/20	Curtle Pond Parkway, Was t Boundary Road. By Brook Reservation, is used custody of the D.C.R.	nder the
Even	02120 10 4 8 10				, W.R., Private way, frenue to southwesterly.	rom 15 19 96 2
	02120			Storrow Memor	rial Drive, B.P.	
Stone Terrace, Dor., Public way, Gallivan Boulevard to approximately southeasterly.				,	es J. Storrow Memorial Dr B., Public way, from 76 (G Street
02124	7					32 5
	C			02127		
*Stonecrest Road, Dor., Private v Harvard Street between Cummins Hig Walk Hill Street to opposite 41 Street.	ghway and			Columbia Road Street at Whitby	et, Dor., Public way, from to between 57 and 65 ley Terrace.	Pleasant
5 02126	21			1 - 71		13 5 7 3
Stonehill Road, H.P., Public way, from Street to 19 Alwin Street.	18			2 - 76		02125 7 10
5 02136	19 8					7 3 02125
Stonehill Terrace, H.P., Public way, Stonehill Road to approximately southeasterly.				75 - 127, 7	78 - 156	13 6 3 3
5 02136	8			129 - 157		02125 13
Stoneholm Street, Rox., Public way, Edgerly Road to 103 Norway Street.	from 15 4 68					9 3 3 02125
02115	10			Staughton Stree	et Place, Dor., Public wa	
Stonehurst Street, Dor., Public way, Hamilton Street to 24 Topliff Street.	from 175				Street to approximately 1	
Odd	15 7 3			02125		3
Even	3 02122 15 2				rrace, Dor., Private way, et to northeasterly.	from 92 13 63 3
	4 3 02122				or., Public way, from 17	
Stonley Road, W.R., Public way, Brookley Road to approximately southwesterly.	435 feet 11			Road to approx Doone Avenue.	ximately 322 feet southwe	est of 17 18 14 7
	86 2			02126		
02130 Stony Brook Reservation, H.P., W.R. by Brainard Street, Dedham Str Boundary Road, Mt. Ash Road, Riv	eet, East			Bellevue Hill northwest of b	et, W.R., Public way, f Road to approximately 1 between 109 and 121 (M.B.T.A. Railroad.	157 feet

Street	WdPrec	Dist PWD Zip	Street	Wd Prec	Dist PWD Zip
1 - 201, 2 - 128	20			103 - 341, 106 - 340	5
	11 6				1 2
	6				1
100 004 005 000	02132			247 707 240 707	02116
132 - 296, 207 - 293	20 10			347 - 505, 348 - 506	4 2
	6				2
	6 02132				1 02116
S					
Strathcona Road, Dor., Public way. Brinsley Street to 124 Washington Street				Sturbridge Street, Dor., Public v River Street to 64 Sanford Street.	vay, from 75
	44				14
02121	3			3 02126	7
	from 210				vivo Stract to
Strathmore Road, Bri., Public way, Chestnut Hill Avenue to the Bo				Sturges Road, W.R., from 87 Belle opposite 352 La Grange Street.	evue street to
Brookline Boundary Line.				Public way, from opposite 352 La	
39 - 75, 42 - 72	21 14			to approximately 586 feet northeast	-
	9			*Private way, from the end of the page 87 Bellevue Street.	oublic way to 20
	4			or Benevae Saeet.	14
76 - 130, 79 - 129	02146 21			6 02132	6
•	15				
	9 4			Sturtevant Street, Dor., from near 77 Park Street to 90 Parkman Street	• •
	02146			Public way, from near and opposite 7	
131 - 199	21 15			to 110 Gibson Street.	
	9			*Private way, from opposite 110 Gi 90 Parkman Street.	bson Street to 16
	4			90 i arkinan succi.	23
140 - 200	02135 21			02122	7
	16			02122	
	9 4			Sudan Street, Dor., Public way Dorchester Avenue to 136 Sydney S	
	02135			Borenester revenue to 130 Syuney t	83
Stratton Street, Dor., Public way, from	n opposite			02125	3
93 Ames Street to 970 Blue Hill .				02125	
Westview Street. 1 - 53	14			Sudbury Street, B.P., Public was Cambridge Street to Cross Street.	ay, from 65
1 00	12			Cumoringe Street to Cross Street.	61
	4 7			02114	1
	02124				
2 - 180, 57 - 205	14 10			Sullivan Square, Bri. Note; see Joseph F. Sullivan Square	2.
	4			Sullivan Street, Chsn., Public wa	
	7			Bunker Hill Street to 297 Main Street	
	02124			1 - 59, 2 - 76	2
*Strong Place, B.P., Private way,					6 1
Cambridge Street to southerly.	5 48				1
	1			61 - 83, 80 - 84	02129 2
02114				01 05,00 01	5
Stuart Street, B.P., Public way, from o					1 1
Huntington Avenue to 707 Washington 1 - 77, 1 - 78	Street.				02129
1 - //, 1 - /0	8			Culling W D.D.	
	2			Sullivan Way, B.P. Note; see Paul Sullivan Way.	
	1 02116				
	-				

1 - 133, 2 - 132	18
	16
	5
	8
	02136
140 - 160, 141 - 155	18
	17
	5
	8
	02136

*Sumner Avenue, W.R., Private way, from 25 Cummins Highway to southwesterly. 19 10 02131

Sumner Park, Dor., Public way, from 83 Sumner Street to approximately 192 feet northwesterly.

	/
0	73

02125

*Sumner Place, E.B., Private way, from 383 Sumner Street to southwesterly. 11 9

02128

*Sumner Square, Dor., Private way, from 88 Sumner Street to approximately 170 feet southeasterly. 13 63 3

02125

ummer Street, B.P., S.B., Public way, from between 688 and 706 East Second Street to 426 Washington Street.						
1 - 249	3					
2 - 250	8 2 1/5 2110 3 6					
02 252 - 678, 253 - 501	1 1/5 2110 6 1 2					
509 - 655	5 210 6 4 2					
727 - 855	5 127 6 5 2					
736 - 852	5 127 6 7 2 5					
02	127					
Summer Street, Chsn., Public way, from 161 Street to 37 School Street.	Elm 2 51 1					
Summer Street, H.P., Public way, from Gordon Avenue to near 182 West Street.	18					
5 02136	12 8					
Summer Street, W.R., from 56 Spring Street southeast of 4 Ashland Avenue. Public way, from 56 Spring Street to 15 Auto Street.						
*Private way, from opposite 15 Autumn Stree southeast of 4 Ashland Avenue.	20 56					

*Summer Street Court, Chsn., Private way,

*Summer Street Place, H.P., Private way, from

2 51

1

18

12

from 7 Summer Street to northeasterly.

25 Austin Street to 38 Summer Street.

02132

Summer Street, Dor., Public way, from 187 East Cottage Street to 76 Stoughton Street.	Street	WdPrec	Dist PWD Zip	Street	Wd Prec	Dist PWD Zip
Sunderland Street, Rox., Public way, from 429 Blue Hill Avenue to 624 Warren Street. 12 27 10		187 East			02126	8
10 02121 10 02121 10 02121 10 02121 10 02121 10 02121 10 02121 10 02121 10 02125 10 02125 11 10 02130 12 10 02130 10 10 02130 02130 0		10				12
4-36		3				
1	4 - 36	7			02121	
All - 96		7			to northeasterly.	
Summer Street, E.B., from 1 New Street to southeast of 40 Jeffries Street. Sunnyside Street, H.P., Public way, from 200 Reservation Road to Town Street. 18	40 06	02125			approximately 240 feet northeasterly.	
Summer Street, E.B., from 1 New Street to southeast of 40 Jeffries Street. Public way, from 1 New Street to approximately 250 feet southeast of 40 Jeffries Street. Private way, from the end of the public way to southeasterly. 1 - 333, 66 - 336 1 Sunnyside Street, H.P., Public way, from 200 Reservation Road to Town Street. 18 5 8 19 5 8 10 2136 Sunnyside Street, Rox., Public way, from 339 Centre Street to opposite 44 Creighton Street. Odd 10 6 10 6 10 6 10 6 10 6 10 6 10 6 10 7 Sunnyside Street, Rox., Public way, from 339 Centre Street to opposite 44 Creighton Street. Odd 10 6 10 6 10 6 10 7 Sunnyside Street, Rox., Public way, from 339 Centre Street to opposite 44 Creighton Street. Odd 10 6 10 6 10 7 Sunnyside Street, Rox., Public way, from 339 Centre Street to opposite 44 Creighton Street. Odd 10 6 Sunnyside Street, Rox., Public way, from 339 Centre Street to opposite 44 Creighton Street. Odd 10 6 Sunnyside Street, Rox., Public way, from 339 Centre Street to opposite 44 Creighton Street. Odd 10 6 Sunnyside Street, Rox., Public way, from 339 Centre Street to opposite 44 Creighton Street. Odd 10 6 Sunnyside Street, Rox., Public way, from 339 Centre Street to opposite 44 Creighton Street. Odd 10 6 Sunnyside Street, Rox., Public way, from 339 Centre Street, Rox., Public way, from 339 Centre Street to opposite 44 Creighton Street. Odd 10 6 Sunnyside Street, Rox., Public way, from 339 Centre Street, Rox., Public way, from 349 Centre Street, Rox., Public	40 - 90	6				-
Summer Street, E.B., from 1 New Street to southeast of 40 Jeffries Street. Public way, from 1 New Street to approximately 250 feet southeast of 40 Jeffries Street. Private way, from the end of the public way to southeasterly. 1 - 333, 66 - 336 1 Sunnyside Street, H.P., Public way, from 200 Reservation Road to Town Street. 18 5 8 8 2136 Sunnyside Street, Rox., Public way, from 339 Centre Street to opposite 44 Creighton Street. Odd 10 6 6 7 6 Sunnyside Street, Rox., Public way, from 339 Centre Street to opposite 44 Creighton Street. Odd 10 6 6 7 Sunnyside Street, Rox., Public way, from 339 Centre Street to opposite 44 Creighton Street. Odd 10 6 9 6 6 7 Sunnyside Street, Rox., Public way, from 339 Centre Street to opposite 44 Creighton Street. Odd 10 6 9 6 9 6 10 10 10 10 10 11 11 12 13 14 15 16 16 17 Sunner Street to approximately 162 feet northwesterly. 10 *Sunnet Lene, Dor, Reisete, way, from 983 *Sunnet Lene, Dor, Reisete, Way, from 984 *Sunnet Lene,					northeasterry.	
Summer Street, E.B., from 1 New Street to southeast of 40 Jeffries Street. Sunnyside Street, H.P., Public way, from 200 Reservation Road to Town Street. Public way, from 1 New Street to approximately 250 feet southeast of 40 Jeffries Street. 19 Private way, from the end of the public way to southeasterly. 5 1 - 333, 66 - 336 1 1 - 32		_			_	6
19 250 feet southeast of 40 Jeffries Street. 19 250 feet southeast of 40 Jeffries Street. 19 250 feet southeast of 40 Jeffries Street. 19 20136 10 10 10 10 10 10 10 1	southeast of 40 Jeffries Street.				Sunnyside Street, H.P., Public way, from	
Summer Terrace, Dor., Public way, from 19 Summer Street to approximately 162 feet northwesterly. 10 10 10 10 10 10 10 1					Reservation Road to Town Street.	
1 - 333, 66 - 336	Private way, from the end of the public				-	
9 02128 6 6 02128 6 6 10 10 4 02130 Even 10 9 9 9 9 9 9 9 9 9 9 9 9 9 9 9 9 9 9		3				
02128 34 - 42 1 1 10 4 02130 Even 10 9 02128 343 - 561, 344 - 564 1 10 10 10 10 11 11					Odd	
34 - 42						
Even 10 9 9 9 10 9 9 9 9 9 9 9 9 9	34 - 42					
9 02128 343 - 561, 344 - 564 1 1 02130 *Sunset Avenue, W.R., Private way, from 63 Wenham Street to southeasterly. 19 Sumner Terrace, Dor., Public way, from 19 Sumner Street to approximately 162 feet northwesterly. 7 02130 *Sunset Lene, Der. Private way from 883						
343 - 561, 344 - 564 1 1 02130 *Sunset Avenue, W.R., Private way, from 63 Wenham Street to southeasterly. 19 Sumner Terrace, Dor., Public way, from 19 Sumner Street to approximately 162 feet northwesterly. 7 10 *Sunset Lene Der Private way from 883		-			Even	
Sumner Terrace, Dor., Public way, from 19 Sumner Street to approximately 162 feet northwesterly. 10 *Sunset Avenue, W.R., Private way, from 63 Wenham Street to southeasterly. 19 70 10 *Sunset Lene Der Private way from 883	343 - 561, 344 - 564					
Sumner Terrace, Dor., Public way, from 19 Sumner Street to approximately 162 feet northwesterly. 9 02128 *Sunset Avenue, W.R., Private way, from 63 Wenham Street to southeasterly. 19 7 02130 *Sunset Lene Der Private way from 883						
Sumner Terrace, Dor., Public way, from 19 Sumner Street to approximately 162 feet northwesterly. 7 10 *Sunset Lene Der Private way from 883		9			· · · · · · · · · · · · · · · · · · ·	
Sumner Street to approximately 162 feet northwesterly. 7 10 *Sunsot Long Der Britiste way from 883	Sumner Terrace. Dor. Public way.	from 19			weiliam street to southeasterry.	76
Supert Lane Der Private way from 992	Sumner Street to approximately	162 feet 7			02130	2
	7	10 3			*Sunset Lane, Dor., Private way, from	1 883
02125 Adams Street to northwesterly. 16		J			Adams Street to northwesterly.	
Sumner Tunnel, B.P., E.B., from Cross Street in Boston Proper to Porter Street in East Boston. 3 7 02124						
Note; this tunnel, is under the care, control and custody of the MassDOT. Sunset Street, Rox., Public way, from 188		ontrol and			Sunset Street, Rox., Public way, from	188
Hillside Street to 70 Parker Hill Avenue. 10	•	C			Hillside Street to 70 Parker Hill Avenue.	
opposite 53 Pleasantdale Road to approximately						
160 feet southeasterly. 20 02120		20			02120	
Sunset Hill Path, W.R., Public way, from 1585 6 Centre Street to 18 Sunset Hill Road. 20 02132						20
Sun Court Street, B.P., Public way, from 9 Moon		n 0 Moon				
Street opposite North Square to opposite 225					02131	
North Street. 3 Sunset Hill Road, W.R., Public way, from 20 Montclair Avenue to 410 West Roxbury Porkway. 20	North Street.	11			Montclair Avenue to 410 West Ro	xbury
02113 Paikway. 20 66	02113				ı aikway.	66
Suncrest Road, H.P., Public way, from 663 River Street to approximately 540 feet porthyweterly 02131					02131	6
Street to approximately 540 feet northwesterly at Baldwin Street.		-			02131	
at Baldwin street.	at Dalamin Subst.					

Street	WdPrec	Dist PWD Zip	Street	Wd Prec	Dist PWD Zip
*Supertest Street, Chsn., Private way, Rutherford Avenue to approximately				96 - 150	21 13 9
southwesterly.	71				4 02146
02129	1			141 - 161	21 12
Supple Road, Dor., Public way, from Hill Avenue to 94 Columbia Road.	14 34				9 4 02146
02121	3			Sutton Street, Dor., Public wa Morton Street to 48 Woolson Stree	
Surface Artery, B.P. Note; see John F. Fitzgerald Expresswa	ay.				54 7
Surrey Street, Bri., from 413 Market southwest of 1 Foster Street. Public way, from 413 Market Street to Street.				02126 Swallow Street, S.B., Public way Street to 137 O Street.	6 82
*Private way, from 1 Foster southwesterly.				02127	5
1 - 49, 2 - 78	22 3 9 4			*Swan Avenue, E.B., Private v Leverett Avenue to 10 Palermo Str	
55 - 97, 86 - 90	02135 22 10			*Swan Court, Dor., Private wa	
	9 4 02135			Richmond Street to southeasterly.	17 13 7
Surreyhill Lane, W.R., Public way, Moss Hill Road to 25 Slocum Road.	from 135 19 26			02124 Swan Street, W.R., Public way,	
02130	20			Grange Street to 26 Pheasant Stree	
Susanna Court, H.P., Public way, from Road to approximately 200 feet northw	vesterly.			02132 Swift Street, E.B., Public wa	
19	18 58			Saratoga Street to 2 Swift Terrace. Easterly side.	1
02136	10				11 1
Sussex Street, Rox., from 80 Hammon southeasterly. Public way, from 80 Hammond Str Warwick Street.	eet to 20			Westerly side.	9 02128 1 10
Private way, from 12 Sussex southeasterly.	Street to 9 37 10				1 9 02128
02120 Sutherland Road, Bri., Public way, f				Swift Terrace, E.B., Public way Street near Frankfort Street to 250 feet southwesterly at the M.B.	approximately
Beacon Street at Cleveland Circle Commonwealth Avenue.	to 1700			10	1 19
1 - 137	21 14			02128	
2 - 86	9 4 02146 21			Sycamore Street, W.R., from 175 F to 68 Kittredge Street. Public way, from 175 Florence Poplar Street.	
	15 9 4 02146			*Private way, from 157 Poplar Kittredge Street.	Street to 68

Street	WdPrec Dist PWD Zip	Street	Wd Prec	Dist PWD Zip
1 - 17, 2 - 18	18 10 5		Sylvester Road, Dor., Public way, from Gallivan Boulevard to 54 Minot Street.	710 16 93
	6 02131		02122	7
21 - 171, 22 - 88 110 - 204, 175 - 203	19 10 5 6 02131 19 13 5		Sylvia Street, W.R., Public way, from 55 F Hills Street to 3288 Washington Street. 02130 Symmes Street, W.R., Public way, from Fairview Street to 57 Walter Street.	11 66 6
Sydney Street, Dor., Public way,			02131	6
68 Moseley Street to 110 Savin Hill	Avenue.		Symphony Road, Rox., Public way, from	108
1 - 107, 2 - 98	13 10 3 3 02125		Hemenway Street to 27 St. Stephen Street. Odd	4 7 8 10
100 - 160, 109 - 215	13 8 3 3 02125		Even	10 12115 4 8 7
162 - 216	13 7 3 3 02125			10 12115

Street	WdPrec	Dist PWD Zip	Street	Wd	Prec Dist PWD	Zip
Taber Street, Rox., Public way, from Harrison Avenue to 22 Warren Street.	1135 8 47			315 - 339, 316 - 348	17 5 4	
02119	10				7 02124	
Tacoma Street, H.P., Public way, from Bradlee Street to 149 Wood Avenue.	n 25 18 85 8			352 - 410, 363 - 451	17 6 4 7	
02136	o			412 - 560	02124 16	
Taft Street, Dor., Public way, from Dorchester Avenue to 16 Pleasant Street.	983 13 83 3				3 3 7 02124	
02125	3			465 - 573	17	
Tafthill Park , W.R., Public way, from 20 Terrace to approximately 190 feet northwes	terly.				9 4 7	
2	20 56				02124	
02131	50.5			*Talbot Place, Dor., Private way, fro Talbot Avenue to northeasterly at the M. Railroad.		
Tafthill Terrace, W.R., Public way, from South Street to approximately 540 northeasterly.				02124	33 7	
02131	6			Tampa Street, Dor., H.P., Public way opposite 564 Cummins Highway to oppo	osite 54	
Tai Tung Street, B.P., Public way, from Hudson Street to near 106 Tyler Street.	103 3 82			Seminole Street.	18 65 8	
02111	1			02126		
Talbot Avenue, Dor., Public way, from 870 Hill Avenue at Harvard Street to opposite Norfolk Street and after an interval, from Washington Street to 174 Ashmont Street opposite 1894 Dorchester Avenue at Pea	site 6 n 618 t and			Tamworth Street, B.P., Public way, fr Boylston Street to La Grange Stree Tremont Street.		
Square. 1 - 141, At Franklin Field.	14 10 4			Tanglewood Road, Dor., Public way, from Washington Street to approximately 18 southwesterly.	35 feet	
2 - 100	7)2124 14			3 02124	7	
	7 4 7			Tappan Street, W.R., Public way, fro South Street to approximately 454 northeasterly.		
102 - 198, 147 - 195	02124 14 2 4			02131	6	
204 - 292, 215 - 291	7)2124 17			Tarleton Road, W.R., Public way, fi Chesbrough Road to 82 Temple Street. 1 - 13	20	
	5 4 7 02124				13 6 6 02132	
297 - 303, 306 - 312	17 3 4			2 - 36, 17 - 35	20 5 6 6	
(7)2124				02132	

Street	wuitet	Dist I WD Zip	Sirect	YY U	1160
Taunton Avenue, H.P., Public w opposite 67 Oakcrest Road and 60 Ra					5 02127
to 132 Wood Avenue. 1 - 79, 2 - 94	18			Telford Street, Bri., from 113 Holton	Street to
	6 5			1256 Soldiers Field Road. Public way, from 1256 Soldiers Field Ro Western Avenue.	ad to 355
81 - 109, 98 - 126	8 02126 18			*Private way, from 113 Holton Street Western Avenue.	et to 380
01 - 109, 90 - 120	5 5			100 - 124	22 2
	8 02126				9
Taylor Street, B.P., Public way, from	12 Dwight				02135 22
Street to opposite 2 Milford Street.	3 72				5 9
02118	1				4 02135
Taylor Street, Dor., Public way, Neponset Avenue to 5 Rice Street ar				Temple Place, B.P., Public way, fi	rom 141
interval, from the M.B.T.A. Railroad Water Street.				Tremont Street to 481 Washington Street	
3	10 7			02111	1
02122	,			Temple Street, B.P., Public way, f	rom 128
*Taylor Terrace, Dor., Private way River Street to southeasterly.	, from 46 17			Cambridge Street to 16 Derne Street.	3 61
3	14 7			02114	1
02126	,			*Temple Street, Chsn., Private way,	from 10
*Tearsen Street, H.P., Private way, Street to opposite 8 B Street.	from 7 A 18			Dorrance Street to northwesterly.	2 71
5	18 8			02129	1
02136	o			Temple Street, Dor., Public way, f Manchester Street to opposite 46 River	
Tebroc Street, Dor., Public way, Bowdoin Street to 16 Levant Street.	from 157			3	14 7
Odd	15 5			02126	,
	4 3			Temple Street, W.R., Public way, f Baker Street to 2105 Centre Street and	from 527 I 7 Spring
Even	02122 15			Street. 1 - 49, 2 - 56	20
	2 4				5 6
	3 02122				6 02132
Teddy Corcilius Way, W.R., Public wa Brown Avenue to 57 Johnswood Road				67 - 271, 68 - 248	20 13 6
5 02131	2			272 273 273 244	6 02132
Telegraph Street, S.B., Public way,				252 - 350, 279 - 341	20 17 6
Dorchester Street to 53 Old Harbor Str 1 - 45, 2 - 38	7				6 02132
	5 2			Temple Terrace, W.R., Public way, 1	
46 60 47 77	5 02127			Perham Street to 341 Temple Street.	20 17
46 - 68, 47 - 77	7 4 2			6 02132	6
	2			Templeton Street Dor	

Templeton Street, Dor.

*Templeton	Way, Doi	., Pr	ivate way	, from	126
Monsignor					to
northeasterly	у.				16
					63
					7

Tenean Street, Dor., Public way, from 818
William T. Morrissey Boulevard to the
northwesterly side of the State Highway and
after an interval, from the southeasterly side of
the State Highway at Conley Street to opposite
13 Lawley Street.

16
10
3
7
02122

Tennis Road, Dor., from 101 Almont Street to 1425 Blue Hill Avenue.

Public way, from 1425 Blue Hill Avenue to approximately 759 feet northwesterly.

*Private way, from the end of the public way to 101 Almont Street. 18

02126

Tennyson Street, W.R., Public way, from 183 La Grange Street to 76 Woodard Road. 20 10 6 02132

Teragram Street, E.B., Public way, from 160
Bayswater Street to between 1159 and 1179
Saratoga Street. 1
12
1 9
02128

*Teresa Terrace, H.P., Private way, from 985
Metropolitan Avenue to approximately 280 feet southwesterly.

18
5
02136

Terminal Street, Chsn., Public way, from Chelsea Street at Mystic Terminal to 267 Medford Street.

Odd 2
2
1
1
02129
Even 2
7
1
1
02129

Terminal Wharf, Chsn., Private way, at the end of Terminal Street.

2/7 11

02129

, and the second	The same of the sa
*Thayer Street, B.P., Private way, from Albany Street between Paul Sullivan Way and Randolph Street to 450 Harrison Avenue. 3 72	*Third Street Court, S.B., Private way, from 292 Athens Street to 257 West Third Street. 6 32 5
02118	02127
O2118 Thelma Road, Dor., Public way, from 105 Neponset Avenue to 42 Train Street. 16 52 7	Third Street Place, S.B., Private way, from 239 West Third Street to southwesterly. 6 32 5 02127
02122	
Theodore Street, Dor., Public way, from opposite 47 Middleton Street to 754 Morton Street. Odd 14 13 4 7	Thirteenth Street, Chsn., from Chelsea Street to southeasterly. Public way, from Chelsea Street to opposite 110 First Avenue. Private way, from 110 First Avenue to southeasterly. 2
02124	1
Even 14 5 4 7 02124	Thomas Park, S.B., Public way, from 75 G Street, going around Telegraph Hill to 40 Old Harbor Street and from opposite 61 Old Harbor Street, going ground Telegraph Hill to opposite
Theodore A. Glynn Way, Rox., Public way, from 960 Massachusetts Avenue to 133 Southampton Street. 8 67 02118	Street, going around Telegraph Hill to opposite 96 G Street. 1-14, 56 - 69 7 3 2 5 02127
	15-55 7
Theodore Parker Road, W.R., Public way, from 14 Ardmore Road to 416 Weld Street. 1 - 67, 2 - 100 20 7 6 6 02132 71 - 165, 106 - 168 20	Thomas Street, W.R., Public way, from 10 Brewer Street to 753 Centre Street. 19
19 6	02130
6	Thompson Island , Boston Harbor. 1
Thetford Avenue, Dor., Public way, from opposite 14 Evans Street to opposite 191	Thompson Square, Chsn., at the junction of Dexter Row, Main Street and Warren Street. 2
Norfolk Street. 17	1/3
02124	02129
Third Avenue, Chsn., Public way, from opposite 110 Sixth Street to Ninth Street and after an interval, from opposite 149 Thirteenth Street to 75 Sixteenth Street.	Thompson Street, H.P., Public way, from 238 Reservation Road to approximately 1,300 feet southwest of 19 Franklin Street. 18 19 5 02136
02129	*Thomson Place, S.B., Private way, from near
Third New Way , H.P., Public way, from between 78 and 156 Fairmount Avenue at the Neponset River to approximately 200 feet northeasterly at the M.B.T.A. Railroad.	354 Congress Street to 73 Seaport Boulevard. 6 12 5
5 02136	*Thor Terrace, Bri., Private way, from 410 Cambridge Street to southwesterly. 21 49

Tileston Street, B.P., Public way, from 352

3

1 1

Hanover Street to 181 Salem Street.

1 - 39

02134

Thoreau Path, B.P., Public way, from Charles Street between Blossom Street and Martha Road to opposite 68 William Cardinal O'Connell Way. 35

81

02114

*Thorn Street, B.P., Private way, from southwest of East Brookline Street at the rear of 615 Albany Street to northeast of East Canton Street at the rear of 595 Albany Street

1/2 21

02118

Thorn Street, H.P., from 745 River Street to northeast of Johnray Road.

Public way, from 745 River Street to approximately 250 feet northeasterly.

Private way, from the end of the public way to northeast of Johnray Road. 18 55 8

02126

Thorndike Street, B.P., Public way, Harrison Avenue between Melnea Cass Boulevard and Newcomb Street to 1946 Washington Street. 8

37 1

02118

Thorndike Street, Bri., Public way, from 1132 Commonwealth Avenue to the Boston and Brookline Boundary Line. 21 39 4

02146

Thornley Street, Dor., Public way, from 1075 Dorchester Avenue to 62 Pleasant Street. 13 93 3

02125

*Thornton Place, Rox., Private way, from Thornton Street between Vale Street and Valentine Street to southeasterly. 11 27 10

02119

Thornton Street, Rox., Public way, from between 16 and 32 Guild Street to opposite 14 Marcella Street.

> 1 - 59, 2 - 909 5 7 10 02119 61 - 193, 96 - 194 11 2 7

Street	WdPrec	Dist PWD Zip	Street	Wd	Prec Dist PWD Zip
	1				2
2 - 36	02113			02131	
	3 1				
	1			Tolman Street, Dor., Public way,	
40 - 56, 43 - 53	02113			Neponset Avenue to opposite 3 Norwo Note ; Tolman Street, is separated by	
10 30, 13 33	2			Morrissey Boulevard.	16 10
	1 1			3	7
	02113			02122	
Tileston Street, H.P., Public way, 1 Radcliffe Road to near 797 River Street	18			Tonawanda Street, Dor., Public way Claybourne Street to 481 Geneva A Waldeck Street.	
	55 8			1 - 135, 2 - 126	17
02126	-				2 4
Tilman Street, Dor., Public way, fr					3
Dorchester Avenue to approximately northwesterly.	218 feet 16			130 - 142	02124 17
,	33 7				3
02124	/				4 3
*Tina Avenue, H.P., Private way,	from 11			137 - 143	02124 17
Oakwood Street to 168 Wood Avenue.	18			137 - 143	1
	65 8				4 3
02136	O				02124
Tip Top Street, Bri., Public way, from 46 Tremont Street to 652 Washington S				Topalian Street, Dor., Public way, fror 49 and 69 Edgewater Drive to 596 Riv	
10 110 110 110 010 01 0 01 0 1 1 1 1 1	49			_	18
02135	4			5	58
Tiverton Road, Dor., Public way, from	opposite			02126	
29 Lorna Road to approximately southeast of 2 Glenhill Road.	82 feet 18			Topeka Street, Rox., Public way, Southampton Street to 75 South Bay A	
southeast of 2 Gleinini Road.	14			Southampton Street to 73 South Bay A	22
02126	7			02118	1
Tobin Bridge, Chsn., Chelsea.				Topliff Street, Dor., Public way,	
Note ; see Maurice J. Tobin Bridge.				Bowdoin Street to 392 Geneva Avenue 1 - 31, 2 - 24	e. 15
Tobin Road, W.R., Public way, from op Pleasantdale Road to 5295 Washington					2
_	15				4 3
6 02132	6			28 - 92	02122 15
*Toland Court, Rox., Private way, 1	From 202			26 - 92	7
Norfolk Avenue to northeasterly at the					3 3
Railroad.	8 67			27 07 04 100	02122
	3			37 - 97, 94 - 108	15 5
02119					4 3
Toledo Terrace, Dor., Public way, Arcadia Street to Charles Street Footwa					02122
	83			Toppan Avenue, W.R., Public way, Charme Avenue to 26 Sammett Avenue	
02122				Charme Avenue to 20 Sammen Avenue	75
Toll Gate Way, W.R., Public way, from				02131	6
168 Hyde Park Avenue to between 3880 Washington Street.	19				
	76				

Street	WdPrec	Dist PWD Zip	Street	Wd	Prec Dist PWD	Zip
Torpie Street, Rox., Public way, from Tremont Street to approximately 111 southwesterly.				200 - 260	12 6 7 10	
02120	10				121	
Torrey Street, Dor., Public way, from Washington Street to 42 Wentworth Street.	683 17 84 7			Tracton Avenue, H.P., from 28 Tileston Stree southwesterly. Public way, from 28 Tileston Street approximately 128 feet southwesterly. Private way, from the end of the public way	to	
02124				southwesterly.	18 55	
*Toucan Road, W.R., Private way, from St. Street to approximately 294 feet northwe and southeasterly. 6 02132				02126 Train Street, Dor., Public way, from Sahmont Street to opposite 14 Victory Road. 1 - 75, 2 - 104	8	
Tovar Street, Dor., Public way, from opp 387 Bowdoin Street to 34 Cameron Street.	15 43 3			02 81 - 183, 106 - 180	3 7 122 16	
02122 *Tower Street, E.B., Private way, from opposite to the company of the com	oosite			,	7 3 7	
136 Gladstone Street to 162 Orient Avenue 1 02128	. 1 13 9			*Transit Street, S.B., Private way, from S.Dorchester Avenue to approximately 89		
Tower Street, W.R., Public way, from 2 Park Avenue at 3724 Washington Streapproximately 1,111 feet southeasterly a Forest Hills Cemetery.	et to			westerly. 02127 Trapelo Street, Bri., Public way, from	7 62 5	
02130	2			Glenmont Road to 201 Lake Street. 1 - 59, 2 - 16	22	
Town Street, H.P., Public way, from oppos Charles Street to 96 Sunnyside Street. 5 02136	18 19 8			02 22 - 60	8 9 4 135 22 9	
Townsend Street, H.P., Private way, from Braeburn Road to 31 Hale Street.	m 55 18 12			02	9 4 135	
5 02136 Townsend Street, Rox., Public way, fron Warren Street to 2878 Washington Street.	8			Trask Street, B.P., Public way, from Harrison Avenue to 6 Parmelee Street at the 1 of 659 Massachusetts Avenue.		
1 - 75, 2 - 76	11 3 7			02118 Traveler Street, B.P., Public way, from Alba	1 anv	
79 - 117, 80 - 114	10 02119 12 8 7 10			Street between East Berkeley Street and Her Street to Washington Street between E Berkeley Street and William E. Mullins Way.	ald East	
116 - 198, 121 - 259	10 02121 12 2 7 10 02121			02118 Travis Street, Bri., Public way, from opposite Rena Street to 168 Western Avenue. 02134	210 222 19 4	
(14141			02134		

Street	WdPrec	Dist PWD Zip	Street	Wd	Prec Dist PWD
Treadway Road, Dor., Public way, from Savin Hill Avenue to approximately of northwest of Doris Street.				557 - 647	1 02118 4 1 2
02125	3				1
Trelawney Street, H.P., Private way, fr Blake Street to 30 Orchard Street.	om 48 18 65 8			592 - 692	02118 9 1 2
02126	· ·				1 02118
Tremlett Street, Dor., Public way, from op 17 Waldeck Street to 482 Washington Street				655 - 683	4 3 2 1
02124	,			685 - 763	02118 4
*Tremont Place, B.P., Private way, f Beacon Street to southeasterly at the G Burying Ground.	ranary 3			003 - 703	4 7 1 02118
02108	61 1			694 - 780, 765 - 781	9 2
Tremont Place, Bri., Private way, from Tremont Street to southwesterly.	om 86 22 49 4			782 - 920, 783 - 791	7 1 02118 9 3
02135					7
Tremont Street , B.P., Rox., Public way, fro Huntington Avenue to Scollay Square at Street.	Court			793 - 921	10 02118 9 4
Boston Common.	5 3 8				7 10 02118
1 - 129, 2 - 128	1 02111 3 6			922 - 998	9 3 7 10
130 - 186, 131 - 183	1 1 02108 3			923 - 1447, 1002 - 1398	02120 9 4 7
	8 2				10 02120
188 - 300	1 02111 3 8			1404 - 1454	10 5 8
191 - 555, 302 - 498	2 1 02116 5			1451 - 1617, 1456 - 1542	10 02120 10 2
,	1				8 10 02120
500 - 544	1 02116 3 7 2			1548 - 1634, 1621 - 1637	10 3 8 10
552 - 590	02116 3 7 2			Tremont Street, Bri., Public way, fro 618 and 640 Washington Street at Oa the Boston and Newton Boundary Lin	k Square to

Zip

1 13

9

02135

02125

02129

02125

02132

02128

Saratoga Street.

*Trevore Street, W.R., Private way, from 77 De

Trident Street, E.B., Public way, from 752 Bennington Street to between 911 and 935

Soto Road to 74 Edgemere Road.

1 - 21

Wd Trinity Place, B.P., Public way, from St. James Avenue between Clarendon Street Dartmouth Street to approximately 115 feet southeast of 430 Stuart Street. 02116 Trinity Terrace, Dor., Public way, from 16 Norwell Street to approximately 300 feet southeasterly. Note; the island, within Trinity Terrace, is not part of the Public way. 02121 *Trotter Court, B.P., Private way, from Kendall Street near Shawmut Avenue to opposite 59 Lenox Street. 02118 Trull Street, Dor., Public way, from between 14 and 26 Bellevue Street to 79 Hancock Street. Odd Even

Prec Dist PWD Zip

4

22

1

24 3

37 1

1

3

3

15

4 3

3

02125

02125

Truman Parkway, H.P., from 312 Neponset Valley Parkway to the Boston and Milton Boundary Line and after an interval, from the Boston and Milton Boundary Line near Cranmore Road to the Boston and Milton Boundary Line near Metropolitan Avenue.

Note; this parkway, is under the care, control and custody of the MassDOT.

480 - 722, 561 - 605	18
	16
	5
	8
	02136
691 - 783, 726 - 870	18
	18
	5
	8
	02136
890 - 1084, 1065	18
	17
	5
	8
	02136
1233	18
	20
	5
	8
	02136

^{*}Trustman Terrace, E.B., Private way, from 86 Brandywyne Drive to approximately 292 feet northwesterly.

Street Wd	lPrec	Dist PWD Zip	Street	Wd	Prec Dist PWD	Zip
1. 9				02120	0	
O2128 Tucker Street, Dor., Public way, from Callender Street to 39 Woodrow Avenue. 1 4 7 02124	0			Turtle Pond Parkway, H.P., from the Dedhat Parkway and Enneking Parkway through the Stony Brook Reservation to between 1600 and 1724 River Street at Alvarado Avenue. Note; this is a park road, under the care, control and custody of the D.C.R.	ne nd	
	7			5 02136	9	
5 5 02127					.3	
Tudor Street, S.B., Public way, from 157 I Street to 187 Dorchester Street. 95 - 147, 106 - 142	D 6			3 02125	0	
	2 2 5			5	0	
,	6 3			02120	0	
0212					74 6	
	7 5 2 5			02127	12	
0212 Tufts Street, B.P., Public way, from 89 Sout	.7			Tyler Street, B.P., Public way, from 55 Beac Street to Oak Street at the rear of 200 Harriso Avenue.		
Street to approximately 55 feet northwest of 10	9 3			02111	32	
02111				Tyler Street, H.P., Public way, from near 87 Truman Parkway to 137 Washington Street.		
Tufts Street, Chsn., Public way, from 55 Bunke Hill Street at 49 Vine Street to 98 Medfor Street.	rd 2				8 8 5 8	
02129				*		
6	2			0213	5 8	
02119 Turner Street, Bri., Public way, from opposit				Tyndale Street, W.R., Public way, from 6 Guernsey Street to 25 Walworth Street.		
281 Faneuil Street to 517 Washington Street. 1 - 95 2 1	22 0 9				20 4 5 6	
0213 2 - 94 2	4				20 2 5	
	9 4			59 - 133, 62 - 150 0213	20	
Turquoise Way, Rox., Public way, from 2	22			0213	7 6 6 31	

Street Wo	IPrec Dist PWD Zip	Street	Wd	Prec Dist PWD Zip
Ufford Street, Dor., Private way, from 10 Dy				9
7				4 02135
02124			37 - 115	22 3
Ukraine Way, W.R., Public way, from opposit				9 4
8	9		72 - 116	02135 21
7 2				13 9
02131				4 02135
	2		Union Street, Chsn., Public way, from	
8			Street to 116 Main Street.	2 11
02135			02129	1
Union Avenue, W.R., from 183 Green Street to Washington Street between and opposite Kenton			Union Wharf, B.P., Private way, f	From 343
Road and Rockvale Circle. Public way, from 183 Green Street			Commercial Street to southeasterly.	3 11
approximately 794 feet southwesterly (near # 5 Union Avenue).	8		02109	1
*Private way, from the end of the public way to Washington Street between and opposite Kento			Union Park Street, B.P., Public way,	from 473
Road and Rockvale Circle.	1		Albany Street to 314 Shawmut Avenue 1 - 27, 2 - 134	
2	6			7 2
02130				1 02118
*Union Court, Chsn., Private way, from 10 Main Street to southwesterly.	8 2		33 - 121	8 1
1 1				2
02129	_			1 02118
Union Park, B.P., Public way, from 2 Montgomery Street to 315 Shawmut Avenue.			Unity Court, B.P., Private way, from Street to northwesterly and northeasterl	
1 - 53, 2 - 52	3 7			21 1
	2 1		02113	
0211 54	8 4		Unity Street, B.P., Public way, from 2 Street to 39 Tileston Street.	4 Charter
	1 2		Odd	3 2
0211	1 8			1 1
Union Square, Bri., at the junction of Brighton			Even	02113
Avenue, Cambridge Street and North Beacc Street.	n		E (Vii	1 1
21/22 2/6 9	4			1 02113
02134			Unity Way, W.R., Public way from F	
Union Street, B.P., Public way, from 14			Circle to Beechland Circle.	18 11
Hanover Street to 6 North Street at Doc Square.	3		5 02131	6
6	I		University Bridge, B.P., Cambridge.	
02108 Union Street Pri Public way from 56 Charten	ıt		Note; see Boston University Bridge.	
Union Street, Bri., Public way, from 56 Chestner Hill Avenue to 55 Monastery Road.			University Road, B.P., Public way, from 685 and 785 Commonwealth Avenue to	James J.
1 - 31, 2 - 70 2 1			Storrow Memorial Drive.	21 28

Wd

Prec Dist PWD Zip

02135	
•	Oor., Public way, from near and opposite 14

Street

Upcrest Road, Bri., Public way, from 139 Brooks

Street to between 15 and 47 Dunboy Street.

02125

02215

Upham's Court, Dor., Private way, from opposite 632 Columbia Road to southeasterly. 7
10
7
02125

 Upland Avenue, Dor., Public way, from 98

 Melville Avenue to opposite 261 Park Street.

 1 - 7, 2 - 36
 17

 3

 4

 7

 02124

 9 - 27
 16

 1

79

4

12

Mt.

13

57

3

WdPrec Dist PWD Zip Street

Upton Street, B.P., Public way, from 331 Shawmut Avenue to 590 Tremont Street.

Odd 3
7
2
1
02118
Even 9
1
2
1
02118

*Upton Street, H.P., Private way, from 42
Vernon Street to southeasterly. 18
5
02136

*Utica Place, B.P., Private way, from Utica Street between Beach Street and Kneeland Street to southeasterly.

3
82
1

02111

Utica Street, B.P., from Tufts Street between Lincoln Street and South Street to approximately 450 feet southwest of 165 Kneeland Street.

Public way, from 105 Beach Street to approximately 450 feet southwest of 165 Kneeland Street.

Van Brunt Street, H.P., Public way, from 62 Cranmore Road to Wakefield Avenue between Badger Road and Needham Road. 18	6 02132 Vormov, Street, W.B., Bublic, way, from 80
5 8 02136	Varney Street, W.R., Public way, from 89 Wachusett Street to 15 Wenham Street. 19 76 2
Vancouver Street, Rox., from 60 Louis Prang	02130
Street to Ward Street between Ponce Way and St. Alphonsus Street. Public way, from 60 Louis Prang Street to opposite 574 Huntington Avenue.	Vassar Street, Dor., Public way, from opposite 75 Norwell Street to 275 Washington Street. 14 24 3
*Private way, from between 574 and 610	02121
Huntington Avenue to Ward Street between Ponce Way and St. Alphonsus Street. 1 - 57, 32 - 58 4 10	Vaughan Avenue, Dor., from 148 Geneva Avenue to opposite 20 Wyola Place. Public way, from 148 Geneva Avenue to 163
8 10	Devon Street. *Private way, from opposite 163 Devon Street to
02120 2 - 30 4 9	opposite 20 Wyola Place. 14
7	02121
10 02120 *Vanderbilt Avenue, H.P., Private way, from 62	*Venden Place, Chsn., Private way, from 74 Rutherford Avenue to northwesterly. 2
Blake Street to 12 Orchard Street. 18	11
65 8	02129
02126	*Venice Street, E.B., Private way, from 268
Van Ness Street, B.P., Public way, from near 176 Ipswich Street to 16 Kilmarnock Street. 5	Maverick Street to northeasterly. 1 21
28 10	02128
02215	Ventura Street, Dor., Public way, from opposite
Van Winkle Street, Dor., from 41 Carruth Street to 2012 Dorchester Avenue. Public way, from 41 Carruth Street to opposite 81 Bushnell Street and after an interval, from a point approximately 774 feet northeast of 2012	90 Butler Street to Medway Street at the Neponset River Reservation. 17 13 3 02124
Dorchester Avenue at the M.B.T.A. Railroad to 2012 Dorchester Avenue.	Vera Street, Dor., Public way, from 64 Gallivan Boulevard to approximately 309 feet
*Private way, from 81 Bushnell Street to southwesterly at the M.B.T.A. Railroad.	northwesterly. 17
Odd 16	3 02124
11 3	Verdun Street, Dor., Public way, from 62
7 02124	Carruth Street to 424 Gallivan Boulevard. 16
Even 16	11 7
8 3	02124
7 02124	Vermont Street, W.R., Public way, from 421 Baker Street to 236 Corey Street.
Varick Road, W.R., Public way, from opposite 112 Chesbrough Road to 246 Temple Street.	1 - 375, 246 - 290 20 17
Odd 20	6 6
17 6	02132
6	2 - 238 20 12
02132 Even 20	6
13	6 02132

Street	WdPrec	Dist PWD Zip	Street	Wd	Prec Dist PWD	Zip
296 - 336	20					
	13 6			02124		
	6			Veterans Drive, W.R. Note; see Jewish War Veterans Drive.		
340 - 370	02132 20			,		
340 - 370	17			Veterans of Foreign Wars Parkway, W.F. opposite 1200 Centre Street to the Bos		
	6			Dedham Boundary Line.		
	6 02132			Note; the portion of the Veterans of		
				Wars Parkway, from opposite 1200 Centr to 255 Spring Street, is under the care,		
*Verndale Street, Dor., Private way,				and custody of the D.C.R.		
Maryknoll Street to approximately northwesterly.	183 feet 18			Note; the portion of the Veterans of Wars Parkway, from 320 Spring Street		
	14			Boston and Dedham Boundary Line, is		
02126	7			the care, control and custody of the Mass		
				Note; the portion of the Veterans of Wars Parkway, from 320 Spring Street		
*Vernon Street, H.P., Private way,				Boston and Dedham Boundary Line, is a		
Turtle Pond Parkway to southwest Street.	of Upton 18			of the Blue Star Memorial Highway. 1 - 299, 2 - 300	20	
Succe.	19			1 - 299, 2 - 300	6	
7 02136	8				6	
					6 02131	
Vernon Street, Rox., Public way, from 799 Shawmut Avenue to 2275 W				301 - 347, 302 - 400	20	
Street.	9				19 6	
	57 10				6	
02119	10			252 522 402 470	02167	
Verona Street, W.R., Public way,	from 75			353 - 523, 402 - 470, within the T Brookline.	OWII OI	
Carolina Avenue to 72 Child Street.	11			472 - 500, 525 - 681	20	
	96 2				20 6	
02130	2				6	
Verrill Street, Dor., Public way, f	rom 805			502 - 672	02167 20	
Morton Street to 64 Woolson Street.	14			302 - 072	20	
	54 7				6	
02126	,				6 02132	
				676 - 1172, 685 - 1181	20	
Vershire Street, W.R., from 10 Cowing	Street to				17 6	
approximately 8 feet southwesterly.					6	
Public way, from 10 Cowing S approximately 40 feet southwest of 5'				1176 1400 1105 1202	02132	
Street.	Aneyne			1176 - 1400, 1185 - 1303	20 5	
*Private way, from the end of the publ	ic way to				6	
approximately 8 feet southwesterly.	20				6 02132	
6	10 6			1309 - 1515, 1430 - 1520	20	
02132	Ü				16	
*Vesper Street, W.R., Private wa	ay from				6 6	
between 3 and 9 Vermont S					02132	
northwesterly.	20			Veterans Memorial Circle, Rox., at the j		
6	17 6			of Dudley Street and Roxbury Street	at John	
02132	Ŭ			Eliot Square. Note; it's a safety island.		
Vesta Road, Dor., Public way, from 820	Blue Hill			Viaduct, S.B.		
Avenue to between 219 and 239 Harvan	rd Street.			Note; this viaduct, is now called, World	d Trade	
9	14 43			Center Avenue.		
	,			Vicksburg Street, S.B., Public way, fro East First Street to near 576 East Second		

Street	WdPrec	Dist PWD Zip	Street	Wd	Prec Dist PWD	Zip
	65 25			Viking Street, S.B., Public way, from 649 E Seventh Street to approximately 125 for southerly.	eet 7	
02127					12 5	
Victor Street, Dor., Public way, from 89 E Avenue to 21 Dean Street.	Brook			02127	5	
Odd	13 1 7			Viking Terrace, Dor., Public way, from 15 Dar Street to 6 Linvale Terrace. Odd	nia 18	
	3				4	
Even ()2125 12				4 3	
Even	2			021		
	7			Even	18	
	2125				1 4	
Victoria Street, Dor., Public way, from	1029			001	7	
Dorchester Avenue to 38 Pleasant Street.	13 83			021 Village Court, B.P., Public way, from E		
02125	3			Berkeley Street between Shawmut Avenue a Tremont Street to approximately 388 for	eet	
Victoria Heights Road, H.P., Private way,				northeasterly.	5 12	
American Legion Highway to Farrar Avenu	e. 18 18				1	
5	8			02118		
02136						
				02146	+	
				Vincent Road, W.R., Public way, from 22 Gret Road to 40 Veterans of Foreign Wars Parkway		
Victory Road, Dor., from 396 Adams Streethe Neponset River.				-	20 66	
Public way, from 396 Adams Street to William T. Morrissey Boulevard and afte interval, from William T. Morrissey Boule	er an			02131		
to the Sargent William G. Walsh Expresswa Private way, from the Sargent William G. V	ıy.			*Vine Avenue, Rox., Private way, from 46 Vi Street to southeasterly.	8	
Expressway to the Neponset River. 1 - 89	16				77 10	
1 - 07	5			02119	10	
C	3 7)2122			Vine Street, Chsn., Public way, from near Bunker Hill Street to Chelsea Street betwee	en	
2 - 200, 91 - 229	16 2			Fifth Street and Medford Street.	2 21	
	3				1	
,	7			02129		
Vienna Street, E.B., Public way, from opp				Vine Street, Rox., Public way, from 339 Dudl Street to 76 Mt. Pleasant Avenue. 1 - 21, 2 - 54		
398 Bennington Street to Neptune between Bennington Street and Frankfort S				1 - 21, 2 - 34	8 7 7	
10	1 19				10	
02120				021 23 - 49	19 8	
02128					3	
View South Avenue, W.R., Public way, fro St. Rose Street to approximately 178	feet				7 10	
southwesterly.	11 10			021		
6 02130	2			Vineland Street, Bri., Public way, from Mark Street between Guest Street and North Beac		

Street	WdPrec	Dist PWD Zip	Street	Wd	Prec Dist PWD	Zip
Street to opposite 286 North Beacon Street 9 02135	. 22 12 4			Virgil Road, W.R., Public way, from 52 Grange Street to approximately 332 southwesterly.		
2 - 12	10 4 8 10 02115 10 3 8 10			6 02132 Virginia Street, Dor., Public way, from opp 52 Bird Street to 747 Dudley Street. 02125 Visconti Road, EB. Note; see George R. Visconti Road. Vista Street, W.R., Public way, from opp 107 Augustus Avenue to opposite 12 Mali	13 57 3	
Vinson Street, Dor., Public way, from Geneva Avenue to 263 Park Street.	02115 n 495 16 13 7			Road. 5 02131	18 10 6	
02124 Vinton Street, S.B., Public way, from Dorchester Street to 96 Preble Street near Old Colony Avenue.	n 340 nr 313 7			Vogel Street, W.R., Public way, from Crosstown Avenue to 36 Fairlane Road.	29 20 15 6	
02127 Violante Street, Dor., from 577A River St 36 Rockdale Street. Public way, from 577A River Street Rockdale Street.				Von Hillern Street, Dor., Public way, between 690 and 749 Dorchester Avenu approximately 619 feet southwest of L Street.	ie to	
*Private way, from 19 Violante Strenortheasterly.	et to 18 44 8			Vose Avenue, H.P., Public way, from 98 Bo Street to between 490 and 570 Truman Par and after an interval, from between and opp 490 and 570 Truman Parkway to Erie Stree	kway posite i. 18 16	
Violet Street, Dor., Public way, from Crossman Street to opposite 195 Delhi Street 02126				5 02136	8	

W,X,Y and Z

Wabash Street, Dor., Public way, from opposite	•	7
8 Elene Street to 23 Prairie Street.		02124
35		Wait Street, Rox., Public way, from 764
02126		Huntington Avenue to between 28 and 73 Sachem Street.
Wabeno Street, Rox., Public way, from 35		1 - 35, 2 - 50
Waumbeck Street to 30 Wyoming Street. 12		3
27 10		8
02121		02120
		37 - 63, 56 - 68
Wabon Street, Rox., Public way, from opposite 19 Wabeno Street to 501 Warren Street. 12		4
27		8 10
02121		02120
02121		Wakefield Avenue, H.P., Public way, from near
Wachusett Street, H.P., Public way, from 720		1024 Truman Parkway to 168 Washington Street
River Street to approximately 908 feet southeasterly at the Neponset River Reservation.		at Needham Road.
18		5 17
5 58		02136
02126		Wakullah Street, Rox., Public way, from 79 Dale Street to opposite 49 Rockland Street. 12
Wachusett Street, W.R., Public way, from 90		37
Florian Street to 63 Weld Hill Street. 1 - 243, 2 - 210 19		10
7		02119
6		Walbridge Street, Bri., Public way, from 1340
2 02130		Commonwealth Avenue to the Boston and
214 - 302, 251 - 309		Brookline Boundary Line. 21
12		4
6 2		02134
02130		Waldeck Street, Dor., Public way, from 481 Geneva Avenue at Tonawanda Street to 40
Wade Street, Bri., Public way, from 2018		Melville Avenue.
Commonwealth Avenue to approximately 661		1 - 55, 2 - 62
feet southwesterly at Chestnut Hill Park. 21		3 4
9 4		7
02135		02124
*Wadleigh Place, S.B., Private way, from near 5		59 - 101, 64 - 92 17
Ellery Street to westerly. 7		4
62		7
5 02127		02124
		Waldemar Avenue, E.B., from 1 Orient Avenue
Wadsworth Street, Bri., Public way, from 52 Pratt Street to approximately 73 feet southeast of		opposite 7 Walley Street to opposite 440 William F. McClellan Highway.
9 Hartley Terrace. 21		Public way, from 1 Orient Avenue opposite 7
49		Walley Street to opposite 440 William F.
02134		McClellan Highway.
		*Private way, from 17 Waldemar Avenue to approximately 283 feet southeasterly at Walley
Wainwright Street, Dor., Public way, from 91 Centre Street to 90 Welles Avenue.		Street. 1
1 - 15 17		14
6		1 9 9 02128
4 7		
02124		Walden Street, Rox., Public way, from 315 Centre Street to 178 Heath Street. 10
2 - 54, 17 - 51		Centre Street to 1/8 Heath Street.
3 3		10
3		02130

18

7

5

251 - 549

Wallingford Road, Bri., Public way, from Chestnut Hill Avenue to 1767 Commonwea	
Avenue.	21 13
9 02135	4

Walnut Avenue, Rox., W.R., Public way, from 64 Sigourney Street at Peter Parley Road to opposite 196 Warren Street.

1 - 25, 2 - 7812 1

Street	WdPrec	Dist PWD Zip	Street	Wd	Prec Dist PWD	Zip
	7 10			Walnut Park, Rox., Public way, from Walnut Avenue to 3050 Washington Stree		
27 - 215, 80 - 148	02119			Odd	11	
	12				5	
	3 7				7 10	
	10				02119	
	02119			Even	11	
150 - 158, 212 - 264	12				3	
	5 7				7 10	
	10				02119	
	02119					
164 - 208	12			*Walnut Road, W.R., Private way, fr		
	3 7			Chestnut Road to near and opposite 115 Road.	Dana 20	
	10			Road.	15	
	02119			6	6	
221 - 359	11			02132		
	3 7			Walnut Street, B.P., Public way, from 37 I	Beacon	
	10			Street to opposite 63 Mt. Vernon Street.	5	
	02119				38	
270 - 390	12			02109	1	
	8			02108		
	7 2/10			Walnut Street, Dor., Public way, from or		
	02119			26 Ericsson Street to Franklin Street and a		
361 - 451	11			interval, from Rice Street and Woodworth to 1154 William T. Morrissey Boulev		
	5			Neponset Circle.	16	
	7				10	
	2/10 02119			3	7	
453 - 495	11			02122		
	5			Walnut Street, H.P., Public way, from 52	2 Dana	
	7			Avenue to Second New Way.	18	
	2/10 02130			5	18 8	
From Seaver Street to Sigourney				02136	Ü	
south side only.	12			Walnut Stuart W.D. Drivete way from 2	5 Dalla	
	7			Walnut Street, W.R., Private way, from 3: Avenue to 68 Ledge Hill Road.	20	
	7 2			Section to the Heady seem seems	16	
	02130			6	6	
				02132		
*Walnut Court, Dor., Private way, fro				Walsh Memorial Expressway, Dor.		
Walnut Street to southeasterly.	16			Note; see Sargent William G.	Walsh	
3	10 7			Expressway.		
02122	,			Walter Street, H.P., Public way, from 1114		
				Street to approximately 100 feet southeas	t of 49	
*Walnut Court, Rox., Private way, fi				Pierce Street. 1 - 45, 2 - 30	18	
Walnut Avenue to southeasterly.	12 37			1 43, 2 30	13	
	10				5	
02119					8	
				54	02136 18	
				34	15	
Walnut Entrance, W.R., from opposit					5	
Walnut Avenue and School Street to F					8	
Road and Playstead Road, within Franklin					02136	
Note; this entrance, into Franklin Park, in the care, control and custody of the				Walter Street, W.R., Public way, from	1200	
Parks and Recreation Department.	12			Centre Street to 873 South Street.	•	
•	77			1 - 139, 66 - 182	20	
02120	2				4 5	
02130					-	

Street	WdPrec	Dist PWD Zip	Street	Wd	Prec Dist PWD) Zip
2 - 60	6 02131 20			70 - 176	10 02120 10	
2 00	1 5 6			70 170	1 8 10	
163 - 182	02131 19 2			141 - 175	02120 4 10	
	6 2/6 02131				7 10 02120	
200 - 280	20 1 5			Ward Street, S.B., from 362 Dorchester southerly.	· Street to	
Waltham Street, B.P., Public way, fi	2/6 02131			Public way, from 362 Dorchester Sopposite 59 Preble Street.		
Tremont Street to 100 Union Park Stree				*Private way, from 59 Preble Street to so	outherly. 76 25	
02118	1			02127		
Walton Street, Dor., Public way, from 1 Street to 690 Washington Street.	17 94			Wardman Road, Rox., Public way, Walnut Park to 71 Westminster Avenue.		
02124	7			02119	10	
Walworth Street, W.R., Public way, f South Street to 4525 Washington Street Street.				Ware Street, Dor., Public way, from op Rill Street to 26 Trull Street.	15	
1 - 11, 2 - 18	20 4 5			02125	43 3	
15 - 105, 24 - 106	6 02131 20 2			Wareham Street, B.P., Public way, f Albany Street to 618 Harrison Av Malden Street.	venue at 8 12	
	5 6 02131			02118	1	
111 - 231, 112 - 232	20 9 5			Warner Street, Dor., Public way, fi Harvard Street to opposite 636 West Pan	rk Street. 14	
	6 02131			2 02124	43	
*Warbler Way, W.R., Private way, fir Main Street to approximately 386 feet n				Warren Avenue, B.P., Public way, from Street between Gray Street and Tremo to 430 Columbus Avenue at Columbus	ont Street Square.	
02126	87			1 - 63, 2 - 58	5 1 2	
*Ward Court, S.B., Private way, from Street to northeasterly.	7 62			65 - 163, 68 - 168	1 02116 4 1	
02127	5				2 1	
Ward Street, Rox., Public way, fro Parker Street to St. Alphonsus S Huntington Avenue. 55 - 139	Street at			165 - 207, 172 - 210	02116 4 3 2	
	9 7				02116	

Street	WdPrec	Dist PWD Zip	Street	Wd	Pr	ec Dist PWD	Zip
Warren Avenue, Chsn., Public way, Constitution Road to Paul Revere Park. Note; this street, is under the North Washin Street Bridge.				2 - 60	10 02119 8 4 7		
02120	1				10		
02129 Warren Avenue, H.P., Public way, from				63 - 299, 64 - 264	02119 12 1		
Prospect Street to approximately 250 northwest of Truman Parkway at the Nepe River.					7 10 02119		
5 02136	8			268 - 370	12 4 7		
*Warren Park, H.P., Private way, from Warren Avenue to approximately 227 northeasterly.	feet 18 16			303 - 417	10 02119 12 5 7		
5 02136	8			252 422 422	10 02119		
Warren Place, Rox., Public way, from Per Place to 88 Warren Street.	12 17 10			372 - 432, 421 - 433	12 6 7 10		
02119				434 - 524	02119 12		
Warren Square, B.P., at the junction of F Street, Market Street and Merrimac Street.	3 61			131 321	6 7 10		
02114	1			435 - 443	02121 12		
Warren Square, Rox. Note; see Joseph Warren Square.					2 7 10		
*Warren Square, W.R., Private way, from Green Street to 36 Green Street.	19 66			445 - 663, 528 - 648	02119 12 2		
02130	2				10 02121		
Warren Street, Bri., Public way, from opp 715 Cambridge Street to 1443 Commonw Avenue.				Warrenton Place, B.P., Public wa Charles Street South to near 78 Street.	y, from 78 Warrenton 5		
02135	•			02116	1		
Warren Street, Chsn., Public way, Constitution Road to Church Court and Thompson Square. 1 - 45, 2 - 110				Warrenton Street, B.P., Public wa Stuart Street to Warrenton Place. 1 - 43, 2 - 48	y, from 100 3 8 2		
53 - 109	1 2129 2 3 1			50 - 112, 51 - 113	02116 5 1 2		
0	1 2129				02116		
Warren Street, Rox., Public way, from 451 Hill Avenue to opposite 2235 Washington S	treet.			Warwick Street, Rox., Public wa Hammond Street to 85 Windsor Stre 1 - 59, 2 - 48			
1 - 61	9 5 7			,	3 7		

Street	WdPrec	Dist PWD Zip	Street	Wd	Prec Dist PWD	Zip
50 - 140, 61 - 139	10 02120 9 4 7 10 02120			1595 - 1747	2 1/10 02118 9 2 7	
Washburn Street, S.B., Public way, fr Boston Street to opposite 6 Howell Stree	om 106 t. 7 82			1759 - 2031	02118 9 3 7	
02125	5				10 02118	
*Washington Place, Chsn., Private way, Washington Street to northeasterly.	from 39 2 11 1			1800 - 1998	8 3 7 10	
02129	-			2000 - 2030	02118 8	
Washington Street, B.P., Rox., W.R., Pub from 1 Court Street and 1 State Stree Boston and Dedham Boundary Line. Note; there is a portion of Washingtor from Arborway at Morton Street to 1 Hy Avenue at Tower Street. This portion was	t to the Street, de Park			2037 - 2193	3 7 10 02119 9 4	
the original location of Washington Stre to its relocation in the "1980's", due construction of the new Forest Hills M Railroad Station. This portion of Was Street, is still a public way. 1 - 125, 2 - 192, 210 - 426	to the I.B.T.A. hington			2038 - 2224	7 10 02119 8 4 7 10 02119	
194 - 208	1 1 02108 3 6			2201 - 2387, 2260 - 2380, 2397 2600 - 2698		
432 - 950, 443 - 949	1 02109 3 8 2			2400 - 2584	02119 12 1 7 10	
951 - 1129, 952 - 1130	1 02111 3 8 2			2700 - 2816, 2709 - 2923	02119 11 2 7 10	
1134 - 1370, 1135 - 1429	1 02118 3 7 2			2818 - 3044	02119 11 3 7 10	
1384 - 1526	1 02118 8 1			2935 - 3123	02119 11 4 6	
1433 - 1585	2 1 02118 9 1 2			3050 - 3122	2/10 02119 11 5 7	
1528 - 1788	1 02118 8 2			3124 - 3248	02119 11 5 7	

Street	WdPrec Dist PWD Zip	Street	Wd	Prec Dist PWD Zip
	2		4645 - 4699	20
	02130			3
3125 - 3159	11			6
	4 6			6 02131
	2/10		4701 - 4995	20
21/2 22/0 22/2 22/4	02130			3
3163 - 3349, 3252 - 3314	11 6			6 6
	7			02132
	2		4702 - 4772	18
3316 - 3490, 3355 - 3489	02130 11			11 5
3310 - 3470, 3333 - 3407	7			6
	7			02132
	2 02130		4786 - 5200, 5001 - 5169, 520 5206 - 5342	01 - 5341, 20
3492 - 3724, 3493 - 3651	11		3200 - 3342	15
,	8			6
	6			6
	2 02130			02132
3731 - 3799, 3742 - 3798	19			
	7			
	6 2		Washington Street, Bri., Public way	, from the
	02130		Boston and Brookline Boundary L	ine to the
3801 - 3931, 3802 - 3936	19		Boston and Newton Boundary Line. 1 - 65	21
	7 6			10
	2			9 4
2025 4142 2040 4062	02131			02146
3935 - 4143, 3940 - 4062	19 11		2 - 48	21
	5			12
	2			9 4
4070 - 4210	02131 19			02146
,.	13		67 - 123, 84 - 108	21 10
	5			9
	2 02131			4
4151 - 4379	20		116 - 198	02135 21
	2 5		110 - 170	11
	2/6			9
	02131			4 02135
4228 - 4250	19 10		125 - 287	21
	5			9
	6			9 4
4256 - 4550	02131 18			02135
4230 - 4330	10		200 - 394, 301 - 431	22
	5			3 9
	6 02131			4
4387 - 4635	20		209 424	02135
	9		398 - 434	22 9
	5 6			9
	02131			4 02135
4552 - 4700	18 11		437 - 517, 438 - 524	22
	5		,	10
	6			9 4
	02131			02135

Street	WdPrec	Dist PWD Zip	Street	Wd	Prec Dist PW	D Zip
521 - 605, 526 - 606A	22 7			609 - 801	17 8	
	9				3	
	4 02135				7 02124	
608 - 724	22 4			680 - 798	17 9	
	9				4	
	4 02135				7 02124	
637 - 733	22 13			800 - 848	17 11	
	9				4	
	4 02135				7 02124	
Washington Street, Chsn., Public v				803 - 849	17 10	
Austin Street at New Rutherford Ave Harvard Street.	nue to 34				3	
1111 (1111 20100)	11				7 02124	
02129	1			850 - 1022, 851 - 1041	17 4	
Washington Street, Dor., Rox., Public					3	
near 1239 Adams Street and 2297 D Avenue at Pierce Square to 480 D					7 02124	
Avenue.				1028 - 1172, 1043 - 1089	17 13	
1 - 115, 2 - 98	14 3				3	
	4 3				7 02124	
110 120	02121			1103 - 1181	17 14	
119 - 139	14 6				3	
	4 3				7 02124	
120 240 142 192	02121 14			Washington Street, H.P., Public way		
120 - 340, 143 - 183	4			Neponset Avenue to Wakefield A Needham Road.	Avenue at 18	
	4 3				17	
185 - 345	02121 14			5 02136	8	
103 - 343	2			Washington Street Place, H.P., Public		
	4 3			148 Washington Street to approximate feet southeasterly.	nately 483 18	
346 - 450, 347 - 457	02121 17			5	17 8	
340 - 430, 347 - 437	1			02136	o	
	4 3			Water Street, B.P., Public way, from		
461 - 585, 462 - 518	02124 17			Street to 268 Washington Street.	3 61	
101 303, 102 310	3			02109	1	
	4 7			Water Street, Dor., Public way, from	13 Lawley	
524 - 672	02124 17			Street to Taylor Street opposite Pope II Park.	John Paul 16	
321 0/2	6				10	
	4 7			3 02122	7	
587 - 607	02124 17			Waterloo Street, H.P., Public way, from	m near 131	
	5 4			Neponset Valley Parkway to 70 Ready	ville Street. 18	
	7			20	58	
	02124			02136		

Street	WdPrec	Dist PWD Zip	Street	Wd	Prec Dist PWD	Zip
Waterlow Street, Dor., Public way, from Harvard Street to 85 Harvard Street.	14 24			Wayburn Road, W.R., Public way, from Eastland Road to 68 Eastland Road.	19 76	
02121	3			02130	2	
Waterman Road, W.R., Public way, from a 167 Bourne Street to 108 Neponset Avenue.				Wayland Street, Dor., Rox., Public way, from Dacia Street to between 151 and 167 Magno Street. 1 - 77, 2 - 72		
	-				7	
*Waterside Avenue, S.B., Private way, from Pier Boulevard to Marina Park Drive.	6 12 5			74 - 120, 81 - 121	3 125 13	
02210	3				7 3	
Waumbeck Street, Rox., Public way, from	131			02	125	
Crawford Street to 517 Warren Street. 1 - 93	12 2 7 10			*Waymount Street, Rox., Private way, fr opposite 125 Parker Hill Avenue to Sach Street at Iroquois Street.		
	121			02120	10	
2 - 50	12 9 7 10			Wayne Street, Rox., Public way, from 545 B Hill Avenue to 92 Maple Street.	slue 12 77	
56 - 116, 97 - 115	121 12 8			02121	10	
02	7 10 121			Weaver Court, Rox., Public way, from Wea Way to approximately 108 feet northerly.	11 27	
Wave Avenue, Dor., Public way, from 361 St. Hill Avenue to approximately 146 northeasterly.				Weaver Way, Rox., from Academy Road Ritchie Street between Marcella Street s Slayton Way.	and	
02125				Public way, from Academy Road approximately 143 feet east of Weaver Court.		
Waverly Road, W.R., Private way, from 9 Ce Lane to opposite 2383 Centre Street.	20 56 6			*Private way, from the end of the public way Ritchie Street between Marcella Street Slayton Way.	to to 11 27	
02132					10	
Waverly Street, Bri., Public way, from 12 M. Birmingham Parkway to 420 Wes Avenue.				02119 Webb Park, S.B., Public way, from 531 E Sixth Street to approximately 123 feet souther	rly. 72	
02135					25	
Waverly Street, Rox., Public way, from 139 Hill Avenue to 270 Warren Street at Copel Street.				Webber Street, Rox., Public way, from 9 Albany Street to approximately 355 in northwesterly.	feet 8	
02119					47 1	
*Way Street, H.P., Private way, from 14 Davistreet to 1172 River Street. 5 02136	18 13 8			Webley Street, Bri., Public way, from Armington Street to approximately 256 southeasterly at the Stanley A. Rin Playground.	feet	

Street	WdPrec	Dist PWD Zip	Street	Wd	Prec Dist PWD	Zip
Odd	21 7 9			Wedgewood Road, W.R., Public way, fropposite 55 Buchanan Road to 123 Weld Street		
	4			6	66	
Even	02134			02131		
	6 9 4 02134			*Wedmore Street, Dor., Private way, from Savin Hill Avenue to northeasterly.	265 13 10 3	
*Webster Avenue, E.B., Private way, Sumner Street to 138 Webster Street.	1			02125 Weeks Avenue, W.R., Public way, from		
02128	11 9			Alpheus Road to opposite 15 Grew Hill Road 22 02131		
Webster Place, B.P., Private way, from Street to northeasterly.	n 16 Fleet 3 11			Weitz Street, Bri., Public way, from 15 Bay Street to 149 Franklin Street.	22 19	
02113				02134	4	
Webster Place, E.B., Private way, Webster Street to southeasterly.	from 255 1 11 9			Weld Avenue, W.R., Public way, from 1 Columbus Avenue to between 73 and 85 Sch Street.	11	
02128					57	
Webster Square, B.P. Note; see Daniel Webster Square.				2/10 02119		
Webster Square, H.P., at the junction Street and Webster Street.	18 13			Weld Street, W.R., Public way, from 265 Co Street to near 184 Walter Street. 1 - 89, 18 - 90	orey 20	
5 02136	8				1 5	
Webster Street, E.B., Public way, Sumner Street to approximately northwest of 24 Orleans Street. 1 - 119, 2 - 124	90 feet 1			2 - 16	6 131 20 4 5	
123 - 295, 126 - 280	3 1 9 02128 1			99 - 327, 100 - 328	6 131 20 6 6	
	1 9 02128			337 - 505, 338 - 534	6 131 20 19	
Webster Street, H.P., Public way, f Hyde Park Avenue to 1117 River Stree					6 6 132	
5 02136	8			511 - 651, 538 - 566, 604 - 650	20 20	
Webster Street, W.R., Private way, Moville Street to 223 Spring Street.	20 56			02 570 - 598	6 6 132 20	
02132	6				18 6	
*Wedgemere Road, W.R., Private v 2300 Centre Street to approximately				02	6 132	
southeasterly.	20 56 6			Weld Hill Street, W.R., Public way, from Hyde Park Avenue to approximately 200 southeast of Wachusett Street at Forest F	feet	
02132				Cemetery.		

Street	WdPrec	Dist PWD Zip	Street	Wd	Prec Dist PWD	Zip
Odd	19 7				1 02118	
Even	6 2 02130 11			Wellington Hill Footway, Dor., Public wa 626 Walk Hill Street to 62 Wellingto Street.	y, from	
	8 6 2			02126	7	
Weldon Street, Rox., Public way, Holborn Street to opposite 26 Quincy S	treet. 12			Wellington Hill Street, Dor., Public way opposite 1292 Blue Hill Avenue to 663 N Street. 1 - 19, 71 - 159, 118 - 160		
02121	67 10			1 15,71 155,110 100	14 4 7	
Well Street, B.P., Public way, from Street between Broad Street and India Wharf Street.				2 - 116, 25 - 61	02126 14 8 4	
02110	1				7 02126	
Welland Road, W.R., Public way, Sanborn Avenue to 146 Temple Street.	20 13			*Wellsmere Park, W.R., Private way, fr Wellsmere Road to northeasterly.	rom 88 18 10	
6 02132	6			5 02131	6	
Welles Avenue, Dor., Public way, fr Dorchester Avenue to 670 Washington 1 - 81				Wellsmere Road, W.R., Public way, fro Kittredge Street to 188 Roslindale Aven 140 Walworth Street. 1 - 49, 2 - 50	ue and 20	
2 - 74	7 02124 17 6			53 - 115, 54 - 110	9 5 6 02131 18	
82 - 168, 85 - 167	4 7 02124 16			33 - 113, 34 - 110	10 5 6	
62 - 106, 63 - 107	3 3 7 02124			Wellsmere Terrace, W.R., Public way, fi Wellsmere Road to approximately 22 northeasterly.		
Wellesley Park, Dor., Public way, Melville Avenue to 280 Park Street.				5 02131	10 6	
02124	7			Welton Road, W.R., Public way, from 3 Grange Street to approximately 25 southwesterly.		
*Wellington Place, Chsn., Private way St. Martin Street to northwesterly.	, from 36 2 71 1			6 02132	13 6	
02129 Wellington Street, B.P., Public w.				*Wendell Place, S.B., Private way, free Preble Street to southeasterly.	om 69 7 62	
Claremont Street to 559 Columbus Ave Odd	4			02127	5	
	4 7 1 02118			Wendell Street, B.P., Public way, from Batterymarch Street to 107 Broad Street.	3 61	
Even	9 2 7			02110	1	

Wesley Street, Chsn., Public way, from 2 Pearl

Street to 41 Sullivan Street.

and custody of the D.C.R.

West Boundary Road, H.P., W.R., from 322

Turtle Pond Parkway to 4988 Washington Street. **Note;** this is a park road, under the care, control

Street	WdPrec	Dist PWD Zip	Street	Wd	Prec Dist PV	VD Zip
02132	6			49 - 147, 50 - 146	9 1	
West Boundary Road, W.R., Public way,	from				2	
opposite 4975 Washington Street	to				1 02118	
approximately 3,500 feet southeasterly.	20 36			151 - 191	4	
	6				1 2	
02132					1	
Westbourne Street, W.R., Public way,				152 - 206, 193 - 205	02118 4	
opposite 353 Cornell Street to 732 Roxbury Parkway.	west			102 200, 135 200	3	
Odd	20 9				2	
	5				02118	
	6			West Canton Street, B.P., Public wa	y, from	
Even)2131 20			Carleton Street to 627 Tremont Street. 136 - 170, 137 - 205	4	
	8			130 - 170, 137 - 203	4 1	
	5 6				2	
(02131				02118	
Westbourne Terrace, Bri., Public way, from				172 - 206	4	
Corey Road to the Boston and Broom Boundary Line.	okline 21				3 2	
-	10				1	
9 02146	4			207 - 245, 208 - 240	02118 4	
West Broadway, S.B., Public way, from bet	waan				2	
100 and 150 Dorchester Avenue to betwee					2 1	
and 100 Dorchester Street. 1 - 223, 2 - 296	6				02118	
1 - 223, 2 - 270	1			West Cedar Street, B.P., Public wa		
	2 5			opposite 326 Cambridge Street at Charle to 57 Chestnut Street.	es Circle	
()2127			1 - 3, 2 - 114	5	
227 - 299	6 2				5 8	
	2				1	
,	5)2127			5 - 31	02108 5	
300 - 414, 301 - 415	6				3	
	3 2				8	
	5				02108	
416 - 486, 417 - 479)2127 6			33 - 115	5 4	
410 - 400, 417 - 479	4				8	
	2 5				1 02114	
()2127			Westchester Road, W.R., Public way, fro		
Westbrook Street, E.B., from 863 Sar	atoga			Centre Street to approximately 34		
Street to southeasterly. Public way, from 863 Saratoga Street to	700			northwest of Calvin Road.	19 22	
Bennington Street.				02130	2	
*Private way, from 709 Bennington Stre	eet to				700	
southeasterly.	1			West Concord Street, B.P., Public way, f Tremont Street to 1631 Washington Street		
11/12/13	19				27	
02128				02118	1	
West Brookline Street, B.P., Public way,				Westcott Street, Dor., Public way, from		
opposite 189 Warren Avenue to 11 Agu Street and after an interval, from San Juan				Talbot Avenue to 622 West Park Street.	14 24	
to 1525 Washington Street.	J.1100					

WdPrec Dist PWD Zip Street

Street

Wd

Prec Dist PWD Zip

Street	WdPrec	Dist PWD Zip	Street	Wd	Prec Dist PWD	Zip
	2 5 02127			West Haven Street, B.P., Private way, Newland Street between Rutland Street West Newton Street to the rear of 684 Tre Street.	and	
Westford Place, Bri., Private way, Westford Street to southwesterly.	from 23 22 29				12 1	
02134	4			*West Hill Place, B.P., Private way, from	n 160	
Westford Street , Bri., Public way, from 9 Raymond Street to 32 Raymond Stree				Charles Street to between 22 and Embankment Road.		
02134	4			02114	1	
				West Howell Street, Dor., Public way, fron Boston Street to approximately 351 northwesterly.	123 feet 7 82 3	
				02125	9	
West Fourth Street, B.P., S.B., Public w Albany Street between Frontage Road				Westinghouse Plaza, H.P., Private way, fro Neponset Valley Parkway to Readville Street	et. 18	
Broadway Bridge to B Street betwe Street and Silver Street and after an from 221 D Street to 119 Dorchester Str	en Gold interval,			5 02136	20 8	
1 - 177, 2 - 178	6 1 2			Westland Avenue, Rox., Public way, from Hemenway Street to near 301 Massachi Avenue at St. Stephen Street.		
308 - 402, 309 - 403	5 02127 6			02115	78 10	
409 - 461	3 2 5 02127 7 4 2			Westland Entrance, Rox., from opposit Fenway to opposite 86 Hemenway Stre Westland Avenue. Note; this is a park road, under the care, co and custody of the Boston Parks and Recre Department.	eet at ontrol eation 4	
	5 02127				78 10	
410 - 462	6			02115		
From Albany Street to Dorchester 8	4 2 5 02127 Avenue.			West Main Street, W.R., Public way, opposite 520 Harvard Street and 1 Morton Sto approximately 1,260 feet southwesterly.		
	2 5 02118			West Milton Place, H.P., Private way, from West Milton Street to northeasterly.	m 52 18	
*Westgate Road, W.R., Private was opposite 42 Bryon Road within the	ıy, from			5 02136	20 8	
Newton to approximately 1,40 southeasterly. 6 02132	20 20 6			West Milton Street, H.P., Public way, Sprague Street near 59 Milton Street and Readville street to the Boston and Dec Boundary Line.	1 174	
Westglow Street, Dor., Public way, f Adams Street to approximately 98 feet of 30 Frost Avenue.				5 02136	8	
02122	73 7			Westminster Avenue, Rox., Public way, between and opposite 310 and 340 W Avenue to 3012 Washington Street.	alnut 11	
~ 					37	

Nectrinister Street, HP. Public way, from 10 1 1 1 1 1 1 1 1 1	Street	WdPrec	Dist PWD Zip	Street	Wd	Prec Dist PV	WD Zip
Westminister Street, H.P. Public way, from between 85 and 91 Providence Street to 219 between 85 and 91 Providence Street to 218	02110	10					
between 85 and 91 Providence Street to 219 Westmoreland Street, Dor, Public way, from 70 Adams Street to 9 Farifax Street. 83 02124 7 - 181		D D 11' C					
14 5 8 12124 7 1214 8 18 18 18 18 18 19 1215 19 19 19 19 19 19 19	between 85 and 91 Pro Wood Avenue.	ovidence Street to 219				16	
Nextmount Avenue, W.R., Public way, from 31	1 - 73, 2 - 78						
1		5			02124		
77 - 181					Westmount Avenue, W.R., Public way,	from 31	
82-172 18	77 - 181					20	
82 - 172					1 - 51		
82 - 172							
Section Sect							
Section 13	82 - 172				2 - 40, 53		
Westminster Street, Rox., Public way, from 2 Greenwich Street to 60 Hammond Street 9 37 10 10 10 10 10 10 10 1							
Westminster Street, Rox., Public way, from 2 Greenwich Street to 60 Hammond Street. 9							
Westmor Street to 60 Hammond Street							
Street		ammond Street. 9			Huntington Avenue to Washington	n Street	
Westminster Terrace, Bri., Private way, from 50 Chestnut Hill Avenue to northeasterly.	02120	10			Street.	Tookime	
Chestnut Hill Avenue to northeasterly. 22 39 4 02118 02135		i Privata way from 50			35 - 111, 36 - 110		
1							
13 - 223, 116 - 168		39					
**Westminster Terrace, Rox., Private way, from 105	02135	4			113 - 223 116 - 168		
19 Westminster Avenue to southwesterly.					225, 110 100	3	
10 114, 170 - 226 4							
Westmoor Circle, W.R., Private way, from 105	19 Westimister Avenue o						
Westmoor Circle, W.R., Private way, from 105 20	02110	10			114, 170 - 226		
Westmoor Circle, W.R., Private way, from 105 20 230 - 284, 231 - 251 4	02119						
northwesterly. 20 36 6 5 7 7 02132 2030 - 284, 231 - 251 4 36 5 7 7 02132 2018 255 - 281 4 255 - 281 4 4 255 - 281 4 4 255 - 281 4 4 255 - 281 4 4 255 - 281 2 2 2 2 2 2 2 2 2 2 2 2 2 2 2 2 2 2		_				1	
36 6 7 7 7 7 7 7 7 7		= -			220 284 221 251		
1	normwesterry.				250 - 264, 251 - 251		
*Westmoor Road, W.R., Private way, from 60 Running Brook Road to 22 Willers Street. 20 36 6 02132 *Westmoor Terrace, W.R., Private way, from 95 Westmoor Road to approximately 340 feet northwesterly. 20 36 6 02127 *Westmoor Road, Dor., Public way, from 92 Deering Road to opposite 132 Hazleton Street. 1-89, 40-90 14 6 02136 Westmoor Road, Dor., Public way, from 92 Deering Road to opposite 132 Hazleton Street. 19 5 8 6 02136 Westover Street, W.R., Public way, from 50 Farmington Road to 583 Weld Street. 20 6 6 6 6 7 7 8 8 7 8 9 8 9 9 9 9 9 9 9 9 9 9 9 9	02122	6					
*Westmoor Road, W.R., Private way, from 60 Running Brook Road to 22 Willers Street. 20 36 6 02132 *Westmoor Terrace, W.R., Private way, from 95 Westmoor Road to approximately 340 feet northwesterly. 20 36 6 02132 *West Ninth Street, S.B., Public way, from 101 D Street to 261 Dorchester Street. 7 52 02127 *Weston Street, H.P., Private way, from Acton Street to opposite 132 Hazleton Street. 19 5 8 02136 *Weston Street, H.P., Private way, from Acton Street to opposite 15 Upton Street. 18 02136 *Westover Street, W.R., Public way, from 50 Farmington Road to 583 Weld Street. 20 6 6 6 6 7 6 7 6 7 7 8 8 7 8 9 7 8 9 9 9 9 9 9 9 9 9 9 9	02132					•	
36 6 02132 *Westmoor Terrace, W.R., Private way, from 95 Westmoor Road to approximately 340 feet northwesterly. 02132 *Westmoor Road, Dor., Public way, from 92 Deering Road to opposite 132 Hazleton Street. 1 - 89, 40 - 90 14 6 02136 West Ninth Street, S.B., Public way, from 101 D Street to 261 Dorchester Street. 7 52 02127 *Weston Street, H.P., Private way, from Acton Street to opposite 15 Upton Street. 19 5 6 Westover Street, W.R., Public way, from 50 Farmington Road to 583 Weld Street. 20 21 22 36 6 02126 4 Westover Street, W.R., Public way, from 50 Farmington Road to 583 Weld Street. 20 20 41 6 6 6 6 6 6 6 6 6 6 6 6 6					255 - 281	4	
02132 *Westmoor Terrace, W.R., Private way, from 95 Westmoor Road to approximately 340 feet northwesterly. 02132 *Westmoor Road, Dor., Public way, from 92 Deering Road to opposite 132 Hazleton Street. 1 - 89, 40 - 90 14 6 West Ninth Street, S.B., Public way, from 101 D Street to 261 Dorchester Street. 7 02127 *Weston Street, H.P., Private way, from Acton Street to opposite 15 Upton Street. 19 5 8 02136 Westore Street, W.R., Public way, from 50 Farmington Road to 583 Weld Street. 20 2-38 14 6 6 6 02126 2-38 6 6 02136	Running Brook Road to 2						
*Westmoor Terrace, W.R., Private way, from 95 Westmoor Road to approximately 340 feet northwesterly. 20 36 6 02127 *Weston Street, H.P., Private way, from Acton Street to opposite 132 Hazleton Street. 1 - 89, 40 - 90 14 6 Westore Street, W.R., Public way, from 50 Farmington Road to 583 Weld Street. 2 - 38 14 6 6 West Ninth Street, S.B., Public way, from 101 D Street to 261 Dorchester Street. 7 02127 *Weston Street, H.P., Private way, from Acton Street to opposite 15 Upton Street. 19 5 8 Westover Street, W.R., Public way, from 50 Farmington Road to 583 Weld Street. 20 14 6 6 6 6 7 6 7 7 7 7 7 8 8 9 92 92 92 93 94 94 95 96 97 97 98 98 99 99 90 90 90 90 90 90 90 90 90 90 90							
Westmoor Road to approximately 340 feet northwesterly. Street to 261 Dorchester Street. 7 02132 *Weston Street, H.P., Private way, from Acton Westmore Road, Dor., Public way, from 92 Street to opposite 15 Upton Street. 18 1 - 89, 40 - 90 14 5 8 02136 4 Westover Street, W.R., Public way, from 50 50 Farmington Road to 583 Weld Street. 20 20 1 - 38 14 6 6 6 6 6 6 6 6 6 6 6 6	02132					02118	
Westmoor Road to approximately 340 feet northwesterly. 20 52 36 6 02127 02132 *Weston Street, H.P., Private way, from Acton Street to opposite 15 Upton Street. 18 Deering Road to opposite 132 Hazleton Street. 19 1 - 89, 40 - 90 14 5 02136 Westover Street, W.R., Public way, from 50 Farmington Road to 583 Weld Street. 20 2 - 38 14 6 6	*Westmoor Terrace, W.F	R., Private way, from 95					
## Street to opposite 15 Upton Street. 1 - 89, 40 - 90 14 6 102126 2 - 38 14 1 - 89, 40 - 90 15 16 16 17 18 18 19 10 10 11 10 11 10 11 10 11 10 11 11 10 11 11 10 11 11 11 11 12 13 14 15 16 16 17 18 19 10 11 10 11 11 11 12 13 14 15 16 16 17 18 19 19 10 11 10 11 11 11 12 13 14 15 16 16 17 18 18 19 19 10 11 11 12 13 14 15 16 18 19 19 10 11 11 12 13 14 15 16 17 18 19 19 19 19 10 10 11 11 11 12 13 14 15 16 16 17 18 18 19 19 19 19 19 19 19 19	Westmoor Road to ap	proximately 340 feet			Street to 261 Dorchester Street.		
02132 *Weston Street, H.P., Private way, from Acton Street to opposite 15 Upton Street. 1 - 89, 40 - 90 14 5 02136 Westover Street, W.R., Public way, from 50 Farmington Road to 583 Weld Street. 2 - 38 14 6 6 02126 2 - 38 14 6 6 02126 6 6 02126 6 6 02126 6 6 02126 6 02126	northwesterly.						
Westmore Road, Dor., Public way, from 92 Deering Road to opposite 132 Hazleton Street. 1 - 89, 40 - 90 14 5 8 02136 Westover Street, H.P., Private way, from Acton Street to opposite 15 Upton Street. 19 5 6 Westover Street, W.R., Public way, from 50 Farmington Road to 583 Weld Street. 20 2 - 38 14 6 6 6					02127		
Westmore Road, Dor., Public way, from 92 Street to opposite 15 Upton Street. 18 Deering Road to opposite 132 Hazleton Street. 19 1 - 89, 40 - 90 14 5 8 02136 Westover Street, W.R., Public way, from 50 Farmington Road to 583 Weld Street. 20 2 - 38 14 6 14 6 6	02132				*Weston Street, H.P., Private way, fro	m Acton	
1 - 89, 40 - 90 14 5 8 8 02136 Westover Street, W.R., Public way, from 50 Farmington Road to 583 Weld Street. 20 2 - 38 14 6 6						18	
8 02136 Westover Street, W.R., Public way, from 50 Farmington Road to 583 Weld Street. 20 14 20 6 6					5		
Westover Street, W.R., Public way, from 50 6 02126 2 - 38 14 20 6 6	1 - 09, 40 - 90					O	
02126 Farmington Road to 583 Weld Street. 20 2 - 38 14 20 6		4				from 50	
$\begin{array}{c ccccccccccccccccccccccccccccccccccc$						20	
1Δ	2 - 38	14			6		
		14			02132	U	

Str	reet WdPrec	Dist PWD Zip	Street	Wd	Prec Dist PWD	Zip
	5 02127			West Tremlett Street, Dor., Public w 487 Washington Street to 125 Whitfield		
132 - 180, 133 -	179 6			_	17	
	2 2			3	47	
	5			02124		
102 225 104	02127			Westview Street, Dor., Public way, from	Stratton	
183 - 225, 184 - 2	226 6 3			Street at Blue Hill Avenue to appro		
	2			1,924 feet easterly.	14	
	5			1 - 25, 60 - 240	10	
229 - 263	02127 7				4	
	5				7 02124	
	2 5			2 - 26	14	
	02127				2	
230 - 264	7				4 7	
	4				02124	
	2 5			Westville Street, Dor., Public way,	from 29	
	02127			Bowdoin Street to 12 Corwin Street.	110111 29	
West Sorrento Street	t, Bri., from 31 Hopedale			1 - 129, 2 - 128	15	
Street to southeaster	ly and from 30 Hopedale				5 4	
Street to northwest of					3	
Eatonia Street.	Hopedale Street to 40				02124	
	31 Hopedale Street to			131 - 263	15 8	
	om 40 Eatonia Street to				3	
northwesterly.	22				3	
	19 4			132 - 230	02122 15	
02134				132 - 230	5	
West Springfield Stre	eet, B.P., Public way, from				4	
560 Columbus Aver	nue to 1721 Washington				3 02122	
Street. 67 - 175, 68 - 224	4 9			242 - 264	15	
07 - 173, 00 - 22	2				9	
	7				3 3	
	1 02118				02122	
185 - 225	4			Westville Terrace, Dor., Public way,	from 74	
	4			Westville Street to approximately		
	7			northwesterly.	15 54	
	02118				3	
West Third Street, S	S.B., Public way, from 51			02124		
and 66 Dorchester S	Street to 49 West Second			West Walnut Park, Rox., Public wa	ay, from	
Street. 1 - 191, 2 - 174A	6			between 120 and 153 Amory Street		
1 - 191, 2 - 174A	1			Washington Street.	11 46	
	2				10	
	5 02127			02119		
176 - 276, 193 - 1				Westwind Road, Dor., Private way, fro	m North	
	3			Point Drive to South Point Drive.	13	
	2 5				33 3	
	02127			02125	-	
280 - 352, 303 - 3	367 6			*Westwood Street, Dor., Private wa	ay from	
	4 2			Wilrose Street to southwesterly.	14 14	
	5				14	
	02127			02121	3	
				02121		

Street	WdPrec	Dist PWD Zip	Street	Wd	Prec Dist PWD	Zip
	4 7			Whittier Street, Rox., Public way, from Street to 1176 Tremont Street.	Cabot	
	02124				47	
Whitford Street, W.R., Public way, Kittredge Street to 385 Poplar Street.	from 106			02120	10	
1 - 21, 2 - 22	18 10			Whittlers Alley, B.P., Private way, fro Commercial Street to northwesterly.	om 266 3	
	5			Common success to morning success.	11 1	
25 420 26 426	02131			02113		
25 - 139, 26 - 136	18 9 5			Wichita Terrace, Dor., Public way, from River Street to approximately 25' northwesterly.		
	6 02131			J	14	
Whiting Street, Rox., Public way, f	rom 202A			3 02126	7	
Warren Street to 59 Winthrop Street. 02119	12 17 10			Widett Circle, Rox., Public way, from Fr Road at the Southeast Expressway o South Bay Avenue to Frontage Road Southeast Expressway opposite South	pposite at the	
Whitman Street, Dor., Public way, Norfolk Street to approximately				Avenue.	8	
southeasterly.	17 84			1/2	25	
02124	7			02118		
02124 Whitridge Street, Dor., Public way, fr Top Street to 175 Milton Street.	om 33 Hill 16			Wiget Street, B.P., Public way, from near Margin Street to 90 Salem Street.	7 North 3 41	
Top Street to 173 Wilton Street.	12				1	
3	7			02113		
02124 Whittemore Street, W.R., Public	way, from			Wiggin Street, B.P., Public way, from 31 Bennet Street to 40 Tileston Street.	North 3	
opposite 12 Crest Street to 71 Montvio	20				21 1	
12	66			02113		
02132				Wigglesworth Street, Rox., Public way 660 Huntington Avenue to 1605 Tremont		
Whittemore Terrace, Dor., Public wa Hancock Street to approximately	211 feet			1 - 49	10 2 8	
southwesterly.	13 13 3				8 10 02120	
02125	J			2 - 24	10	
Whitten Street, Dor., Public way, Adams Street to 1686 Dorchester Ave					3 8	
3 - 71, 6 - 50	16				10 02120	
	4			26 - 34	4	
	3 7				10	
	02122				8 10	
58 - 74	16 5				02120	
	3 7 02122			*Wilbert Circle, W.R., Private way, fi Lorne Street to 29 Wilbert Road.	14	
William D. D. D. D. C.					94 7	
Whittier Place, B.P., Private way, fro Road between Amy Court and Charles	es Street to			02124	1	
southwesterly.	3 58			*Wilbert Road, W.R., Private way, fro		
02114	1			American Legion Highway to approx 720 feet southeasterly.	imately 14 94	

Wd

*Wilbert Road, W.R., Private way, from 301 Harvard Street to approximately 580 feet northwesterly. 14 94 7

02124

*Wilbur Court, E.B., Private way, from 319 Sumner Street to southwesterly. 31 Q

02128

Wilbur Street, Dor., Public way, from 7 Cushing Avenue to 4 Upham Avenue. 57 3

02125

Wilcock Street, Dor., Public way, from 1107 Blue Hill Avenue to near 636 Morton Street. 14 11 7 02124

Wilcox Road, Dor., Public way, from 54 Beaumont Street to opposite 56 Elmer Road. 16 83

02124

*Wilcutt Road, Dor., Private way, from 63 Rosseter Street to southwesterly. 14 44 3

02121

Wilder Street, Dor., Private way from between 74 and 94 Geneva Avenue to 34 Oldfields Road. 14 3 43

02121

Wildwood Street, Dor., from 40 Woolson Street to northeast of 31 Middleton Street.

Public way, from 40 Woolson Street to opposite 31 Middleton Street.

*Private way, from 31 Middleton Street to northeasterly.

neasterty.	
1 - 3, 2 - 4	14
	13
	4
	7
	02124
6 - 64, 7 - 53	14
	5
	4
	7
	02124
55 - 93, 66 - 94	14
	5
	4
	7
	02126

Street	WdPrec	Dist PWD Zip	Street	Wd	Prec Dist PW) Zip
	1 9			02119	10	
23 - 275, 24 - 306	02128 1 11 1			Williams Street, W.R., Public way, 1 Street, opposite 142 Carolina Street at Street to 265 Forest Hills Street. 1 - 9		
	9 02128				10	
279 - 381, 310 - 412	1				6 2	
	13 1				02130	
	9			2 - 8	19 6	
383 - 483, 414 - 514	02128 1				6	
363 - 463, 414 - 314	14				2	
	1			12 - 202	02130 11	
	9 02128			12 202	7	
William I Day Paulayand Day C					6 2	
William J. Day Boulevard, Dor., S. Castle Island to Kosciuszko Circle.	.b., Holli				02130	
Note; this is a park road, under the car	e, control			13 - 167	11	
and custody of the D.C.R. 6/7					8 6	
1/9	23				2	
02125					02130	
02125 William Jackson Avenue, Bri., Public v 112 Academy Hill Road to 81 Ches	way, from stnut Hill			William T. Morrissey Boulevard, E Columbia Road at Kosciuszko Circ Neponset River Bridge.	ele to the	
Avenue. Odd	21			Note; this boulevard, is under the car and custody of the D.C.R.	e, control	
ouu	13			1 - 201, 2 - 200	13	
	9 4				3	
	02135				3	
Even	22			204 552 205 552	02125	
	9 9			204 - 552, 205 - 553	13 10	
	4				3	
	02135				3 02125	
Williams Avenue, H.P., Public way, it Truman Parkway to the Boston and Boundary Line.				620 - 780, 621 - 781	16 2	
2 - 38	18				3 7	
	16 5			7 04 040 7 07 040	02122	
	8			784 - 848, 785 - 849	16 5	
9 - 55	02136 18				3	
9 - 33	18				7 02122	
	5			856 - 1176, 857 - 1177	16	
	8 02136				10	
48 - 66, 65 - 169	18				3 7	
	17				02122	
	5 8			Willis Street, Dor., Public way, from 1	1 Pleasant	
00 170	02136			Street to 36 Sumner Street.		
80 - 170	18 16			1 - 15, 2 - 50	13 6	
	5				3	
	02136				3 02125	
	02136			19 - 49	02125 7	
Williams Street, Rox., Public way, 1 Shawmut Avenue to 2115 Washington S					9	
Sammar Frence to 2115 Trasmington t	47				2	

Street WdPrec	Dist PWD Zip	Street	Wd	Prec Dist PWD	Zip
3				18	
02125 Williston Road, Bri., Public way, from opposite			6 02132	6	
94 Corey Road to the Boston and Brookline Boundary Line. 21			Willowdean Avenue, W.R., Public way, fro Parklawn Road to 360 Veterans of Foreign V	Vars	
9 4 02146			Parkway.	20 19 6	
*Willoughby Place, Rox., Private way, from			02132		
opposite 14 Blanchard Street to northwesterly. 95 7			Willow Pond Road, W.R., from opposite Jamaicaway to the Boston and Brook Boundary Line.	line	
10 02119			Note; this is a park road, under the care, con and custody of the D.C.R. Northeasterly side.	trol 10	
Willoughby Street, Bri., Public way, from 51			Northeasterry side.	8	
Glenmont Road to 21 Rogers Park Avenue.				8	
1 - 47, 24 - 46 22 8			02	2 132	
9			Southwesterly side.	10	
4			-	9	
02135				6	
2 - 16 22 9			02	2 132	
9					
4 02135			Willowwood Street, Dor., Public way, from Norfolk Street to 166 Woodrow Avenue. 1 - 31	333 14	
Willow Avenue, H.P., Public way, from 923 Hyde			1 - 31	12	
Park Avenue to 151 Providence Street. 18				4	
14				7	
5 02136			2 - 104, 35 - 105	124 14	
			2 - 104, 33 - 103	13	
Willow Court, Dor., Public way, from Allstate Road near Massachusetts Avenue to near 59				4 7	
Enterprise Street. 7 82			02	124	
02125			Wilmington Avenue, Dor., Public way, from Gallivan Boulevard to opposite 18 Ogden Str	eet.	
Willow Street, B.P., Public way, from 37 Chestnut Street to 86 Mt. Vernon Street. 5			1 - 103, 2 - 96	17 12 3	
38				7	
02108			02 100 - 174, 111 - 183	124 17	
Willow Street, W.R., from 32 Farmington Road			100 - 174, 111 - 165	4 3	
to approximately 358 feet southeast of 1780 Centre Street. Public way, from 32 Farmington Road to 1785			02	7 124	
Centre Street. Private way, from 1780 Centre Street to			Wilmore Street, Dor., Public way, from 1		
approximately 358 feet southeasterly. 1 - 123, 2 - 168 20			Blue Hill Avenue to 569 Norfolk Street.	18 24	
18 6			02126	7	
6			*Wilmot Street, W.R., Private way, from 1	near	
127 - 271, 176 - 280 02132 20			917 American Legion Highway to 50 Nav Street.		
20				85	
6			02126	2	
02132			02136		
Willow Terrace, W.R., Public way, from 128 Willow Street to approximately 240 feet			Wilna Court, W.R., Public way, from 72 Wil Street to approximately 193 feet southwester		
southwesterly. 20			18	20 66	

Street	WdPrec	Dist PWD Zip	Street	Wd	Prec Dist PWD	Zip
02122				between 79 and 95 Broadway.	5	
02132	• •				12 1	
Wilrose Street, Dor., Public way, from 17 I Avenue to approximately 80 feet northy Westwood Street at the M.B.T.A. Railroad Odd	vest of			02116 Winchester Terrace, W.R., Public way, from Westchester Road to approximately 290 northeasterly.	feet 19	
	4 3				26 2	
T.	02121			02130	_	
Even	15 1 3 3			Windermere Road, Dor., Public way, from Cushing Avenue to 107 Stoughton Street.	102 13 63	
	02121			02125	3	
Wilson Park, Bri., Public way, from				Windham Road, H.P., W.R., Public way, f	rom	
Commonwealth Avenue to 1688 Common Avenue.	wealth 21			260 Austin Street to 85 Dale Street.	18	
0	12			5	22 8	
9 02135	4			02136		
Wilson Square, Bri. Note; see George A. Wilson Square.				Windom Street, Bri., Public way, from Cambridge Street to approximately 95 northwest of 60 Hopedale Street.		
*Wilson Street, W.R., Private way, from	Austin			P	19	
Street to between 50 and 56 Lorne Street.	14 94 7			02134 Windsor Street, Rox., Public way, from	4	
02124	,			Shawmut Avenue between Hammond Street	and	
Wilton Street, Bri., Public way, fro Braintree Street to 391 Cambridge Street.	m 40 22 29			Melnea Cass Boulevard to near 46 Warv Street.	9 37	
02134	4			02120	1	
Wilton Street, H.P., Public way, from 1448 Park Avenue to approximately 452	e feet			Winfield Street, S.B., Public way, from 460 I Eighth Street to 431 East Seventh Street.	7 32	
southeasterly at the Neponset River Reser	18			02127	5	
18	58			*Wingate Road, H.P., Private way, from	224	
02136	XX7:14			Neponset Valley Parkway to approximately feet northeasterly.	18	
*Wilton Terrace, Bri., Private way, from Street at 40 Braintree Street to southweste				5	20 8	
	29 4			02136		
02134	4			Winship Place, Bri., Private way, from Winship Street to southeasterly.	32 22	
Wiltshire Road, Bri., Public way, from Chestnut Hill Avenue to 172 Foster Street				winsing succe to souncasterry.	39 4	
Note; the portion of Wiltshire Road, from Foster Street to a point approximately 10				02135		
northwest of 3 Portina Road, is unconst but is, part of the public way.	ructed, 22 99			Winship Street, Bri., Public way, from Chestnut Hill Avenue to 288 Washington Stre 1 - 59, 2 - 58		
02135	4				9 4	
Winborough Street, H.P., Public way, fro					135	
Taunton Avenue to 23 Tileston Street.	18 55 8			60 - 64, 61 - 63	21 13 9	
02126	J				4	
Winchester Street, B.P., Public way,	from			02	135	

Winchester Street, B.P., Public way, from between 108 and 122 Arlington Street to

*Winter Place, B.P., Private way, from 24 Winter Street to southwesterly. 02108

Winter Street, B.P., Public way, from 129 Tremont Street to 435 Washington Street.

> Odd 6 1 1 02108 Even 3 8 2 02108

Winter Street, Dor., Public way, from 34 Adams Street to 409 Bowdoin Street. 15 43 3

02122

Street.

02136

02119

5

Winter Street, H.P., Public way, from 9 Glenwood Avenue to Reservation Road between Hyde Park Avenue and the Neponset River. 18 18 5 8 02136

Winthrop Lane, B.P., Public way, from 80 Arch Street to 20 Winthrop Square at Devonshire Street and Otis Street. 3

1 - 69, 2 - 24	12
	1
	7
	10
	02119
40 - 70	8
	4
	7
	10
	02119
72 - 158, 73 - 159	8
, = 550, , 5 550	7
	7
	3/10
	02119
169 - 193, 170 - 194	8
107 - 175, 170 - 174	5
	7
	3/10
	02119
	02119

Winthrop Street, E.B., Public way, from 34 Maverick Square to opposite 32 Paris Street. 31 9

02128

Winthrop Street, H.P., Public way, from 14 Central Avenue to approximately 200 feet southwesterly and after an interval, from Harvard Avenue to approximately 100 feet southwesterly.

Odd	18
	13
	5
	8
	02136
Even	18
	18
	5
	8
	02136

Street	WdPrec	Dist PWD Zip	Street	Wd	Prec Dist P	WD Zip
Winton Street, W.R., Public way, from Beech Street to approximately 639 southwesterly.	feet 18			Odd	14 13 4 7	
5 02131	11 6			Even	02124 14	
Wirt Street, Bri., Public way, from oppos Henshaw Street to 307 Washington Street.	22 39				10 4 7 02124	
02135	4			Wood Avenue, Dor., H.P., Public wa		
Wise Street, Rox., Public way, from 278 Street to Roys Street.	Centre 10 76			Cummins Highwy to 853 River Stre 1 - 111, 2 - 122	eet. 18 6 5	
02130	10				8	
Wistar Place, Chsn., Private way, from 4 Street to northwesterly.	2 Elm 2 51			115 - 135	02126 18 8 5	
02120	1				8 02126	
02129 Withington Street, Dor., Public way, fro				124 - 330	18 6	
Norfolk Street to 29 Torrey Street.	17 84 7				5 8 02136	
02124	,			137 - 221	18	
Wolcott Court, H.P., Public way, from Hyde Park Avenue and 200 Neponset Parkway at Wolcott Square to approxin 126 feet northeast of 8 Wolcott Street.	Valley nately 18			227 - 329	8 5 8 02136 18	
5 02136	20 8				15 5 8	
Wolcott Square, H.P., at the junction of Park Avenue, Neponset Valley Par Prescott Street and Wolcott Square.				Wood Street, Chsn., Public way, fr Street to between 169 and 185 Main 02129	02136 rom 58 High	
Wolcott Street, Dor., Public way, fro Columbia Road to between 73 and 76 Street.				Woodard Road, W.R., Public way, fi and opposite 55 and 71 Emmonso		
02121	64 3			727 West Roxbury Parkway. 1 - 47, 2 - 126	20 10	
Wolcott Street, H.P., from 12 Wolcott Co southeasterly. Public way, from 12 Wolcott Cou				53 - 125	6 6 02132 20	
approximately 423 feet southeasterly. Private way, from the end of the public v southeasterly.	vay to 18 20				14 6 6 02132	
5 02136	8			Woodbine Street, Rox., Public wa Blue Hill Avenue to 324 Warren Str	eet. 2	
Wolfe Street, W.R., Public way, from 177 Street to 614 La Grange Street.	7 Dent 20 12			02119	47 10	
6 02132	6			Woodbole Avenue, Dor., Public wa Standard Street to near 17 Woodgate	e Street. 18	
Wollaston Terrace, Dor., Public way, fro Jones Avenue to 112 Woodrow Avenue.	om 33			02126	14 7	

76

2

02130

Woodbrier Road, W.R., Public way, from 2284 Centre Street to approximately 592 feet southeasterly. 2.0 56 6

02132

Woodcliff Street, Dor., Rox., Public way, from 244 Blue Hill Avenue to approximately 214 feet southeast of 130 Howard Avenue.

1 - 71, 2 - 56	13
	1
	7
	3
	02125
58 - 78	13
	4
	7
	3
	02125

Wooddale Avenue, Dor., Public way, from 128 Delhi Street to 159 West Selden Street. 18 24 7

02126

Woodfield Street, Dor., Public way, from 598 Gallivan Boulevard to 122 Minot Street. 16 93 7

02122

Woodford Street, Dor., Public way, from opposite 14 Magnolia Street to 25 Magnolia Street. 13 27 3

02125

Woodgate Street, Dor., Public way, from 1033 Morton Street to 107 Standard Street. 18 14 7

02126

Woodglen Road, H.P., Public way, from 225 Garfield Avenue to 118 Washington Street. 17 5 8 02136

Woodhaven Street, Dor., Public way, from 1505 Blue Hill Avenue to Cummins Highway between Brockton Street and Regis Road.

1 - 75	18
	3
	5
	7
	02126
2 - 126, 79 - 123	18
	21
	5
	7
	02126

Street	WdPrec	Dist PWD Zip	Street	Wd	Prec 1
2 - 18	17 7				3 02119
20 - 112, 25 - 157	4 7 02124 14 10			*Woodville Terrace, Rox., Private way, fr Woodville Street to southeasterly.	57 3
118 - 166	4 7 02124 14 13			Woodward Avenue, Rox., Public way, fro Dudley Street to 105 George Street.	om 430 8 57 3
163 - 255, 170 - 262	4 7 02124 14 12 4 7			*Woodward Place, S.B., Private way, f Woodward Street to southeasterly.	
Woodruff Way, Dor., Public way, Woodbole Avenue to approximately southeast of near 121 Woodbole Aven	y 900 feet			Woodward Street, S.B., Public way, from Dorchester Avenue to 361 Dorchester Stree Odd	
*Woods Place, Chsn., Private way North Mead Street to northwesterly.	7, from 16 2 71 1			Even	7 5 2 5
02129 Woodside Avenue, W.R., Public wa Forest Hills Street to 3316 Washingto Odd	n Street.			Woodward Park Street, Dor., Public way opposite 28 Folsom Street to 58 Howard A	
Even	7 6 2 02130 11 6 6			02125 Woodworth Street, Dor., Public way, from Redfield Street to opposite 59 Walnut Street 3 02122	om 57
Woodstock Avenue, Bri., Public way Kelton Street to 295 Summit Avenue.	21 89			Woolsey Square, W.R., Public way, from n Gordon Street to near 131 Green Street.	19 66 2
02146 Woodville Park, Rox., Public way Dennis Street to approximately southeasterly.				Woolson Street, Dor., Public way, from 1222 Blue Hill Avenue to 465 Norfolk Street 02126	
02119 Woodville Street, Rox., Public way,	3 from 108			Worcester Square, B.P., Public way, from Harrison Avenue to 1672 Washington Stre	
Blue Hill Avenue to 69 West Cottage 1 - 25 2 - 46, 29 - 49	8 5 7 3 02119 8			Worcester Street, B.P., Public way, from Columbus Avenue to 1679 Washington Str. 1 - 101, 2 - 100	
	7 7				02118

Dist PWD Zip

Street	WdPrec	Dist PWD Zip	Street	Wd	Prec Dist PWI) Zip
105 - 159, 106 - 158	4 4				10 02120	
	7 1			Wren Street, W.R., Public way, from 5 Street to 14 Rutledge Street.	0 Robin	
	02118			1 - 169, 80 - 168	20	
Wordsworth Street, E.B., Public wa					14	
opposite 167 Coleridge Street to oppo William F. McClellan Highway.	site 150				6 6	
Note; the portion of Wordsworth Stre	et, from				02132	
between 158 and 175 Wordsworth S				2 - 78	20	
called the Charles Ernest Andrews Footh					11	
1 - 111, 2 - 110	1 11				6 6	
	1				02132	
	9			170 - 228, 171 - 277	20	
112 107 112 100	02128				10	
112 - 186, 113 - 189	1 12				6 6	
	1				02132	
	9			Www.thom. Canad. Don. Dublic way 6		
	02128			Wrentham Street, Dor., Public way, fi Adams Street to 1856 Dorchester Avenue		
				Traums Sures to 1000 Boronester 1170ma	63	
World Trade Center Avenue, S.B.					7	
Commonwealth Pier at the World Trade				02124		
above Seaport Boulevard to Summer opposite the Boston Convention Center				*Wright Street, W.R., Private way, 1	from 70	
Street.	incur D			Hawthorne Street to approximately 2		
Note; this avenue, is under the care, cor	ntrol and			northeasterly and after an interval, from	n a point	
custody of the M.P.A.	Tio durat			approximately 102 feet southeast		
Note; this avenue, was formerly called V	61			Sycamore Street to 59 Sycamore Street.	19 10	
	25			5	6	
00110				02131		
02110				*Wright's Court, S.B., Private way, fi	rom 270	
Worley Street, W.R., from 22 Brook Far	rm Road			Athens Street to 354 West Broadway.	6	
to opposite 6 Dwinell Street.	ot to 710				32	
Public way, from opposite 6 Dwinell Street Veterans of Foreign Wars Parkway.	21 10 / 10			2010	5	
*Private way, from 715 Veterans of Forei	on Wars			02127		
Parkway to 22 Brook Farm Road.	20			Wycliff Avenue, W.R., Public way, fr		
3	17			Baker Street to opposite 91 Gardner Stre		
6	6				56 6	
02132				02132	v	
*Wormwood Street, S.B., Private way, f	rom 251			****	204	
A Street to southeasterly.	6			*Wyman Place, Rox., Private way, fr Centre Street to 13 Chestnut Avenue.	om 284	
	12			Note; this place, runs parallel, with (Chestnut	
02210	5			Avenue.	10	
	• • •				77	
Worrell Street, Dor., Public way, from 2 Hill Street to 29 Tilesboro Street.	2 Pope's 16			02130	2	
Tim Street to 25 Thesboro Street.	53					
	7			Wyman Street, Rox., Public way, from Centre Street to 137 Lamartine Street.	om 340	
02122				1 - 87, 2 - 90	10	
Worthington Street, Rox., Public way, f				2 0,,2 0	9	
Huntington Avenue to 1605 Tremont Str	eet.				6	
1 - 35, 2 - 34	10 2				2 02130	
	8			91 - 101, 92 - 100	19	
	10				4	
40 50 41 45	02120				6	
40 - 52, 41 - 47	10 1				2 02130	
	8				02130	
	9					

Street	WdPrec Dist PWD Zip S	treet	Wd	Prec Dist PWD Zip
Wyola Place, Dor., Public way, from Columbia Road to Vaughan Avenue.	14 14		5 02126	21 7
02121	3		*Yuill Circle, H.P., Private way, from	206
Wyoming Street, Rox., Public way, from Humboldt Avenue to 493 Warren Street.	12 27		Neponset Valley Parkway to 214 Nep Valley Parkway.	onset 19 20 8
02121	10		02136	
Wyvern Street, W.R., Public way, from be 348 and 362 Hyde Park Avenue to 62 Nep Avenue.			Yuletide Road, Dor., H.P., Public way, from Hebron Street to 20 Seminole Street. 02126	n 201 18 65 8
6	2			
*Yale Terrace, W.R., Private way, from I Hills Avenue to 113 Morton Street. 1 - 39, 2 - 60	11 8		*Zamora Court, W.R., Private way, fro Zamora Street to approximately 190 southwesterly.	
45 - 55	5 2 02130 19 7 6 2		Zamora Street, W.R., Public way, from Castleton Street to 59 Perkins Street. 02130	10 96 2
Yarmouth Street, B.P., Public way, Carleton Street to 357 Columbus Avenue.	02130 from 4 22		Zeigler Street, Rox., Public way, fror Dearborn Street to 38 Warren Street. 1 - 31, 2 - 34	9 5 7
	1			10
O2116 York Street, Dor., Public way, from 112 Gle Street to 61 Greenwood Street.	enway 14 24 3		35 - 139, 36 - 144	02119 8 4 7 10
02121)2119
Yorktown Street, W.R., Public way, opposite 562 La Grange Street to oppos Potomac Street. 6 02132			Zeller Street, W.R., Public way, from 95 Se Street to approximately 764 feet northweste 1 02131	
*Young's Road, Dor., Private way, fro Regis Road to northwesterly at the M.F. Railroad.			Zwiercan Way, S.B. Note; see Al Zwiercan Way.	