Welcome!

The meeting will start soon.

To start, use the chat feature to tell us your name and how you heard about this workshop.



Improvements to Town Field

Fields Corner, Dorchester Boston Parks and Recreation

Virtual Public Meeting 1
18 October, 2023



MEETING **RECORDING**

This meeting is being recorded!

- The Boston Parks and Recreation Department will be recording the meeting and posting to our project webpage for those who are unable to attend the Zoom meeting live.
- It is possible that participants may also be recording the meeting with their phones cameras or other devices. If you do not wish to be recorded during this meeting, please keep your microphone muted and camera off.
- Please share with your neighbors and friends,
 boston.gov/town-field

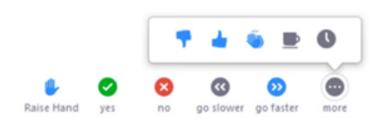
ZOOM TIPS

During the presentation:



Via web:

Turn video on/off



To use these non-verbal options click on participants (bottom of screen); these options will pop up in side bar

During the Q&A:



Joining via phone?

Use *9 to raise hand to ask for audio / video permission to ask questions or provide comments



Via web:

Chat to ask questions / comments or provide responses to poll questions



Raise hand to ask for audio / video permission to ask questions or provide comments

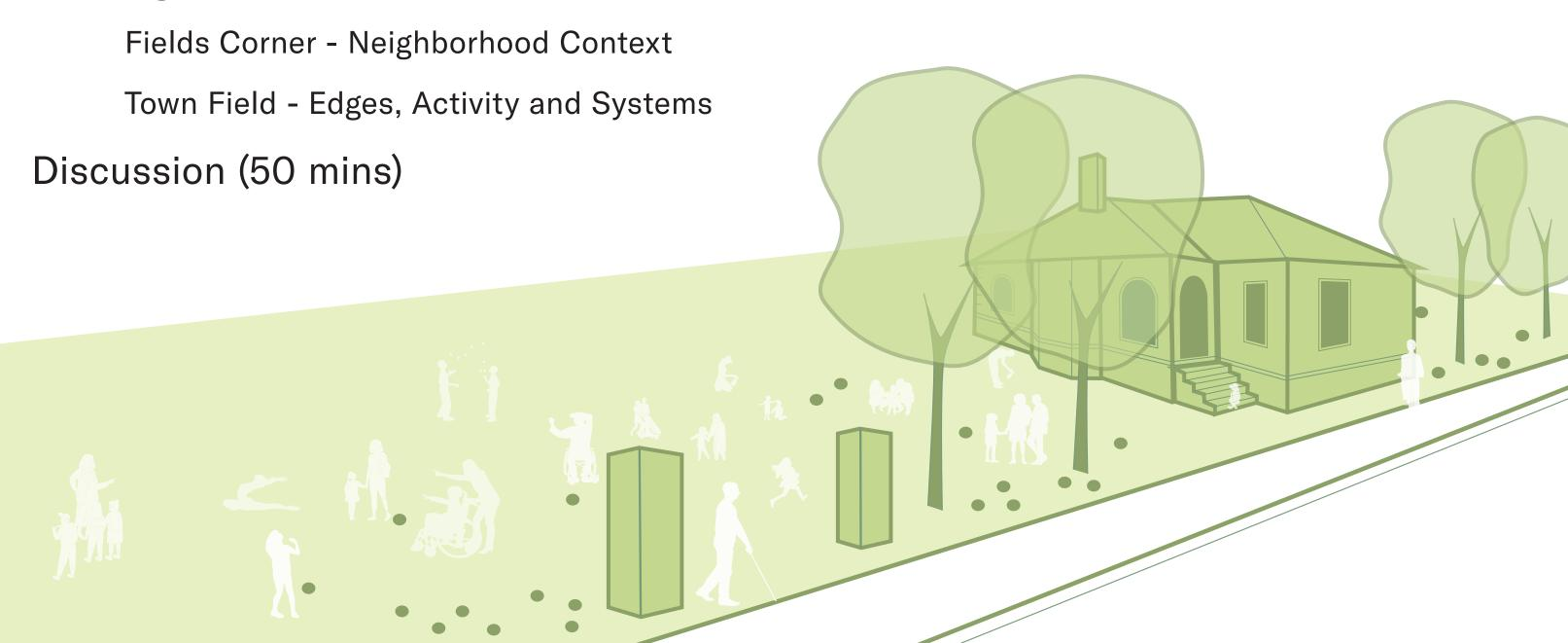
TONIGHT'S AGENDA

Project Overview (15 mins)

Introductions + Team

Project Schedule + Process

Existing Conditions (25 mins)



Project Overview



INTRODUCTIONS + TEAM



Prime Firm, Landscape Architecture, Planning + Community Engagement

PROJECT SCHEDULE + OVERVIEW

WE ARE HERE!

SITE ANALYSIS PHASE: UNDERSTAND, ENGAGE + ENVISION

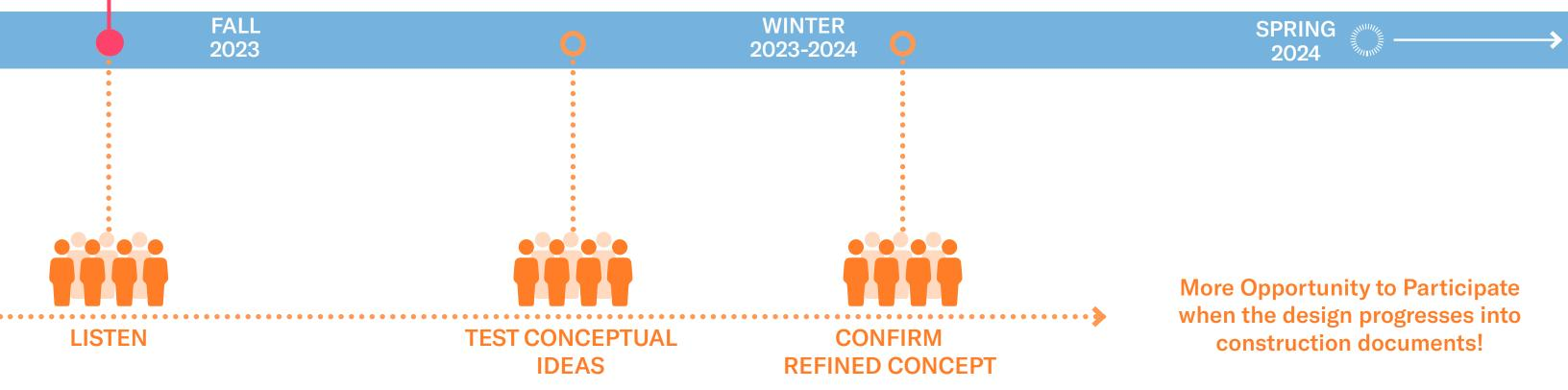
Understand the site's past and present; listen to community priorities; imagine the park together!

PROGRAM DEVELOPMENT PHASE


Develop the design, respond to community feedback, and create documents for pricing.

FINAL DESIGN PHASES (Future)

Once the City reviews and approves a budget for the work, it will move into final design.



Community Input



City of Boston Priorities

Expanding Walkable Access to Parks

Addressing Equity

Climate Resilience

Health

Community Building

Parks & Recreation Goals

Accessible and Available to All

Diverse, Balanced, and Efficient Mix of Uses

Meaningful and Inclusive Community Engagement

Adaptive and Resilient Landscapes Promote

Connections

Safety & Regulatory Guidelines







TONIGHT'S GOALS!

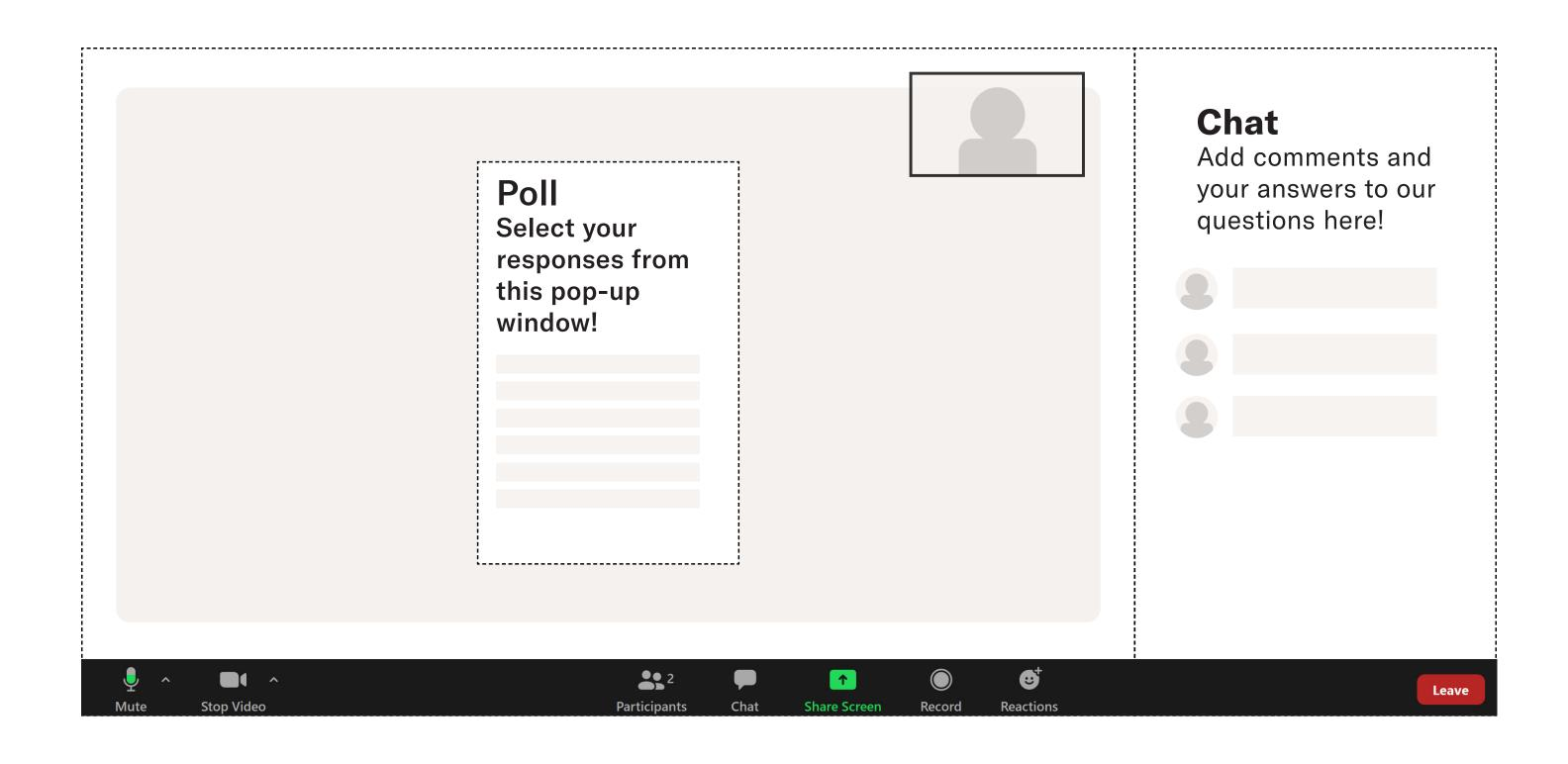
The City and the design team are here to listen.

We'll share some information, ask a lot of questions, and look forward to your input.

We hope that you:

- Explore with us the history and current condition of Town Field.
- Share your perspective about Town Field today, and your visions for its future.
- Build excitement to review conceptual options together at the next meeting, based on your input today.

WE ARE GOING TO ASK SOME QUESTIONS!



POLL QUESTION 1

Tell us about yourself....How often do you visit Town Field?


A. Daily

B. Weekly

C. Monthly

D. Occasionally

E. I have never been to Town Field




Existing Conditions Analysis



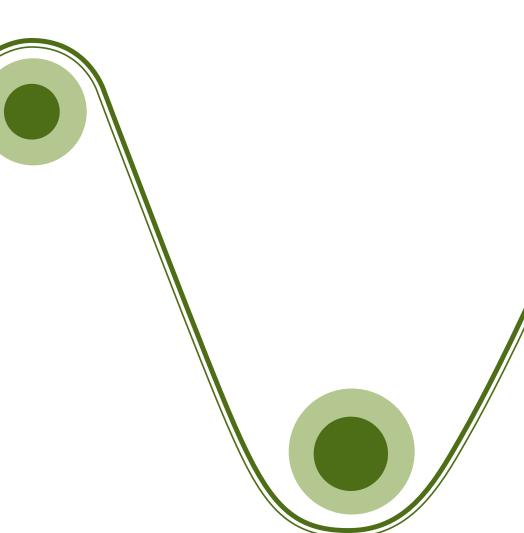
The Fields Corner Neighborhood

What aspects of this neighborhood inform and have been informed by Town Field?




HOW FIELDS CORNER CAME TO BE...

Native populations hunted and fished in the landscape around Dorchester Bay and Tenean Creek for centuries.



The Fields family settled and farmed the area as early as 1630.



The advent of the streetcar in the late 1800s brought new development to the area.

The Field House

Built in 1795 on the corner of what is now Dorchester Ave and Adams Streets is the only one of 6 original houses that still stands.



Image courtesy of the Dorchester Historical Society

FIELDS CORNER GREW AROUND TOWN FIELD OVER TIME



1882

In the late 1800s, Fields Corner became a regional trade hub for the Boston area due to the development and wideranging use of the streetcar.



1899

Railroad shed built on the northwest corner of the park gave way to an extension of Geneva Ave through the park to Gibson Street. The road remained for more than 30 years.



1933

By 1933 commercial and residential uses had completely filled in around the park, and Park Street had been widened for dedicated transit use.

Images from Bromley Maps, accessed through AtlasScope.org



Images courtesy of the Dorchester Historical Society. Town field in the 1930s

POLL QUESTION 2

How long have you lived in the Fields Corner neighborhood?

- A. My whole life!
- **B.** More than 10 years
- **C.** 2-9 years
- D. I moved here in the past 2 years
- E. I don't actually live in Fields Corner!



Please share your favorite memory from Fields Corner in the chat, after you answer the poll!

NOW ONE OF THE "10 GREAT NEIGHBORHOODS IN AMERICA"

Recognized by the American Planning Association (APA) in 2014, the award cited the significant history, community engagement and cultural amenities of the district







HOME TO A DIVERSE COMMUNITY...



Predominantly BIPOC, lower income and english proficiency to the east



Living in larger household groups



Speak English "less than very well"



Speak a language other than English at home Home to the fifth-largest

Vietnamese population



Renter-Occupied

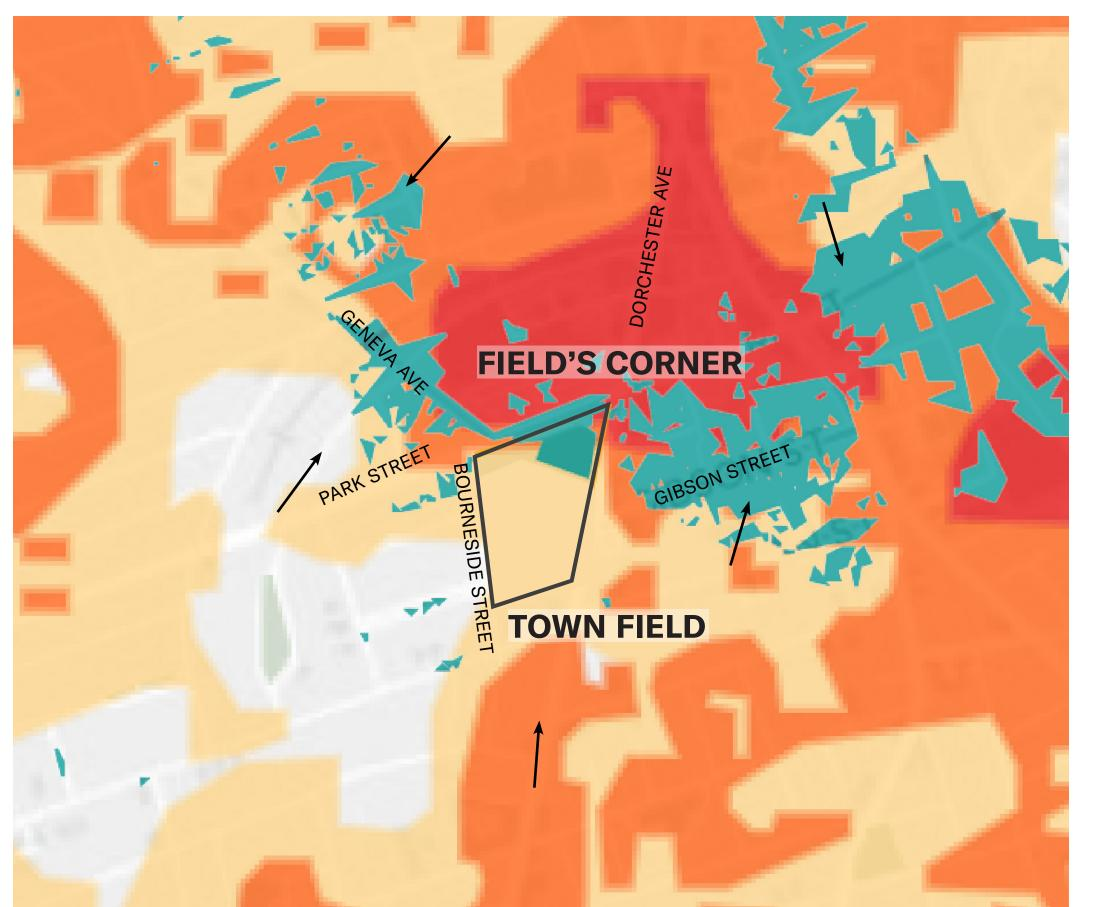
Housing

10% less than Boston



Median Household
Income
\$17K less than Boston

A NEIGHBORHOOD AT RISK OF HEAT + FLOODING



Daytime Air Temperature (3PM) CRB Map Viewer / Heat Plan

Stormwater Flooding: Near-term City of Boston CRB Map Viewer

POLL QUESTION 3

Which neighborhood groups or organizations are advancing the interests of Fields Corner residents?

Please type your response in the chat!

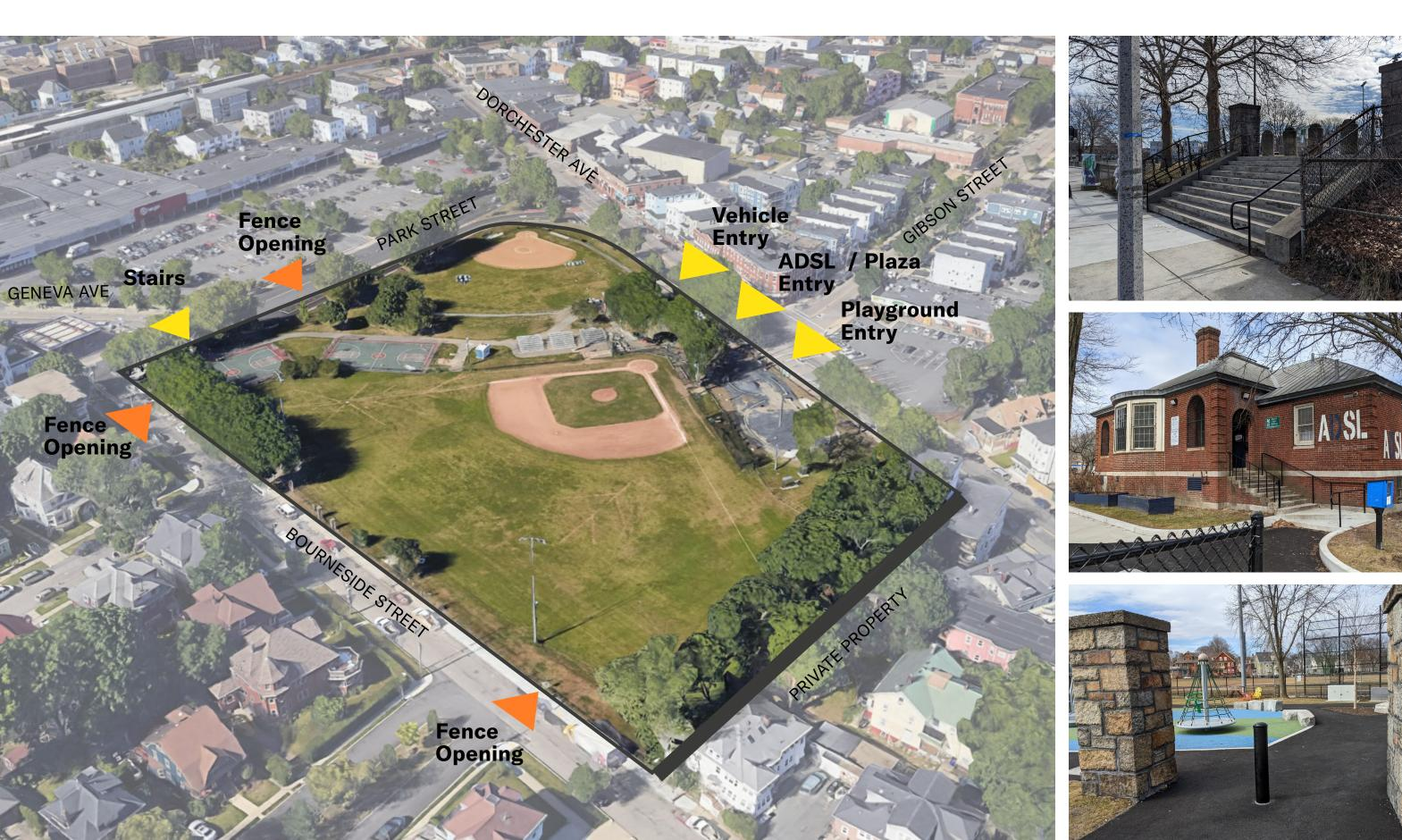


The Park

What are the edges, pathways, activities and systems that make up Town Field?



NEIGHBORHOOD PARK CONNECTION: PARK EDGES + ARRIVAL



POLL QUESTION 4

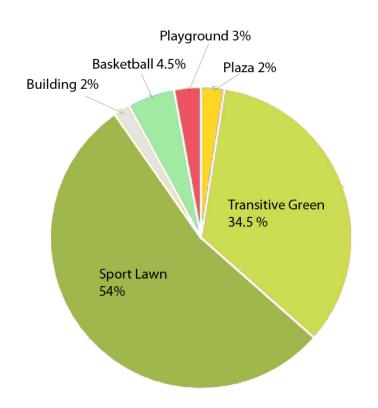
How do you usually arrive at the Park?

- A. From Dorchester Ave
- B. From Geneva Ave or along park Street
- C. From Bourneside St
- D. From Gibson Street / at the Field House



THE SITE TODAY






5.540/o SPORT LAWN

34.5%
TRANSITIVE LAWN









THE PARK: CORE PROGRAM AND DAILY ACTIVATION













THE PARK: SPECIAL EVENTS



Mothers Day Walk for Peace Source: Mothers Day Walk for Peace (Louis D Brown Peace Institute)



Juneteenth Celebration Source: Fields Corner Main Street

POLL QUESTION 5

My favorite things to do at Town Field are: (check 3)

- A. Playing/watching sports
- B. Community gardening
- C. Playing at the Playground
- D. Picnicing / Hanging out
- **E.** Attending events
- F. Visiting the field house



G. Other -- tell us in the chat!

THE SITE TODAY: VEGETATION









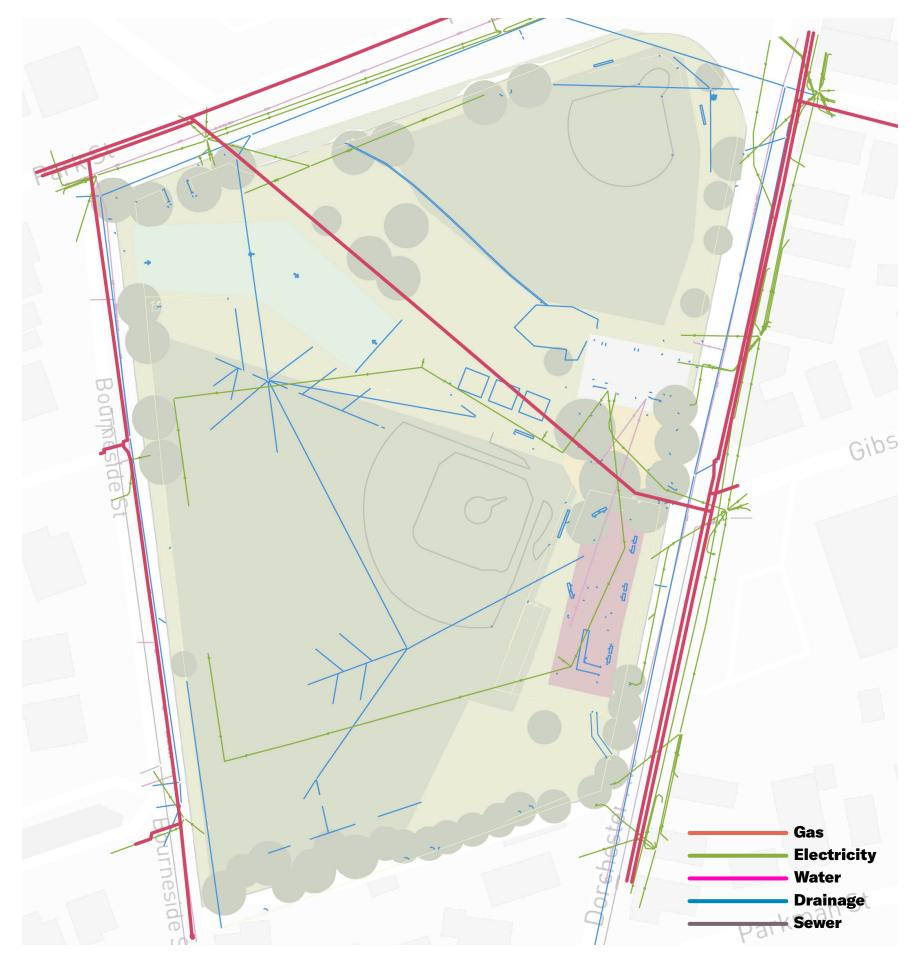
THE SITE TODAY: TOPOGRAPHY







THE SITE TODAY: UTILITIES







POLL QUESTION 6

My favorite parts of the park are (check 3):

- A. The sports fields
- **B.** The trees
- C. The fieldhouse
- D. The historic gateways
- E. The community garden
- F. The courts
- G. The playground









THANK YOU!

Please join us for a discussion on the project!



DISCUSSION **GUIDELINES**

Let's ensure the conversation is respectful and leaves room for all voices!

- Please be respectful and mindful of each other's time when asking questions / providing comments, so that all attendees are able to participate in the meeting.
- Please wait until all attendees have had the opportunity to ask a question / provide a comment before providing additional questions / comments.
- You can always set up a conversation with Nathan Frazee, Nathan.Frazee@boston.gov, to further discuss the project or process.

DISCUSSION!

PLEASE TELL US!

 What else should the team know about the Fields Corner neighborhood or Town Field? What did we miss in our analysis?

 What makes Town Field unique? What will distinguish it moving forward?

 Are there programs or activities at the park that are not used as much as others?

 Are there programs or activities that a renovated park should be sure to accommodate?

THANK YOU!

Please visit the project webpage: boston.gov/town-field

The next community meeting will be in winter 2023

