

BACK BAY FENS PATHWAYS DESIGN MEETING

Design Update

November 15, 2023 Boston Parks and Recreation



MEETING RECORDING



The Boston Parks and Recreation Department will be recording the meeting and posting to our project webpage for those who are unable to attend the Zoom meeting live.

It is possible that participants may also be recording the meeting with their phones cameras or other devices. If you do not wish to be recorded during this meeting, please keep your microphone muted and camera off.

Please share with your neighbors and friends,

WEB LINK:

boston.gov/fens-pathways





PROJECT TEAM

Lauren Bryant

Project Manager lauren.bryant@boston.gov or 617-961-3019

Margaret Van Scoy

Office of Neighborhood Services: margaret.vanscoy@boston.gov or 617-635-2679

Kyle Zick Kyle Zick Landscape Architecture, Inc.

Jae Lee Kyle Zick Landscape Architecture, Inc.

Rob Barella Kyle Zick Landscape Architecture, Inc.

Mike Doucette Kyle Zick Landscape Architecture, Inc.

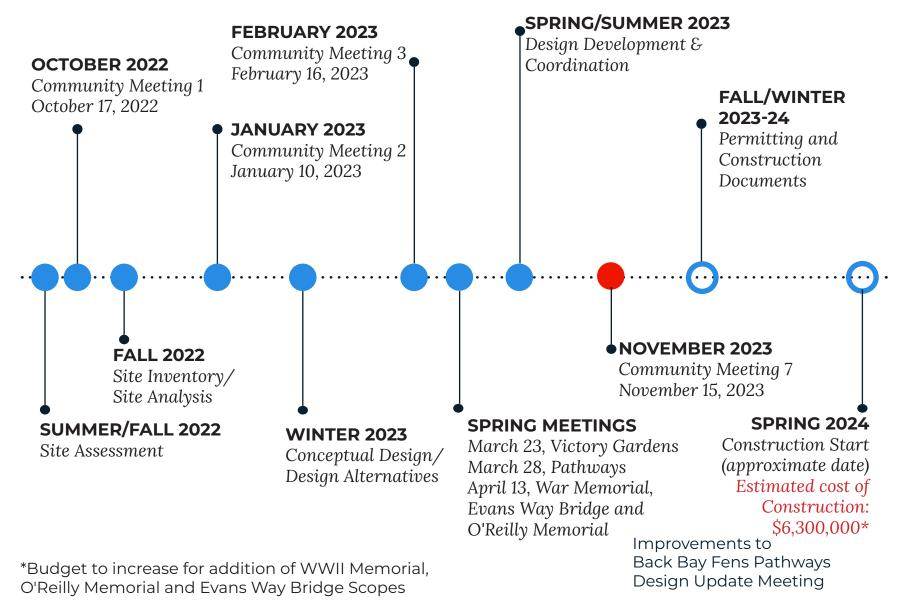


Safety Guidelines+ Regulatory Guidelines

PARK DESIGN

Parks + Recreation Goals Community Input

PROJECT SCHEDULE & FUNDING



STAKEHOLDER OUTREACH

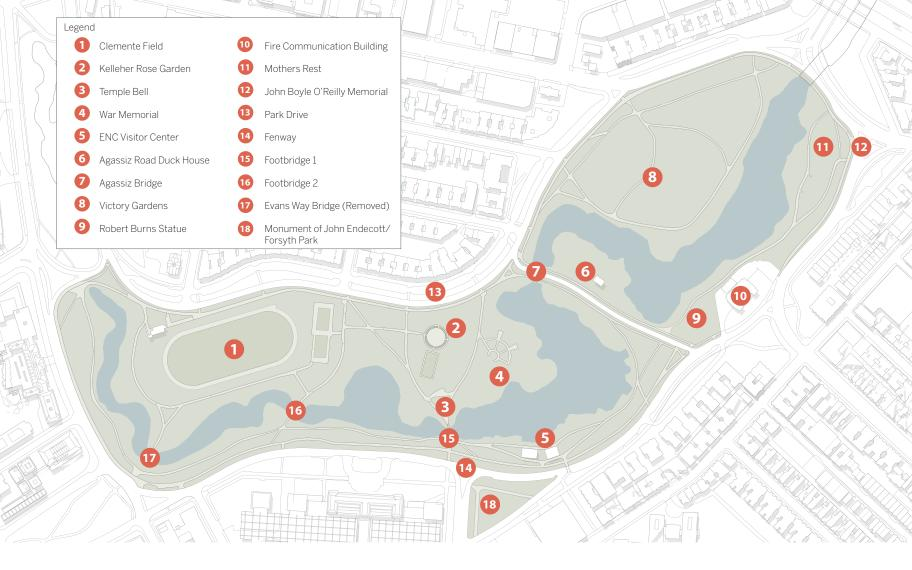
- Emerald Necklace Conservancy
- Fenway Garden Society
- Fenway Civic Association
- Department of Conservation and Recreation
- Boston Transportation Department
- Boston Community Preservation
- Boston Arts Commission
- Boston Landmarks
- Boston Trust Office
- Army Corps of Engineers
- Boston Disabilities Commission
- Boston Conservation Commission
- Veterans Commission

BACK BAY FENS PATHWAYS DESIGN SCOPE OF WORK

Review and amend pathways to improve:

- Accessibility
- Desirability and uses
- Stormwater and runoff
- Materials
- Pathway longevity





BACK BAY FENS -LOCUS PLAN



BACK BAY FENS -LAND OWNERSHIP



BACK BAY FENS -PATHWAY OWNERSHIP

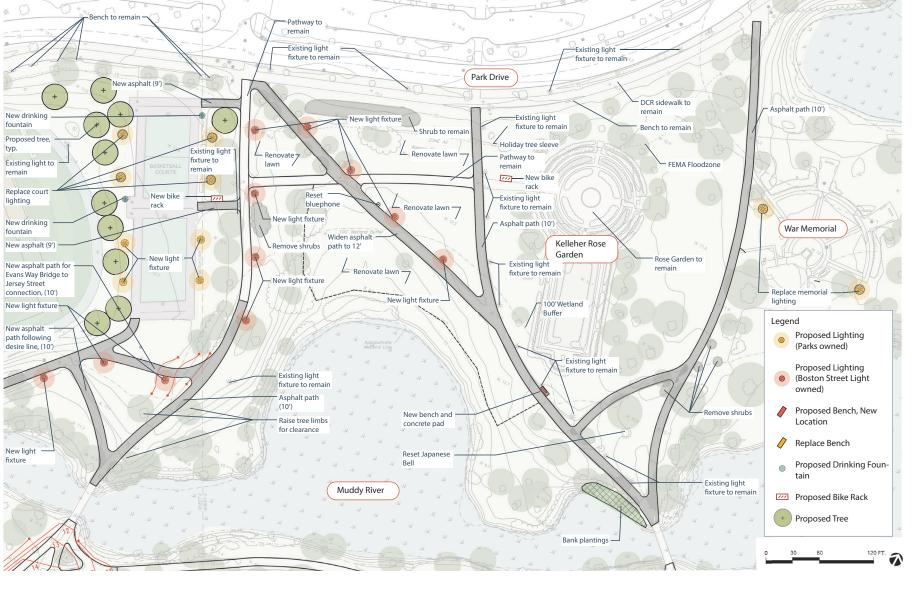


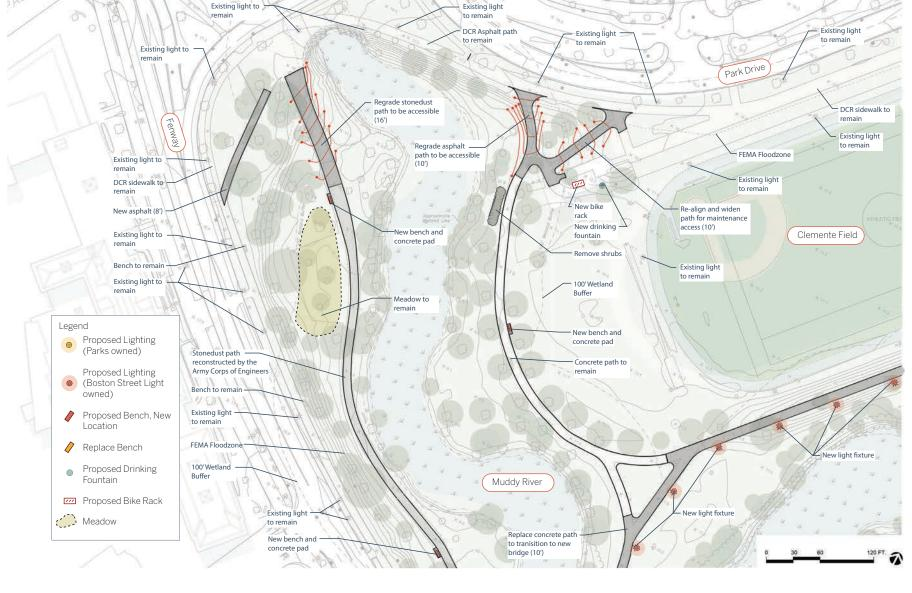
BACK BAY FENS -WETLAND RESOURCES

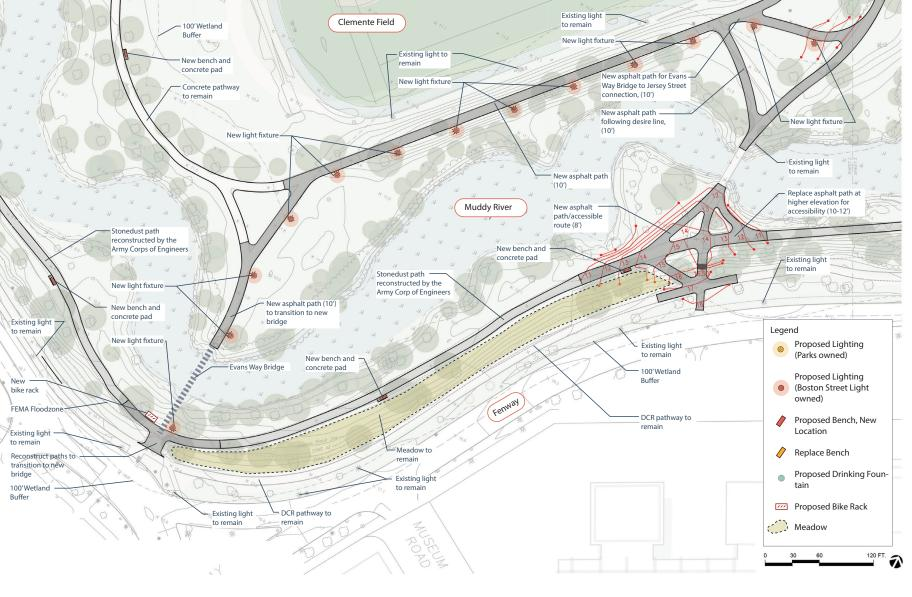


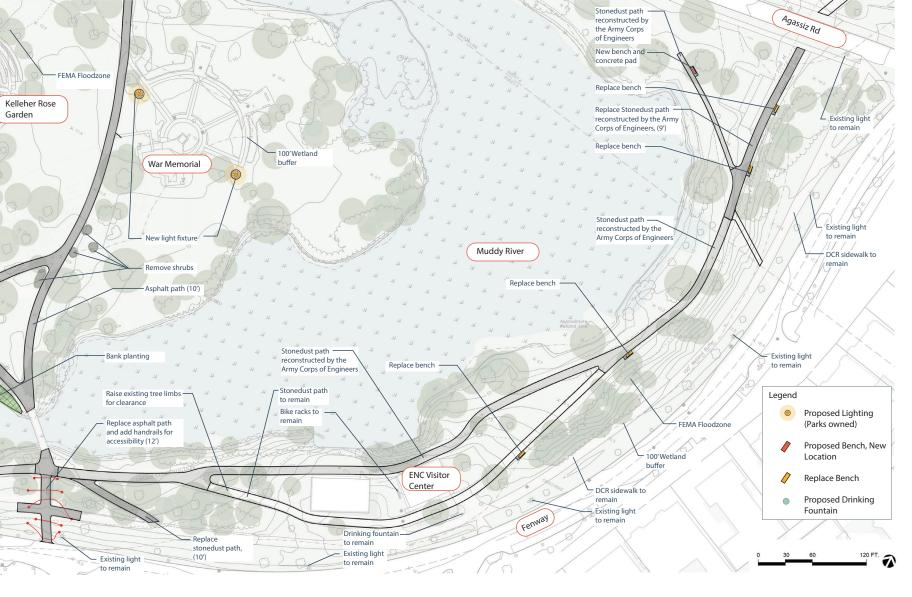


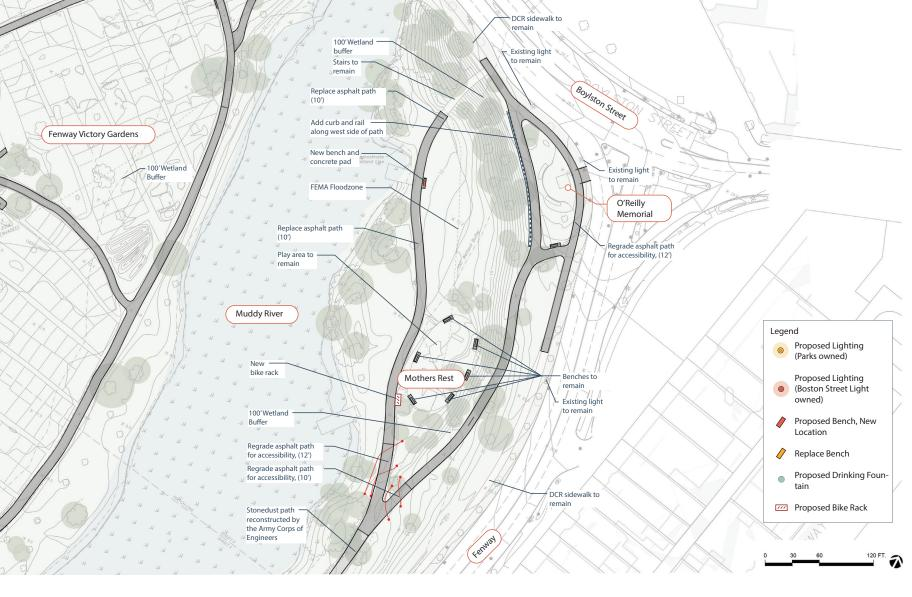
NEW PATHWAYS AND REPLACING EXISTING PATHWAYS

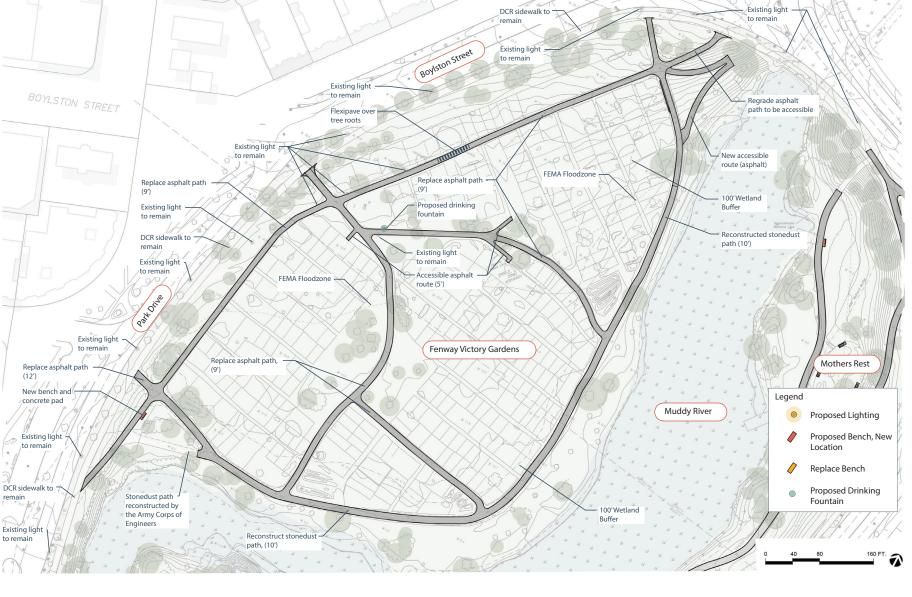






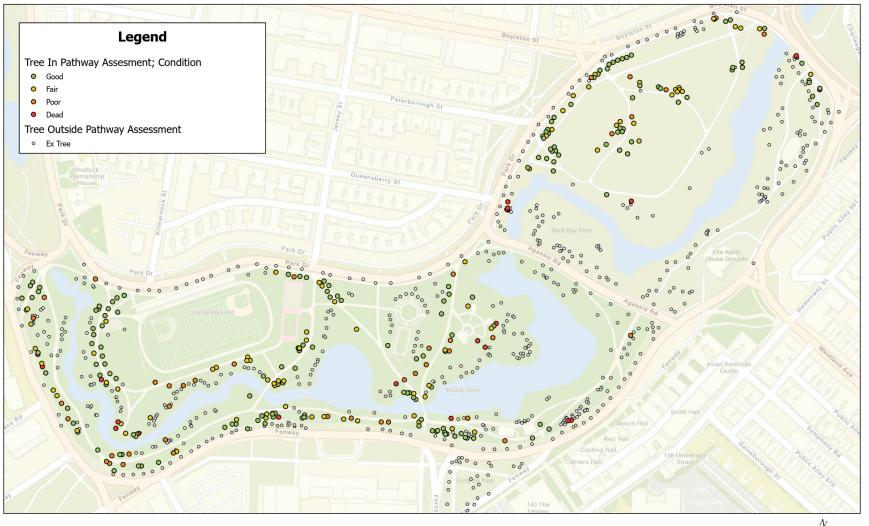








STUDY PLANS -LIGHTING



TREE INVENTORY

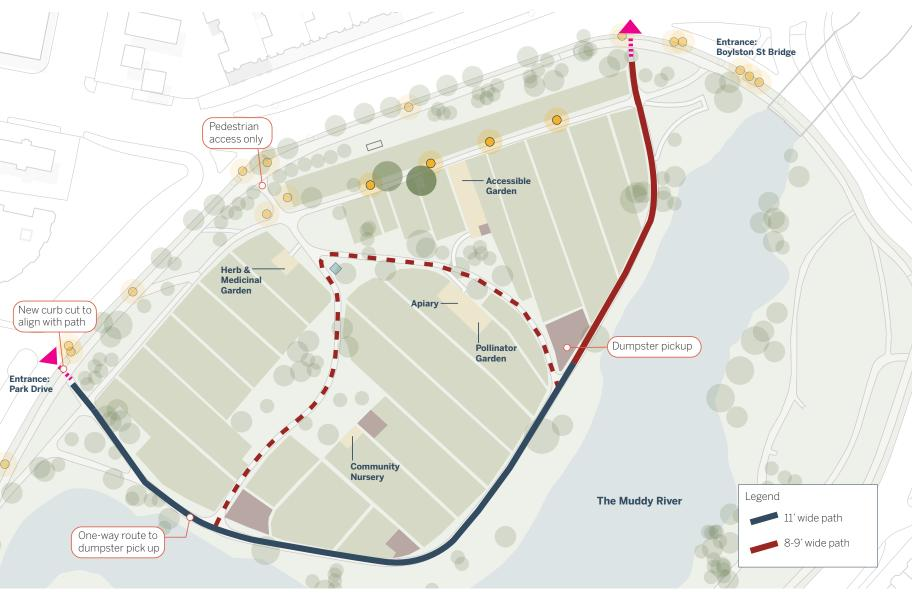




VICTORY GARDEN IMPROVEMENTS PLAN



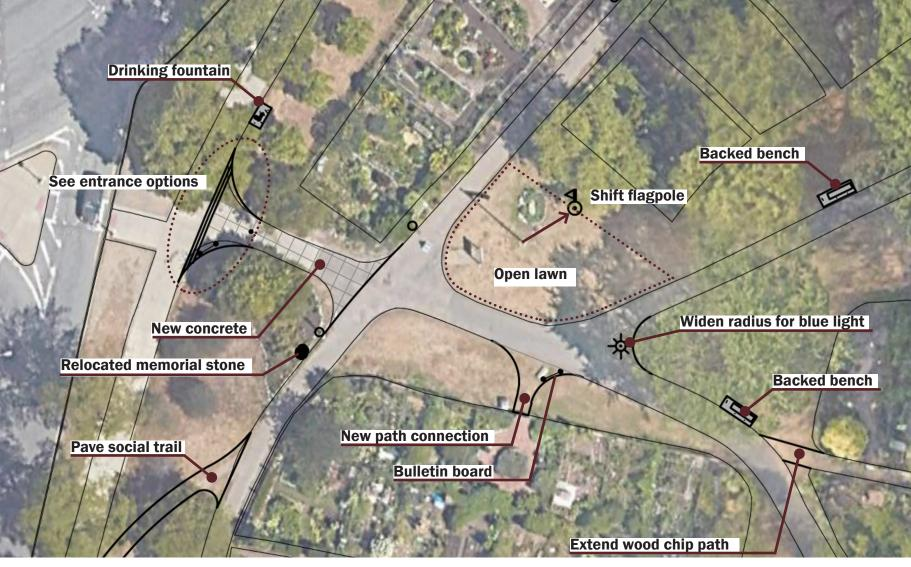
VICTORY GARDEN PROPOSED PATHWAY WIDTHS



VICTORY GARDEN PROPOSED VEHICULAR ACCESS



VICTORY GARDEN FLAGPOLE LAWN - EXISTING



VICTORY GARDEN FLAGPOLE LAWN - PROPOSED



VICTORY GARDEN BOYLSTON ENTRANCE - EXISTING

THRESHOLD DELINEATED BY PAVING AND ENGRAVINGS

WIDEN RADII

REMOVABLE BOLLARD

NEW CONCRETE PAVEMENT

SIGNAGE ALIGNED WITH CROSSWALK

VICTORY GARDEN BOYLSTON ENTRANCE

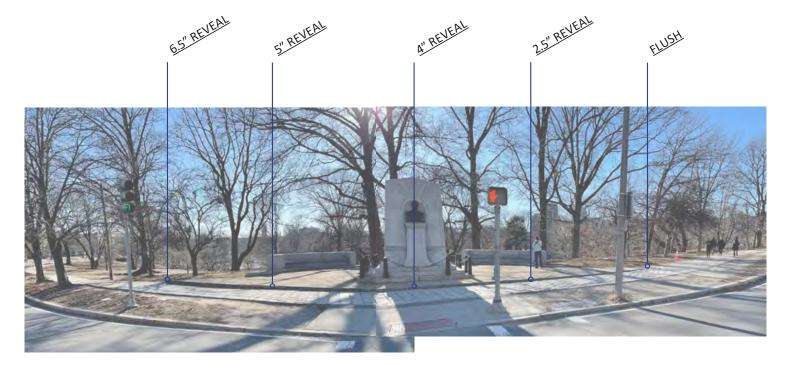
PARK DRIVE

III

BOYLSTON ST

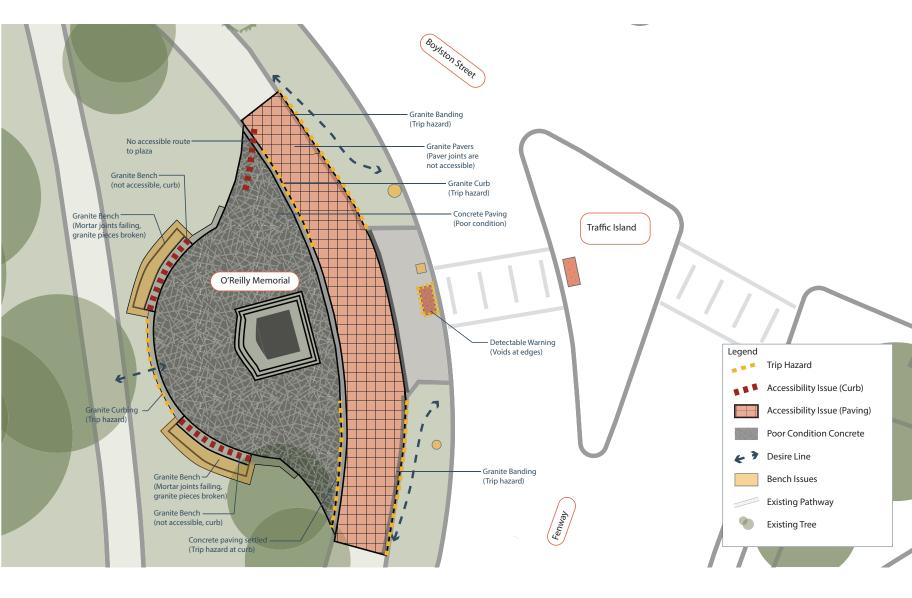


VICTORY GARDEN BOYLSTON ENTRANCE

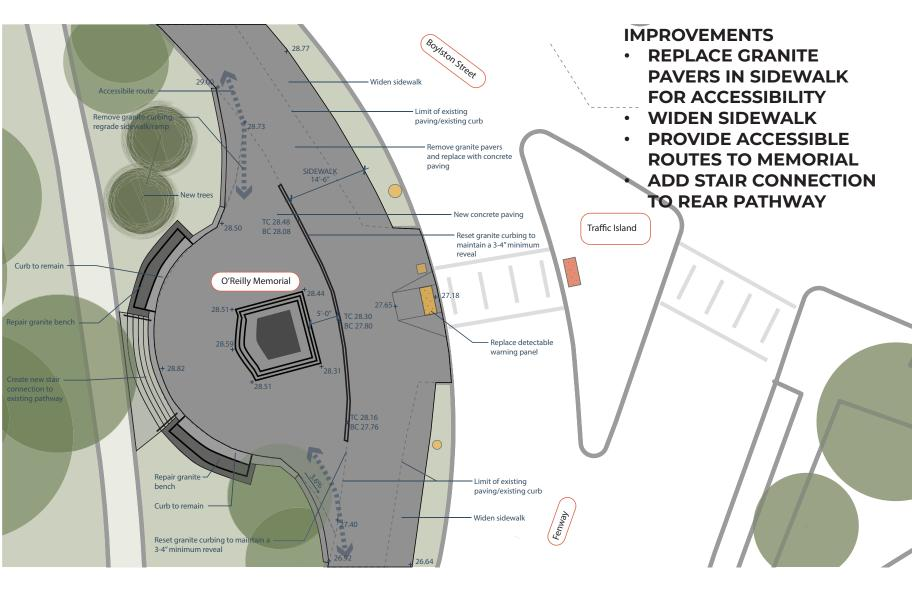




O'REILLY MEMORIAL - Existing Conditions



O'REILLY MEMORIAL - Existing Conditions



O'REILLY MEMORIAL











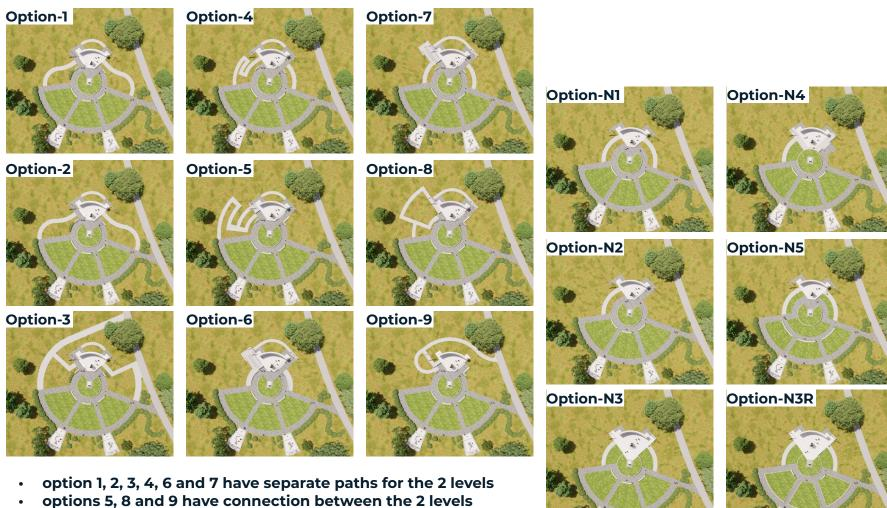






Improvements to Back Bay Fens Pathways Design Update Meeting

BACK BAY FENS - Existing Conditions War Memorial



option N1-5 all regrade to remove 1 or 2 levels

BACK BAY FENS -War Memorial

Accessibility Options



WAR MEMORIAL-OPTION 2



WAR MEMORIAL-OPTION 2



WAR MEMORIAL-OPTION N2R REV



WAR MEMORIAL-OPTION N2R REV



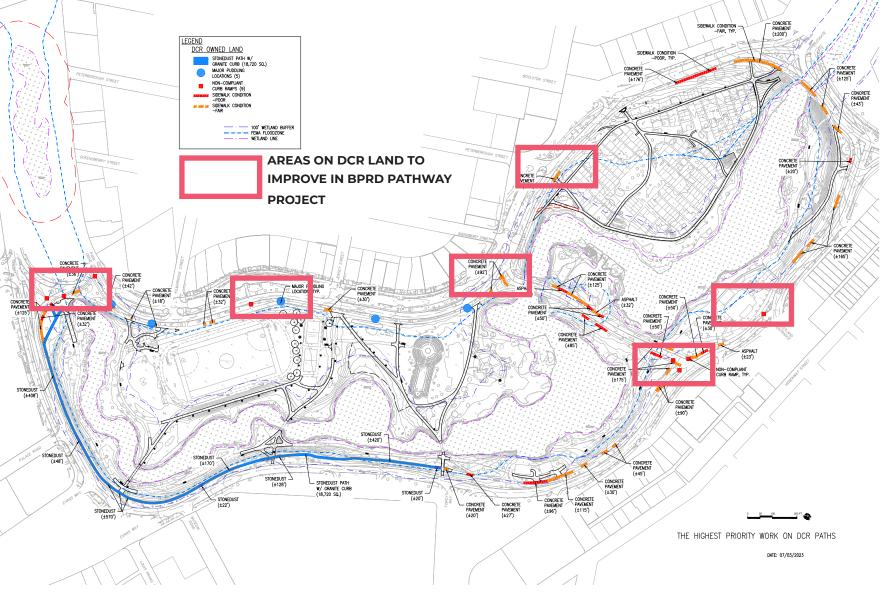
WAR MEMORIAL-OPTION 3NR



WAR MEMORIAL-OPTION 3NR



BACK BAY FENS -PATHWAY OWNERSHIP



HIGH PRIORITY PATHWAY SCOPE ON DCR LAND





PERMITTING/APPROVALS

EVANS WAY BRIDGE DESIGN

VISIT PROJECT WEBSITE

WEB LINK:

boston.gov/fens-pathways



Scan me with your



See the project website for future updates.



B

For questions, maintenance requests or concerns regarding any of our parks contact 311

> November 15, 2023 Boston Parks and Recreation

