# **McKinney Park**

Brighton, Boston, MA

### Community Meeting 3: August 9, 2016, 6:30pm Location: Columbkille School Library

Introductions : Cathy Baker-Eclipse, BPRD Project Manager Clara Batchelor, CBA Landscape Architects, LLC, Principal Megan Tomkins, CBA Landscape Architects, LLC, Principal Jessica Choi, CBA Landscape Architects, LLC, Designer

Project Schedule and Overview

**BPRD Design Principles** 

Meeting 1 & 2 Recap - Context, Existing Conditions, Site Analysis, 3 Options

Final Plan

**Community Input and Feedback** 

# **BPRD PARK DESIGN PRINCIPLES**

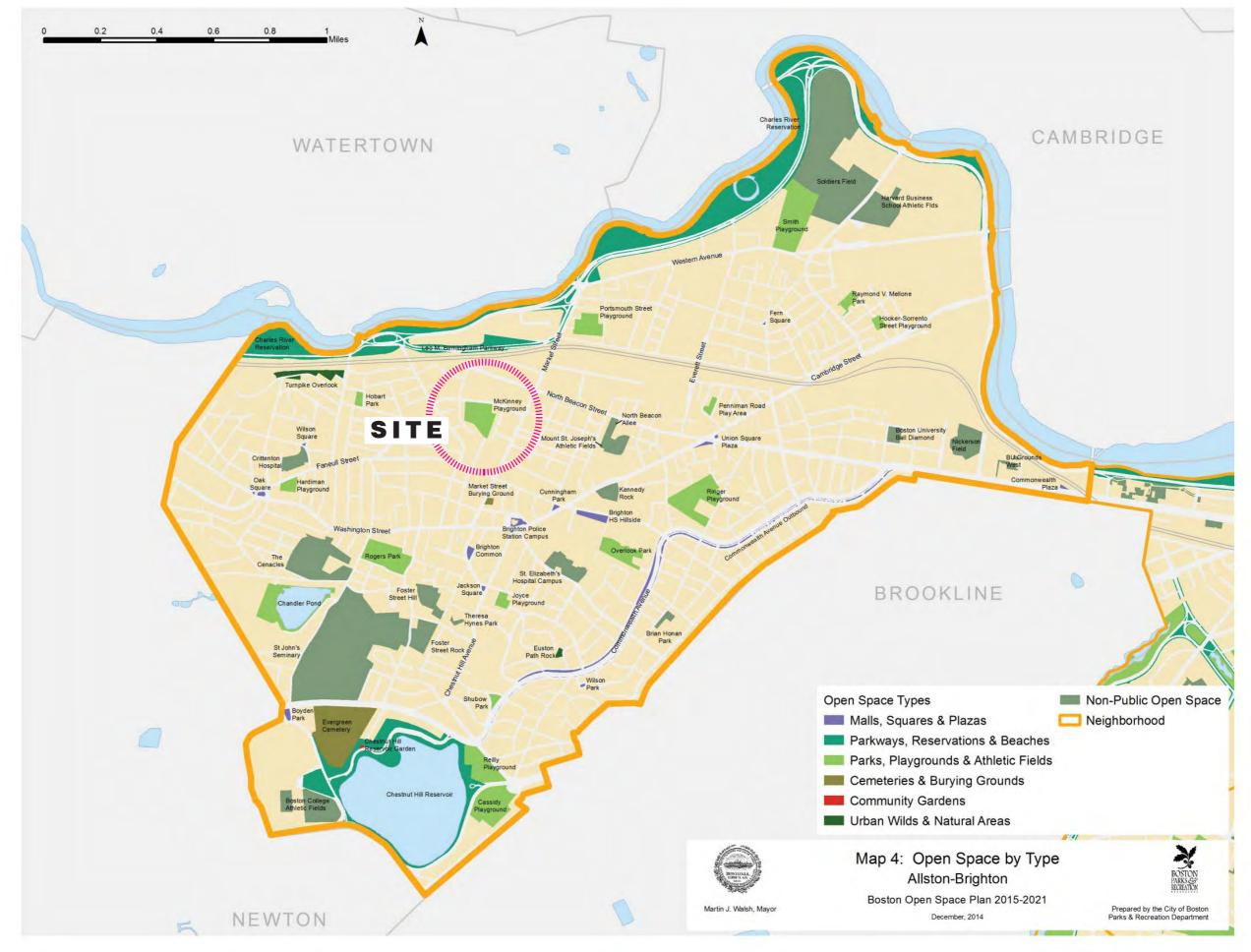
- Preserve and protect existing trees; expand tree canopy where feasible to increase shade (3.1b)
- Expand usable park area where feasible and appropriate; reclaim park lands that have been turned over to non-public park uses
- Improve universal access; incorporate inclusive design principals where appropriate (1.1e, 2.1c)
- Enhance park visibility
- Improve park access (this can be about ADA access, safe routes to parks, visible entries, adding entries, providing pedestrian access where we have previously only accomodated vehicles) (1.1e, 2.4 d)
- Preserve and enhance existing active recreation spaces (ballfields and courts take up a lot of space and they are valuable recreational assets)
- Design flexible, multi-functional park spaces that serve park users of all ages (1.1b)

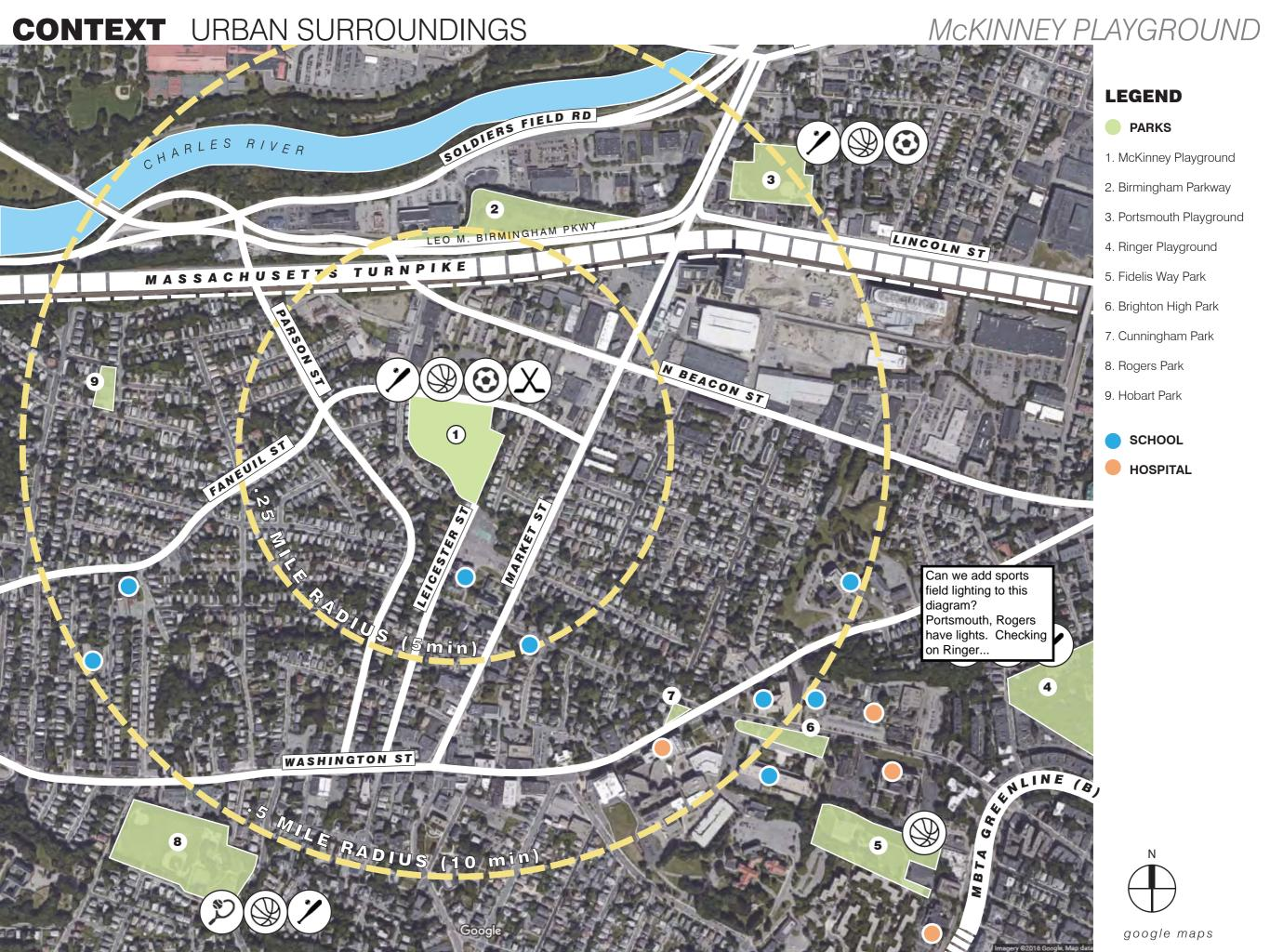
# **ADDITIONAL OUTWARD IMPACTS OF PARKS**

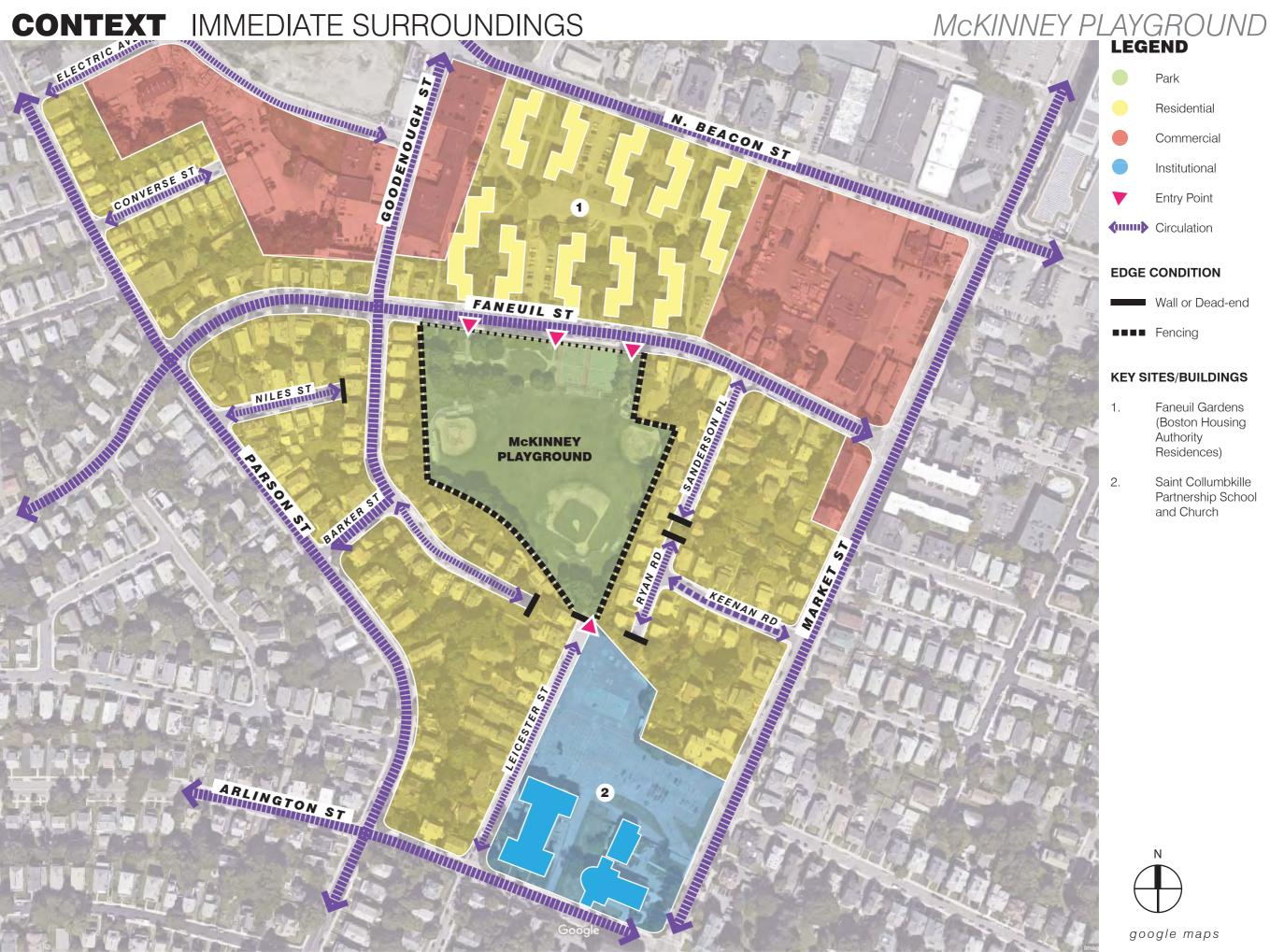
- Increase property values
- Reduce crime
- Provide spaces for physical activity, which has positive health impacts
- Provide mental health benefits and stress reduction
- Can host events and gatherings, which foster community

# CONTEXT

**CONTEXT** OPENS SPACES IN ALLSTON-BRIGHTON







google maps

**THE SITE** 



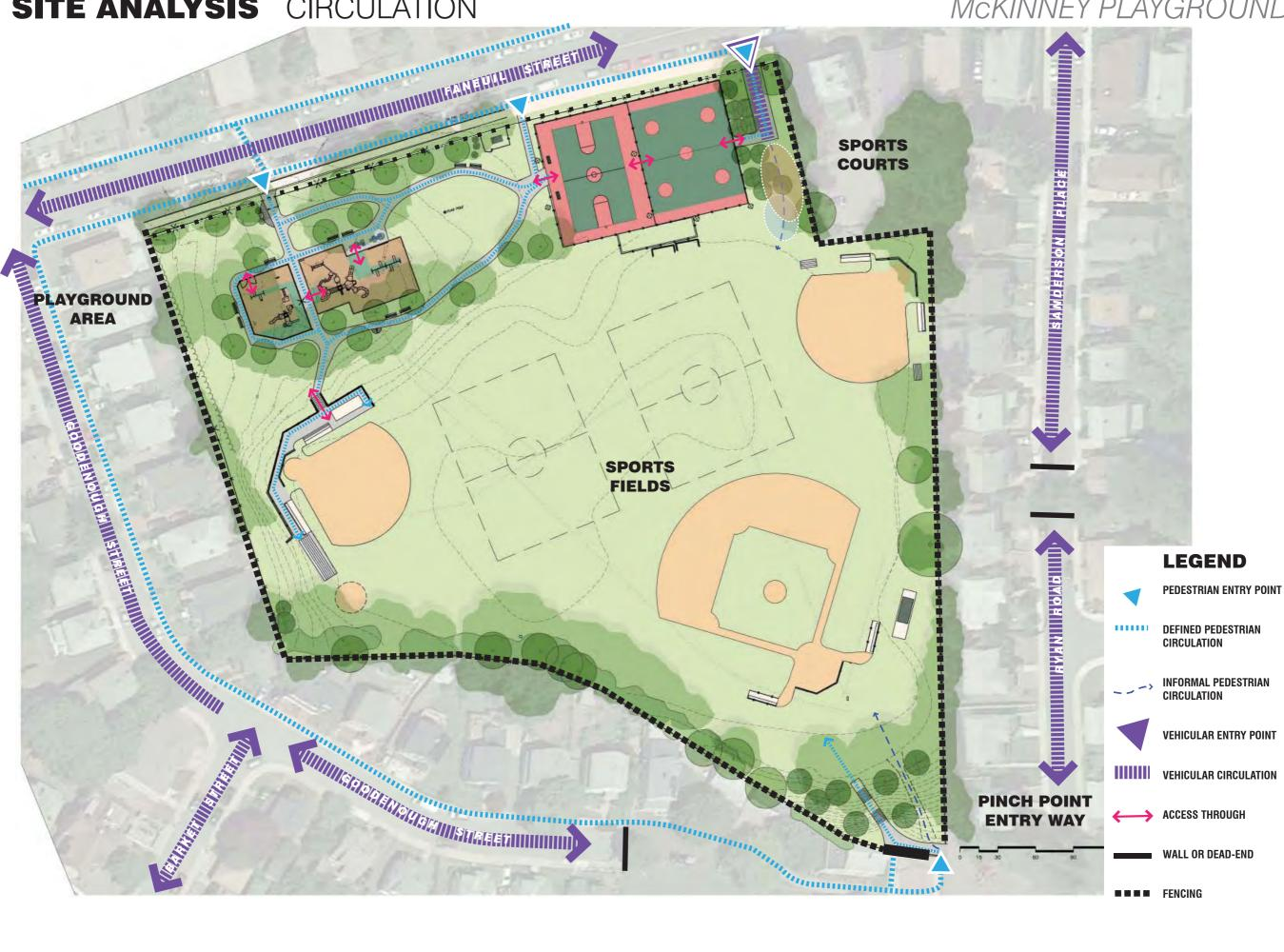
# SITE ANALYSIS







### SITE ANALYSIS CIRCULATION







#### SITE ANALYSIS PLAYGROUND AREA



### SITE ANALYSIS SPORTS COURTS



#### SITE ANALYSIS SPORTS FIELDS



#### **SITE ANALYSIS** SPORTS FIELDS



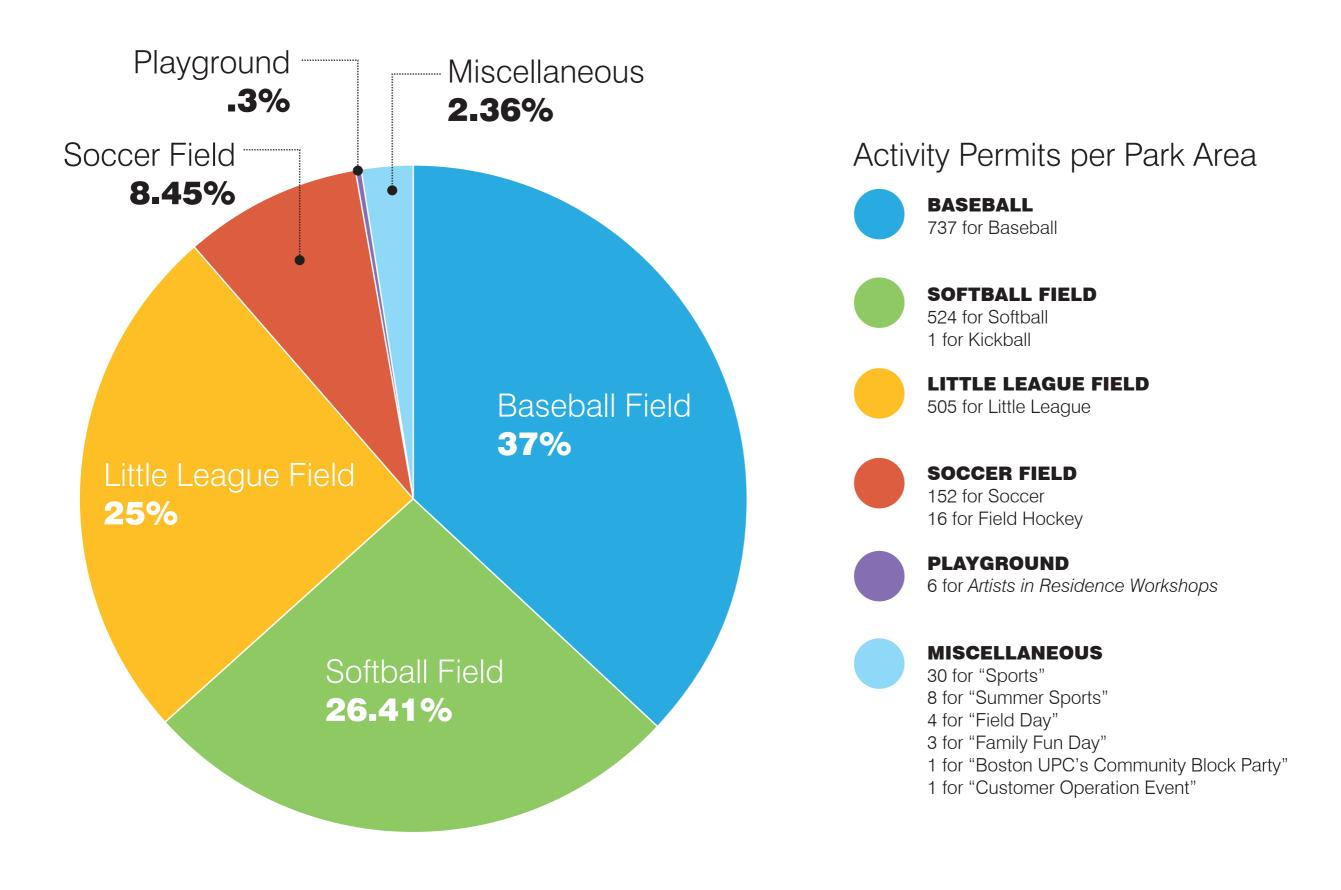
# SITE ANALYSIS SPORTS FIELDS



### SITE ANALYSIS SOUTHERN ENTRY "PINCH POINT"



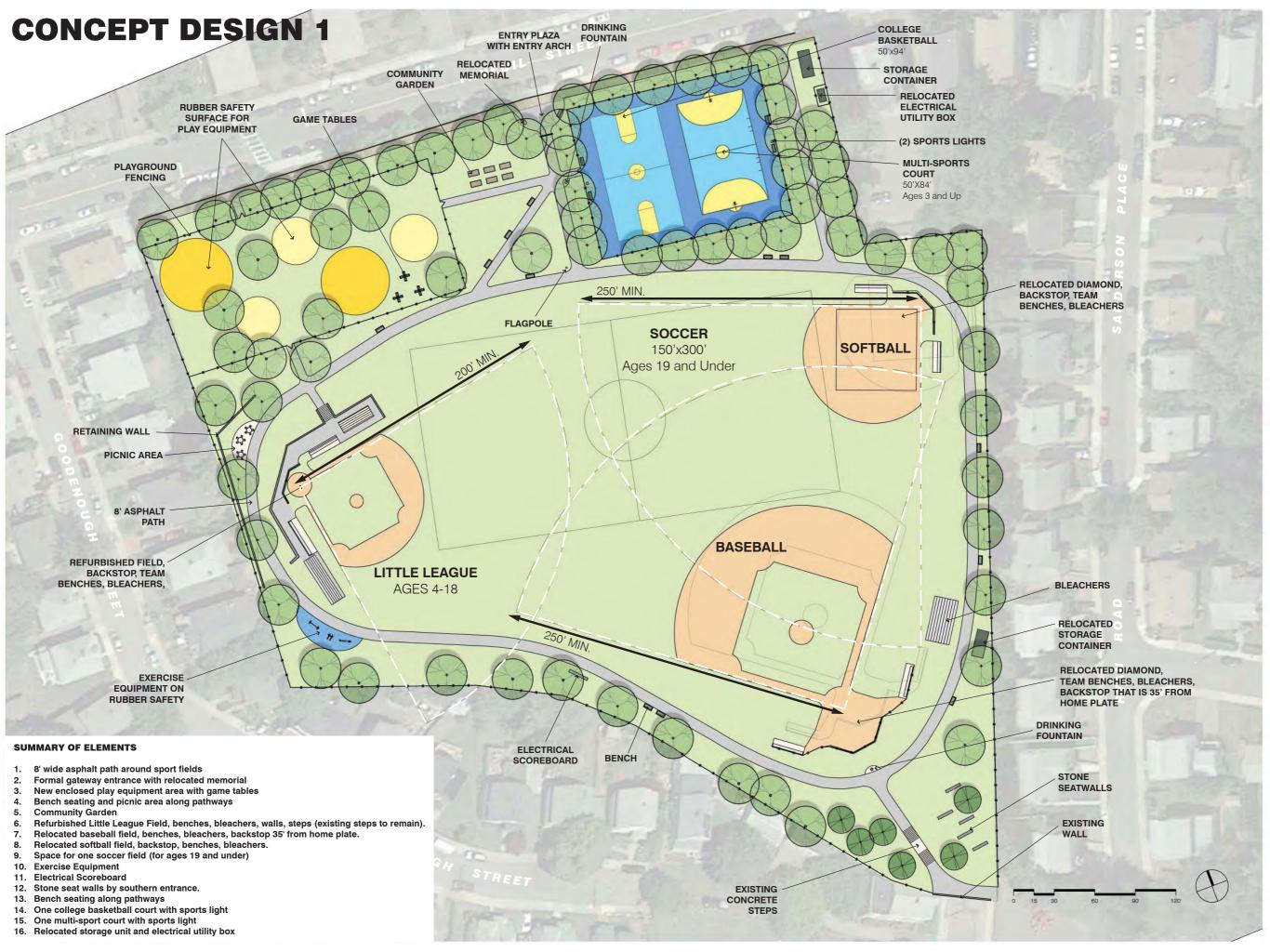
### SITE ANALYSIS - PARK USAGE (2013 - PRESENT)

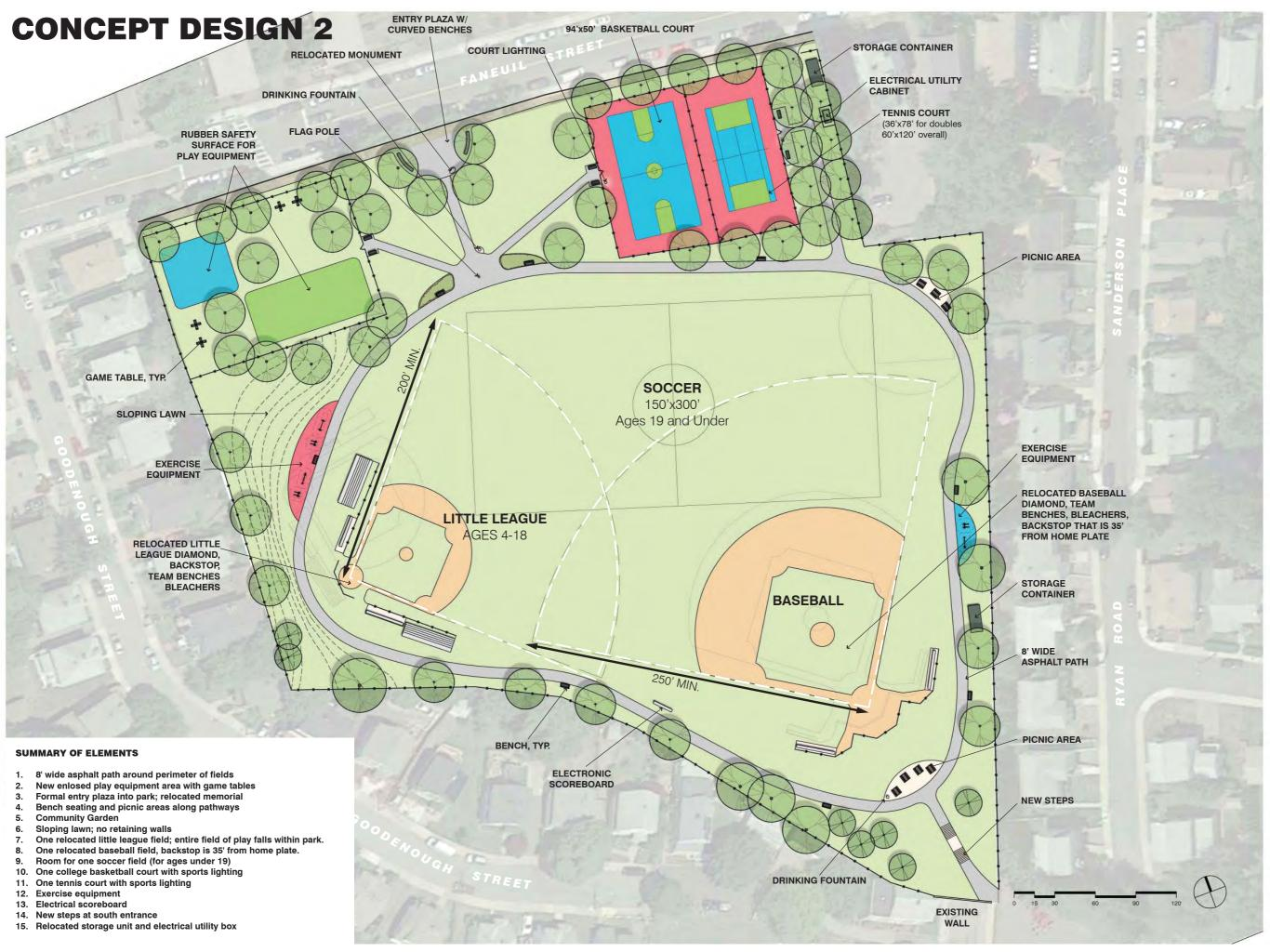


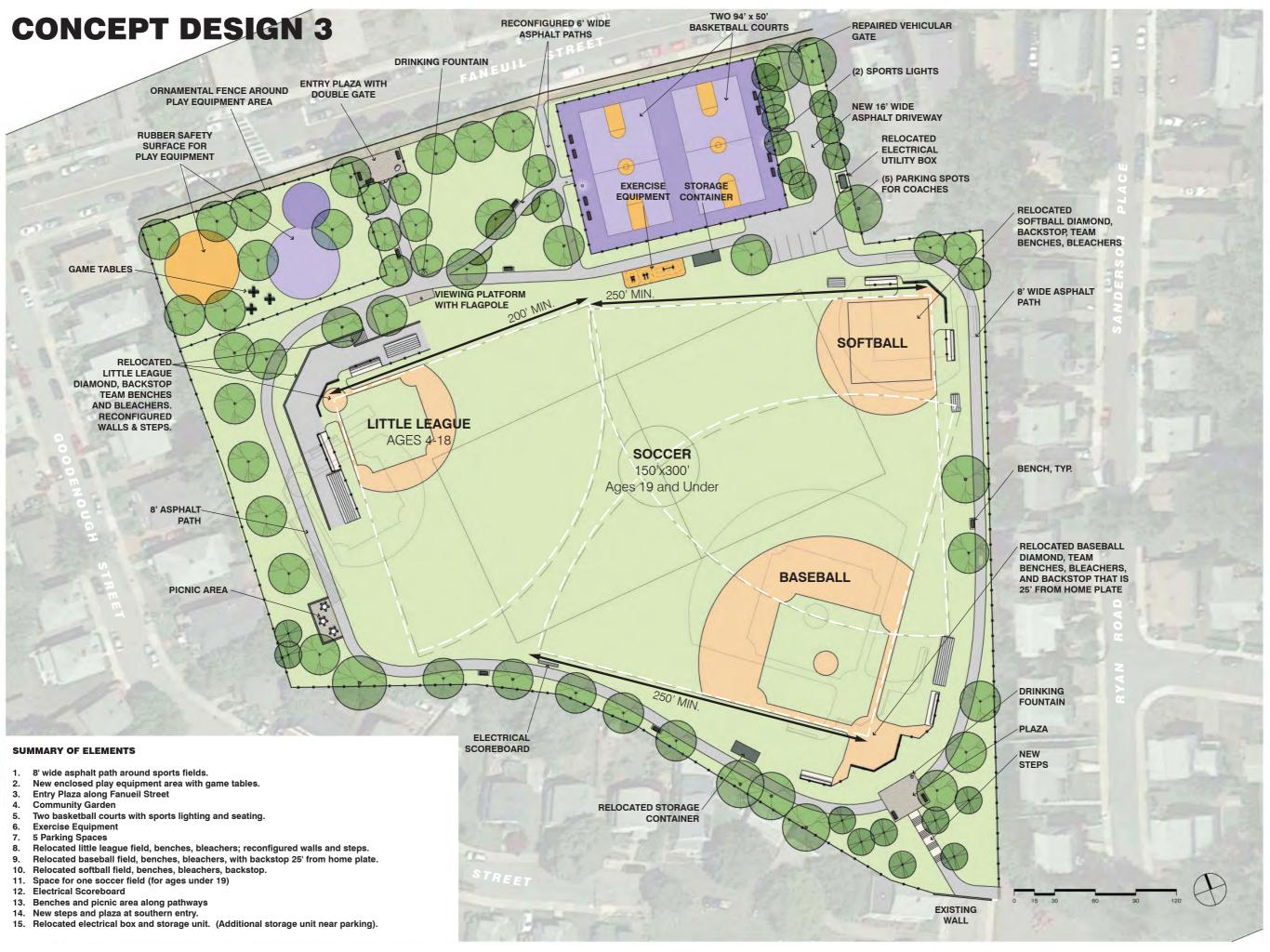
#### McKINNEY PLAYGROUND COMMUNITY DISCUSSION: MEETINGS 1 & 2 TAKEAWAYS/GOALS

- Provide Circulation (Perimeter Path) Around the Park.
- Provide Benches Along the Path (no Picnic Tables).
- Provide an Entry Plaza on Faneuil Street with Seating.
- Include a Flag Pole.
- Create a Passive Space for:
  - Chess Tables.
  - Multi-Purpose Tables/Picnic Tables.
  - Community Gardens.
- Provide Adult Exercise Equipment Along the Path.
- Provide a Basketball and Multi-Sport Court with Athletic Lights.
- Provide 3 Ball Fields (Little League, Baseball and Softball) that do not Overlap, and a Ages Under 19 Soccer Field.
- Could the Ball Fields Have Athletic Lighting? (BPRD to investigate)
- Could the Ball Fields be Artificial Turf? (BPRD to investigate)
- No Car Parking in the Park.
- Replace/Center the Monumental Concrete Steps into the Park from Leicester Street.

# REVIEW OF MEETING 2 DESIGN OPTIONS







# FINAL MASTER PLAN DESIGN

#### **FINAL MASTER PLAN DESIGN**





# **COMMUNITY FEEDBACK**