



PUBLIC MEETING







PROJECT TIMELINE

- June 30, 2016
- October 26, 2016
- February 28, 2017
- May 18, 2017
 - Underpass Plan Announced
- November 15, 2017
 - Urban Design
- Next Meeting Workshop
 - See questionnaire

Design Effort:

Preliminary Design

June 2018

Final Design

July 2020

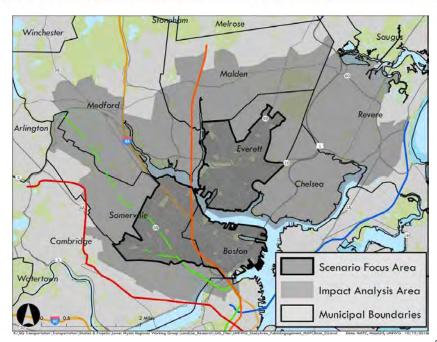
Advertise Construction

August 2020



ONGOING EFFORTS

- LOWER MYSTIC REGIONAL WORKING GROUP
 - Alternatives Study
 - Boston, Somerville, Everett
- RESILIENCY
 - Main Street
- MBTA FOCUS40
 - Sullivan Square Station
- MassPort Railroad Crossing
- Wynn Interim Work

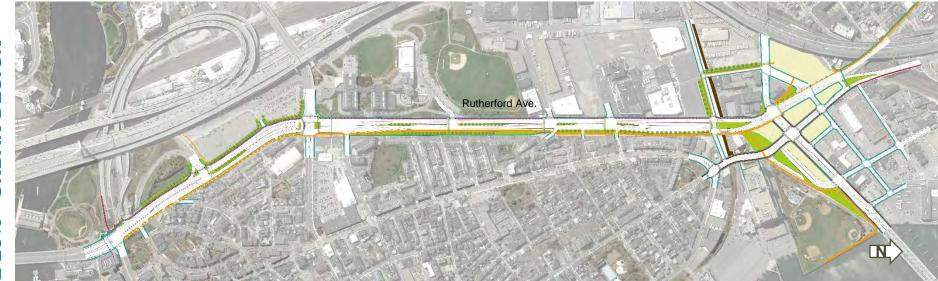






PROJECT GOALS - 2009 & NOW

- Improve pedestrian connections / safety to MBTA
 Transit Stations and community
 - Decrease traffic congestion
 - Provide bicycle connections
 - Protect Main Street from cut-through traffic
 - Create public/open space
- Provide opportunities for appropriate development



Consultant Team:



TETRA TECH



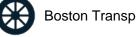
Urban Design

HARRIMAN



Brown, Richardson + Rowe, Inc. Landscape Architects and Planners





Boston Transportation Department



PRESENTATION CONTENTS

Urban Design Context

- Urban design goals and precedents
- Existing conditions and opportunities
- Engineering control points
- Opportunities for refinements

City Square to Sullivan Square

Comments and discussion

Sullivan Square

Comments and discussion

URBAN DESIGN CONTEXT URBAN DESIGN GOALS AND PRECEDENTS

2010 Rutherford Avenue/ Sullivan Square Design Project

- Enhance pedestrian and bike connections along and across the corridor
- Provide a continuous, linear park-edge along the existing neighborhood
- Provide a linear landscape of street trees to create a pleasant "boulevard"
- Support redevelopment opportunities consistent with neighborhood goals



URBAN DESIGN CONTEXT URBAN DESIGN GOALS AND PRECEDENTS

2010 Rutherford Avenue/ Sullivan Square Design Project


Opportunity to transform the design character of the corridor



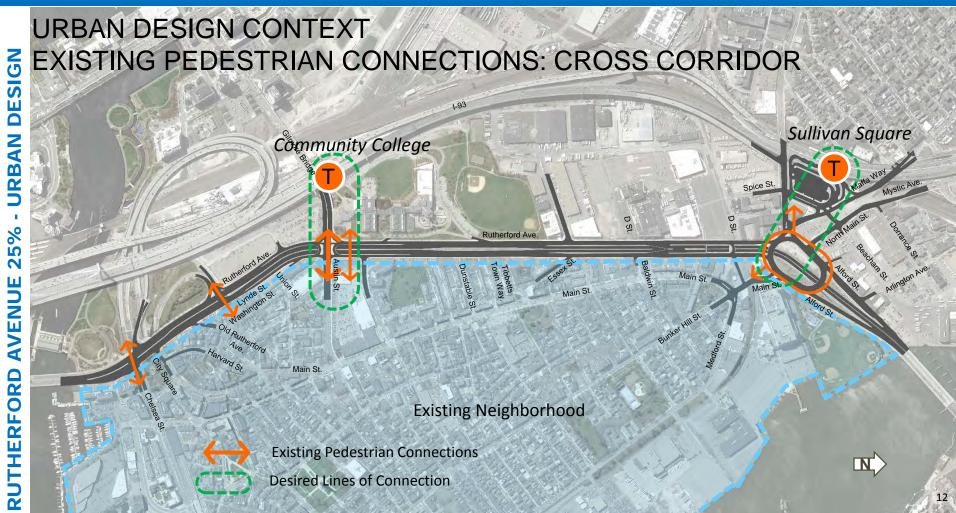
URBAN DESIGN CONTEXT URBAN DESIGN GOALS AND PRECEDENTS

2013 Land Disposition Study

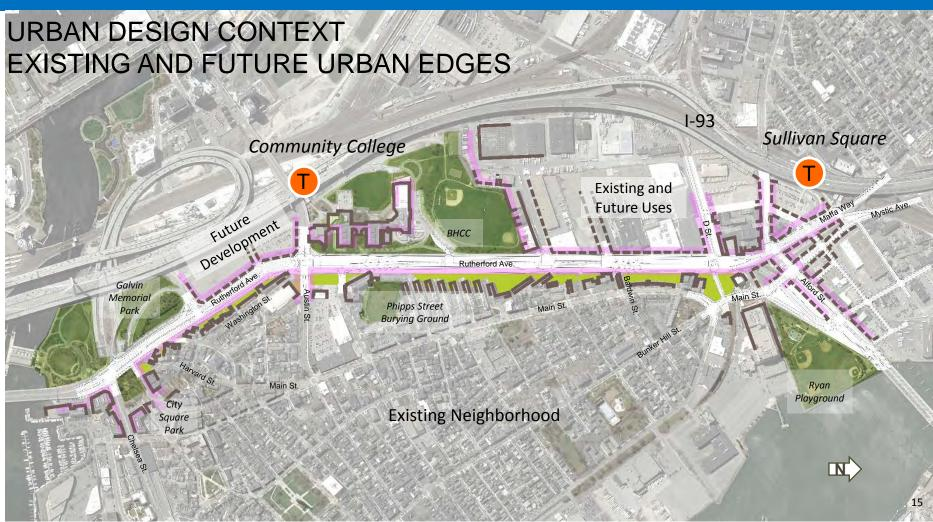
- Mixed-use Transit Oriented Development (TOD)
- Pedestrian-oriented uses along walking route
- Small linked open spaces
- Large central open space

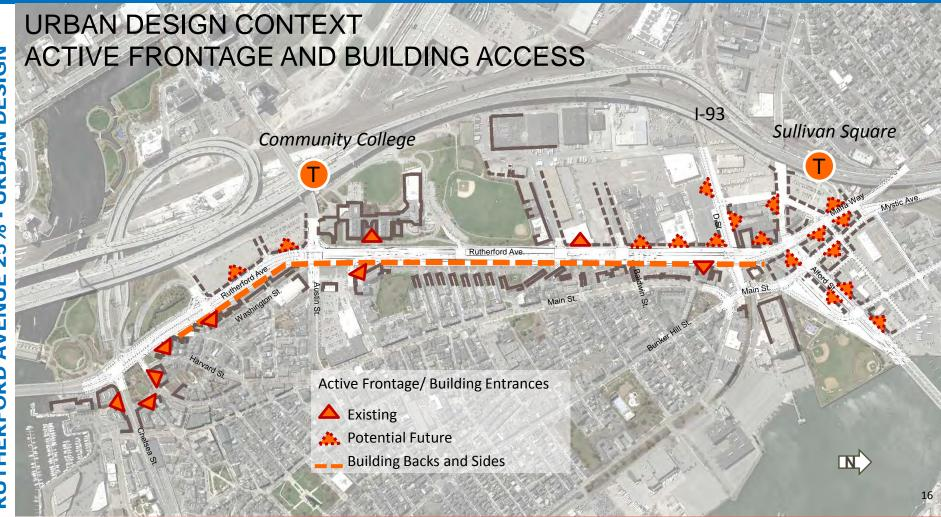


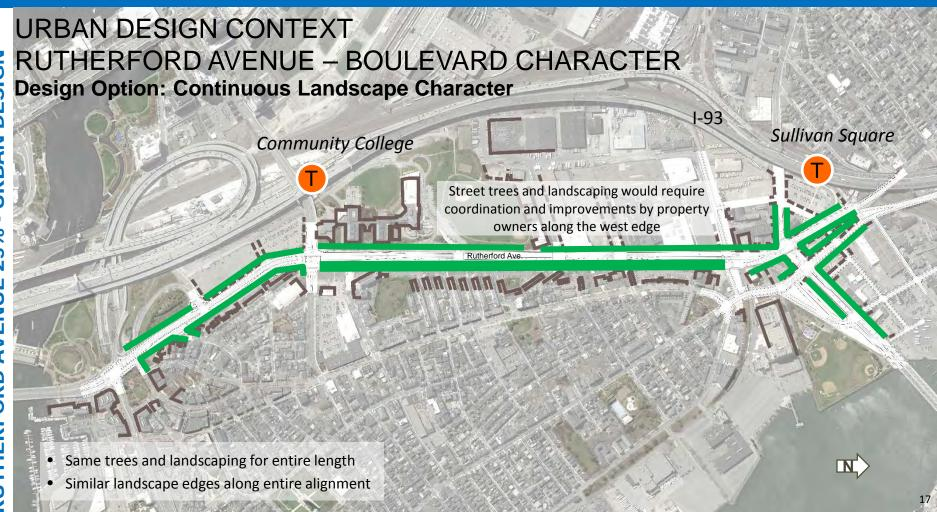
L**1**

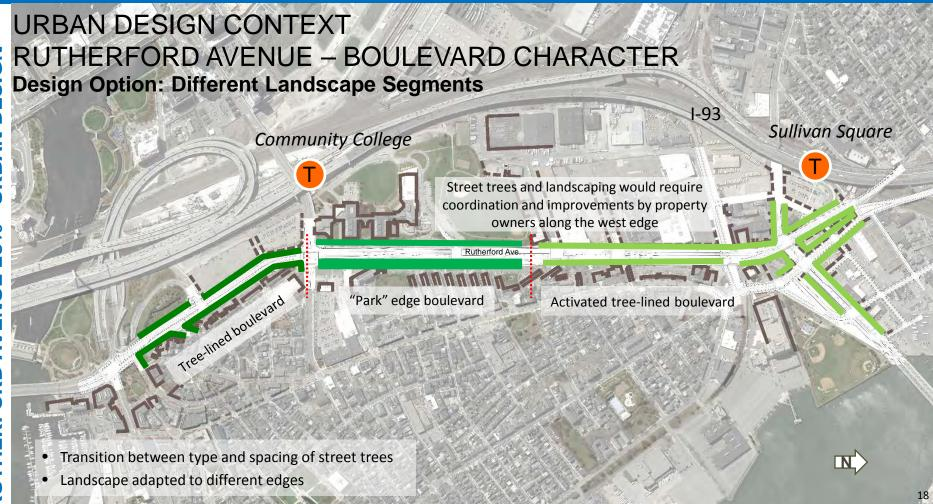




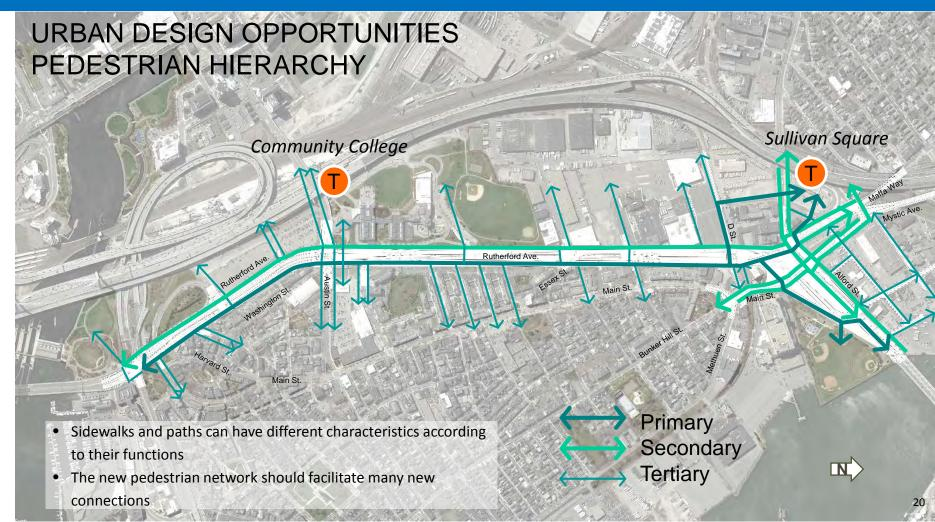


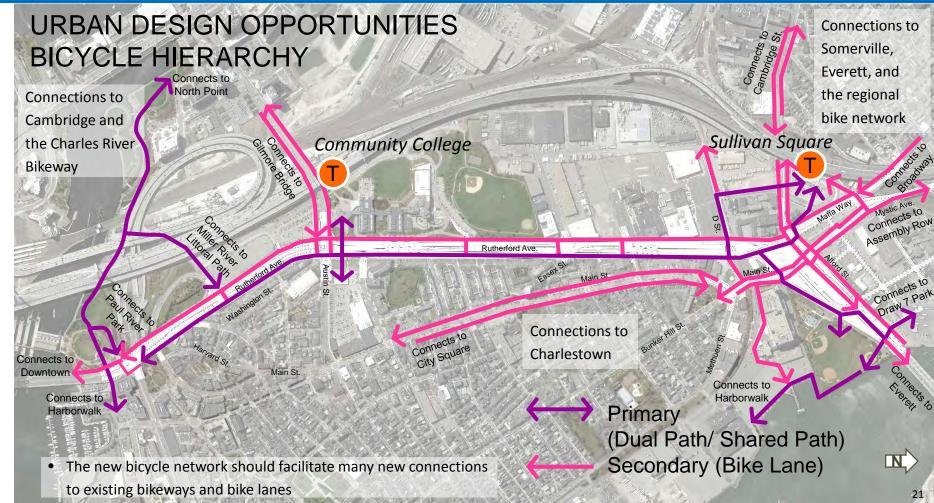












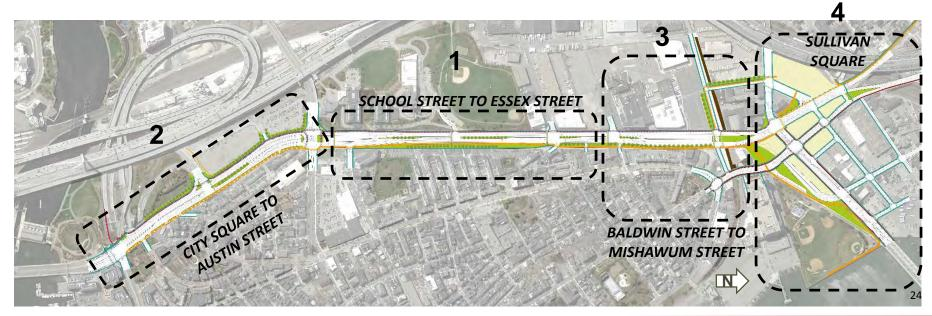




OPPORTUNITIES FOR REFINEMENTS

Different Segment Conditions

- City Square to Austin Street (Dual Path or Shared Path?)
- School Street to Essex Street (Pocket Parks? Playgrounds?)
- Baldwin Street to Mishawum Street/ D Street (Dual Path Extension?)
- Sullivan Square (Dual Path Layout Options)

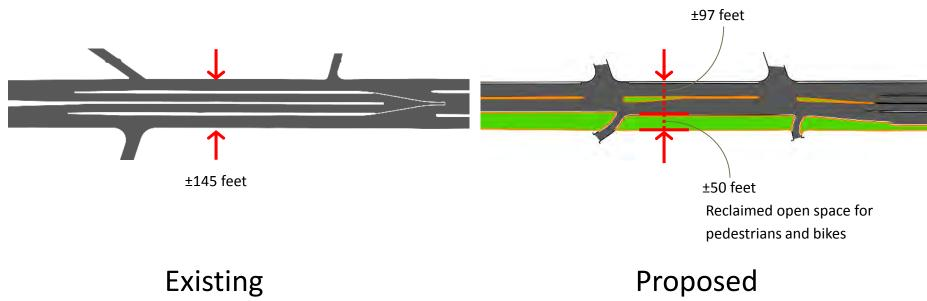


OPPORTUNITIES FOR REFINEMENTS

1. School Street to Essex Street



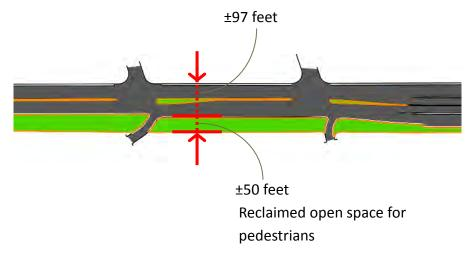
SCHOOL STREET TO ESSEX STREET RECLAIMING SPACE FOR PEDESTRIANS AND BIKES



RECLAIMING THE SPACE FOR PEDESTRIANS AND BIKES

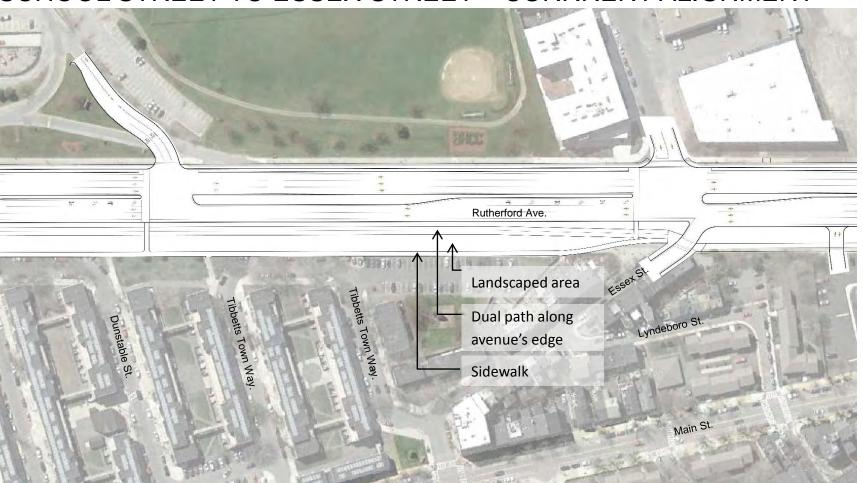


- The available width for landscaping and paths is similar to Boston's Southwest Corridor
- The corridor design can provide opportunities for different types of future landscapes and places along this edge

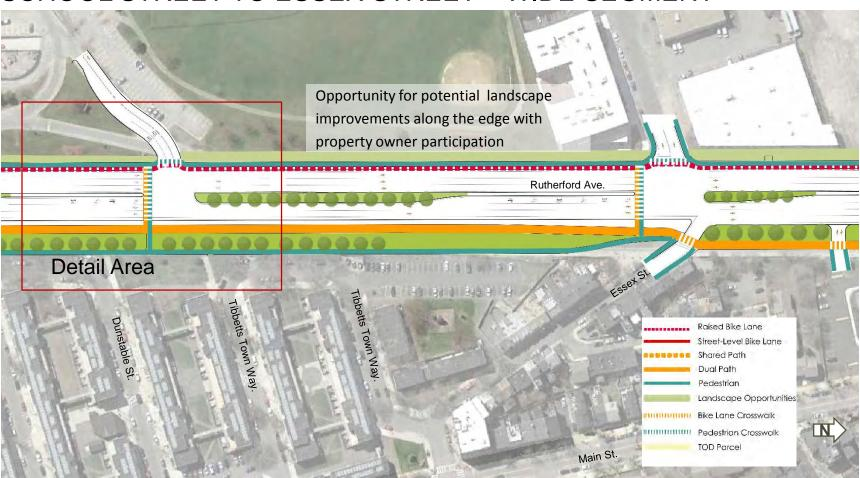


Proposed

SCHOOL STREET TO ESSEX STREET - CURRRENT ALIGNMENT

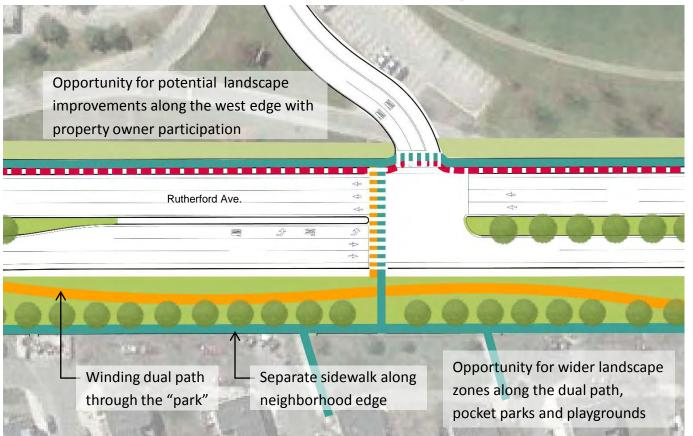


SCHOOL STREET TO ESSEX STREET - WIDE SEGMENT



SCHOOL STREET TO ESSEX STREET – DETAIL AREA

Illustrative Option for Path, Sidewalk and Landscaping



SCHOOL STREET TO ESSEX STREET - DESIGN OPPORTUNITIES

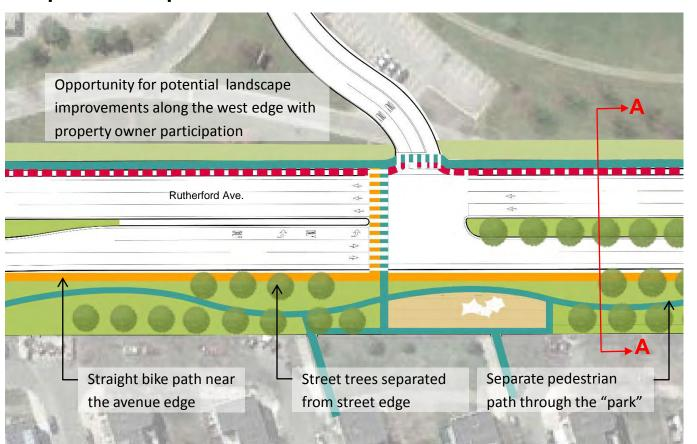


Opportunity for wider landscape zones along the dual path (Melnea Cass Boulevard)

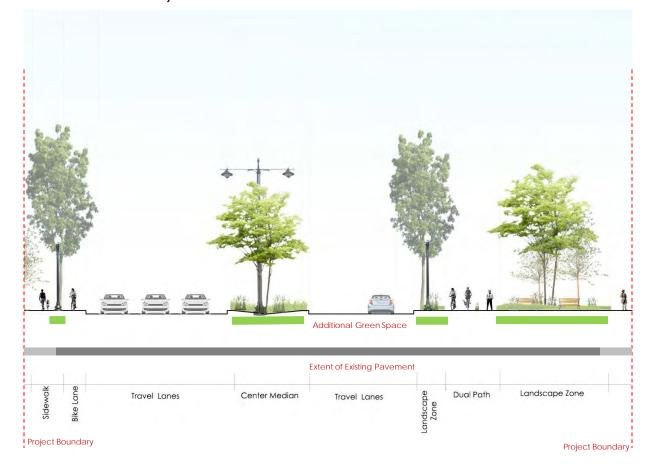


Opportunity for pocket parks and playgrounds (Boston neighborhood)

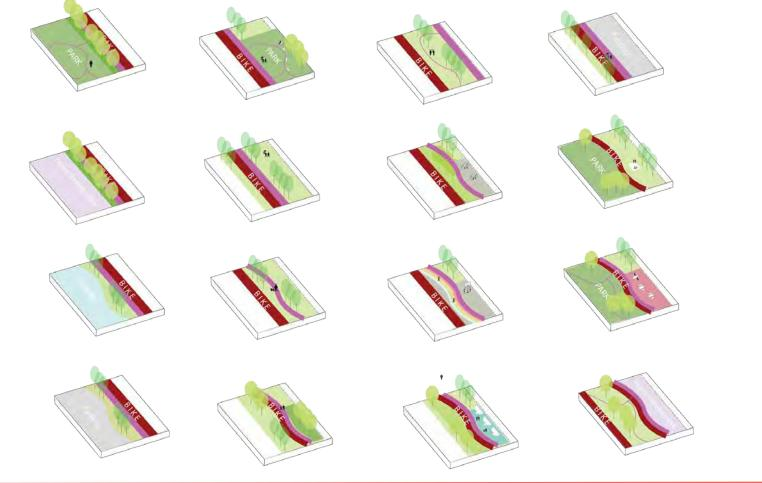
SCHOOL STREET TO ESSEX STREET – DETAIL AREA OPTION Illustrative Option for Separate Bike and Pedestrian Paths



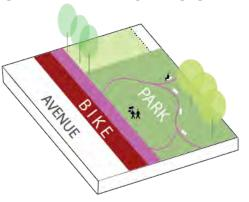
BOULEVARD SECTION A-A, ILLUSTRATING LINEAR PARK OPPORTUNITY



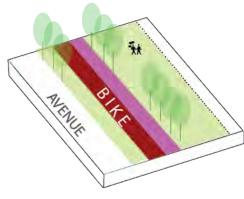
SCHOOL STREET TO ESSEX STREET – LINEAR PARK TYPOLOGIES



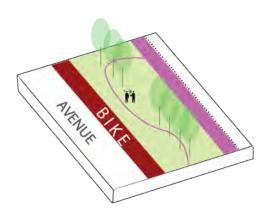
SCHOOL STREET TO ESSEX STREET - LINEAR PARK TYPOLOGIES



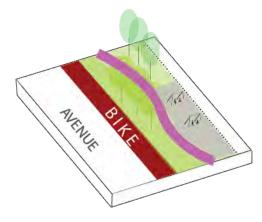
Wide Landscape/ Park



Dual Path in a Boulevard Landscape



Landscape Between Paths



Park with Middle Path



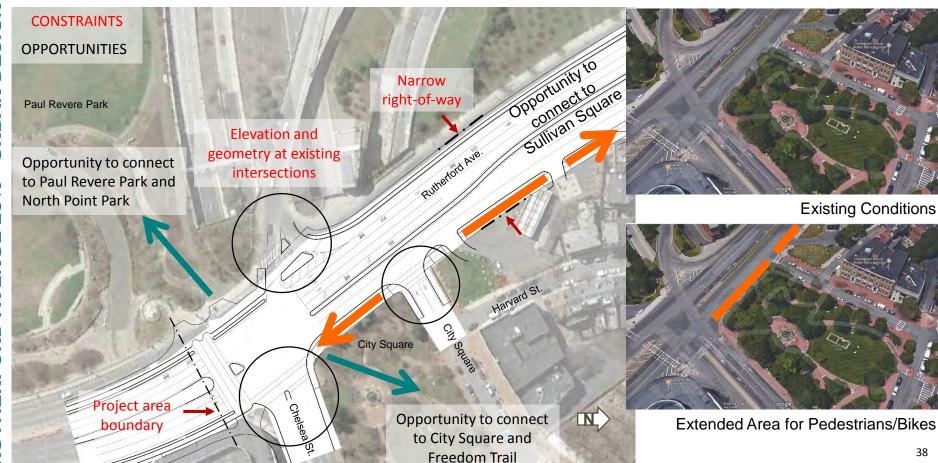
OPPORTUNITIES FOR REFINEMENTS

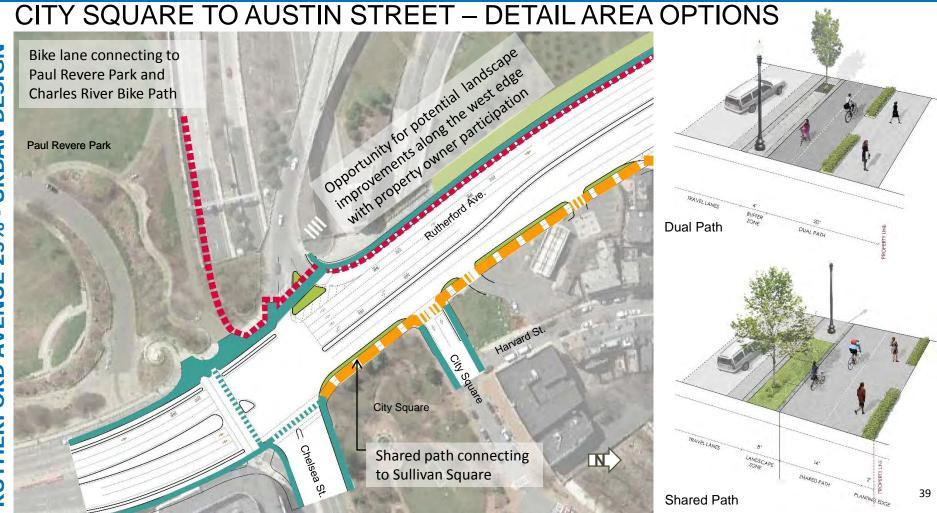


CITY SQUARE TO AUSTIN STREET - NARROW SEGMENT



CITY SQUARE TO AUSTIN STREET - DETAIL AREA






CITY SQUARE TO AUSTIN STREET - DUAL PATH OR SHARED PATH?



BIKE PATH EXAMPLES




Dual Path (Western Avenue, Cambridge)



Shared Path (Indianapolis Cultural Trail)
Source: Indyculturaltrail.org

BIKE PATH EXAMPLES

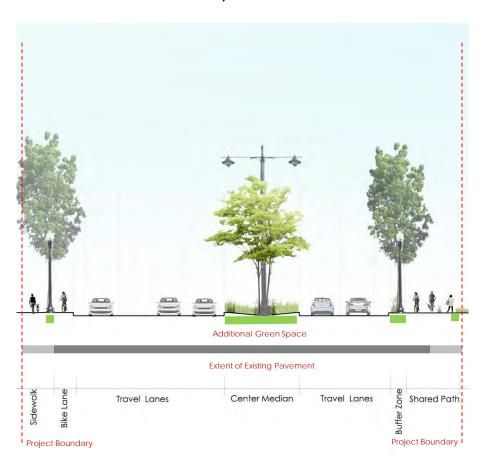


Lance Armstrong Path (Austin, Texas)
Photo Credit: Adam Coppola Photography

CITY SQUARE TO AUSTIN STREET - NARROW SEGMENT



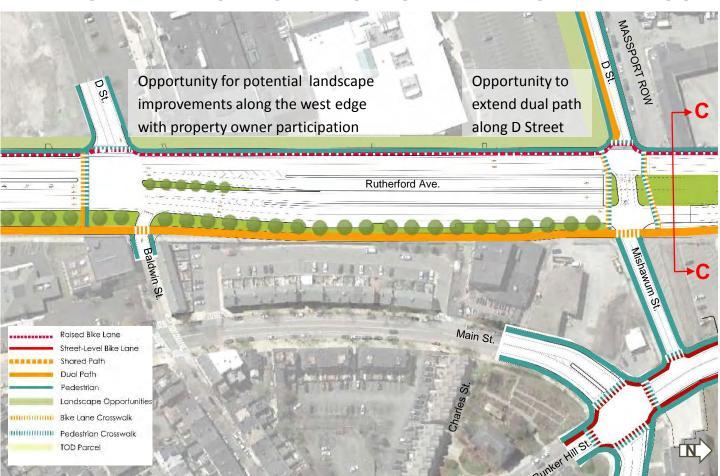
BOULEVARD SECTION B-B, ILLUSTRATING CENTER MEDIAN



3. Baldwin Street to Mishawum Street/ D Street



BALDWIN STREET TO MISHAWUM STREET – UNDERPASS



BOULEVARD SECTION C-C, ILLUSTRATING DECK OVER UNDERPASS



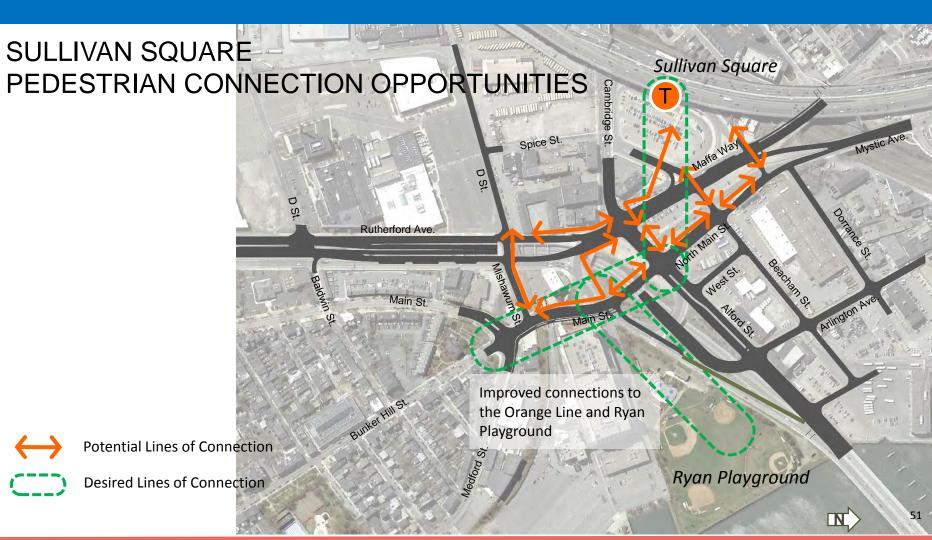


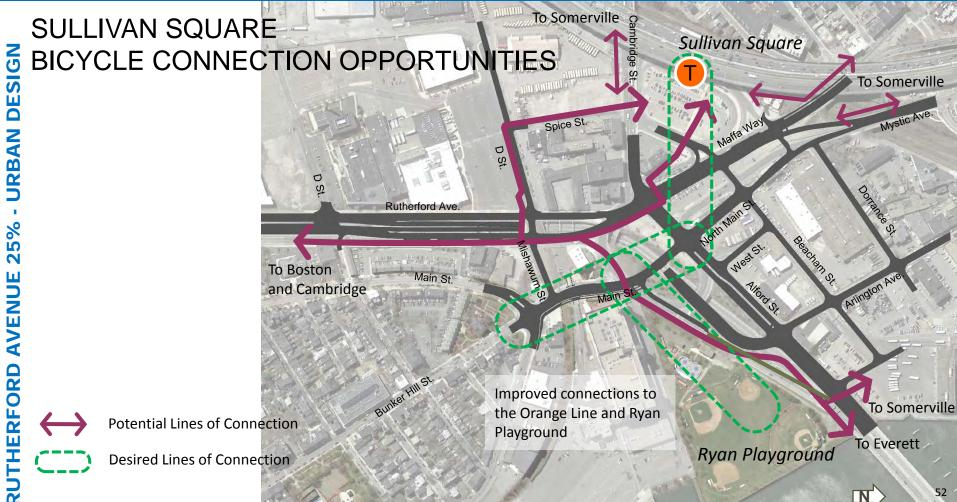
We would like to get your input



4. Sullivan Square

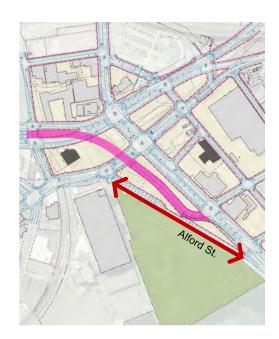




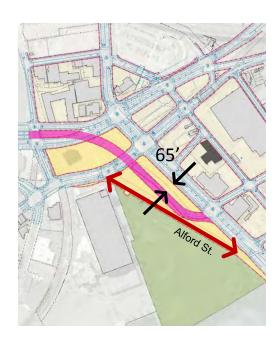


SULLIVAN SQUARE **ENGINEERING CONTROL POINTS** Sullivan Square Mystic Ave. Spice St. Control point/ Constraint Create developable parcels to activate the Alford St. Rutherford Ave. frontage 5 Ramp down to underpass Main St. Ramp alignment flexibility Control point/ within engineering limits Constraint

SULLIVAN SQUARE OPPORTUNITIES ACTIVATING THE ALFORD ST. EDGE



Previous underpass alignment and Main Street/Alford Street through connector



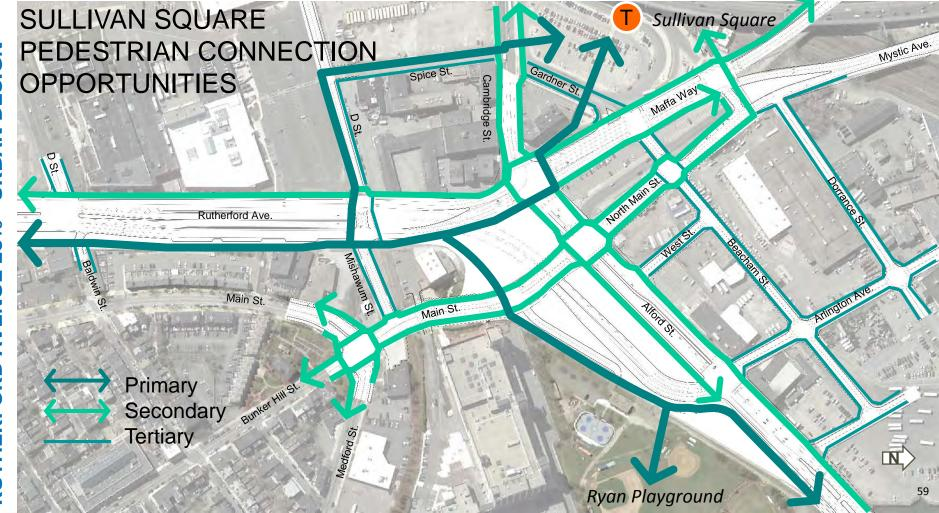
Realigning the underpass ramp creates an opportunity for development of narrow buildings along Alford St.



Eliminating the Alford Street through connector expands Ryan Playground, creates an opportunity for new access and additional open space







We would like to get your input







RUTHERFORD AVE/ SULLIVAN SQUARE DESIGN PROJECT

PUBLIC MEETING