Curtis Hall

Community Center

Jamaica Pond

Arnold

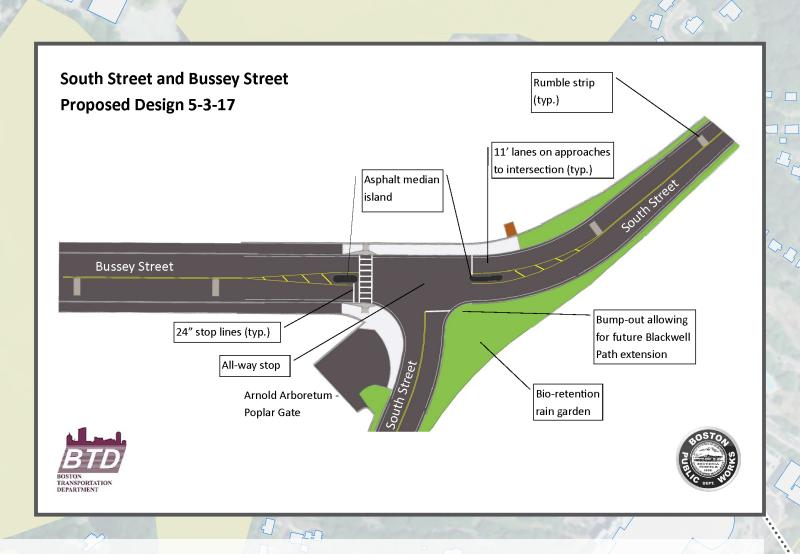
Arboretum

in the Arboretum


Existing Blackwell Path



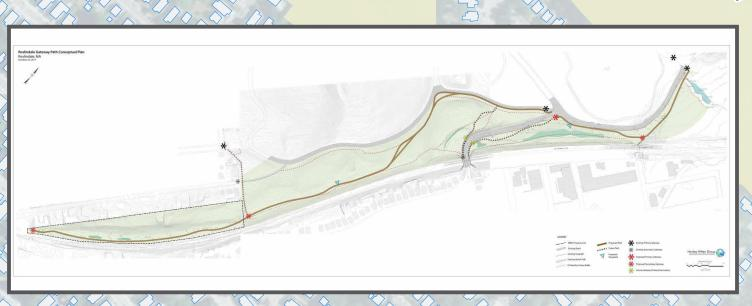
The new Casey Arborway connects the Blackwell Path to the Southwest Corridor at Forest Hills Station.



City of Boston traffic calming and rain garden at South St and Bussey St.



City of Boston repairing stone wall on South St (above), next to proposed path in the Arboretum (concept shown below; Image credit: Horsley Witten Group).



Roslindale

Off-street connection to Roslindale Village

Commuter Rail

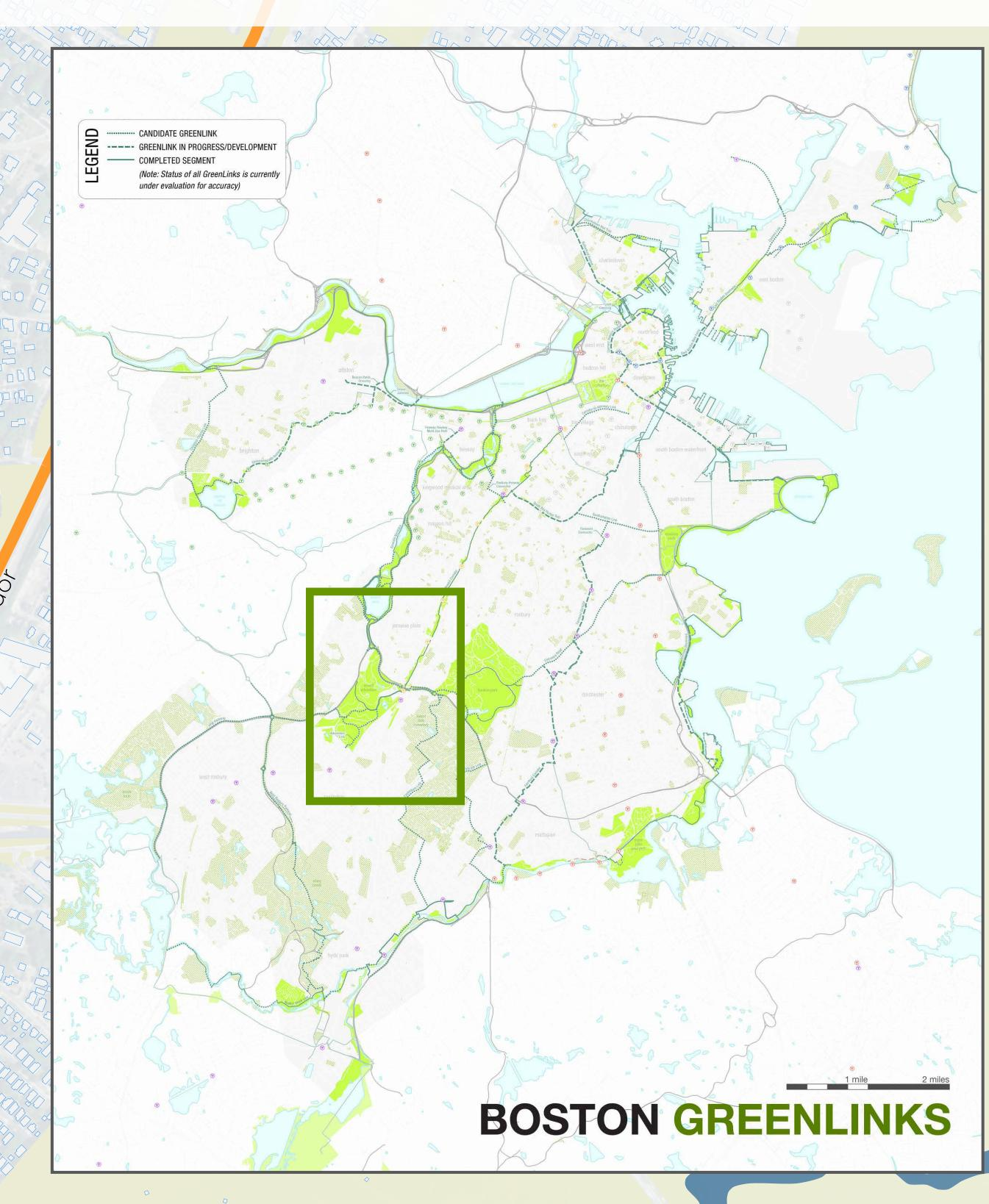
Station

New path along MBTA right of way.

Roslindale Community Center

## What is a "Green Link"?

Green Links are missing bike and pedestrian connections that, when completed, will create a seamless network of greenway paths called the "Emerald Network." Green Links include off-road paths, protected bike lanes, safer road crossings, and low-traffic streets also known as "neighborways".



The Arboretum/Roslindale Gateway Path is a proposed Green Link that extends from the Southwest Corridor at Forest Hills Station to Roslindale Village, via the Casey Arborway and the Arnold Arboretum.

Forest Hills Cemetary

Forest Hills

Arboretum Rd

connection


Archdale-Menino

Community Center

hour bus lane

Better Bus service:

Washington St peak



View of proposed connection to Gateway Path at the Roslindale Village Station.

(Image Credit: Halvorson Design Partnership/WalkUP Roslindale)



boston.gov/transportation/boston-green-links app01.cityofboston.gov/GreenLinks/

