21 WORMWOOD STREET TRASH / RECYCLING ROOM ACCESS UPGRADE

THE FORT POINT CHANNEL LANDMARK DISTRICT



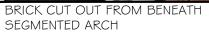


AERIAL VIEW




REAR OF 21 WORMWOOD STREET - VIEW FROM BINFORD STREET













BARKAN B.T. EMERSON

21 WORMWOOD STREET

EXISTING CONDITIONS PHOTOGRAPHS

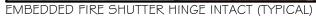
October 11, 2018

TRASH/RECYCLING ROOM ACCESS UPGRADE



EMBEDDED FIRE SHUTTER HINGE CUT OFF

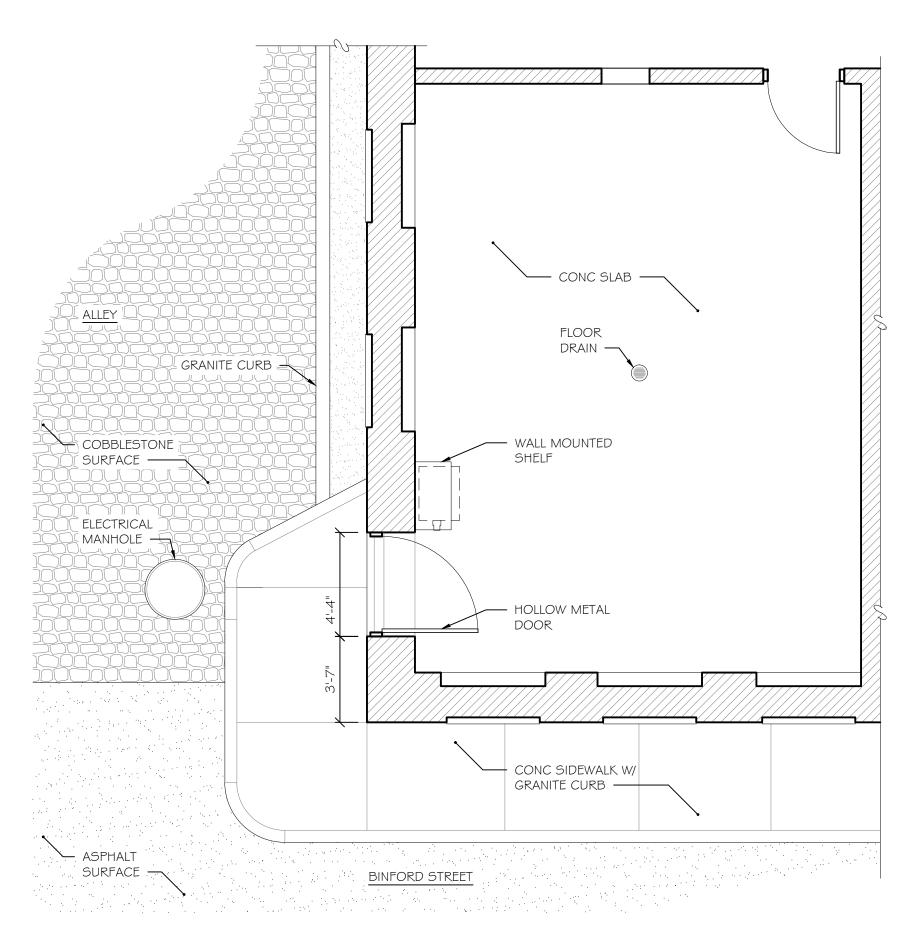




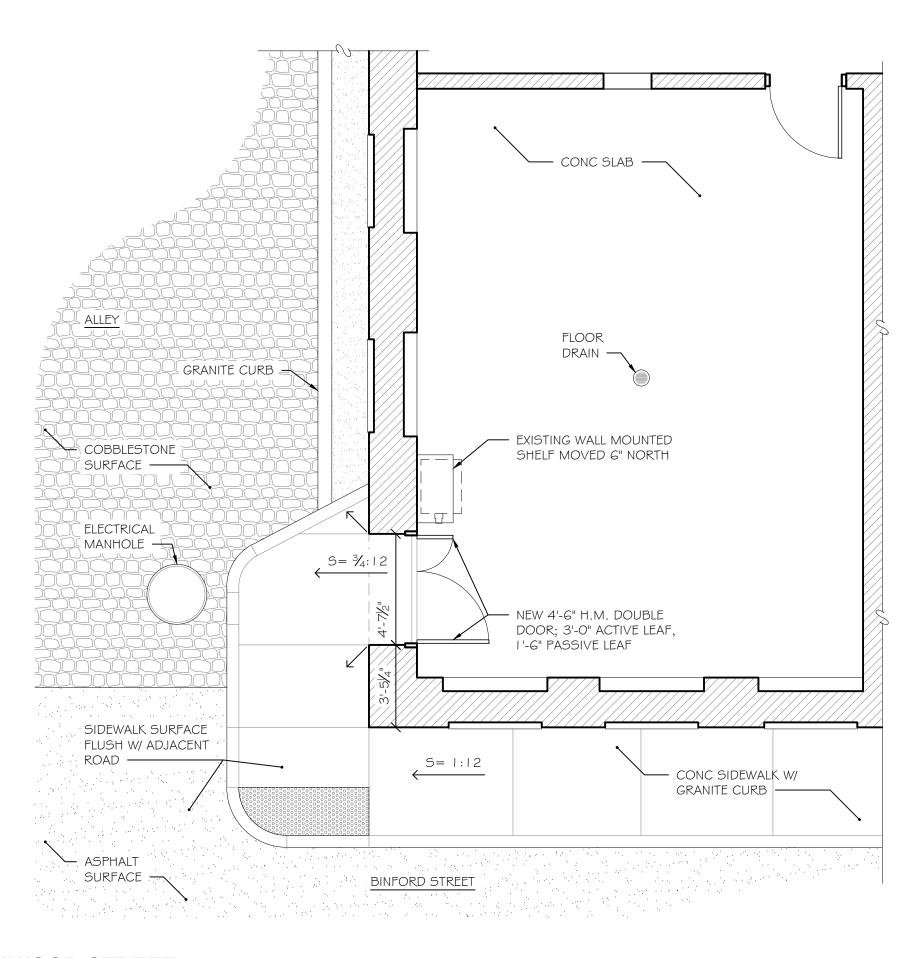










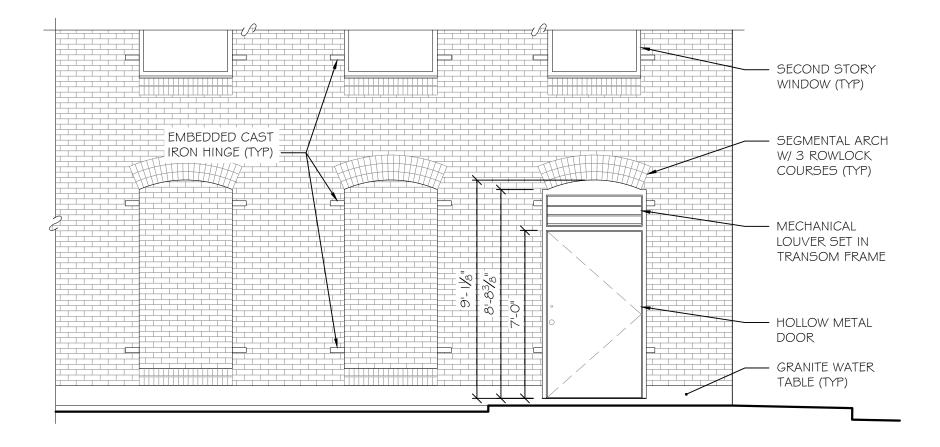




21 WORMWOOD STREET

October 11, 2018

PROPOSED PLAN

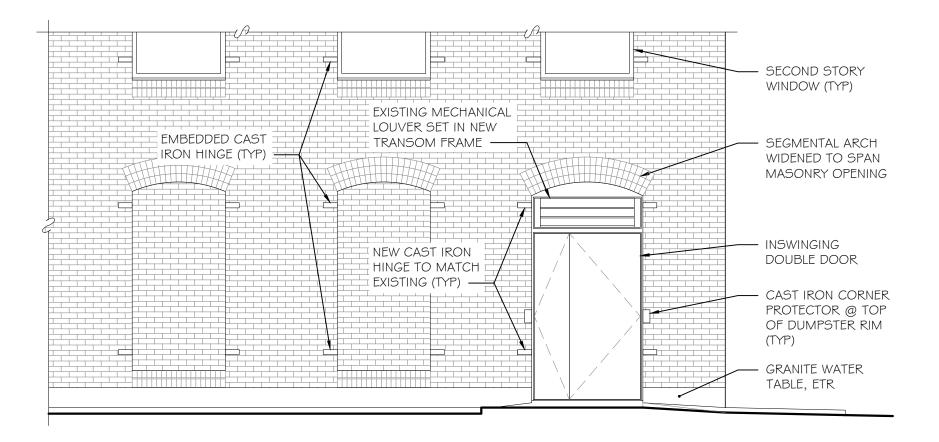




PARTIAL WEST ELEVATION

October 11, 2018

EXISTING CONDITIONS ELEVATION





PARTIAL WEST ELEVATION

October 11, 2018

PROPOSED ELEVATION





VIEW FROM ACROSS THE ALLEY

October 11, 2018

21 WORMWOOD STREET PROPOSED - RENDERING





PROPOSED - RENDERING





VIEW FROM DOWN THE ALLEY





RAISED VIEW OF SIDEWALK

October 11, 2018 **PROPOSED - RENDERING 21 WORMWOOD STREET**

ADDITIONAL INFORMATION



ARCHITECT, LLC



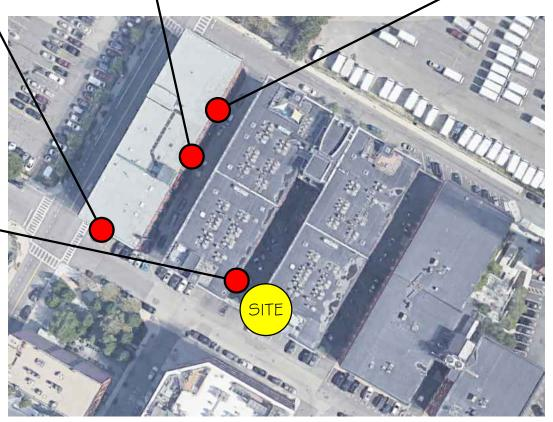















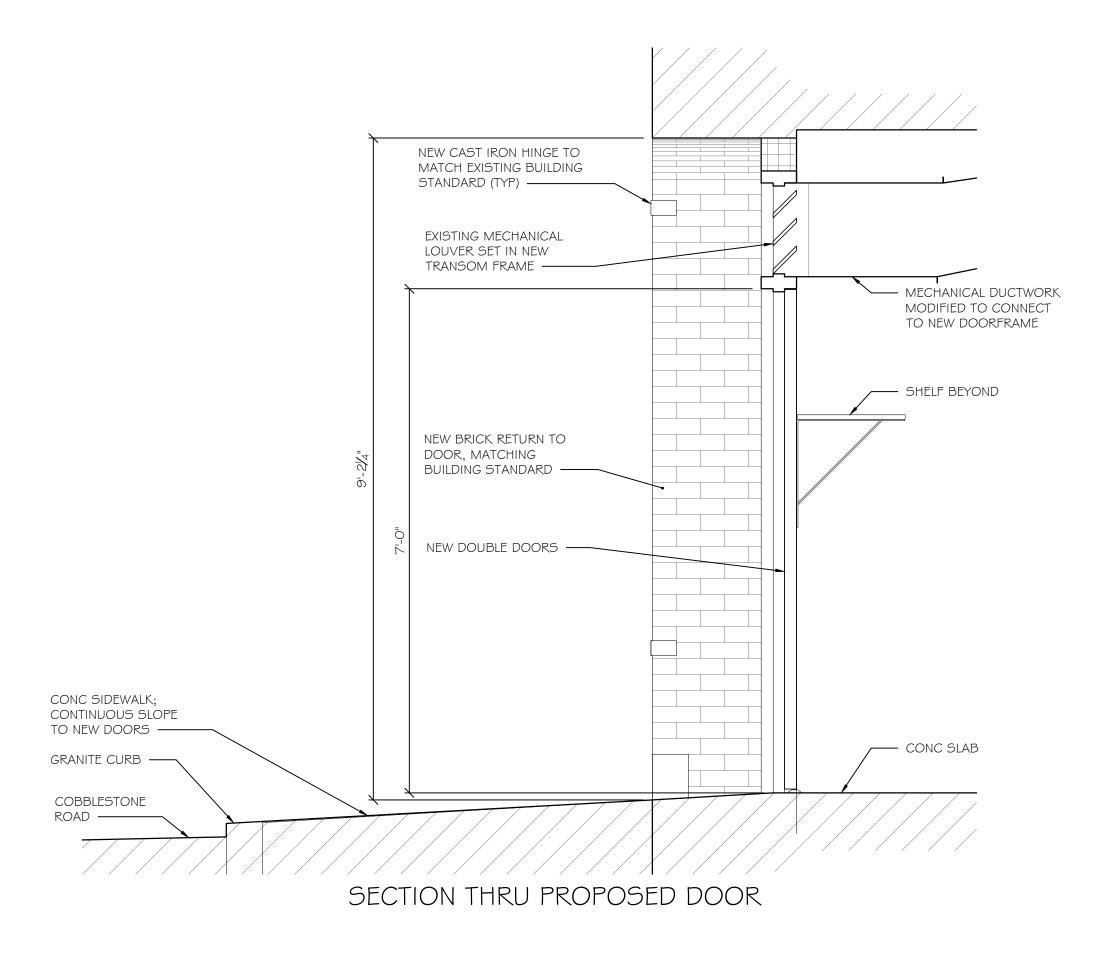














PROPOSED SECTION

