FORT POINT CHANNEL LANDMARK DISTRICT COMMISSION EXTERIOR SIGNAGE REVIEW





INDEX

FPCLDC LOCUS PLAN

EXISTING CONDITION

BUILDING ELEVATIONS

RENDERINGS OF PROPOSED SIGNAGE LOCATIONS

ELEVATIONS OF DESIGN OPTIONS

BRACKET DETAIL






10-20 CHANNEL CENTER

MAP OF FORT POINT CHANNEL LANDMARKS DISTRICT WITH BUILDING LOCATION SHOWN

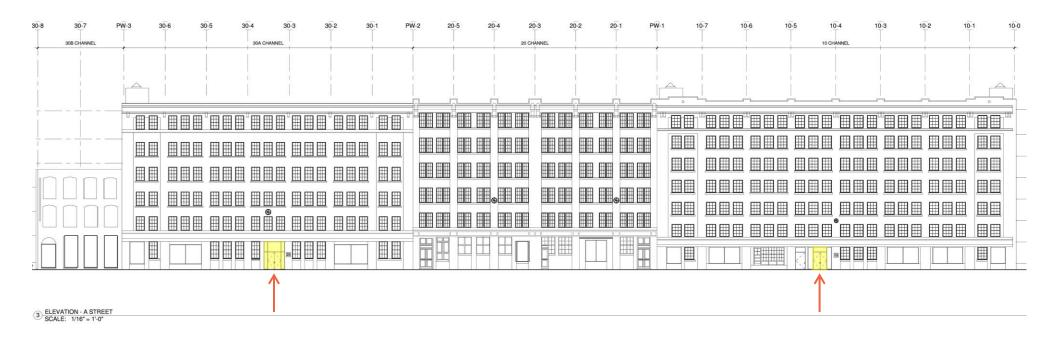




EXISTING CONDITIONS PHOTO

CURRENT VIEW FROM NEIGHBORING BUILDING





EXISTING CONDITION ELEVATION CURRENT CONDITIONS AT ENTRY LOCATIONS






20 CHANNEL CENTER ENTRY

EXISTING CONDITIONS PHOTOS CURRENT VIEW OF BUILDING ENTRIES



10 CHANNEL CENTER ENTRY






PROPOSED SIGNAGE LOCATIONS BUILDING ELEVATIONS WITH BANNER LOCATIONS









20 CHANNEL CENTER ENTRY

10 CHANNEL CENTER ENTRY

PHOTOS OF PROPOSED ENTRY CONDITIONS

RENDERED PHOTOS




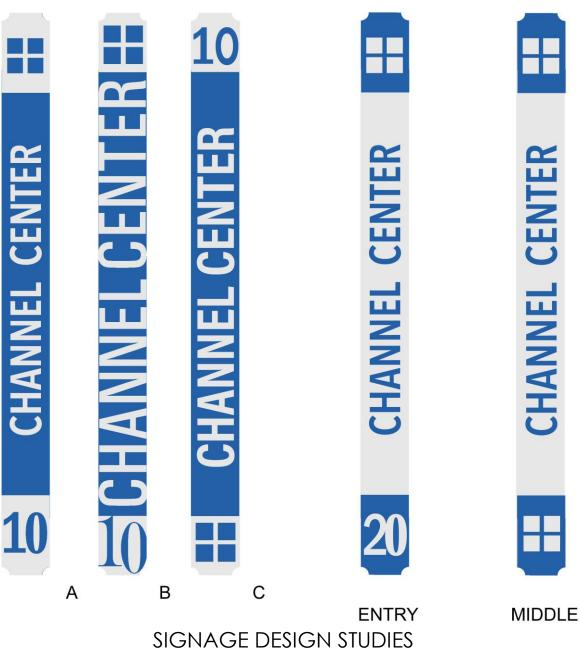


PHOTO OF PROPOSED MIDDLE OF THE COMPLEX CONDITIONS RENDERED PHOTO





OPTION A FONT:

LETTERS: Avenir Next LT Pro, Demi Condensed NUMBERS: Franklin Gothic Medium Cond & Britannic Bold

OPTION B FONT:

LETTERS: U001Con, Regular NUMBERS: Engravers MT

OPTION C FONT:

LETTERS: Acumin Variable Concept, Condensed Bold

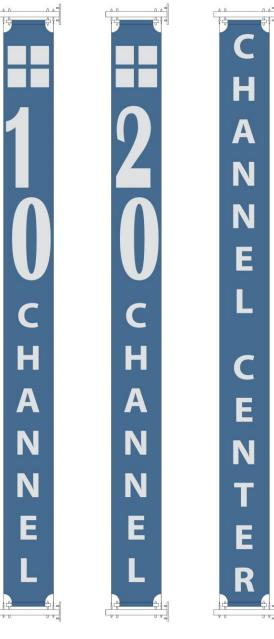
NUMBERS: Franklin Gothic Medium Cond &

Copperplate Gothic Bold











BANNER FONTS:

LETTERS: Myriad Pro, Bold, Crisp NUMBERS: Britannic Bold, Regular, Strong

Myriad Pro, Bold, Crisp:

ABCDEFGHIJKLMNOPQRSTUVWXYZ abcdefghijklmnopqrstuvwxyz

Britannic Bold, Regular, Strong:

12345678910

SIGNAGE PROPOSED DESIGN

ELEVATIONS OF CURRENT DESIGN





RENDERING OF PROPOSED SIGNAGE LOCATIONS

AERIAL VIEW LOOKING TOWARDS BUILDING OVER A STREET





RENDERING OF PROPOSED SIGNAGE LOCATIONS

STREET VIEW LOOKING TOWARDS BUILDING AT CORNER OF A STREET






RENDERING OF PROPOSED SIGNAGE LOCATIONS

STREET VIEW LOOKING TOWARDS BUILDING AT CORNER OF A STREET





PROPOSED SIGNAGE LOCATIONS @ ENTRIES ONLY BUILDING ELEVATIONS WITH BANNER LOCATIONS







RENDERING OF PROPOSED SIGNAGE LOCATIONS @ ENTRIES ONLY

AERIAL VIEW LOOKING TOWARDS BUILDING OVER A STREET





RENDERING OF PROPOSED SIGNAGE LOCATIONS @ ENTRIES ONLY

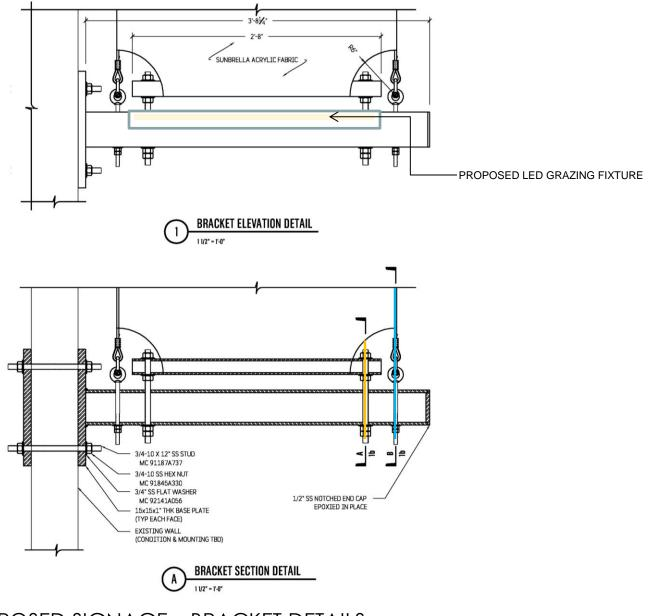
STREET VIEW LOOKING TOWARDS BUILDING AT CORNER OF A STREET





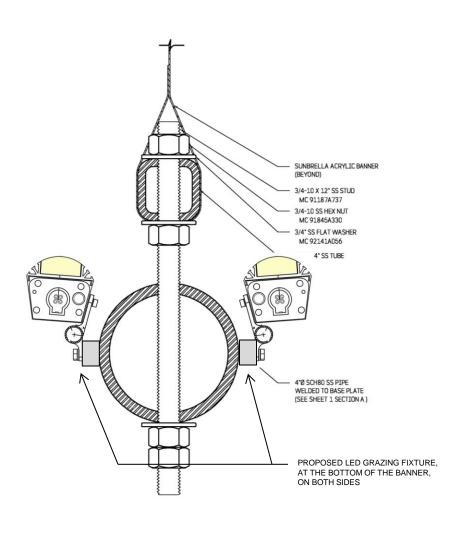
RENDERING OF PROPOSED SIGNAGE LOCATIONS @ ENTRIES ONLY STREET VIEW LOOKING TOWARDS BUILDING AT CORNER OF A STREET

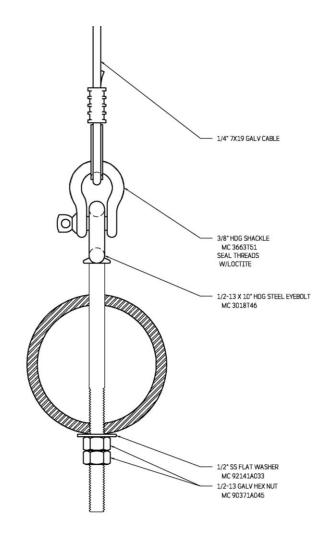




PROPOSED SIGNAGE – BRACKET DETAILS SECTION DETAIL & ELEVATION FOR SIGNAGE BRACKET





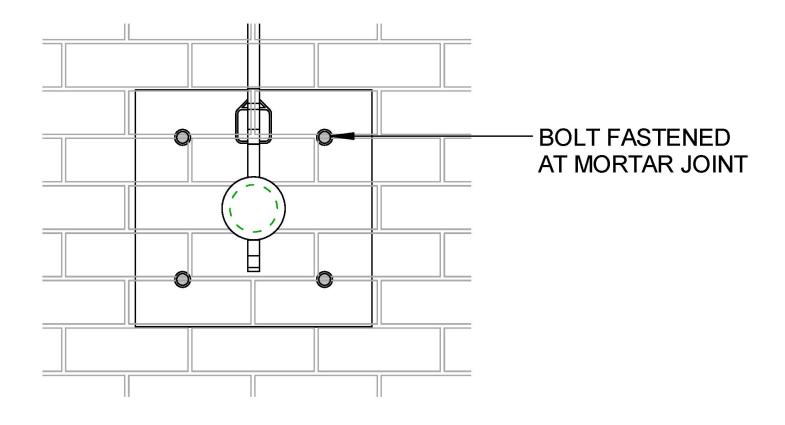






PROPOSED SIGNAGE – BRACKET DETAILS SECTION DETAILS FOR SIGNAGE CABLE





PROPOSED SIGNAGE – BRACKET DETAIL

ELEVATION DETAIL FOR SUPPORT PLATE

